# TOWN OF READSBORO

# PO BOX 187

### READSBORO VT 05350 clerk@readsborovt.org (802) 423-5405

Turn over to the new owner if you have sold this property.

PARCEL ID	BILL DATE	TAX YEAR
VMAN137.	07/18/2023	2023-2024

TAXES UNPAID AFTER THE DUE DATE ARE DELINQUENT. MAXIMUM INTEREST AS ALLOWED BY LAW WILL BE CHARGED IN ADDITION TO A COLLECTORS FEE OF 8%. YOUR COOPERATION IS GREATLY APPRECIATED.

Description: LAND & DWELLING

TAX BILL

Location: 6999 MAIN ST

6999MS READSBORO LLC 182 SHIPPEE ROAD WHITINGHAM VT 05361 SPAN # 513-161-10142 SCL CODE: 161 TOTAL PARCEL ACRES 0.14

FOR INCOME TAX PURPOSES

ASSESSED V	ALUE	NONHOMESTEAD
REAL	132,800	132,800
TOTAL TAXABLE VALUE	132,800	132,800
GRAND LIST VALUES	1,328.00	1,328.00
MUNICIPAL	TAXES	EDUCATION TAXES

VALUES	-,-											1,020		
MUNICIPAL T	AXES							ED	UCATIO	ON T	AXES			
TAX RATE	x GRAND	LIST =	TAXES	TAX	RATE	NAME		TAX	RATE	ж	GRAN	D LIST	! =	TAXES
1.0189 0.0103			•		OMESTE	AD EDUC	CATION		1.4391	L	<b>x</b> 1	,328.00	)=	1,911.12
											١.			
					Payme	nts	7	COTA	L EDU	CAT	ION	TAX		1,911.12
				1	09/	10/2023								
				2	12/	10/2023	1	M						n
TOTAL MUN	ICIPAL T	'AX	1,366.76	3	03/	10/2024				-				3,277.88
UNICIPAL STA	TE PAYME	NT		4	05/	10/2024	TOTA	L ST	ATE P	MYA	ENT			
MUNICIPAL N	ET TAX D	UE			557	10,202	l l	ral :	NET T	AX :	DUE			
	MUNICIPAL T TAX RATE  1.0189 0.0103  TOTAL MUNICIPAL STA	MUNICIPAL TAXES TAX RATE × GRAND  1.0189 ×1,3 0.0103 ×1,3  TOTAL MUNICIPAL T  UNICIPAL STATE PAYME	MUNICIPAL TAXES TAX RATE x GRAND LIST =  1.0189 x1,328.00=	MUNICIPAL TAXES  TAX RATE x GRAND LIST = TAXES  1.0189 x1,328.00= 1,353.08 0.0103 x1,328.00= 13.68  TOTAL MUNICIPAL TAX 1,366.76  UNICIPAL STATE PAYMENT	MUNICIPAL TAXES TAX RATE * GRAND LIST = TAXES TAX  1.0189	MUNICIPAL TAXES TAX RATE × GRAND LIST = TAXES TAX RATE  1.0189	MUNICIPAL TAXES TAX RATE × GRAND LIST = TAXES  1.0189	MUNICIPAL TAXES TAX RATE x GRAND LIST = TAXES TAX RATE NAME  1.0189 x1,328.00= 1,353.08 0.0103 x1,328.00= 13.68 NONHOMESTEAD EDUCATION  See reverse side tax rate calculate  Payments 1 09/10/2023 EDUCATION  Payments 1 09/10/2023 EDUCATION  TOTAL MUNICIPAL TAX 1,366.76  INSTANCE OF TAXES TAX RATE NAME  1,353.08 0.0103 x1,328.00= 13.68 0.0103 x1,328.00= 13.68  TOTAL MUNICIPAL TAX 1,366.76  INSTANCE OF TAXES TAX RATE NAME  1,353.08 0.0103 x1,328.00= 13.68 0.0103	MUNICIPAL TAXES	MUNICIPAL TAXES   TA	MUNICIPAL TAXES	MUNICIPAL TAXES TAX RATE x GRAND LIST = TAXES TAX RATE NAME TAX RATE x GRAN  1.0189 x1,328.00= 1,353.08 0.0103 x1,328.00= 13.68 NONHOMESTEAD EDUCATION 1.4391 x1  See reverse side for education tax rate calculation information.  Payments 1 09/10/2023 EDUCATION NET TAX 2 12/10/2023 TAX SUNMUNICIPAL TAX 1,366.76  TOTAL MUNICIPAL TAX 1,366.76  UNICIPAL STATE PAYMENT  EDUCATION TAXES TOTAL EDUCATION NET TAX 2 12/10/2023 TAX SUNMUNICIPAL TAX TOTAL MUNICIPAL TAX 1,366.76	MUNICIPAL TAXES TAX RATE × GRAND LIST = TAXES TAX RATE NAME TAX RATE × GRAND LIST  1.0189	MUNICIPAL TAXES TAX RATE × GRAND LIST = TAXES  1.0189

#### DETACH THE STUBS BELOW AND RETURN WITH YOUR PAYMENT

### TOWN OF READSBORO **TAX YEAR** 023-2024

1ST	PAYMENT DUE						
09/10/2023							
(	OWNER NAME						
6999MS READSBORO LLC							
	PARCEL ID						
VMAN137.							
AMOUNT							
DUE							
AMOUNT	0.00						
PAID	0.00						
Bal							
Due							

### TOWN OF READSBORO TAX YEAR 023-2024

2NE	PAYMENT DUE							
12/	12/10/2023							
	OWNER NAME							
6999MS	READSBORO LLC							
	PARCEL ID							
VMAN13	7.							
AMOUNT								
DUE								
AMOUNT	0.00							
PAID	0.00							
Bal	_							
Due								

### TOWN OF READSBORO TAX YEAR023-2024

(3RI	PAYMENT DUE
03,	/10/2024
	OWNER NAME
6999MS	READSBORO LLC
	PARCEL ID
VMAN13	7.
AMOUNT	
DUE	
AMOUNT	0.00
PAID	0.00
Bal	
Due	

<b>4</b> TH	PAYMEN	NT DUE					
05/10/2024							
	WNER N	AME					
6999MS R	EADSBORO	LLC					
	PARCEL	ID					
VMAN137.							
AMOUNT							
DUE							
AMOUNT		0.00					
PAID		0.00					
Bal							
Due							











# TOWN OF READSBORO

### PO BOX 187

### READSBORO VT 05350 clerk@readsborovt.org (802) 423-5405

Turn over to the new owner if you have sold this property.

 PARCEL ID
 BILL DATE
 TAX YEAR

 ALPS020.240
 07/18/2023
 2023-2024

TAXES UNPAID AFTER THE DUE DATE ARE DELINQUENT. MAXIMUM INTEREST AS ALLOWED BY LAW WILL BE CHARGED IN ADDITION TO A COLLECTORS FEE OF 8%. YOUR COOPERATION IS GREATLY APPRECIATED.

Description: LAND

Location: ALPENWALD LANE

TAX BILL

AARON HENRY & MILDRED

AARON CAROLE P O BOX 1806

OGUNQUIT ME 03907-1806

 SPAN # 513-161-10001
 SCL CODE: 161

 TOTAL PARCEL ACRES
 1.10

FOR INCOME TAX PURPOSES

ASSESSED VA	LUE	NONHOMESTEAD
REAL	12,200	12,200
TOTAL TAXABLE VALUE	12,200	12,200
GRAND LIST VALUES	122.00	122.00

MUNICIPAL TAXES						EDUCATION TAXES							
TAX RATE NAME	TAX RATE	x GRAND	LIST =	TAXES	TAX	RATE	NAME		TAX	RATE	x GRA	ND LIST =	TAXES
Municipal Local Agreement	1.0189 0.0103		22.00= 22.00=	124.29 1.26		OMESTE.	AD EDU	CATION	:	1.4391		x122.00=	175.57
								erse side calculat					
						Payme	nts	:	TOTAL	EDUC	ATION	TAX	175.57
					1	09/	10/2023	3 EDUC	ATION	STAT	E PAY	MENT	
								EDI	UCATI	ON NE	TAX	DUE	
					2	12/	10/2023	3		Į,	AX SU	MMARY	
									Μu	nici	pal +	- Education	
	TOTAL MUNI	CTDAT TO	אַע	125.55	3	03/	10/2024	4		TOTA	L TAX		301.12
N	UNICIPAL STAT			120.00	4	0.5.7	10/000	TOTA	L STA	TE PA	YMENT	!	
•	MUNICIPAL NE				-1	05/.	10/2024	l l	TAL N	ET TA	X DUE	1	

#### DETACH THE STUBS BELOW AND RETURN WITH YOUR PAYMENT

# TOWN OF READSBORO TAX YEAR 023-2024

1ST PAYMENT DUE
09/10/2023

OWNER NAME
AARON HENRY & MILDRED

PARCEL ID
ALPS020.240

AMOUNT
DUE
AMOUNT
PAID

Bal

# TOWN OF READSBORO TAX YEAR 023-2024

2NI	PAYMENT DUE							
12/10/2023								
OWNER NAME								
AARON I	HENRY & MILDRED							
	PARCEL ID							
ALPS02	0.240							
AMOUNT								
DUE								
TUUOMA	0.00							
PAID	0:00							
Bal								
Due								

# TOWN OF READSBORO TAX YEAR023-2024

3RD PAYMENT DUE

03/10/2024

OWNER NAME

AARON HENRY & MILDRED

PARCEL ID

ALPS020.240

AMOUNT
DUE

AMOUNT
PAID

Bal
Due

# **TOWN OF READSBORO TAX YEAR** 2023-2024

<b>4</b> TH	P	\YI	MEN	IT	DUE	1		
05	/10	/2	02	4				
OWNER NAME								
AARON HE	NRY	&	MII	DR	ED			
	PAI	RC	EL	II	)			
ALPS020	240							
AMOUNT								
DUE								
AMOUNT					0.	$\cap$		
PAID					0.	00		
Bal								
Due								



Due







123001473

# TOWN OF READSBORO

### PO BOX 187

### READSBORO VT 05350 clerk@readsborovt.org (802) 423-5405

Turn over to the new owner if you have sold this property.

 PARCEL ID
 BILL DATE
 TAX YEAR

 ALPS080.029
 07/18/2023
 2023-2024

TAXES UNPAID AFTER THE DUE DATE ARE DELINQUENT. MAXIMUM INTEREST AS ALLOWED BY LAW WILL BE CHARGED IN ADDITION TO A COLLECTORS FEE OF 8%. YOUR COOPERATION IS GREATLY APPRECIATED.

Description: LAND

Location: HEARTWELLVILLE VIEW DR

TAX BILL

ALPENWALD VILLAGE
BOX A43
READSBORO VT 05350

 SPAN # 513-161-10365
 SCL CODE: 161

 TOTAL PARCEL ACRES
 1.00

FOR INCOME TAX PURPOSES

ASSESSED V	ALUE	NONHOMESTEAD
REAL	12,000	12,000
TOTAL TAXABLE VALUE	12,000	12,000
GRAND LIST VALUES	120.00	120.00

	MUNICIPAL T	AXES						Б	DUCATI	XAT NC	ES		
TAX RATE NAME	TAX RATE	x GRAND	LIST =	TAXES	TAX	RATE	NAME	TA	X RATE	x GR	AND LIS	T =	TAXES
Municipal	1.0189	x1	20.00=	122.23									
Local Agreement	0.0103	x1	20.00=	1.24	NONHO	OMESTE	AD EDU	CATION	1.4391	_	x120.0	0=	172.69
						-		erse side for calculation					
						Payme	nts	TOT	AL EDU	CATIO	N TAX		172.69
					1	09/	10/202	3 EDUCATION	ON STA	TE PA	YMENT		
								EDUCA	TION N	ET TA	X DUE		
					2	12/	10/202	3		'AX S	UMMARY	4	
									Munic:	ipal ·	+ Educ	ation	
	TOTAL MUNI	CTDAT TO	אי	123.47	3	03/	10/202	4	TOT	AL TA	x		296.16
м	UNICIPAL STAT			123.17	4	0.5.7	10/000	TOTAL S	TATE P	AYMEN	T		
14	MUNICIPAL NE				7	05/	10/202		NET T	AX DU	E		
	MONITOIPAL NE	II IAN D						101112					

#### DETACH THE STUBS BELOW AND RETURN WITH YOUR PAYMENT

# TOWN OF READSBORO TAX YEAR 023-2024

$\overline{}$	
1ST	PAYMENT DUE
09/	10/2023
(	OWNER NAME
ALPENWAL	D VILLAGE
	PARCEL ID
ALPS080.	029
AMOUNT	
DUE	
THUUMA	0.00
PAID	0.00
Bal	
Due	

# TOWN OF READSBORO TAX YEAR 023-2024

2NE	PAYMENT DUE				
12/	10/2023				
	OWNER NAME				
ALPENWA	ALD VILLAGE				
	PARCEL ID				
ALPS080.029					
AMOUNT					
DUE					
AMOUNT	0.00				
PAID					
Bal					
Due					

# TOWN OF READSBORO TAX YEAR023-2024

3RI	PAYMENT DUE
03.	/10/2024
	OWNER NAME
ALPENWA	LD VILLAGE
	PARCEL ID
ALPS08	0.029
AMOUNT	
DUE	
AMOUNT	0.00
PAID	0.00
Bal	
Due	

4TH	PAYMENT	DUE '
05	/10/2024	
C	WNER NAME	C
ALPENWAL	D VILLAGE	
	PARCEL II	)
ALPS080	.029	
AMOUNT		
DUE		
AMOUNT		0.00
PAID		0.00
Bal		
Due		









# TOWN OF READSBORO

### PO BOX 187

### READSBORO VT 05350 clerk@readsborovt.org (802) 423-5405

Turn over to the new owner if you have sold this property.

BILL DATE	TAX YEAR
07/18/2023	2023-2024
	07/18/2023

TAXES UNPAID AFTER THE DUE DATE ARE DELINQUENT. MAXIMUM INTEREST AS ALLOWED BY LAW WILL BE CHARGED IN ADDITION TO A COLLECTORS FEE OF 8%. YOUR COOPERATION IS GREATLY APPRECIATED.

Description: LAND Location: OBERHUGEL RD

TAX BILL

ALPENWALD VILLAGE INC

ROUTE 100 A43

READSBORO VT 05350

SPAN # 513-161-10011 SCL CODE: 161 TOTAL PARCEL ACRES 3.34

FOR INCOME TAX PURPOSES

ASSESSED V	ALUE		NONHOMESTEAD
REAL	15,300		15,300
TOTAL TAXABLE VALUE	15,300		15,300
GRAND LIST VALUES	153.00		153.00
MUNICIPAL 1	TAXES		EDUCATION TAXES
TAX RATE NAME TAX RATE	x GRAND LIST =	TAXES TAX RATE NAME	TAX RATE $\times$ GRAND LIST = TAXES

	MUNICIPAL T.	AXES							EDUCAT	ION '	TAXES	3		
TAX RATE NAME	TAX RATE	x GRAND	LIST =	TAXES	TAX	RATE	NAME	T	'AX RATI	E x	GRAN	ID LIST	=	TAXES
Municipal Local Agreement	1.0189 0.0103		53.00= 53.00=	155.88 1.58		OMESTE	AD EDU	JCATION	1.43	91		x153.00=	=	220.18
								erse side f calculatio						
						Payme	ents	TO	TAL ED	UCAI	CION	TAX		220.18
					1	09/	10/202		ION ST ATION					
					2	12/	10/202	3		TAX	SUI	MMARY		
									Munic	ipa	1 +	Educa	tion	
	TOTAL MUNI	CTDAT T	λV	157.46	3	03/	10/202	4	TO	TAL	TAX			377.64
MI	JNICIPAL STA			137.10	4	05/	10/202	TOTAL	STATE	PAYN	<b>ÆNT</b>			
	MUNICIPAL NE	TAX D	UE		_	037	10/202		L NET	TAX	DUE			

#### DETACH THE STUBS BELOW AND RETURN WITH YOUR PAYMENT

### TOWN OF READSBORO **TAX YEAR** 023-2024

	_						
1ST	PAYMENT DUE						
09/2	09/10/2023						
(	OWNER NAME						
ALPENWAL	ALPENWALD VILLAGE INC						
	PARCEL ID						
ALPS050.LOD							
AMOUNT							
DUE							
AMOUNT	0.00						
PAID	0.00						
Bal							
Due							

### TOWN OF READSBORO **TAX YEAR** 023-2024

2ND	PAYMENT DUE			
12/	10/2023			
	OWNER NAME			
ALPENWA	ALD VILLAGE INC			
	PARCEL ID			
ALPS050.LOD				
AMOUNT				
DUE				
TRUOMA	0.00			
PAID				
Bal				
Due	)			

#### TOWN OF READSBORO **TAX YEAR**023-2024

3RI	PAYMENT DUE
03.	/10/2024
	OWNER NAME
ALPENWA	LD VILLAGE INC
	PARCEL ID
ALPS05	0.LOD
AMOUNT	
DUE	
AMOUNT	0.00
PAID	0.00
Bal	
Due	

<b>4</b> TH	PAYMENT DUE
05	/10/2024
0	WNER NAME
ALPENWAL	D VILLAGE INC
	PARCEL ID
ALPS050	LOD
AMOUNT	
DUE	
AMOUNT	0.00
PAID	0.00
Bal	
Due	







# TOWN OF READSBORO

### PO BOX 187

### READSBORO VT 05350 clerk@readsborovt.org (802) 423-5405

Turn over to the new owner if you have sold this property.

SCL CODE: 161

2.39

PARCEL ID BILL DATE TAX YEAR ALPS06A.423 07/18/2023 2023-2024

TAXES UNPAID AFTER THE DUE DATE ARE DELINQUENT. MAXIMUM INTEREST AS ALLOWED BY LAW WILL BE CHARGED IN ADDITION TO A COLLECTORS FEE OF 8%. YOUR COOPERATION IS GREATLY APPRECIATED.

SPAN # 513-161-10583

TOTAL PARCEL ACRES

Description: LAND

Location: OLD TOWN ROAD

TAX BILL

ALPENWALD VILLAGE INC C/O ANDREW OBRIEN PRESIDENT **ROUTE 100 A43** 

READSBORO VT 05350

FOR INCOME TAX PURPOSES

ASSESSED	VALUE	NONHOMESTEAD
REAL	11,500	11,500
TOTAL TAXABLE VALUE	11,500	11,500
GRAND LIST VALUES	115.00	115.00

MUNICIPAL TAXES				EDUCATION TAXES									
TAX RATE NAME	TAX RATE	x GRAND	LIST =	TAXES	TAX F	RATE	NAME		TAX RA	TE	x GRA	ND LIST =	TAXES
Municipal Local Agreement	1.0189 0.0103		15.00= 15.00=	117.16 1.18		MESTE <i>I</i>	AD EDUC	CATION	1.4	1391		x115.00=	165.50
								erse side calculati					
					P	ayme	nts		OTAL E	DUC	TION	TAX	165.50
					1		0/2023	,	TION S				
					2	12/1	0/2023	3		ΠA	X SU	MMARY	
									Muni	cip	al +	Education	
	TOTAL MUNI	ICIPAL T	'AX	118.34	3	03/1	0/2024	ł I	Т	OTAI	TAX		283.84
м	UNICIPAL STA	TE PAYME	ENT		4	05/1	0/2024	TOTAL	STATE	PA	MENT		
	MUNICIPAL NE	ET TAX D	UE			1071	., _ 0		AL NET	' TA	C DUE		

#### DETACH THE STUBS BELOW AND RETURN WITH YOUR PAYMENT

### TOWN OF READSBORO **TAX YEAR** 023-2024

1ST	PAYMENT DUE		
09/1	10/2023		
(	OWNER NAME		
ALPENWAL	D VILLAGE INC		
PARCEL ID			
ALPS06A.423			
AMOUNT			
DUE			
TUNOMA	0.00		
PAID	0.00		
Bal			
Due			

### TOWN OF READSBORO TAX YEAR 023-2024

2NI	PAYMENT DUE			
12/	10/2023			
	OWNER NAME			
ALPENWA	ALD VILLAGE INC			
	PARCEL ID			
ALPS06A.423				
AMOUNT				
DUE				
TUUOMA	0.00			
PAID				
Bal				
Due				

#### TOWN OF READSBORO **TAX YEAR**023-2024

( 3RI	PAYMENT DUE				
03.	03/10/2024				
	OWNER NAME				
ALPENWA	LD VILLAGE INC				
	PARCEL ID				
ALPS06A.423					
AMOUNT					
DUE					
AMOUNT	0.00				
PAID	0.00				
Bal					
Due					

4TH	PAYMENT	DUE `
05	/10/2024	
C	WNER NAM	2
ALPENWAL	D VILLAGE I	NC
	PARCEL II	)
ALPS06A	.423	
AMOUNT		
DUE		
AMOUNT		0.00
PAID		0.00
Bal		•
Due		









# TOWN OF READSBORO

### PO BOX 187

### READSBORO VT 05350 clerk@readsborovt.org (802) 423-5405

Turn over to the new owner if you have sold this property.

 PARCEL ID
 BILL DATE
 TAX YEAR

 ALPS020.084
 07/18/2023
 2023-2024

TAXES UNPAID AFTER THE DUE DATE ARE DELINQUENT. MAXIMUM INTEREST AS ALLOWED BY LAW WILL BE CHARGED IN ADDITION TO A COLLECTORS FEE OF 8%. YOUR COOPERATION IS GREATLY APPRECIATED.

Description: LAND
Location: OBERDORF RD

TAX BILL

 SPAN # 513-161-10488
 SCL CODE: 161

 TOTAL PARCEL ACRES
 1.10

ALPENWALD VILLAGE, INC.

TOTAL MUNICIPAL TAX

MUNICIPAL STATE PAYMENT

MUNICIPAL NET TAX DUE

BOX A43

READSBORO VT 05350

ASSESSED VALUE

FOR INCOME TAX PURPOSES

NONHOMESTEAD

-		_					
REAL		12,200				12,200	
TOTAL TAXABLE	VALUE _	12,200				12,200	
GRAND LIST V	VALUES	122.00				122.00	
	MUNICIPAL TAX	ES			EDUCATION	N TAXES	$\overline{}$
TAX RATE NAME	TAX RATE x	GRAND LIST =	TAXES	TAX RATE NAME	TAX RATE	x GRAND LIST =	TAXES
Municipal Local Agreement	1.0189 0.0103	x122.00= x122.00=	124.29 1.26	NONHOMESTEAD EDUCATION	1.4391	x122.00=	175.57
				See reverse sid tax rate calcula			
				2 03/10/2020	TOTAL EDUC CATION STAT DUCATION NE	E PAYMENT	175.57
				2 12/10/2023	11/	AX SUMMARY	

#### DETACH THE STUBS BELOW AND RETURN WITH YOUR PAYMENT

125.55

# TOWN OF READSBORO TAX YEAR 023-2024

1ST	PAYMENT	DUE			
09/10/2023					
(	OWNER NAM	Œ			
ALPENWAL	D VILLAGE,	INC.			
	PARCEL II	)			
ALPS020.084					
AMOUNT					
DUE					
TUNOMA		0.00			
PAID		0.00			
Bal					
Due		)			

# TOWN OF READSBORO TAX YEAR 023-2024

2NE	PAYMENT DUE			
1 2 /	10/2023			
12/	10/2023			
	OWNER NAME			
ALPENWA	ALD VILLAGE, INC.			
	PARCEL ID			
ALPS020.084				
AMOUNT				
DUE				
AMOUNT	0.00			
PAID	0.00			
Bal				
Due				

# TOWN OF READSBORO TAX YEAR023-2024

03/10/2024

05/10/2024

3RI	PAYMENT DUE					
03	03/10/2024					
	OWNER NAME					
ALPENWA	LD VILLAGE, INC.					
	PARCEL ID					
ALPS02	ALPS020.084					
AMOUNT						
DUE						
AMOUNT	0.00					
PAID	0.00					
Bal						
Due						

# **TOWN OF READSBORO TAX YEAR** 2023-2024

301.12

Municipal + Education

TOTAL TAX

TOTAL STATE PAYMENT

TOTAL NET TAX DUE

<b>4</b> TH	PAYMENT DUE				
05/10/2024					
C	WNER NAME				
ALPENWAL	D VILLAGE, INC.				
	PARCEL ID				
ALPS020.084					
AMOUNT					
DUE					
AMOUNT	0.00				
PAID	0.00				
Bal					
Due					









3000823

# TOWN OF READSBORO

### PO BOX 187

### READSBORO VT 05350 clerk@readsborovt.org (802) 423-5405

Turn over to the new owner if you have sold this property.

PARCEL ID	BILL DATE	TAX YEAR
VSCL200.01	07/18/2023	2023-2024

TAXES UNPAID AFTER THE DUE DATE ARE DELINQUENT. MAXIMUM INTEREST AS ALLOWED BY LAW WILL BE CHARGED IN ADDITION TO A COLLECTORS FEE OF 8%. YOUR COOPERATION IS GREATLY APPRECIATED.

Description: CELL TOWER Location: SCHOOL ST

TAX BILL

AMERICAN TOWERS LLC FAA-FCC REGULATORY TEAM 10 PRESIDENTIAL WAY WOBURN MA 01801

ASSESSED VALUE

SPAN # 513-161-11008 SCL CODE: 161

FOR INCOME TAX PURPOSES

NONHOMESTEAD

REAL		200,000						200,00	0
TOTAL TAXABLE VALUE		200,000						200,00	0
GRAND LIST	VALUES	2,000.00						2,000.0	0
TAX RATE NAME	MUNICIPAL TAX RATE	FAXES  * GRAND LIST =	TAXES	TAX I	RATE NAME		EDUCATION TAX RATE	N TAXES x GRAND LIST =	TAXES
Municipal Local Agreement	1.0189 0.0103	x2,000.00= x2,000.00=	2,037.80 20.60		MESTEAD EDUCA	ATION	1.4391	x2,000.00=	2,878.20
							for education informat		
				F	ayments	T T	OTAL EDUC	CATION TAX	2,878.20
				1	09/10/2023			TE PAYMENT ET TAX DUE	
				2	12/10/2023			AX SUMMARY pal + Educati	on
	TOTAL MIN	ICIPAL TAX	2,058.40	3	03/10/2024			L TAX	4,936.60
	MUNICIPAL STA		, , , , , , , , ,	4	05/10/2024	TOTAL	STATE P	AYMENT	
	MUNICIPAL N	ET TAX DUE				TOT	AL NET T	AX DUE	

#### DETACH THE STUBS BELOW AND RETURN WITH YOUR PAYMENT

### TOWN OF READSBORO **TAX YEAR** 023-2024

1ST	PAYMENT DUE				
09/10/2023					
C	WNER NAME				
AMERICAN	TOWERS LLC				
PARCEL ID					
VSCL200.01					
TRUOMA					
DUE					
TUOMA	0.00				
PAID	0.00				
Bal					
Due					

#### TOWN OF READSBORO TAX YEAR 023-2024

$\overline{}$						
2NE	PAYMENT DUE					
12/	12/10/2023					
	OWNER NAME					
AMERICA	AN TOWERS LLC					
	PARCEL ID					
VSCL200	VSCL200.01					
AMOUNT						
DUE						
AMOUNT	0.00					
PAID	0.00					
Bal						
Due						

#### TOWN OF READSBORO TAX YEAR023-2024

3RI	PAYMENT DUE				
03/10/2024					
•	OWNER NAME				
AMERICA	N TOWERS LLC				
	PARCEL ID				
VSCL200.01					
AMOUNT	_				
DUE					
AMOUNT	0.00				
PAID	0.00				
Bal					
Due					

<b>4</b> TH	PAYMENT DUE						
05/10/2024							
C	WNER NAME						
AMERICAN	AMERICAN TOWERS LLC						
	PARCEL ID						
VSCL200.	VSCL200.01						
TRUOMA							
DUE							
AMOUNT	0.00						
PAID	0.00						
Bal							
Due							











# TOWN OF READSBORO

### PO BOX 187

### READSBORO VT 05350 clerk@readsborovt.org (802) 423-5405

Turn over to the new owner if you have sold this property.

PARCEL ID	BILL DATE	TAX YEAR
DH0X002.	07/18/2023	2023-2024
(	0.71072020	

TAXES UNPAID AFTER THE DUE DATE ARE DELINQUENT. MAXIMUM INTEREST AS ALLOWED BY LAW WILL BE CHARGED IN ADDITION TO A COLLECTORS FEE OF 8%. YOUR COOPERATION IS GREATLY APPRECIATED.

Description: LAND & CAMP Location: 232 RUE MADELINE

TAX BILL

AMERICANA DELUXE LLC 322 W. THOMPSON STREET PHILADELPHIA PA 19122

SPAN # 513-161-10025 SCL CODE: 161 TOTAL PARCEL ACRES 1.00

FOR INCOME TAX PURPOSES

ASSESSED VA	LUE	NONHOMESTEAD
REAL	25 <b>,</b> 900	25,900
TOTAL TAXABLE VALUE	25,900	25,900
GRAND LIST VALUES	259.00	259.00
MUNICIPAL T	AXES	EDUCATION TAXES

$\succeq$	MUNICIPAL TAX	KES .					EDUCATION TAXES
TAX RATE NAME		GRAND LIST :	= TAXES	TAX R	ATE N	AME	
Municipal Local Agreement	1.0189 0.0103	x259.00= x259.00=	263.88 2.67		MESTEAD	) EDU	UCATION 1.4391 x259.00= 372.73
							verse side for education e calculation information.
				<b>P</b> a	ayment		TOTAL EDUCATION TAX 372.73 EDUCATION STATE PAYMENT
					,	,	EDUCATION NET TAX DUE
				2	12/10	/2023	
				3	03/10	/2024	Municipal + Education  TOTAL TAX 639.28
247	TOTAL MUNIC		266.55				TOTAL STATE PAYMENT
М	UNICIPAL STATE MUNICIPAL NET			4	05/10	/2024	TOTAL NET TAX DUE

#### DETACH THE STUBS BELOW AND RETURN WITH YOUR PAYMENT

### TOWN OF READSBORO **TAX YEAR** 023-2024

1ST	PAYMENT DUE					
09/10/2023						
(	OWNER NAME					
AMERICANA DELUXE LLC						
	PARCEL ID					
DH0X002.						
AMOUNT						
DUE						
TUNOMA	0.00					
PAID	0.00					
Bal						
Due						

### TOWN OF READSBORO TAX YEAR 023-2024

2NE	PAYMENT DUE					
12/10/2023						
	OWNER NAME					
AMERICA	ANA DELUXE LLC					
	PARCEL ID					
DH0X002.						
AMOUNT						
DUE						
AMOUNT	0.00					
PAID						
Bal						
Due						

#### TOWN OF READSBORO **TAX YEAR**023-2024

3RI	PAYMENT DUE					
03/10/2024						
	OWNER NAME					
AMERICA	NA DELUXE LLC					
	PARCEL ID					
DH0X002.						
AMOUNT						
DUE						
AMOUNT	0.00					
PAID	0.00					
Bal						
Due						

<b>4TH</b>	PAYMENT DUE
05	/10/2024
	WNER NAME
AMERICAN	A DELUXE LLC
	PARCEL ID
DH0X002	•
AMOUNT	
DUE	
AMOUNT	0.00
PAID	0.00
Bal	
Due	









# TOWN OF READSBORO

### PO BOX 187

### READSBORO VT 05350 clerk@readsborovt.org (802) 423-5405

Turn over to the new owner if you have sold this property.

PARCEL ID	BILL DATE	TAX YEAR
T29X410.	07/18/2023	2023-2024

TAXES UNPAID AFTER THE DUE DATE ARE DELINQUENT. MAXIMUM INTEREST AS ALLOWED BY LAW WILL BE CHARGED IN ADDITION TO A COLLECTORS FEE OF 8%. YOUR COOPERATION IS GREATLY APPRECIATED.

Description: LAND & DWELLING Location: 1059 BAILEY HILL RD

TAX BILL

 SPAN # 513-161-10013
 SCL CODE: 161

 TOTAL PARCEL ACRES
 76.02

AMODEO ANDREA FAMILY TRUST 32 STEEPLEBUSH ROAD ESSEX JUNCTION VT 05452

FOR INCOME TAX PURPOSES

ASSESSED V	ALUE	NONHOMESTEAD
REAL	333,000	333,000
EXEMPTION		
LAND USE	91,900	91,900
TOTAL TAXABLE VALUE	241,100	241,100
GRAND LIST VALUES	2,411.00	2,411.00

GRAND LIST	VALUES	_,			2,111.0	, ,
	MUNICIPAL T	AXES			EDUCATION TAXES	
TAX RATE NAME	TAX RATE	x GRAND LIST =	TAXES	TAX RATE NAME	TAX RATE x GRAND LIST =	TAXES
Municipal Local Agreement	1.0189 0.0103	x2,411.00= x2,411.00=	2,456.54 24.83	NONHOMESTEAD EDUCA	ATION 1.4391 x2,411.00=	3,469.67
					rse side for education calculation information.	
				Payments	TOTAL EDUCATION TAX	3,469.67
				1 09/10/2023	EDUCATION STATE PAYMENT EDUCATION NET TAX DUE	
				2 12/10/2023	TAX SUMMARY	
				3 03/10/2024	Municipal + Educati	
	TOTAL MUNI	CIPAL TAX	2,481.37		TOTAL TAX	5,951.04
M	MUNICIPAL STAT	TE PAYMENT		4 05/10/2024	TOTAL STATE PAYMENT	
	MUNICIPAL NE	ET TAX DUE		13,10,2021	TOTAL NET TAX DUE	

#### DETACH THE STUBS BELOW AND RETURN WITH YOUR PAYMENT

# TOWN OF READSBORO TAX YEAR 023-2024

PAYMENT DUE
10/2023
OWNER NAME
NDREA FAMILY TRUST
PARCEL ID
0.00
0.00

# TOWN OF READSBORO TAX YEAR 023-2024

2NI	PAYMENT DUE	
12/	10/2023	
	OWNER NAME	
AMODEO	ANDREA FAMILY	
	PARCEL ID	
T29X410.		
AMOUNT		
DUE		
TUOMA	0.00	
PAID	0.00	
Bal		
Due	/	

# TOWN OF READSBORO TAX YEAR023-2024

( 3RI	D PAYM	ENT D	UE Ì		
03/10/2024					
	OWNER NAME				
AMODEO	ANDREA	FAMILY	TRUST		
	PARCE	L ID			
T29X41	0.				
AMOUNT					
DUE					
AMOUNT		(	0.00		
PAID			J.00		
Bal					
Due					

# TOWN OF READSBORO TAX YEAR 2023-2024

4TH	PAYMENT DUE			
05/10/2024				
C	WNER NAME			
AMODEO A	NDREA FAMILY TRUST			
	PARCEL ID			
T29X410.	•			
AMOUNT				
DUE				
AMOUNT	0.00			
PAID	0.00			
Bal				
Due				









# TOWN OF READSBORO

### PO BOX 187

### READSBORO VT 05350 clerk@readsborovt.org (802) 423-5405

Turn over to the new owner if you have sold this property.

2,324.64

PARCEL ID BILL DATE TAX YEAR ALPS080.071 07/18/2023 2023-2024

TAXES UNPAID AFTER THE DUE DATE ARE DELINQUENT. MAXIMUM INTEREST AS ALLOWED BY LAW WILL BE CHARGED IN ADDITION TO A COLLECTORS FEE OF 8%. YOUR COOPERATION IS GREATLY APPRECIATED.

HOUSESITE TOTAL TAX

Description: LAND & DWELLING

TAX BILL

Location: 379 HEARTWELLVILLE VIEW DR

ANDERSON MICHAELA 379 HEARTWELLVILLE VIEW ROAD READSBORO VT 05350

HOUSESITE TAX INFORMATION SPAN # 513-161-10433 SCL CODE: 161

1.00 TOTAL PARCEL ACRES HOUSESITE VALUE 98,800 HOUSESITE EDUCATION TAX 1,307.82 HOUSESITE MUNICIPAL TAX 1,016.82

FOR INCOME TAX PURPOSES

	ASSESSED VALU	JΕ		HOMESTEA	D		
REAL		98,800		98,800			
TOTAL TAXABLE	VALUE _	98,800		98,800			
GRAND LIST	VALUES	988.00		988.00			
TAX RATE NAME	MUNICIPAL TAX	ES GRAND LIST =	TAXES	TAX RATE NAME	EDUC TAX R	ATION TAXES ATE * GRAND	LIST = TAXES
Municipal Local Agreement	1.0189 0.0103	x988.00= x988.00=	1,006.64 10.18	HOMESTEAD EDUCATION	DN 1.	.3237 x9	988.00= 1,307.82
					se side for ed alculation inf		
				Payments	TOTAL	EDUCATION T.	<b>AX</b> 1,307.82
				1 09/10/2023		STATE PAYME ON NET TAX D	
				2 12/10/2023	Mur	TAX SUMM nicipal + E	
			1,016.82	3 03/10/2024		TOTAL TAX	2,324.64
м	TOTAL MUNICI UNICIPAL STATE		1,010.02	4 05/10/2024	TOTAL STAT	E PAYMENT	
	MUNICIPAL NET			- 05/10/2024	TOTAL NE	T TAX DUE	
	DETA	TH THE STIES I	BELOW AND	RETURN WITH YO	IR PAYMENT		

TOWN OF READSBORO **TAX YEAR** 023-2024

	_		-
1ST	PAYMENT	DUE	:
09/1	10/2023		
	OWNER NAM	Œ	
ANDERSON	MICHAELA		
	PARCEL I	<u> </u>	
ALPS080.071			
AMOUNT			
DUE			
THUOMA		0	.00
PAID		U	.00
Bal			
Due			

TOWN OF READSBORO **TAX YEAR** 023-2024

	$\overline{}$			
PAYMENT	DUE			
12/10/2023				
OWNER NAM	Œ			
ON MICHAELA				
PARCEL I	D			
ALPS080.071				
	0.00			
	OWNER NAM ON MICHAELA PARCEL I			

TOWN OF READSBORO **TAX YEAR**023-2024

3RI	PAYMENT DUE				
03/10/2024					
	OWNER NAME				
ANDERSO	N MICHAELA				
	PARCEL ID				
ALPS08	0.071				
AMOUNT					
DUE					
AMOUNT	0.00				
PAID	0.00				
Bal					
Due					

4TH	PAYMENT	DUE `
05	/10/2024	
C	WNER NAM	E
ANDERSON	MICHAELA	
	PARCEL I	D
ALPS080	.071	
AMOUNT		
DUE		
AMOUNT		0.00
PAID		0.00
Bal		
Due		









# TOWN OF READSBORO

### PO BOX 187

### READSBORO VT 05350 clerk@readsborovt.org (802) 423-5405

Turn over to the new owner if you have sold this property.

PARCEL ID	BILL DATE	TAX YEAR
T29X490.	07/18/2023	2023-2024
l		l J

TAXES UNPAID AFTER THE DUE DATE ARE DELINQUENT. MAXIMUM INTEREST AS ALLOWED BY LAW WILL BE CHARGED IN ADDITION TO A COLLECTORS FEE OF 8%. YOUR COOPERATION IS GREATLY APPRECIATED.

Description: LAND

Location: 1577 BAILEY HILL RD

TAX BILL

ANTONUCCI JOHN J
ANTONUCCI KRISSANNE E
47 MEDOWBROOK RD
NORTH HAVEN CT 06473

 SPAN # 513-161-10503
 SCL CODE: 161

 TOTAL PARCEL ACRES
 10.10

FOR INCOME TAX PURPOSES

ASSESSED VA	LUE	NONHOMESTEAD
REAL	73,400	73,400
TOTAL TAXABLE VALUE	73,400	73,400
GRAND LIST VALUES	734.00	734.00

MUNICIPAL TAXES							EDUCATION TAXES					
TAX RATE NAME	TAX RATE	x GRAND	LIST =	TAXES	TAX	RATE	NAME	TAX	RATE	x GRA	ND LIST =	TAXES
Municipal Local Agreement	1.0189 0.0103		34.00= 34.00=	747.86 7.56		OMESTE	AD EDU	JCATION	1.4391		x734.00=	1,056.30
								erse side for calculation				
						Payme	ents	TOTA	L EDUC	ATION	TAX	1,056.30
					1	09/	10/202	EDUCATIO	N STAT	E PAY	MENT	
								EDUCAT	ION NE	T TAX	DUE	
					2	12/	10/202	:3	11/	AX SU	MMARY	
								M	unici	pal +	Educat	ion
				755.42	3	03/	10/202	2.4	TOTA	L TAX		1,811.72
	TOTAL MUNI			755.42	_			TOTAL ST	ATE PA	YMENT	•	
M	UNICIPAL STAT				4	05/	10/202	2.4				
	MUNICIPAL NE	T TAX D	UE					TOTAL	NET TA	X DUE	i	

#### DETACH THE STUBS BELOW AND RETURN WITH YOUR PAYMENT

# TOWN OF READSBORO TAX YEAR 023-2024

$\overline{}$								
1ST_	PAYMENT DUE							
09/1	10/2023							
(	OWNER NAME							
ANTONUCC	I JOHN J							
PARCEL ID								
T29X490.								
AMOUNT								
DUE								
TUUOMA	0.00							
PAID	0.00							
Bal								
Due								

# TOWN OF READSBORO TAX YEAR 023-2024

# TOWN OF READSBORO TAX YEAR023-2024

(3RI	PAYMENT DUE
03.	/10/2024
	OWNER NAME
ANTONUC	CI JOHN J
	PARCEL ID
T29X49	0.
AMOUNT	
DUE	
AMOUNT	0.00
PAID	0.00
Bal	
Due	

# **TOWN OF READSBORO TAX YEAR** 2023-2024

<b>4</b> TH	[ ]	PAYM	Εì	1T	DUE		
05.	/1	0/2	02	4			
C	W	NER	NZ	ΔMI	C		
ANTONUCC	I	JOHN	J				
	P	ARCE	L	II	)		
T29X490.							
AMOUNT							
DUE							
AMOUNT					Λ	0.0	
PAID					0.	00	
Bal							
Due							ر





Due





# TOWN OF READSBORO

### PO BOX 187

### READSBORO VT 05350 clerk@readsborovt.org (802) 423-5405

Turn over to the new owner if you have sold this property.

PARCEL ID BILL DATE TAX YEAR T18X750. 07/18/2023 2023-2024

TAXES UNPAID AFTER THE DUE DATE ARE DELINQUENT. MAXIMUM INTEREST AS ALLOWED BY LAW WILL BE CHARGED IN ADDITION TO A COLLECTORS FEE OF 8%. YOUR COOPERATION IS GREATLY APPRECIATED.

Description: LAND & DWELLING Location: 2745 WEST HILL DR

TAX BILL

ARTUSHENIA MARILYN 162 ALLYN ROAD GOSHEN CT 06756-1312

SCL CODE: 161 SPAN # 513-161-10019 TOTAL PARCEL ACRES 47.00

FOR INCOME TAX PURPOSES

ASSESSED VALUE						NONHOMESTEAD	
REAL		113,500				113,500	
TOTAL TAXABLE	VALUE	113,500				113,500	
GRAND LIST	VALUES	1,135.00				1,135.00	
	MUNICIPAL T	AXES			EDUCATIO	N TAXES	$\overline{}$
TAX RATE NAME	TAX RATE	x GRAND LIST =	TAXES	TAX RATE NAME	TAX RATE	x GRAND LIST =	TAXES
Municipal	1.0189	x1,135.00=	1,156.45				·
Local Agreement	0.0103	x1.135.00=	11.69	NONHOMESTEAD EDUCATION	1 4391	v1 135 NN=	1 633 38

MUNICIPAL TAXES					EDUCATION TAXES										
TAX RATE NAME	TAX RATE	x GRANI	LIST =	TAXES	TAX	RATE	NAME		TAX	RATE	x	GRAN	ID LIS	T =	TAXES
Municipal Local Agreement	1.0189 0.0103		135.00= 135.00=	1,156.45 11.69		OMESTE	AD EDU	CATION		1.4391	L	x1	,135.0	0=	1,633.38
								erse side calculat:				1.			
						Payme	nts	T	'OTA	L EDU	CAT	ION	TAX		1,633.38
					1	09/1	10/202			N STA ION N					
					2	12/1	10/202	3	Μī				MMARY Educ		
	TOTAL MUN	ICIPAL	TAX	1,168.14	3	03/1	10/202			TOT	AL	TAX			2,801.52
JΜ	UNICIPAL STA	TE PAYM	ENT		4	05/2	10/202	TOTAI	ST	ATE P	AYM	ENT			
	MUNICIPAL N	ET TAX	DUE					l l	'AL I	NET T	AX	DUE			

#### DETACH THE STUBS BELOW AND RETURN WITH YOUR PAYMENT

### TOWN OF READSBORO **TAX YEAR** 023-2024

1ST	PAYMENT DUE						
09/1	10/2023						
(	OWNER NAME						
ARTUSHENIA MARILYN							
	PARCEL ID						
T18X750.							
AMOUNT							
DUE							
TUNOMA	0.00						
PAID	0.00						
Bal							
Due							

### TOWN OF READSBORO **TAX YEAR** 023-2024

2ND PAYMENT DUE 12/10/2023 OWNER NAME ARTUSHENIA MARILYN PARCEL ID T18X750. AMOUNT DUE THUUMA 0.00 PAID Bal Due

#### TOWN OF READSBORO **TAX YEAR**023-2024

3RD PAYMENT DUE 03/10/2024 OWNER NAME ARTUSHENIA MARILYN PARCEL ID T18X750. AMOUNT DUE AMOUNT 0.00 PAID Bal Due

<b>4</b> TH	E	AYN	ŒN'	r 1	DUE		`
05.	/1	0/2	024				
C	(WC	NER	NAI	Æ			
ARTUSHEN	ΙA	MAR	ILYN	I			
	P.	ARCE	L ]	D			
T18X750.							
TRUOMA							
DUE							
AMOUNT					0.0	าก	
PAID					0.1	<i>J</i> 0	
Bal							
Due							J









# TOWN OF READSBORO

### PO BOX 187

### READSBORO VT 05350 clerk@readsborovt.org (802) 423-5405

Turn over to the new owner if you have sold this property.

PARCEL ID	BILL DATE	TAX YEAR
DH0X011.	07/18/2023	2023-2024

TAXES UNPAID AFTER THE DUE DATE ARE DELINQUENT. MAXIMUM INTEREST AS ALLOWED BY LAW WILL BE CHARGED IN ADDITION TO A COLLECTORS FEE OF 8%. YOUR COOPERATION IS GREATLY APPRECIATED.

Description: LAND

Location: RUE MADELINE

TAX BILL

ATKINSON KAILEE N
ATKINSON KRISTER
20 LOOMIS ST
BURLINGTON VT 05401

 SPAN # 513-161-10021
 SCL CODE: 161

 TOTAL PARCEL ACRES
 1.00

FOR INCOME TAX PURPOSES

		TON THOOLE THE TONE OFFE
ASSESSED V	ALUE	NONHOMESTEAD
REAL	12,000	12,000
TOTAL TAXABLE VALUE	12,000	12,000
GRAND LIST VALUES	120.00	120.00

	MUNICIPAL T	AXES			EDUCATION TAXES								
TAX RATE NAME	TAX RATE	x GRAND	LIST =	TAXES	TAX	RATE	NAME		TAX RA	ATE	x GRA	ND LIST =	TAXES
Municipal Local Agreement	1.0189 0.0103		20.00= 20.00=	122.23 1.24		OMESTE	AD EDU	CATION	1.	4391		x120.00=	172.69
								erse side calculat					
						Payme	nts	T	OTAL 1	EDUC	ATION	TAX	172.69
					1		10/202	EDUC#	ATION :	STAT	E PAY	MENT	
								EDU	CATIO	N NE	TAX	DUE	
					2	12/	10/202	3		11/4	X SU	MMARY	
									Mun	icip	al +	Education	
	MOM3 T 147317	CIDAL E	13.7	123.47	3	03/	10/202	4	7	COTA	TAX		296.16
v	TOTAL MUNI UNICIPAL STA			123.47				TOTAL	STAT	E PA	YMENT	ı	
P	MUNICIPAL NE				4	05/	10/202		'AL NE'	T TA	X DUE		

#### DETACH THE STUBS BELOW AND RETURN WITH YOUR PAYMENT

# TOWN OF READSBORO TAX YEAR 023-2024

		$\overline{}$				
1ST	PAYMENT	DUE				
09/1	.0/2023					
OWNER NAME						
ATKINSON	KAILEE N					
PARCEL ID						
DH0X011.		•				
TRUOMA						
DUE						
TRUOMA		0.00				
PAID		0.00				
Bal						
Due						

# TOWN OF READSBORO TAX YEAR 023-2024

2NI	PAYMENT DUE					
12/10/2023						
	OWNER NAME					
ATKINS	ON KAILEE N					
PARCEL ID						
DH0X011.						
AMOUNT						
DUE						
TRUDOMA	0.00					
PAID						
Bal						
Due	,					

# TOWN OF READSBORO TAX YEAR023-2024

3RI	PAYMENT DUE					
03,	/10/2024					
	OWNER NAME					
ATKINSO	N KAILEE N					
	PARCEL ID					
DH0X01	DH0X011.					
AMOUNT						
DUE						
AMOUNT	0.00					
PAID	0.00					
Bal						
Due						

4TH	PAYMENT	DUE \
05	/10/2024	
0	WNER NAM	2
ATKINSON	KAILEE N	
	PARCEL II	)
DH0X011		
AMOUNT		
DUE		
AMOUNT		0.00
PAID		0.00
Bal		
Due		









123002603

# TOWN OF READSBORO

### PO BOX 187

### READSBORO VT 05350 clerk@readsborovt.org (802) 423-5405

Turn over to the new owner if you have sold this property.

4,941.08

PARCEL ID BILL DATE TAX YEAR ALPS010.033 07/18/2023 2023-2024

TAXES UNPAID AFTER THE DUE DATE ARE DELINQUENT. MAXIMUM INTEREST AS ALLOWED BY LAW WILL BE CHARGED IN ADDITION TO A COLLECTORS FEE OF 8%. YOUR COOPERATION IS GREATLY APPRECIATED.

Description: LAND & DWELLING Location: 379 LEBENSDORF LANE

TAX BILL

BACHAND ALCIDE BUTLER ROBIN

379 LEBENSDORF LN A-28 READSBORO VT 05350

HOUSESITE TAX INFORMATION SPAN # 513-161-10022 SCL CODE: 161 TOTAL PARCEL ACRES 1.10 HOUSESITE VALUE 210,000 HOUSESITE EDUCATION TAX 2,779.77 HOUSESITE MUNICIPAL TAX 2,161.31 HOUSESITE TOTAL TAX

FOR INCOME TAX PURPOSES

ASSESSED VALUE				HOM	ESTEA	ND.			
REAL		210,000		210,0	000				
TOTAL TAXABLE VA	LUE	210,000		210,0					
GRAND LIST VAL	UES	2,100.00		2,100.	00				
TAX RATE NAME	UNICIPAL TA TAX RATE	XES x GRAND LIST =	TAXES	TAX RATE	NAME	EDUC TAX R	ATION ATE x	TAXES GRAND LIST =	TAXES
Municipal Local Agreement	1.0189 0.0103	x2,100.00= x2,100.00=	2,139.68 21.63	HOMESTEAD I	EDUCATIO	ON 1.	3237	x2,100.00=	2,779.77
						se side for ed calculation inf			
				Payme	nts	TOTAL	EDUCA'	TION TAX	2,779.77
				1 09/1	0/2023	EDUCATION EDUCATIO			
				2 12/1	0/2023	Mun		K SUMMARY al + Education	on
	TOTAL MUNI	CIPAL TAX	2,161.31	3 03/1	0/2024		TOTAL	TAX	4,941.08
	CIPAL STAT NICIPAL NE'			4 05/1	0/2024	TOTAL STAT			

TOWN OF READSBORO **TAX YEAR** 023-2024

15T	PAYMENT	DUE				
09/1	10/2023					
(	OWNER NAM	Œ				
BACHAND	ALCIDE					
PARCEL ID						
ALPS010.	033					
AMOUNT						
DUE						
TOUOMA		0.00				
PAID		0.00				
Bal						
Due						

TOWN OF READSBORO

**TAX YEAR** 023-2024

2ND	PAYMENT DUE
12/	10/2023
	OWNER NAME
BACHANI	) ALCIDE
	PARCEL ID
ALPS010	0.033
AMOUNT	
DUE	
AMOUNT	0.00
PAID	0.00
Bal	
Due	)

TOWN OF READSBORO **TAX YEAR**023-2024

_							
3RI	PAYMENT DUE						
03/10/2024							
	OWNER NAME						
BACHAND	ALCIDE						
	PARCEL ID						
ALPS01	ALPS010.033						
AMOUNT							
DUE							
AMOUNT	0.00						
PAID	0.00						
Bal							
Due							

4TH	I PAYMENT	DUE					
05/10/2024							
(	OWNER NAM	C					
BACHAND	ALCIDE						
	PARCEL II	)					
ALPS010	.033						
AMOUNT							
DUE							
AMOUNT		0.00					
PAID		0.00					
Bal							
Due							









# TOWN OF READSBORO

### PO BOX 187

### READSBORO VT 05350 clerk@readsborovt.org (802) 423-5405

Turn over to the new owner if you have sold this property.

PARCEL ID BILL DATE TAX YEAR VTNL059. 07/18/2023 2023-2024

TAXES UNPAID AFTER THE DUE DATE ARE DELINQUENT. MAXIMUM INTEREST AS ALLOWED BY LAW WILL BE CHARGED IN ADDITION TO A COLLECTORS FEE OF 8%. YOUR COOPERATION IS GREATLY APPRECIATED.

Description: LAND & DWELLING

TAX BILL

Location: 397 TUNNEL ST

BAILEY CHARLES & SUSAN

PO BOX 222

READSBORO VT 05350

HOUSESITE TAX INFORMATION

SPAN # 513-161-10023 SCL CODE: 161

TOTAL PARCEL ACRES 1.90

HOUSESITE VALUE 199,400

HOUSESITE EDUCATION TAX 2,639.46 HOUSESITE MUNICIPAL TAX 2,052.22

HOUSESITE TOTAL TAX 4,691.68

FOR INCOME TAX PURPOSES

ASSESSED VALUE				HOMESTE	AD.		
REAL		199,400		199,400			
TOTAL TAXABLE	: VALUE	199,400		199,400			
GRAND LIST	VALUES	1,994.00		1,994.00			
MAY DAME NAME	MUNICIPAL TA	KES k GRAND LIST =	TAXES	TAX RATE NAME		CATION TAXES RATE * GRAND I	IST = TAXES
Municipal Local Agreement	1.0189 0.0103	x1,994.00= x1,994.00=		HOMESTEAD EDUCATION		1.3237 x1,99	
				Payments	TOTAL	EDUCATION TAX	2,639.46
				1 09/10/2023		N STATE PAYMEN	
				2 12/10/2023	Mu	TAX SUMMA nicipal + Ed	
N	TOTAL MUNIC		2,052.22	3 03/10/2024 4 05/10/2024		TOTAL TAX ATE PAYMENT	4,691.68
	MUNICIPAL NET	TAX DUE				NET TAX DUE	

### TOWN OF READSBORO **TAX YEAR** 023-2024

1ST	PAYMENT DUE			
09/	10/2023			
	OUTLIED MANUE			
,	OWNER NAME			
BAILEY C	HARLES & SUSAN			
	PARCEL ID			
VTNL059.				
AMOUNT				
DUE				
TUUOMA	0.00			
PAID	0.00			
Bal				
Due	]			

#### TOWN OF READSBORO TAX YEAR 023-2024

2NE	PAYMENT DUE		
12/	10/2023		
	OWNER NAME		
BAILEY	CHARLES & SUSAN		
	PARCEL ID		
VTNL059	VTNL059.		
AMOUNT			
DUE			
TRUOMA	0.00		
PAID			
Bal			
Due			

#### TOWN OF READSBORO **TAX YEAR**023-2024

3RI	PAYMENT DUE			
03	03/10/2024			
	OWNER NAME			
BAILEY	CHARLES & SUSAN			
	PARCEL ID			
VTNL05	9.			
AMOUNT				
DUE				
AMOUNT	0.00			
PAID	0.00			
Bal				
Due				

4TH	PAYM	ENT	DUE	<u>'</u>
05	/10/2	024		
C	WNER	NAM	Œ	
BAILEY C	HARLES	& S	USAN	
	PARCE	LI	D	
VTNL059				
AMOUNT				
DUE				
THUOMA			0	0.0
PAID			٠.	00
Bal				
Due				









# TOWN OF READSBORO

### PO BOX 187

### READSBORO VT 05350 clerk@readsborovt.org (802) 423-5405

Turn over to the new owner if you have sold this property.

PARCEL ID BILL DATE TAX YEAR T30X630. 07/18/2023 2023-2024

TAXES UNPAID AFTER THE DUE DATE ARE DELINQUENT. MAXIMUM INTEREST AS ALLOWED BY LAW WILL BE CHARGED IN ADDITION TO A COLLECTORS FEE OF 8%. YOUR COOPERATION IS GREATLY APPRECIATED.

Description: LAND & DWELLING Location: 1548 BRANCH HILL RD

TAX BILL

BAKER JOHN A MARTIN SUZETTE M 243 UNION STREET NORTH ADAMS MA 02147 SPAN # 513-161-10732 SCL CODE: 161 TOTAL PARCEL ACRES 10.20

FOR INCOME TAX PURPOSES

ASSESSED	VALUE	NONHOMESTEAD
REAL	377,300	377,300
TOTAL TAXABLE VALUE	377,300	377,300
GRAND LIST VALUES	3,773.00	3,773.00
MINITOTEX	T. TAYES	EDITCATION TAYES

	MUNICIPAL T	AXES						El	UCATIO	N TAXE	S	$\overline{}$
TAX RATE NAME	TAX RATE	x GRAND	LIST =	TAXES	TAX	RATE	NAME	TAX	RATE	x GRA	ND LIST =	TAXES
Municipal Local Agreement	1.0189 0.0103		773.00= 773.00=	3,844.30 38.86		OMESTE	AD EDU	CATION	1.4391	х	3,773.00=	5,429.72
								erse side for calculation				
						Payme	nts	TOTA	L EDUC	CATION	TAX	5,429.72
					1	09/	10/202	EDUCATION EDUCAT				
					2	12/	10/202	3	11	AX SU	MMARY	
								M	unici	pal +	Educat	ion
	TOTAL MUNI	CTDAT. 1	יאע	3,883.16	3	03/	10/202	4	TOTA	L TAX		9,312.88
м	UNICIPAL STAT			3,000,10	4	05/	10/202	TOTAL ST	ATE P	AYMENT	1	
	MUNICIPAL NE				-	05/.	10/202	TOTAL	NET TA	X DUE		

#### DETACH THE STUBS BELOW AND RETURN WITH YOUR PAYMENT

### TOWN OF READSBORO **TAX YEAR** 023-2024

1ST	PAYMENT	DUE				
09/1	09/10/2023					
(	OWNER NAM	Œ				
BAKER JO	HN A					
PARCEL ID						
T30X630.						
AMOUNT						
DUE						
TOUOMA		0.00				
PAID						
Bal						
Due						

### TOWN OF READSBORO **TAX YEAR** 023-2024

2NE	PAYMENT	DUE			
12/	12/10/2023				
	OWNER NAM	E			
BAKER (	JOHN A				
	PARCEL II	)			
T30X630	).				
AMOUNT					
DUE					
TRUOMA		0.00			
PAID					
Bal					
Due					

#### TOWN OF READSBORO **TAX YEAR**023-2024

3RI	PAYMENT DUE				
03,	03/10/2024				
	OWNER NAME				
BAKER J	OHN A				
	PARCEL ID				
T30X63	0.				
AMOUNT					
DUE					
AMOUNT	0.00				
PAID	0.00				
Bal					
Due					

<b>4</b> TH	PAY	<b>ÆNT</b>	DUE		
05	05/10/2024				
C	WNER	NAM	£		
BAKER JO	HN A				
	PARCI	EL II	)		
T30X630					
AMOUNT					
DUE					
THUOMA			0.00		
PAID			0.00		
Bal					
Due				J	







# TOWN OF READSBORO

# PO BOX 187

### READSBORO VT 05350 clerk@readsborovt.org (802) 423-5405

Turn over to the new owner if you have sold this property.

PARCEL ID	BILL DATE	TAX YEAR
T14X650.	07/18/2023	2023-2024
(		

TAXES UNPAID AFTER THE DUE DATE ARE DELINQUENT. MAXIMUM INTEREST AS ALLOWED BY LAW WILL BE CHARGED IN ADDITION TO A COLLECTORS FEE OF 8%. YOUR COOPERATION IS GREATLY APPRECIATED.

Description: LAND & CAMP Location: 296 TURNER RD

TAX BILL

BARBER GABRIEL P BARBER ELIZABETH F 10 WOODFIELD ROAD HYDE PARK NY 12538

SPAN # 513-161-10352 SCL CODE: 161 TOTAL PARCEL ACRES 32.10

FOR INCOME TAX PURPOSES

ASSESSED	VALUE	NONHOMESTEAD
REAL	95,400	95,400
EXEMPTION		
LAND USE	35,700	35 <b>,</b> 700
TOTAL TAXABLE VALUE	59,700	59,700
GRAND LIST VALUES	597.00	597.00

	MUNICIPAL TAXES				EDUCATION TAXES					$\overline{}$				
TAX RATE NAME	TAX RATE	x GRAND	LIST =	TAXES	TAX	RATE	NAME	Т	AX RAT	E x	GRAI	ND LIST	r =	TAXES
Municipal Local Agreement	1.0189 0.0103		97.00= 97.00=	608.27 6.15	NONH	OMESTE	AD EDU	JCATION	1.43	91		x597.0	0=	859.14
								erse side f calculatio						
						Payme	ents	TO	TAL ED	UCA:	rion	TAX		859.14
					1	09/	10/202	3 EDUCAT	ION ST	ATE	PAY	MENT		
								EDUC.	ATION	NET	TAX	DUE		
					2	12/	10/202	3		ΤΑX	SU	MMARY		
									Munio	ipa	1 +	Educ	ation	1
				614 40	3	03/	10/202	4	TO	TAL	TAX			1,473.56
	TOTAL MUNI			614.42				TOTAL	STATE	PAYI	ме. МТ			·
MU	UNICIPAL STAT				4	05/	10/202	4						
	MUNICIPAL NE	T TAX D	UE					TOTA	L NET	TAX	DUE			

#### DETACH THE STUBS BELOW AND RETURN WITH YOUR PAYMENT

### TOWN OF READSBORO **TAX YEAR** 023-2024

1ST	PAYMEN	ΙT	DUE	
09/	10/2023	3		
	OWNER N	IAM	Œ	
BARBER	GABRIEL	Ρ		
	PARCEL	II	)	
T14X650.				
AMOUN				
DUE				
THUOMA			0	0.0
PAID			0.	
Bal				
Due				

### TOWN OF READSBORO **TAX YEAR** 023-2024

2ND	PAYMENT DUE
12/	10/2023
	OWNER NAME
BARBER	GABRIEL P
	PARCEL ID
T14X650	).
TRUDOMA	
DUE	
TRUDOMA	0.00
PAID	
Bal	
Due	

#### TOWN OF READSBORO **TAX YEAR**023-2024

3RI	PAYMEN	T	DUE `
03,	/10/2024		
	OWNER N	AΜ	E
BARBER	GABRIEL	Ρ	
	PARCEL	II	)
T14X65	0.		
AMOUNT			
DUE			
AMOUNT			0.00
PAID			0.00
Bal			
Due			

<b>4</b> TH	I PAYMEI	NT	DUE	_
05	/10/202	4		
0	OWNER N.	AMI	2	
BARBER	GABRIEL	Ρ		
	PARCEL	II	)	
T14X650				
AMOUNT				
DUE				
AMOUNT			0.00	
PAID			0.00	
Bal				
Due				J







# TOWN OF READSBORO

### PO BOX 187

### READSBORO VT 05350 clerk@readsborovt.org (802) 423-5405

Turn over to the new owner if you have sold this property.

2023	2023-	-2024
	2023	2023 2023-

TAXES UNPAID AFTER THE DUE DATE ARE DELINQUENT. MAXIMUM INTEREST AS ALLOWED BY LAW WILL BE CHARGED IN ADDITION TO A COLLECTORS FEE OF 8%. YOUR COOPERATION IS GREATLY APPRECIATED.

Description: LAND

Location: GOLD MINE RD

TAX BILL

BARNARD DAVID P. 115 ELM AVENUE DELMAR NY 12054

SPAN # 513-161-10854 SCL CODE: 161 TOTAL PARCEL ACRES 20.00

FOR INCOME TAX PURPOSES

ASSESSED V	ALUE	NONHOMESTEAD
REAL	41,000	41,000
TOTAL TAXABLE VALUE	41,000	41,000
IOIAL IMABLE VALUE	41,000	41,000
GRAND LIST VALUES	410.00	410.00

Municipal 1.0189 x410.00= 417.75 Local Agreement 0.0103 x410.00= 4.22 NONHOMESTEAD EDUCATION 1.4391 x410.00= 590.0  See reverse side for education tax rate calculation information.  Payments TOTAL EDUCATION TAX 590.0  1 09/10/2023 EDUCATION STATE PAYMENT EDUCATION NET TAX DUE  2 12/10/2023 TAX SUMMARY Municipal + Education	( GRAND LIST	VALUES	410.00				110.00
Municipal   1.0189		MUNICIPAL TA	XES			EDUCATION TAXE:	5
Local Agreement 0.0103 x410.00= 4.22 NONHOMESTEAD EDUCATION 1.4391 x410.00= 590.00  See reverse side for education tax rate calculation information.    Payments   TOTAL EDUCATION TAX   590.00	TAX RATE NAME	TAX RATE	x GRAND LIST =	TAXES	TAX RATE NAME	TAX RATE x GRA	ND LIST = TAXES
See reverse side for education tax rate calculation information.    Payments	Municipal	1.0189	x410.00=	417.75			
TOTAL MUNICIPAL TAX MUNICIPAL STATE PAYMENT  TOTAL STATE PAYMENT  4 05/10/2024  TAX PAYMENT  TOTAL EDUCATION TAX 590.0  EDUCATION STATE PAYMENT  EDUCATION NET TAX DUE  TAX SUMMARY  Municipal + Education  TOTAL TAX 1,012.0  TOTAL STATE PAYMENT	Local Agreement	0.0103	x410.00=	4.22	NONHOMESTEAD EDUCAT	TION 1.4391	x410.00= 590.03
1							
EDUCATION NET TAX DUE  2 12/10/2023 TAX SUMMARY  Municipal + Education  TOTAL MUNICIPAL TAX 421.97 MUNICIPAL STATE PAYMENT  4 05/10/2024 TOTAL STATE PAYMENT  TOTAL STATE PAYMENT					Payments	TOTAL EDUCATION	<b>TAX</b> 590.03
2   12/10/2023   TAX SUMMARY   Municipal + Education					1 09/10/2023	EDUCATION STATE PAY	MENT
TOTAL MUNICIPAL TAX MUNICIPAL TAX MUNICIPAL STATE PAYMENT  4 05/10/2024  MUNICIPAL STATE PAYMENT  TOTAL STATE PAYMENT  MUNICIPAL STATE PAYMENT						EDUCATION NET TAX	DUE
TOTAL MUNICIPAL TAX 421.97 MUNICIPAL STATE PAYMENT 4 05/10/2024 TOTAL TAX 1,012.0					2 12/10/2023	TAX SU	MMARY
TOTAL MUNICIPAL TAX 421.97 MUNICIPAL STATE PAYMENT  4 05/10/2024  TOTAL TAX 1,012.0						Municipal +	Education
MUNICIPAL STATE PAYMENT  4 05/10/2024  TOTAL STATE PAYMENT				401 00		TOTAL TAX	1,012.00
MUNICIPAL STATE PAIMENT 4 05/10/2024	_			421.97		TOTAL STATE DAVMENT	•
MUNICIPAL NET TAX DUE TOTAL NET TAX DUE	N	MUNICIPAL STATI	E PAYMENT		4 05/10/2024		
		MUNICIPAL NET	TAX DUE			TOTAL NET TAX DUE	

#### DETACH THE STUBS BELOW AND RETURN WITH YOUR PAYMENT

### TOWN OF READSBORO TAX YEAR 023-2024

1ST PAYMENT DUE 09/10/2023 OWNER NAME BARNARD DAVID P. PARCEL ID T07X170. TUUOMA DUE THUUMA 0.00 PAID Bal Due

### TOWN OF READSBORO **TAX YEAR** 023-2024

2ND PAYMENT DUE 12/10/2023 OWNER NAME BARNARD DAVID P. PARCEL ID T07X170. AMOUNT DUE THUUMA 0.00 PAID Bal Due

### TOWN OF READSBORO **TAX YEAR**023-2024

3RD PAYMENT DUE 03/10/2024 OWNER NAME BARNARD DAVID P. PARCEL ID T07X170. AMOUNT DUE AMOUNT 0.00 PAID Bal Due

<b>4</b> TH	PAYM	ENT	DUE '
05,	/10/20	24	
C	WNER I	NAM	3
BARNARD	DAVID	P.	
	PARCE	L II	
T07X170.			
AMOUNT			
DUE			
AMOUNT	·		0.00
PAID			0.00
Bal			
Due			











# TOWN OF READSBORO

### PO BOX 187

### READSBORO VT 05350 clerk@readsborovt.org (802) 423-5405

Turn over to the new owner if you have sold this property.

PARCEL ID BILL DATE | TAX YEAR T07X750. 07/18/2023 2023-2024

TAXES UNPAID AFTER THE DUE DATE ARE DELINQUENT. MAXIMUM INTEREST AS ALLOWED BY LAW WILL BE CHARGED IN ADDITION TO A COLLECTORS FEE OF 8%. YOUR COOPERATION IS GREATLY APPRECIATED.

Description: LAND & DWELLING Location: 488 GOLD MINE RD

TAX BILL

BARNARD SANDY MARQUIS CHERYL 488 GOLD MINE RD READSBORO VT 05350

HOUSESITE TAX INFORMATION SPAN # 513-161-10034 SCL CODE: 161 TOTAL PARCEL ACRES 11.50 HOUSESITE VALUE 110,500 HOUSESITE EDUCATION TAX 1,462.69 HOUSESITE MUNICIPAL TAX 1,137.27 HOUSESITE TOTAL TAX 2,599.96

FOR INCOME TAX PURPOSES

	HOMESTE	AD	
600	128,600		
	128,600		
. 00	1,286.00		
T = TAX	ES TAX RATE NAME	EDUCATION TAXES TAX RATE x GRAND LIST =	TAXES
		ON 1.3237 x1,286.00=	1,702.28
	Payments	TOTAL EDUCATION TAX	1,702.28
	1 09/10/2023	EDUCATION STATE PAYMENT EDUCATION NET TAX DUE	
	2 12/10/2023		on
1 222			3,025.80
1,323		TOTAL STATE PAYMENT	
	03/10/2024	TOTAL NET TAX DUE	
6	00= 1,310 00= 13	128,600  128,600  128,600  1,286.00  1,286.00  1,310.27  HOMESTEAD EDUCATION  See reve tax rate  Payments  1 09/10/2023  2 12/10/2023  1,323.52	1,323.52  128,600  1,286.00  1,286.00  EDUCATION TAXES TAX RATE NAME TAX RATE x GRAND LIST =  1,310.27 13.25  See reverse side for education tax rate calculation information.  Payments 1 09/10/2023 EDUCATION TAX EDUCATION TAX EDUCATION STATE PAYMENT EDUCATION NET TAX DUE  2 12/10/2023 TAX SUMMARY Municipal + Education TOTAL TAX TOTAL STATE PAYMENT

### TOWN OF READSBORO **TAX YEAR** 023-2024

$\overline{}$		$\overline{}$
1ST	PAYMENT D	UE
09/	10/2023	
(	OWNER NAME	
BARNARD	SANDY	
	PARCEL ID	
T07X750.		
INUOMA	1	
DUE		
TUUOMA		0.00
PAID		
Bal		
Due		

### TOWN OF READSBORO **TAX YEAR** 023-2024

2NE	PAYMENT	DUE
12/	10/2023	
	OWNER NAM	Œ
BARNARI	SANDY	
	PARCEL I	D
T07X750	0.	
AMOUNT		
DUE		
TRUOMA		0.00
PAID		
Bal		
Due		

#### TOWN OF READSBORO **TAX YEAR**023-2024

3RI	PAYMENT DUE
03,	/10/2024
	OWNER NAME
BARNARD	SANDY
	PARCEL ID
T07X75	0.
AMOUNT	
DUE	
AMOUNT	0.00
PAID	0.00
Bal	
Due	

<b>4</b> TH	PAYMEN	T DUE
05	/10/2024	4
C	WNER NA	ME
BARNARD	SANDY	
	PARCEL	ID
T07X750		
AMOUNT		
DUE		
AMOUNT		0.00
PAID		0.00
Bal		
Due		











# TOWN OF READSBORO

### PO BOX 187

### READSBORO VT 05350 clerk@readsborovt.org (802) 423-5405

Turn over to the new owner if you have sold this property.

PARCEL ID	BILL DATE	TAX YEAR
T23X810.	07/18/2023	2023-2024

TAXES UNPAID AFTER THE DUE DATE ARE DELINQUENT. MAXIMUM INTEREST AS ALLOWED BY LAW WILL BE CHARGED IN ADDITION TO A COLLECTORS FEE OF 8%. YOUR COOPERATION IS GREATLY APPRECIATED.

Description: LAND & DWELLING Location: 1632 KING HILL RD

TAX BILL

 SPAN # 513-161-10040
 SCL CODE: 161

 TOTAL PARCEL ACRES
 5.38

BARTOSECWZ MICHAEL SILULU NANCY 7700E 13 ST. N UNIT 34 WICHITA KS 67206

FOR INCOME TAX PURPOSES

ASSESSED	VALUE	NONHOMESTEAD
REAL	165,700	165,700
TOTAL TAXABLE VALUE	165,700	165,700
GRAND LIST VALUES	1,657.00	1,657.00

GRAND LIST	VALUES	1,657.00				1.	, 637.00	
	MUNICIPAL T	AXES			EDUCA	TION TAXES		$\overline{}$
TAX RATE NAME	TAX RATE	x GRAND LIST =	TAXES	TAX RATE NAME	TAX RAT	E x GRAND	LIST =	TAXES
Municipal	1.0189	x1,657.00=	1,688.30					
Local Agreement	0.0103	x1,657.00=	17.07	NONHOMESTEAD EDUCA	ATION 1.4	391 x1,6	557.00=	2,384.59
					se side for educ alculation info			
				Payments	TOTAL E	DUCATION TA	AX	2,384.59
				1 09/10/2023	EDUCATION S			
					EDUCATION	NET TAX D	UE	
				2 12/10/2023		TAX SUMM	ARY	
					Muni	cipal + E	ducation	
	MOMAT AND	TOTONT MAY	1,705.37	3 03/10/2024	T	TAL TAX	4	,089.96
,	MUNICIPAL STA	ICIPAL TAX	1,700.57	_	TOTAL STATE	PAYMENT		
•	MUNICIPAL N			4 05/10/2024	TOTAL NET	TAX DIE		
	MUNICIPAL N	EI IWV DOF			TOTAL NET	IAN DUE		

#### DETACH THE STUBS BELOW AND RETURN WITH YOUR PAYMENT

# TOWN OF READSBORO TAX YEAR 023-2024

TOWN OF READSBORO
TAX YEAR 023-2024

<b>1ST</b>	PAYMENT DUE
09/1	10/2023
(	OWNER NAME
BARTOSEC	WZ MICHAEL
	PARCEL ID
T23X810.	
AMOUNT	
DUE	
TUUOMA	0.00
PAID	0.00
Bal	

2NE	PAYMENT DUE						
12/	10/2023						
	OWNER NAME						
BARTOSI	ECWZ MICHAEL						
PARCEL ID							
T23X810.							
AMOUNT							
DUE							
AMOUNT	0.00						
PAID							
Bal							
Due	)						

# TOWN OF READSBORO TAX YEAR023-2024

3RI	PAYMENT DUE
03,	/10/2024
	OWNER NAME
BARTOSE	CWZ MICHAEL
	PARCEL ID
T23X81	0.
AMOUNT	
DUE	
AMOUNT	0.00
PAID	0.00
Bal	
Due	

4TH	PAYME	NT	DUE	`
05.	/10/202	24		
C	WNER N	AMI	C	
BARTOSEC	WZ MICHA	EL		
	PARCEL	II	)	
T23X810.				
AMOUNT				
DUE				
AMOUNT			0.00	
PAID			0.00	
Bal				
Due				ر
				_









# TOWN OF READSBORO

### PO BOX 187

### READSBORO VT 05350 clerk@readsborovt.org (802) 423-5405

Turn over to the new owner if you have sold this property.

PARCEL ID	BILL DATE	TAX YEAR
ALPS010.046	07/18/2023	2023-2024

TAXES UNPAID AFTER THE DUE DATE ARE DELINQUENT. MAXIMUM INTEREST AS ALLOWED BY LAW WILL BE CHARGED IN ADDITION TO A COLLECTORS FEE OF 8%. YOUR COOPERATION IS GREATLY APPRECIATED.

Description: LAND

Location: 989 VT ROUTE 100

TAX BILL

BARTOSEWCZ CRAIG BARTOSEWCZ CINDY 1549 KING HILL ROAD READSBORO VT 05350 
 SPAN # 513-161-10608
 SCL CODE: 161

 TOTAL PARCEL ACRES
 3.00

FOR INCOME TAX PURPOSES

ASSESSED VA	ASSESSED VALUE			
REAL	15,700	15,700		
TOTAL TAXABLE VALUE	15,700	15,700		
GRAND LIST VALUES	157.00	157.00		
MINITOTRAL M	A UTIC	EDUCATION TAVES		

	MUNICIPAL T	AXES							EDUCA	ATION	TAXE	S	
TAX RATE NAME	TAX RATE	x GRAND	LIST =	TAXES	TAX	RATE	NAME	7	TAX RA	TE	x GRA	ND LIST =	TAXES
Municipal	1.0189	x1	57.00=	159.96									
Local Agreement	0.0103	x1	57.00=	1.62	NONHO	OMESTE	AD EDU	CATION	1.4	4391		x157.00=	225.94
						-		erse side f calculatio					
						Payme	nts	TO	TAL E	EDUCA	TION	TAX	225.94
					1	09/	10/202	3 EDUCAT	ION S	STATE	PAY	MENT	
								EDUC	ATION	NEI	XAT T	DUE	
					2	12/	10/202	3		ΠΆ	X SU	MMARY	
									Mun:	icip	al +	Educati	on
	TOTAL MUNI	CIDAL M	3 V	161.58	3	03/	10/202	4	T	OTAL	TAX		387.52
M	TOTAL MONI UNICIPAL STA			101.50				TOTAL	STATE	E PAY	MENT	1	
M	MUNICIPAL SIA:				4	05/	10/202		L NET	ቦ ጥልን	יווח ז		
	MONICIPAL NE	I IAX D	OE					1012	T WE	· iAz	. 505	I	

#### DETACH THE STUBS BELOW AND RETURN WITH YOUR PAYMENT

# TOWN OF READSBORO TAX YEAR 023-2024

1ST	PAYMENT	DUE							
09/1	09/10/2023								
	OWNER NAM	ΙE							
BARTOSEWCZ CRAIG									
:	PARCEL II	)							
ALPS010.046									
AMOUNT									
DUE									
TOUOMA		0.00							
PAID		0.00							
Bal									
Due									

# TOWN OF READSBORO TAX YEAR 023-2024

2NI	PAYMENT DUE							
12/	12/10/2023							
	OWNER NAME							
BARTOSI	EWCZ CRAIG							
	PARCEL ID							
ALPS01	ALPS010.046							
AMOUNT								
DUE								
TRUDOMA	0.00							
PAID	0.00							
Bal								
Due	_							


# TOWN OF READSBORO TAX YEAR023-2024

3RI	PAYMENT DUE
03,	/10/2024
	OWNER NAME
BARTOSE	WCZ CRAIG
	PARCEL ID
ALPS01	0.046
AMOUNT	
DUE	
AMOUNT	0.00
PAID	0.00
Bal	
Due	

4TH	I P	MYA	ENT	DU	E	
05	/1	0/20	24			
C	IWC	NER I	MAN	E		
BARTOSEW	CZ	CRAI	G			
	PA	RCE	LI	D		
ALPS010	.04	6				
AMOUNT						
DUE						
AMOUNT				Λ	.00	
PAID				U	.00	
Bal						
Due						ر











# TOWN OF READSBORO

### PO BOX 187

### READSBORO VT 05350 clerk@readsborovt.org (802) 423-5405

Turn over to the new owner if you have sold this property.

 PARCEL ID
 BILL DATE
 TAX YEAR

 T23X700.
 07/18/2023
 2023-2024

TAXES UNPAID AFTER THE DUE DATE ARE DELINQUENT. MAXIMUM INTEREST AS ALLOWED BY LAW WILL BE CHARGED IN ADDITION TO A COLLECTORS FEE OF 8%. YOUR COOPERATION IS GREATLY APPRECIATED.

Description: LAND & DWELLING Location: 1549 KING HILL RD

TAX BILL

BARTOSEWCZ CRAIG A
BARTOSEWCZ CINDY G
1549 KING HILL RD
READSBORO VT 05350

HOUSESITE TAX INFORMATION
SPAN # 513-161-10038 SCL CODE: 161
TOTAL PARCEL ACRES 135.12
HOUSESITE VALUE 214,600
HOUSESITE EDUCATION TAX 2,840.66
HOUSESITE MUNICIPAL TAX 2,208.66
HOUSESITE TOTAL TAX 5,049.32

FOR INCOME TAX PURPOSES

		TOR	INCOME IAN FUNFOSES
ASSESSED	VALUE	HOMESTEAD	NONHOMESTEAD
REAL	429,100	387,200	41,900
EXEMPTION			
LAND USE	89 <b>,</b> 600	89 <b>,</b> 600	
TOTAL TAXABLE VALUE	339,500	297,600	41,900
GRAND LIST VALUES	3,395.00	2,976.00	419.00

MUNICIPAL TAXES									ED	UCATIO	N TAX	ES		$\overline{}$
TAX RATE NAME	TAX RATE	x GRAND	LIST =	TAXES	TAX	RATE	NAME		TAX	RATE	x GR	AND	LIST =	TAXES
Municipal Local Agreement	1.0189 0.0103		95.00= 95.00=	3,459.16 34.97				CION CATION		1.3237 1.4391			76.00= 19.00=	3,939.33 602.98
								erse sid calcula						
						Payme	nts		TOTA	L EDUC	CATIO	N TA	ХХ	4,542.31
					1	09/	10/202	J		N STA: ION NI				
					2	12/	10/202	3		1	AX S	UMM	ARY	
					3	02/	10/202	1	M	unici	pal	+ E	ducati	
	TOTAL MUNI	CIPAL T	AX	3,494.13	5	037	10/202				L TA			8,036.44
M	UNICIPAL STAT				4	05/	10/202	4		ATE PA				
	MUNICIPAL NE	T TAX D	UE					TC	TAL	NET T	AX DU	F:		

#### DETACH THE STUBS BELOW AND RETURN WITH YOUR PAYMENT

# TOWN OF READSBORO TAX YEAR 023-2024

1ST	PAYMENT DUE				
09/	10/2023				
(	OWNER NAME				
BARTOSEWCZ CRAIG A					
	PARCEL ID				
T23X700.					
AMOUNT					
DUE					
TUNOMA	0.00				
PAID	0.00				
Bal					
Due	,				

# TOWN OF READSBORO TAX YEAR 023-2024

2NE	PAYMENT DUE				
12/	10/2023				
	OWNER NAME				
BARTOSI	EWCZ CRAIG A				
PARCEL ID					
T23X700.					
AMOUNT					
DUE					
AMOUNT	0.00				
PAID	<b>0.</b> 00				
Bal					
Due	<i></i>				

# TOWN OF READSBORO TAX YEAR023-2024

3RI	PAYMENT DUE							
03/10/2024								
OWNER NAME								
BARTOSE	WCZ CRAIG A							
	PARCEL ID							
T23X70	0.							
AMOUNT								
DUE								
AMOUNT	0.00							
PAID	0.00							
Bal								
Due								

<b>4</b> TH	E	PAYMEN	IT	DUE				
05/10/2024								
C	W	NER NA	M	2				
BARTOSEW	CZ	CRAIG	Α					
	P <i>F</i>	ARCEL	II	)				
T23X700.								
TRUOMA								
DUE								
TUUOMA				0.00				
PAID				0.00				
Bal								
Due								











# TOWN OF READSBORO

### PO BOX 187

### READSBORO VT 05350 clerk@readsborovt.org (802) 423-5405

Turn over to the new owner if you have sold this property.

PARCEL ID	BILL DATE	TAX YEAR
T30X250.	07/18/2023	2023-2024

TAXES UNPAID AFTER THE DUE DATE ARE DELINQUENT. MAXIMUM INTEREST AS ALLOWED BY LAW WILL BE CHARGED IN ADDITION TO A COLLECTORS FEE OF 8%. YOUR COOPERATION IS GREATLY APPRECIATED.

Description: LAND Location: SMITH DRIVE

TAX BILL

SPAN # 513-161-10041 SCL CODE: 161 TOTAL PARCEL ACRES

42.15

BARTOSEWCZ CRAIG AND CINDY

1632 KING HILL RD READSBORO VT 05350

FOR INCOME TAX PURPOSES

		TON INCOME TIM FOR OBED
ASSESSED VAL	UE	NONHOMESTEAD
REAL	95,600	95,600
EXEMPTION		
LAND USE	54,100	54,100
TOTAL TAXABLE VALUE	41,500	41,500
GRAND LIST VALUES	415.00	415.00

GRAND LIST	VALUES	415.00				415.0	0
	MUNICIPAL T	AXES			EDUCATIO	N TAXES	
TAX RATE NAME	TAX RATE	x GRAND LIST =	TAXES	TAX RATE NAME	TAX RATE	x GRAND LIST =	TAXES
Municipal	1.0189	x415.00=	422.82				
Local Agreement	0.0103	x415.00=	4.27	NONHOMESTEAD EDUCA	TION 1.4391	x415.00=	597.23
					se side for educati alculation informat		
				Payments	TOTAL EDUC	ATION TAX	597.23
				1 09/10/2023	EDUCATION STAT	E PAYMENT	
					EDUCATION NE	T TAX DUE	
				2 12/10/2023	ı y	AX SUMMARY	
					Munici	pal + Educati	on
	TOTAL MIN	ICIPAL TAX	427.09	3 03/10/2024	TOTA	L TAX	1,024.32
1	MUNICIPAL STA		427.03	_	TOTAL STATE PA	YMENT	
•	MUNICIPAL N			4 05/10/2024	TOTAL NET TA	X DUE	

#### DETACH THE STUBS BELOW AND RETURN WITH YOUR PAYMENT

### TOWN OF READSBORO **TAX YEAR** 023-2024

15T	P.	AYMEN	T D	UE
09/2	L 0	/2023		
(	)W	NER N	AME	
BARTOSEW	CZ	CRAIG	AND	CINDY
	PΑ	RCEL	ID	
T30X250.				
AMOUNT				
DUE				
TRUOMA				0.00
PAID				0.00
Bal				
Due				

### TOWN OF READSBORO TAX YEAR 023-2024

2NE	PAYMENT DUE						
12/	10/2023						
	OWNER NAME						
BARTOSI	BARTOSEWCZ CRAIG AND						
	PARCEL ID						
T30X250	).						
AMOUNT							
DUE							
TUNOMA	0.00						
PAID	0.00						
Bal							
Due							

### TOWN OF READSBORO **TAX YEAR**023-2024

3RI	P	AYMEN	T D	UE Ì
03,	/10	/2024		
	OW	NER N	AME	
BARTOSE	WCZ	CRAIG	AND	CINDY
	PA	RCEL	ID	
T30X25	0.			
AMOUNT				
DUE				
AMOUNT			(	0.00
PAID				.00
Bal				
Due				

<b>4</b> TH	P	AYME	NT	DUE		`
05,	/1	0/202	24			
C	(W	VER N	AME	C		
BARTOSEW	CZ	CRAIG	AN	D CI	NDY	
	PA	RCEL	II	)		
T30X250.						
TRUOMA						
DUE						
AMOUNT				Ω	0.0	
PAID				٠.	00	
Bal						
Due						J









# TOWN OF READSBORO

### PO BOX 187

### READSBORO VT 05350 clerk@readsborovt.org (802) 423-5405

Turn over to the new owner if you have sold this property.

3,588.17

PARCEL ID BILL DATE TAX YEAR ALPS030.100 07/18/2023 2023-2024

TAXES UNPAID AFTER THE DUE DATE ARE DELINQUENT. MAXIMUM INTEREST AS ALLOWED BY LAW WILL BE CHARGED IN ADDITION TO A COLLECTORS FEE OF 8%. YOUR COOPERATION IS GREATLY APPRECIATED.

Description: LAND & DWELLING Location: 139 BERGWELT LANE

TAX BILL

BARTOSEWCZ SAMANTHA COLE MICHAEL COOPER

P.O. BOX 23

READSBORO VT 05350

HOUSESITE TAX INFORMATION SPAN # 513-161-10612 SCL CODE: 161 TOTAL PARCEL ACRES 3.60

HOUSESITE VALUE 152,500 HOUSESITE EDUCATION TAX 2,018.64 HOUSESITE MUNICIPAL TAX 1,569.53 HOUSESITE TOTAL TAX

FOR INCOME TAX PURPOSES

ASSESSED	VALUE		HOMESTEA	<b>D</b>		`
REAL	156,100		156,100			
TOTAL TAXABLE VALUE	156,100		156,100			
GRAND LIST VALUES	1,561.00		1,561.00			
MUNICIPAL TAX RATE NAME TAX RAT		TAXES	TAX RATE NAME	EDUC TAX R	ATION TAXES ATE x GRAND LIST =	TAXES
Municipal 1.01 Local Agreement 0.01	· ·	1,590.50 16.08	HOMESTEAD EDUCATION	ON 1.	3237 x1,561.00=	2,066.30
				rse side for ed calculation inf		
			Payments	TOTAL	EDUCATION TAX	2,066.30
			1 09/10/2023		STATE PAYMENT N NET TAX DUE	
			2 12/10/2023	Mun	TAX SUMMARY icipal + Educat:	ion
TOTAL M	UNICIPAL TAX	1,606.58	3 03/10/2024		TOTAL TAX	3,672.88
	TATE PAYMENT NET TAX DUE		4 05/10/2024	TOTAL STAT	E PAYMENT T TAX DUE	

### TOWN OF READSBORO **TAX YEAR** 023-2024

1ST	PAYMENT DUE							
09/10/2023								
(	OWNER NAME							
BARTOSEWCZ SAMANTHA								
PARCEL ID								
ALPS030.100								
AMOUNT								
DUE								
TOUOMA	0.00							
PAID	0.00							
Bal								
Due								

# TOWN OF READSBORO

**TAX YEAR** 023-2024

2NE	PAYMENT DUE						
12/	10/2023						
OWNER NAME							
BARTOSEWCZ SAMANTHA							
	PARCEL ID						
ALPS030.100							
AMOUNT							
DUE							
TUUOMA	0.00						
PAID	0:00						
Bal							
Due							

# TOWN OF READSBORO

**TAX YEAR**023-2024

3RI	PAYMENT DUE
03.	/10/2024
	OWNER NAME
BARTOSE	WCZ SAMANTHA
	PARCEL ID
ALPS03	0.100
AMOUNT	
DUE	
AMOUNT	0.00
PAID	0.00
Bal	
Due	

<b>4</b> TH	I PAYMENT DUE	_
05.	/10/2024	
C	OWNER NAME	
BARTOSEW	ICZ SAMANTHA	
	PARCEL ID	
ALPS030.	.100	
AMOUNT		
DUE		
AMOUNT	0.00	
PAID	0.00	
Bal		
Due		)









# TOWN OF READSBORO

### PO BOX 187

### READSBORO VT 05350 clerk@readsborovt.org (802) 423-5405

Turn over to the new owner if you have sold this property.

 PARCEL ID
 BILL DATE
 TAX YEAR

 VTNL035.
 07/18/2023
 2023-2024

TAXES UNPAID AFTER THE DUE DATE ARE DELINQUENT. MAXIMUM INTEREST AS ALLOWED BY LAW WILL BE CHARGED IN ADDITION TO A COLLECTORS FEE OF 8%. YOUR COOPERATION IS GREATLY APPRECIATED.

Description: LAND & DWELLING

TAX BILL

Location: 265 TUNNEL ST

BARUZZI RONALD
BARUZZI MARTHA
73 KNOLLWOOD DR
TINTON FALLS NJ 07724

 SPAN # 513-161-10042
 SCL CODE: 161

 TOTAL PARCEL ACRES
 0.41

FOR INCOME TAX PURPOSES

		TOTAL TRANSPORT TIME TOTAL OBER
ASSESSED V	ALUE	NONHOMESTEAD
REAL	120,500	120,500
TOTAL TAXABLE VALUE	120,500	120,500
GRAND LIST VALUES	1,205.00	1,205.00

MUNICIPAL TAXES						EDUCATION TAXES						$\overline{}$
TAX RATE NAME	TAX RATE	x GRAND	LIST =	TAXES	TAX	RATE	NAME	TAX	RATE	x GRA	ND LIST =	TAXES
Municipal Local Agreement	1.0189 0.0103		205.00= 205.00=	1,227.75 12.41		OMESTE	AD EDU	CATION	1.4391	x	:1,205.00=	1,734.12
								erse side for calculation				
						Payme	nts	TOTA	L EDUC	CATION	TAX	1,734.12
					1		10/202	EDUCATION EDUCAT				
					2	12/	10/202	3	11	AX SU	MMARY	
								M	unici	pal +	Educat	ion
	TOTAL MUNI	CTDAT T	יאע	1,240.16	3	03/	10/202	4	TOTA	L TAX		2,974.28
м	UNICIPAL STAT			1,240.10	4	05/	10/202	TOTAL ST	ATE P	YMENT	•	
	MUNICIPAL NE				1	05/.	10/202	TOTAL	NET T	X DUE	1	

#### DETACH THE STUBS BELOW AND RETURN WITH YOUR PAYMENT

# TOWN OF READSBORO TAX YEAR 023-2024

		$\overline{}$		
1ST PAYMENT DUE				
09/10/2023				
(	OWNER NAM	Œ		
BARUZZI RONALD				
:	PARCEL II	)		
VTNL035.				
AMOUNT				
DUE				
TOUOMA		0.00		
PAID		0.00		
Bal				
Due		,		

# TOWN OF READSBORO TAX YEAR 023-2024

2NE	PAYMENT DUE				
12/10/2023					
	OWNER NAME				
BARUZZ	I RONALD				
	PARCEL ID				
VTNL035	5.				
AMOUNT					
DUE					
TRUOMA	0.00				
PAID	0.00				
Bal					
Due					

# TOWN OF READSBORO TAX YEAR023-2024

3RI	PAYMENT DUE		
03/10/2024			
	OWNER NAME		
BARUZZI	RONALD		
	PARCEL ID		
VTNL03	5.		
AMOUNT			
DUE			
AMOUNT	0.00		
PAID	0.00		
Bal			
Due			

# TOWN OF READSBORO TAX YEAR 2023-2024

<b>4</b> TH	PAYMENT	DUE		
05/10/2024				
C	WNER NAM	E		
BARUZZI	RONALD			
	PARCEL II	D		
VTNL035.				
TRUOMA				
DUE				
TUUOMA		0.00		
PAID		0.00		
Bal				
Due				









123009323

# TOWN OF READSBORO

### PO BOX 187

### READSBORO VT 05350 clerk@readsborovt.org (802) 423-5405

Turn over to the new owner if you have sold this property.

PARCEL ID	BILL DATE	TAX YEAR
DH0X017.	07/18/2023	2023-2024

TAXES UNPAID AFTER THE DUE DATE ARE DELINQUENT. MAXIMUM INTEREST AS ALLOWED BY LAW WILL BE CHARGED IN ADDITION TO A COLLECTORS FEE OF 8%. YOUR COOPERATION IS GREATLY APPRECIATED.

Description: LAND Location: RUE MADELINE

TAX BILL

BAVIELLO NICHOLAS & MICHELINA

76 BYRAM RIDGE RD ARMONK NY 10504

SPAN # 513-161-10043 SCL CODE: 161 TOTAL PARCEL ACRES 1.00

FOR INCOME TAX PURPOSES

	ASSESSED VA	LUE				NONHOMESTEAD	
REAL		12,000				12,000	
MOMAL MAYADIR		12.000				10.000	
TOTAL TAXABLE	VALUE	12,000				12,000	
GRAND LIST	VALUES	120.00				120.00	,
	MUNICIPAL T	AXES			EDUCATIO	N TAXES	$\overline{}$
TAX RATE NAME	TAX RATE	x GRAND LIST =	TAXES	TAX RATE NAME	TAX RATE	x GRAND LIST =	TAXES
Municipal Local Agreement	1.0189 0.0103	x120.00= x120.00=	122.23 1.24	NONHOMESTEAD EDUCATION	1.4391	x120.00=	172.69
				See reverse side tax rate calcula			

TOTAL EDUCATION TAX 172.69 Payments EDUCATION STATE PAYMENT 09/10/2023 EDUCATION NET TAX DUE 12/10/2023 TAX SUMMARY Municipal + Education 03/10/2024 TOTAL TAX 296.16 123.47 TOTAL STATE PAYMENT 05/10/2024

TOTAL NET TAX DUE

TOTAL MUNICIPAL TAX MUNICIPAL STATE PAYMENT MUNICIPAL NET TAX DUE

DETACH THE STUBS BELOW AND RETURN WITH YOUR PAYMENT

#### TOWN OF READSBORO **TAX YEAR** 023-2024

$\overline{}$	
1ST	PAYMENT DUE
09/1	.0/2023
C	WNER NAME
BAVIELLO	NICHOLAS &
J	PARCEL ID
DH0X017.	
AMOUNT	
DUE	
TRUOMA	0.00
PAID	
Bal	
Due	

#### TOWN OF READSBORO TAX YEAR 023-2024

PAYMENT	DITE '				
PATMENT	DOR				
12/10/2023					
OWNER NAM	E				
O NICHOLAS	&				
PARCEL I	D				
	0.00				
	0.00				
	OWNER NAMED NICHOLAS  PARCEL I				

#### TOWN OF READSBORO TAX YEAR023-2024

3RI	PAYMENT DUE
03,	/10/2024
	OWNER NAME
BAVIELL	O NICHOLAS &
	PARCEL ID
DH0X01	7.
AMOUNT	
DUE	
AMOUNT	0.00
PAID	0.00
Bal	
Due	

<b>4</b> TH	PAYMENT DUE				
05,	05/10/2024				
C	WNER NAME				
BAVIELLO	NICHOLAS &				
	PARCEL ID				
DH0X017.					
TRUOMA					
DUE					
TUUOMA	0.00				
PAID	0.00				
Bal					
Due					











# TOWN OF READSBORO

### PO BOX 187

### READSBORO VT 05350 clerk@readsborovt.org (802) 423-5405

Turn over to the new owner if you have sold this property.

PARCEL ID	BILL DATE	TAX YEAR
T01X150.	07/18/2023	2023-2024
(		

TAXES UNPAID AFTER THE DUE DATE ARE DELINQUENT. MAXIMUM INTEREST AS ALLOWED BY LAW WILL BE CHARGED IN ADDITION TO A COLLECTORS FEE OF 8%. YOUR COOPERATION IS GREATLY APPRECIATED.

Description: LAND

Location: VT ROUTE 100

TAX BILL

BECKWITH JUSTIN CAMPBELL JULIAN

1828 SUGARBUSH ACCESS ROAD

WARREN VT 05674

 SPAN # 513-161-10373
 SCL CODE: 161

 TOTAL PARCEL ACRES
 2.80

FOR INCOME TAX PURPOSES

ASSESSED V	ALUE	NONHOMESTEAD
REAL	25,600	25,600
TOTAL TAXABLE VALUE	25,600	25,600
GRAND LIST VALUES	256.00	256.00

MUNICIPAL TAXES						EDUCATION TAXES								
TAX RATE NAME	TAX RATE	x GRAND	LIST =	TAXES	TAX 1	RATE	NAME		TAX	RATE	x	GRAN	D LIST =	TAXES
Municipal Local Agreement	1.0189 0.0103		56.00= 56.00=	260.83 2.64		MESTE	AD EDU	CATION	1	1.439	L		x256.00=	368.4
								erse side calculat:				n.		
					I	ayme	nts	T	'OTAL	EDU	CAI	'ION	TAX	368.43
					1	09/1	10/202	EDUCA	ATION	STA	TE	PAYM	<b>MENT</b>	
								EDU	CATI	ON N	ET	TAX	DUE	
					2	12/	10/202	3			!AX	SUN	/MARY	
									Mu	nic	ipa	1 +	Education	
		GID37 M		263.47	3	03/1	10/202	4		TOT	AL	TAX		631.88
M	TOTAL MUNI UNICIPAL STAT			203.47				TOTAL	STA	TE P	AYN	ENT		
M	MUNICIPAL STAT				4	05/1	10/202		'AL N	ET I	ΆX	DUE		

#### DETACH THE STUBS BELOW AND RETURN WITH YOUR PAYMENT

# TOWN OF READSBORO TAX YEAR 023-2024

1ST PAYMENT DUE

09/10/2023

OWNER NAME

BECKWITH JUSTIN

PARCEL ID

T01X150.

AMOUNT
DUE

AMOUNT
PAID

Bal
Due

# TOWN OF READSBORO

**TAX YEAR** 023-2024

2NE	PAYMENT DUE								
12/10/2023									
	OWNER NAME								
BECKWITH JUSTIN									
PARCEL ID									
T01X150.									
AMOUNT									
DUE									
AMOUNT	0.00								
PAID	0.00								
Bal									
Due	)								

# TOWN OF READSBORO TAX YEAR023-2024

3RD PAYMENT DUE

03/10/2024

OWNER NAME

BECKWITH JUSTIN

PARCEL ID

T01X150.

AMOUNT
DUE

AMOUNT
PAID

Bal
Due

# **TOWN OF READSBORO TAX YEAR** 2023-2024

OS/10/2024

OWNER NAME

BECKWITH JUSTIN

PARCEL ID

T01X150.

AMOUNT
DUE

AMOUNT
PAID

Bal
Due









122002444

# TOWN OF READSBORO

# PO BOX 187

### READSBORO VT 05350 clerk@readsborovt.org (802) 423-5405

Turn over to the new owner if you have sold this property.

BILL DATE	TAX YEAR
07/18/2023	2023-2024
	<b>BILL DATE</b> 07/18/2023

TAXES UNPAID AFTER THE DUE DATE ARE DELINQUENT. MAXIMUM INTEREST AS ALLOWED BY LAW WILL BE CHARGED IN ADDITION TO A COLLECTORS FEE OF 8%. YOUR COOPERATION IS GREATLY APPRECIATED.

Description: LAND Location: RUE MADELINE

TAX BILL

BEER AARON T 487 RUE MADELINE READSBORO VT 05350 
 SPAN # 513-161-10400
 SCL CODE: 161

 TOTAL PARCEL ACRES
 1.00

FOR INCOME TAX PURPOSES

[	ASSESSED VA	LUE				NONHOMESTEAD	
REAL		12,000				12,000	
TOTAL TAXABLE	VALUE	12,000				12,000	
GRAND LIST	VALUES	120.00				120.00	
	MUNICIPAL TZ	AXES			EDUCATIO	N TAXES	
TAX RATE NAME	TAX RATE	x GRAND LIST =	TAXES	TAX RATE NAME	TAX RATE	x GRAND LIST =	TAXES
Municipal	1.0189	x120.00=	122.23				
Local Agreement	0.0103	x120.00=	1.24	NONHOMESTEAD EDUCATION	1.4391	x120.00=	172.69
				See reverse sido tax rate calcula			

TOTAL MUNICIPAL TAX
MUNICIPAL STATE PAYMENT
MUNICIPAL NET TAX DUE

TOTAL STATE PAYMENT
TOTAL NET TAX DUE

#### DETACH THE STUBS BELOW AND RETURN WITH YOUR PAYMENT

123.47

# TOWN OF READSBORO TAX YEAR 023-2024

15T	PAYMENT	DUE						
09/2	10/2023							
OWNER NAME								
BEER AARON T								
PARCEL ID								
DH0X014.	DH0X014.							
AMOUNT								
DUE								
TUNOMA		0.00						
PAID								
Bal								

# TOWN OF READSBORO

TAX YEAR 023-2024

2NE	PAYMENT DUE							
12/	10/2023							
	OWNER NAME							
BEER AA	ARON T							
PARCEL ID								
DH0X014.								
AMOUNT								
DUE								
AMOUNT	0.00							
PAID								
Bal								
Due	)							

# TOWN OF READSBORO TAX YEAR023-2024

3RD PAYMENT DUE

03/10/2024

OWNER NAME

BEER AARON T

PARCEL ID

DH0X014.

AMOUNT
DUE

AMOUNT
PAID

Bal
Due

# **TOWN OF READSBORO TAX YEAR** 2023-2024

OS/10/2024

OWNER NAME

BEER AARON T

PARCEL ID

DH0X014.

AMOUNT
DUE

AMOUNT
PAID

Bal
Due



Due







L23002633

# TOWN OF READSBORO

### PO BOX 187

### READSBORO VT 05350 clerk@readsborovt.org (802) 423-5405

Turn over to the new owner if you have sold this property.

PARCEL ID BILL DATE TAX YEAR DH0X013. 07/18/2023 2023-2024

TAXES UNPAID AFTER THE DUE DATE ARE DELINQUENT. MAXIMUM INTEREST AS ALLOWED BY LAW WILL BE CHARGED IN ADDITION TO A COLLECTORS FEE OF 8%. YOUR COOPERATION IS GREATLY APPRECIATED.

Description: LAND & DWELLING Location: 487 RUE MADELINE

TAX BILL

BEER AARON T. 487 RUE MADELINE READSBORO VT 05350

HOUSESITE TAX INFORMATION SPAN # 513-161-10729 SCL CODE: 161 TOTAL PARCEL ACRES 1.00 HOUSESITE VALUE 233,000 HOUSESITE EDUCATION TAX 3,084.22 HOUSESITE MUNICIPAL TAX 2,398.02 HOUSESITE TOTAL TAX 5,482.24

FOR INCOME TAX PURPOSES

					TON INCOME TAX TON OBED	==
	ASSESSED VAL	·UE		HOMESTEA	AD	
REAL		233,000		233,000		
TOTAL TAXABLE	VALUE	233,000		233,000		
GRAND LIST	VALUES	2,330.00		2,330.00		
	MUNICIPAL TA	XES			EDUCATION TAXES	$\overline{}$
TAX RATE NAME	TAX RATE 2	k GRAND LIST =	TAXES	TAX RATE NAME	TAX RATE x GRAND LIST =	TAXES
Municipal Local Agreement	1.0189 0.0103	x2,330.00= x2,330.00=	2,374.02 24.00	HOMESTEAD EDUCATION	ON 1.3237 x2,330.00= 3	,084.22
					rse side for education calculation information.	
				Payments	TOTAL EDUCATION TAX 3,	084.22
				1 09/10/2023	EDUCATION STATE PAYMENT EDUCATION NET TAX DUE	
				2 12/10/2023	TAX SUMMARY Municipal + Education	
				3 03/10/2024	_	82.24
	TOTAL MUNIC		2,398.02		· ·	.02.23
М	UNICIPAL STATI			4 05/10/2024	TOTAL STATE PAYMENT	
	MUNICIPAL NET	TAX DUE			TOTAL NET TAX DUE	
	DET	ארט שטע כשוועכ ו	BELOW AND	PETTION WITH VO	NID DAVMENT	

TOWN OF READSBORO **TAX YEAR** 023-2024

15T	PAYMENT	DUE					
09/2	10/2023						
(	OWNER NAM	Œ					
BEER AAR	ON T.						
PARCEL ID							
DH0X013.							
AMOUNT							
DUE							
TRUOMA		0.00					
PAID		0.00					
Bal							
Due							

TOWN OF READSBORO **TAX YEAR** 023-2024

2NE	PAYMENT DUE								
12/10/2023									
	OWNER NAME								
BEER AA	ARON T.								
PARCEL ID									
DH0X013.									
AMOUNT									
DUE									
AMOUNT	0.00								
PAID									
Bal									
Due									

TOWN OF READSBORO **TAX YEAR**023-2024

3RI	PAYMENT DUE							
03.	/10/2024							
	OWNER NAME							
BEER AA	RON T.							
PARCEL ID								
DH0X01	DH0X013.							
AMOUNT								
DUE								
AMOUNT	0 00							
PAID	0.00							
Bal								
Due								
<b>PAID</b> Bal	0.00							

<b>4</b> TH	P	ΑYΝ	1E1	T	DUE				
05/10/2024									
OWNER NAME									
BEER AAR	ON '	Γ.							
	PAI	RCE	L	II	)				
DH0X013.									
AMOUNT									
DUE									
AMOUNT					0.00				
PAID					0.00				
Bal					·				
Due									









# TOWN OF READSBORO

### PO BOX 187

### READSBORO VT 05350 clerk@readsborovt.org (802) 423-5405

Turn over to the new owner if you have sold this property.

PARCEL ID BILL DATE TAX YEAR T11X525. 07/18/2023 2023-2024

TAXES UNPAID AFTER THE DUE DATE ARE DELINQUENT. MAXIMUM INTEREST AS ALLOWED BY LAW WILL BE CHARGED IN ADDITION TO A COLLECTORS FEE OF 8%. YOUR COOPERATION IS GREATLY APPRECIATED.

Description: LAND & DWELLING Location: 79 BOWEN DRIVE

TAX BILL

BELL JOHN B MUSICH CHRISTINE 243 KEARNEY AVENUE BRONX NY 10465

SPAN # 513-161-10539 SCL CODE: 161 10.00 TOTAL PARCEL ACRES HOUSESITE VALUE 261,500 HOUSESITE EDUCATION TAX 3,461.48 HOUSESITE MUNICIPAL TAX 2,691.36

HOUSESITE TAX INFORMATION

HOUSESITE TOTAL TAX 6,152.84

FOR INCOME TAX PURPOSES HOMESTEAD ASSESSED VALUE REAL 275,500 275,500 275,500 TOTAL TAXABLE VALUE 275,500 2,755.00 2,755.00 GRAND LIST VALUES

MUNICIPAL TAXES							EDUCATION TAXES							
TAX RATE NAME	TAX RATE	x GRAND	LIST =	TAXES	TAX	RATE	NAME	TAX	RATE	x GRANI	LIST =	TAXES		
Municipal Local Agreement	1.0189 0.0103		55.00= 55.00=	2,807.07 28.38		STEAD	EDUCAT	ION	1.3237	x2,	755.00=	3,646.79		
								erse side for calculation :						
						Payme	nts	TOTA	L EDUC	ATION :	'AX	3,646.79		
					1		10/202			E PAYMI				
					2	12/	10/202			AX SUM	MARY Educati	on		
	TOTAL MUN	ICIPAL T	'AX	2,835.45	3	03/	10/202	4	TOTA	L TAX		6,482.24		
M	MUNICIPAL STA' MUNICIPAL NE				4	05/	10/202	TOTAL ST						

#### DETACH THE STUBS BELOW AND RETURN WITH YOUR PAYMENT

#### TOWN OF READSBORO TAX YEAR 023-2024

		$\overline{}$
1ST	PAYMENT	DUE
09/	10/2023	
(	OWNER NAM	E
BELL JOH	N B	
	PARCEL II	)
T11X525.		
AMOUNT		
DUE		
AMOUNT		0.00
PAID		<b>0.00</b>
Bal		
Due		

### TOWN OF READSBORO TAX YEAR 023-2024

2ND PAYMENT DUE 12/10/2023 OWNER NAME BELL JOHN B PARCEL ID T11X525. AMOUNT DUE THUUMA 0.00 PAID

### TOWN OF READSBORO **TAX YEAB**023-2024

3RD PAYMENT DUE 03/10/2024 OWNER NAME BELL JOHN B PARCEL ID T11X525. AMOUNT DUE AMOUNT 0.00 PAID Bal Due

### TOWN OF READSBORO **TAX YEAR** 2023-2024

<b>4</b> TH	PAYMENT DUE
05.	/10/2024
C	WNER NAME
BELL JOH	N B
	PARCEL ID
T11X525.	•
AMOUNT	
DUE	
AMOUNT	0.00
PAID	0.00
Bal	
Due	





Bal

Due







# TOWN OF READSBORO

### PO BOX 187

### READSBORO VT 05350 clerk@readsborovt.org (802) 423-5405

Turn over to the new owner if you have sold this property.

 PARCEL ID
 BILL DATE
 TAX YEAR

 T14X090.
 07/18/2023
 2023-2024

TAXES UNPAID AFTER THE DUE DATE ARE DELINQUENT. MAXIMUM INTEREST AS ALLOWED BY LAW WILL BE CHARGED IN ADDITION TO A COLLECTORS FEE OF 8%. YOUR COOPERATION IS GREATLY APPRECIATED.

Description: LAND & DWELLING Location: 1518 BOSLEY HILL RD

TAX BILL

BERARD BARRY J 1356 BRANCH HILL ROAD READSBORO VT 05350

MUNICIPAL NET TAX DUE

ASSESSED VALUE

 SPAN # 513-161-10588
 SCL CODE: 161

 TOTAL PARCEL ACRES
 0.37

FOR INCOME TAX PURPOSES

NONHOMESTEAD

REAL TOTAL TAXABLE VALUE		42,200									42,2	00		
		42,200									42,2	00		
GRAND LIST	VALUES	422.00									422.	00		
TAX RATE NAME	MUNICIPAL TAXE TAX RATE x	S GRAND LIST =	TAXES	TAX	RATE	NAME		EDU TAX		N TAXE	S ND LIST =	:	TAX	≕ ES_
Municipal Local Agreement	1.0189 0.0103	x422.00= x422.00=	429.95 4.35		OMESTE	AD EDUC	ATION	1	1.4391		x422.00=		607	.30
							se side calculati							
				1	<b>Payme</b> : 09/1	nts .0/2023	EDUCA	TION	STAT	ATION E PAY T TAX	MENT		607.	30
				2	12/1	0/2023		Mu			MMARY Educat	ion		
140	TOTAL MUNICI		434.30			.0/2024	TOTAL	STA		L TAX		1	,041.	60
M	UNICIPAL STATE	PAIMENT		4	0 5 / 1	0/2024								

#### DETACH THE STUBS BELOW AND RETURN WITH YOUR PAYMENT

# TOWN OF READSBORO TAX YEAR 023-2024

<b>1ST</b>	PAYMENT DUE
09/	10/2023
	OWNER NAME
BERARD	BARRY J
	PARCEL ID
T14X090	
AMOUN	<u>t</u>
DUE	
TUUOMA	0.00
PAID	0.00
Bal	
Due	

# TOWN OF READSBORO TAX YEAR 023-2024

2NE	PAYMENT	DUE
12/	10/2023	
	OWNER NA	ME
BERARD	BARRY J	
	PARCEL I	ID.
T14X090	).	
AMOUNT		
DUE		
AMOUNT		0.00
PAID		
Bal		
Due		
Bal		

# TOWN OF READSBORO TAX YEAR023-2024

TOTAL NET TAX DUE

3RI	PAYMENT DUE
03,	/10/2024
	OWNER NAME
BERARD	BARRY J
	PARCEL ID
T14X09	0.
AMOUNT	
DUE	
AMOUNT	0.00
PAID	0.00
Bal	
Due	

# TOWN OF READSBORO TAX YEAR 2023-2024

<b>4</b> TH	PAY	MEN	T	DUE				
05	05/10/2024							
C	WNER	NA	MI	C				
BERARD	BARRY	J						
	PARC	EL	II	)				
T14X090								
TRUOMA								
DUE								
AMOUNT				0.00				
PAID				0.00				
Bal								
Due								









# TOWN OF READSBORO

### PO BOX 187

### READSBORO VT 05350 clerk@readsborovt.org (802) 423-5405

Turn over to the new owner if you have sold this property.

PARCEL ID BILL DATE TAX YEAR VMAN108. 07/18/2023 2023-2024

TAXES UNPAID AFTER THE DUE DATE ARE DELINQUENT. MAXIMUM INTEREST AS ALLOWED BY LAW WILL BE CHARGED IN ADDITION TO A COLLECTORS FEE OF 8%. YOUR COOPERATION IS GREATLY APPRECIATED.

Description: LAND & POST OFFICE

TAX BILL

Location: 6802 MAIN ST

BERARD BARRY 1356 BRANCH HILL RD READSBORO VT 05350 SPAN # 513-161-10047 SCL CODE: 161 TOTAL PARCEL ACRES 0.63

FOR INCOME TAX PURPOSES

ASSESSED V	ALUE		NONHOMESTEAD
REAL	173,600		173,600
TOTAL TAXABLE VALUE	173,600		173,600
GRAND LIST VALUES	1,736.00		1,736.00
MUNICIPAL	TAXES	EDU	UCATION TAXES

	MUNICIPAL T	VEC						EDUCATION TAXES
TAX RATE NAME	TAX RATE	x GRAND	LIST =	TAXES	TAX	RATE	NAME	E TAX RATE x GRAND LIST = TAXE
Municipal	1.0189	x1.7	36.00=	1,768.80				
Local Agreement	0.0103		36.00=	•		OMESTE	AD EDU	DUCATION 1.4391 x1,736.00= 2,498.
3		,						11.1031 11.700.00 27.1301
								everse side for education
						taz	x rate	ce calculation information.
						Payme	nts	TOTAL EDUCATION TAX 2,498.2
					1	09/	10/202	EDUCATION STATE PAYMENT
					_	037	10, 202	EDUCATION NET TAX DUE
					2	12/	10/202	TAX SUMMARY
								Municipal + Education
					3	03/	10/202	124
	TOTAL MUNI	CTPAL T	AX	1,786.68	_	/-	,	TOTAL TAX 4,284.9
M				,	1			TOTAL STATE PAYMENT
MC	JNICIPAL STAT	E PAIME	IN T.		4	05/1	10/202	024
	MUNICIPAL NE	TAX D	UE					TOTAL NET TAX DUE

#### DETACH THE STUBS BELOW AND RETURN WITH YOUR PAYMENT

### TOWN OF READSBORO **TAX YEAR** 023-2024

1ST	PAYMENT	DUE
09/	10/2023	
(	OWNER NAM	Æ
BERARD B	ARRY	
	PARCEL II	)
VMAN108.		
AMOUNT		
DUE		
TUNOMA		0.00
PAID		0.00
Bal		
Due		

# TOWN OF READSBORO

**TAX YEAR** 023-2024

2NE	PAYMENT DUE
12/	10/2023
	OWNER NAME
BERARD	BARRY
	PARCEL ID
VMAN108	3.
AMOUNT	
DUE	
TUUOMA	0.00
PAID	0.00
Bal	
Due	

### TOWN OF READSBORO TAX YEAR023-2024

3RD PAYMENT DUE 03/10/2024 OWNER NAME BERARD BARRY PARCEL ID VMAN108. AMOUNT DUE AMOUNT 0.00 PAID Bal Due

4TH	PAY	MENT	DUE	
05	/10/2	024		
C	WNER	NAM	E	
BERARD B	ARRY			
	PARCI	EL I	D	
VMAN108				
AMOUNT				
DUE				
AMOUNT			0.0	Λ
PAID			0.0	U
Bal				
Due				











# TOWN OF READSBORO

PO BOX 187

### READSBORO VT 05350 clerk@readsborovt.org (802) 423-5405

Turn over to the new owner if you have sold this property.

PARCEL ID BILL DATE | TAX YEAR T30X400. 07/18/2023 2023-2024

TAXES UNPAID AFTER THE DUE DATE ARE DELINQUENT. MAXIMUM INTEREST AS ALLOWED BY LAW WILL BE CHARGED IN ADDITION TO A COLLECTORS FEE OF 8%. YOUR COOPERATION IS GREATLY APPRECIATED.

Description: LAND & DWELLING LAND & MHO

Location: 1356 BRANCH HILL RD

TAX BILL

BERARD BARRY J 1356 BRANCH HILL RD READSBORO VT 05350

HOUSESITE TAX INFORMATION SPAN # 513-161-10049 SCL CODE: 161

79.00 TOTAL PARCEL ACRES HOUSESITE VALUE 206,900 HOUSESITE EDUCATION TAX

2,738.74 HOUSESITE MUNICIPAL TAX 2,129.41 HOUSESITE TOTAL TAX 4,868.15

FOR INCOME TAX PURPOSES

ASS	SESSED VAI		HOMESTE	AD				
REAL		342,300		342,300				
TOTAL TAXABLE VA	LUE	342,300		342 <b>,</b> 300				
GRAND LIST VAL	UES	3,423.00		3,423.00				
TAX RATE NAME	UNICIPAL TA TAX RATE	XES x GRAND LIST =	TAXES	TAX RATE NAME	EDU TAX	CATION RATE 2	TAXES  GRAND LIST =	TAXES
Municipal Local Agreement	1.0189 0.0103	x3,423.00= x3,423.00=	3,487.67 35.26	HOMESTEAD EDUCATI	CON 1	.3237	x3,423.00=	4,531.03
					rse side for e calculation in			
				Payments	TOTAL	EDUCA	TION TAX	4,531.03
				1 09/10/2023			PAYMENT TAX DUE	
				2 12/10/2023			X SUMMARY al + Educati	on.
	FOTAL MUNI	CIPAL TAX	3,522.93	3 03/10/2024	_	TOTAL	TAX	8,053.96
_	CIPAL STAT NICIPAL NE'			4 05/10/2024	TOTAL STA			

### TOWN OF READSBORO **TAX YEAR** 023-2024

1ST	PAYMENT	DUE
09/1	10/2023	
(	OWNER NAM	Œ
BERARD B	ARRY J	
	PARCEL II	)
T30X400.		
AMOUNT		
DUE		
TRUOMA		0.00
PAID		0.00
Bal		_
Due		

# TOWN OF READSBORO

**TAX YEAR** 023-2024

2ND	PAYMENT DUE						
12/	12/10/2023						
	OWNER NAME						
BERARD	BARRY J						
	PARCEL ID						
T30X400	).						
AMOUNT							
DUE							
AMOUNT	0.00						
PAID	0.00						
Bal							
Due							

# TOWN OF READSBORO

**TAX YEAR**023-2024

PAYMENT	DUE
/10/2024	
OWNER NAM	Œ
BARRY J	
PARCEL I	D
0.	
	0.00
	0.00
	/10/2024 OWNER NAM BARRY J

<b>4</b> TH	PAYMENT	DUE				
05/10/2024						
0	WNER NAM	C				
BERARD B	ARRY J					
	PARCEL II	)				
T30X400.						
THUUMA						
DUE						
TUNOMA		0.00				
PAID		0.00				
Bal						
Due						











# TOWN OF READSBORO

# PO BOX 187

READSBORO VT 05350 clerk@readsborovt.org (802) 423-5405 Turn over to the new owner if you have sold this property.

 PARCEL ID
 BILL DATE
 TAX YEAR

 T01X290.
 07/18/2023
 2023-2024

TAXES UNPAID AFTER THE DUE DATE ARE DELINQUENT. MAXIMUM INTEREST AS ALLOWED BY LAW WILL BE CHARGED IN ADDITION TO A COLLECTORS FEE OF 8%. YOUR COOPERATION IS GREATLY APPRECIATED.

Description: LAND & DWELLING Location: 4129 VT ROUTE 100

TAX BILL

BERARD CURTIS
BERARD DALLAS
PO BOX 65

READSBORO VT 05350

 SPAN # 513-161-10744
 SCL CODE: 161

 TOTAL PARCEL ACRES
 7.60

FOR INCOME TAX PURPOSES

		TON INCOME THE TONIONED
ASSESSED V	ALUE	NONHOMESTEAD
REAL	112,200	112,200
TOTAL TAXABLE VALUE	112,200	112,200
GRAND LIST VALUES	1,122.00	1,122.00
MIINTCTDAT.	TAYES	EDUCATION TAXES

	MUNICIPAL T	AXES							EDUCATION	ON TAX	KES	
TAX RATE NAME	TAX RATE	x GRAND	LIST =	TAXES	TAX	RATE	NAME	T	AX RATE	жGF	RAND LIST =	TAXES
Municipal Local Agreement	1.0189 0.0103		22.00= 22.00=	1,143.17 11.56		OMESTE	AD EDU	CATION	1.4391		x1,122.00=	1,614.67
						_		erse side fo calculation				
						Payme	nts	TO!	TAL EDU	CATIO	N TAX	1,614.67
					1		10/202	9	ION STA ATION N			
					2	12/	10/202	3			SUMMARY + Educati	on
	TOTAL MUNI	CIPAL T	'AX	1,154.73	3	03/	10/202		TOT	AL TA	X	2,769.40
M	UNICIPAL STAT MUNICIPAL NE				4	05/	10/202	4	STATE P L NET T			

#### DETACH THE STUBS BELOW AND RETURN WITH YOUR PAYMENT

# TOWN OF READSBORO TAX YEAR 023-2024

1ST PAYMENT DUE

09/10/2023

OWNER NAME

BERARD CURTIS

PARCEL ID

T01x290.

AMOUNT
DUE

AMOUNT
PAID

Bal
Due

# TOWN OF READSBORO TAX YEAR 023-2024

PAYMENT DUE							
12/10/2023							
OWNER NAME							
CURTIS							
PARCEL ID							
١.							
0.00							

# TOWN OF READSBORO TAX YEAR023-2024

3RI	PAYMENT DUE
03,	/10/2024
	OWNER NAME
BERARD	CURTIS
	PARCEL ID
T01X29	0.
AMOUNT	
DUE	
AMOUNT	0.00
PAID	0.00
Bal	
Due	_

<b>4</b> TH	PAYMENT	DUE
05.	/10/2024	
C	WNER NAM	<u>c</u>
BERARD C	URTIS	
	PARCEL II	)
T01X290.	,	
TRUOMA		
DUE		
AMOUNT		0.00
PAID		0.00
Bal		
Due		









# TOWN OF READSBORO

### PO BOX 187

### READSBORO VT 05350 clerk@readsborovt.org (802) 423-5405

Turn over to the new owner if you have sold this property.

PARCEL ID BILL DATE TAX YEAR VBRK409. 07/18/2023 2023-2024

TAXES UNPAID AFTER THE DUE DATE ARE DELINQUENT. MAXIMUM INTEREST AS ALLOWED BY LAW WILL BE CHARGED IN ADDITION TO A COLLECTORS FEE OF 8%. YOUR COOPERATION IS GREATLY APPRECIATED.

Description: LAND & DWELLING Location: 57 BRANCH HILL RD

TAX BILL

BERARD JODY 57 BRANCH HILL ROAD READSBORO VT 05350

HOUSESITE TAX INFORMATION SPAN # 513-161-10100 SCL CODE: 161 TOTAL PARCEL ACRES 0.47 HOUSESITE VALUE 82,700 HOUSESITE EDUCATION TAX 1,094.70 HOUSESITE MUNICIPAL TAX 851.14 HOUSESITE TOTAL TAX 1,945.84

FOR INCOME TAX PURPOSES

ASSESSED VAI	LUE		HOMESTEA	AD.	
REAL	82,700		82 <b>,</b> 700		
TOTAL TAXABLE VALUE	82,700		82 <b>,</b> 700		
GRAND LIST VALUES	827.00		827.00		
MUNICIPAL TAX TAX RATE NAME TAX RATE	XES × GRAND LIST =	TAXES	TAX RATE NAME	EDUCATION TAXES  TAX RATE x GRAND LIST =	TAXES
Municipal 1.0189 Local Agreement 0.0103	x827.00= x827.00=	842.62 8.52	HOMESTEAD EDUCATION	DN 1.3237 x827.00=	1,094.70
				rse side for education calculation information.	
		-	Payments	TOTAL EDUCATION TAX	1,094.70
		-	1 09/10/2023	EDUCATION STATE PAYMENT EDUCATION NET TAX DUE	
		Ī	2 12/10/2023	TAX SUMMARY	
PENALTY FOR LATE FILED HOMESTEAD DECLARATION0300	x1,094.70=	32.84	-	Municipal + Education	n
TOTAL MUNI	CTPAT, TAX	916.82	3 03/10/2024	TOTAL TAX	1,978.68
MUNICIPAL STAT			4 05/10/2024	TOTAL STATE PAYMENT	
MUNICIPAL NE	T TAX DUE			TOTAL NET TAX DUE	

#### DETACH THE STUBS BELOW AND RETURN WITH YOUR PAYMENT

#### TOWN OF READSBORO TAX YEAR 023-2024

_							
1ST	PAYMENT	DUE					
09/2	09/10/2023						
(	OWNER NAM	Œ					
BERARD J	ODY						
:	PARCEL II	)					
VBRK409.							
AMOUNT							
DUE							
TUUOMA		0.00					
PAID							
Bal							
Due							

### TOWN OF READSBORO TAX YEAR 023-2024

2ND PAYMENT DUE 12/10/2023 OWNER NAME BERARD JODY PARCEL ID VBRK409.

AMOUNT	
DUE	
TUNOMA	0.00
PAID	0.00
Bal	
Due	

#### TOWN OF READSBORO TAX YEAR023-2024

(3RI	PAYMENT DUE		
03,	03/10/2024		
	OWNER NAME		
BERARD	JODY		
	PARCEL ID		
VBRK40	9.		
AMOUNT			
DUE			
AMOUNT	0.00		
PAID	0.00		
Bal			
Due			

7 7 7	PAYMENT	DOR
05/1	0/2024	
OW	NER NAM	Œ
BERARD JOD	Y	
P	ARCEL I	D
VBRK409.		
AMOUNT		
DUE		
AMOUNT		0.00
PAID		0.00
Bal		
Due		











# TOWN OF READSBORO

### PO BOX 187

### READSBORO VT 05350 clerk@readsborovt.org (802) 423-5405

Turn over to the new owner if you have sold this property.

PARCEL ID	BILL DATE	TAX YEAR
ALPS080.001	07/18/2023	2023-2024

TAXES UNPAID AFTER THE DUE DATE ARE DELINQUENT. MAXIMUM INTEREST AS ALLOWED BY LAW WILL BE CHARGED IN ADDITION TO A COLLECTORS FEE OF 8%. YOUR COOPERATION IS GREATLY APPRECIATED.

Description: LAND

Location: VT ROUTE 100

TAX BILL

BERARD JOSEPH

1356 BRANCH HILL ROAD READSBORO VT 05350

SPAN # 513-161-10237 SCL CODE: 161 TOTAL PARCEL ACRES 4.00

FOR INCOME TAX PURPOSES

ASSESSED VA	LUE	NONHOMESTEAD
REAL	11,200	11,200
TOTAL TAXABLE VALUE	11,200	11,200
GRAND LIST VALUES	112.00	112.00
MINITOTOXI M	1 V T C	PRICATION TAVES

	MUNICIPAL TZ	AVEC						<u> </u>	DUCATIO	N TO TO TO	7	$\longrightarrow$
TAX RATE NAME	TAX RATE	x GRAND	LIST =	TAXES	TAX	RATE	NAME		X RATE		ND LIST =	TAXES
Municipal Local Agreement	1.0189 0.0103		12.00= 12.00=	114.11 1.15	NONHO	OMESTE	AD EDU	JCATION	1.4391		x112.00=	161.18
								erse side for calculation				
					1	Payme	nts		AL EDUC			161.18
								EDUCA!	TION NE	T TAX	DUE	
					2	12/	10/202	_			MMARY Education	İ
	TOTAL MUNI	CIPAL T	AX	115.26	3	03/	10/202		-	L TAX		276.44
м	UNICIPAL STAT	TE PAYME	NT		4	05/	10/202		PATE PA			
	MUNICIPAL NE	T TAX D	OE					TOTAL	NET TA	אס ספי	1	

#### DETACH THE STUBS BELOW AND RETURN WITH YOUR PAYMENT

### TOWN OF READSBORO **TAX YEAR** 023-2024

1ST PAYMENT DUE 09/10/2023 OWNER NAME BERARD JOSEPH PARCEL ID ALPS080.001 AMOUNT DUE THUUMA 0.00 PAID Bal

# TOWN OF READSBORO

**TAX YEAR** 023-2024

2NE	PAYMENT DUE				
12/	12/10/2023				
	OWNER NAME				
BERARD	JOSEPH				
	PARCEL ID				
ALPS080	0.001				
AMOUNT					
DUE					
TRUDOMA	0.00				
PAID	0.00				
Bal					
Due					

# TOWN OF READSBORO

**TAX YEAR**023-2024

3RI	PAYME	NT	DUE	
03.	/10/202	24		
	OWNER	NAN	Æ	
BERARD	JOSEPH			
	PARCE	L I	D	
ALPS08	0.001			
AMOUNT				
DUE				
AMOUNT			0.00	<u> </u>
PAID			0.00	J
Bal				
Due				

# TOWN OF READSBORO

**TAX YEAR** 2023-2024

<b>4</b> TH	PAYMENT	DUE
05,	/10/2024	
C	WNER NAM	€.
BERARD J	OSEPH	
	PARCEL II	)
ALPS080.	.001	
AMOUNT		
DUE		
AMOUNT		0.00
PAID		0.00
Bal		
Due		



Due





## TOWN OF READSBORO

### PO BOX 187

### READSBORO VT 05350 clerk@readsborovt.org (802) 423-5405

Turn over to the new owner if you have sold this property.

 PARCEL ID
 BILL DATE
 TAX YEAR

 T01X977.
 07/18/2023
 2023-2024

TAXES UNPAID AFTER THE DUE DATE ARE DELINQUENT. MAXIMUM INTEREST AS ALLOWED BY LAW WILL BE CHARGED IN ADDITION TO A COLLECTORS FEE OF 8%. YOUR COOPERATION IS GREATLY APPRECIATED.

Description: LAND

Location: READSBORO/STAMFORD LINE

TAX BILL

BERARD JOSEPH L 1356 BRANCH HILL ROAD READSBORO VT 05350 
 SPAN # 513-161-10031
 SCL CODE: 161

 TOTAL PARCEL ACRES
 7.00

FOR INCOME TAX PURPOSES

ASSESSED V	ALUE	NONHOMESTEAD
REAL	12,300	12,300
TOTAL TAXABLE VALUE	12,300	12,300
GRAND LIST VALUES	123.00	123.00
		MANAGEMEAN MANAGE

$\succeq$	MUNICIPAL TA	VEC						চা	DUCATIO	፣ መአህሮ	e -	$\longrightarrow$
TAX RATE NAME	TAX RATE	x GRAND	LIST =	TAXES	TAX	RATE	NAME		RATE		ND LIST =	TAXES
Municipal Local Agreement	1.0189 0.0103		23.00= 23.00=	125.32 1.27		OMESTE	AD EDU	JCATION	1.4391		x123.00=	177.01
								rerse side for e calculation				
						Payme	nts	TOTA	L EDUC	ATION	TAX	177.01
					1	09/	10/202	-	ON STAT			
					2	12/	10/202	:3	ίζ	AX SU	MMARY	
					3	03/	10/202				<b>Education</b>	
	TOTAL MUNI	CIPAL T	AX	126.59	3	037	10/202			L TAX		303.60
М	UNICIPAL STAT MUNICIPAL NE				4	05/	10/202		NET TA			

#### DETACH THE STUBS BELOW AND RETURN WITH YOUR PAYMENT

# TOWN OF READSBORO TAX YEAR 023-2024

1ST	PAYMENT DUE						
09/	09/10/2023						
(	OWNER NAME						
BERARD J	OSEPH L						
PARCEL ID							
г01х977.							
AMOUNT							
DUE							
AMOUNT	0.00						
PAID	0.00						
Bal							
Due	l ,						

# TOWN OF READSBORO TAX YEAR 023-2024

2ND	PAYMENT	DUE
12/	10/2023	
	OWNER NAM	Œ
BERARD	JOSEPH L	
	PARCEL I	D
T01X977	7.	
AMOUNT		
DUE		
TRUOMA		0.00
PAID		0.00
Bal		
Due		

# TOWN OF READSBORO TAX YEAR023-2024

3RI	PAYMENT DUE					
03,	/10/2024					
	OWNER NAME					
BERARD	JOSEPH L					
	PARCEL ID					
T01X97	7.					
AMOUNT						
DUE						
AMOUNT	0.00					
PAID	0.00					
Bal						
Due						

<b>4</b> TH	PAYMENT	DUE `				
05/10/2024						
C	WNER NAM	2				
BERARD J	OSEPH L					
	PARCEL II	)				
T01X977.	,					
AMOUNT						
DUE						
AMOUNT		0.00				
PAID		0.00				
Bal		•				
Due						









# TOWN OF READSBORO

#### PO BOX 187

### READSBORO VT 05350 clerk@readsborovt.org (802) 423-5405

Turn over to the new owner if you have sold this property.

PARCEL ID BILL DATE TAX YEAR T38X750. 07/18/2023 2023-2024

TAXES UNPAID AFTER THE DUE DATE ARE DELINQUENT. MAXIMUM INTEREST AS ALLOWED BY LAW WILL BE CHARGED IN ADDITION TO A COLLECTORS FEE OF 8%. YOUR COOPERATION IS GREATLY APPRECIATED.

Description: LAND & DWELLING Location: 112 WHITNEY DRIVE

TAX BILL

BERARD WILLIAM A PO BOX 113

READSBORO VT 05350

SPAN # 513-161-10050 SCL CODE: 161 12.20 TOTAL PARCEL ACRES HOUSESITE VALUE 153,500 HOUSESITE EDUCATION TAX 2,031.88 HOUSESITE MUNICIPAL TAX 1,579.82 HOUSESITE TOTAL TAX 3,611.70

HOUSESITE TAX INFORMATION

FOR INCOME TAX PURPOSES

ASSESSED VALUE				HOM	ESTEA	ND.			
REAL		170,200		170,2	00				
TOTAL TAXABLE VALUE	E	170,200		170,2					
GRAND LIST VALUE	S	1,702.00		1,702.	00				
-	CIPAL TAX X RATE x	KES K GRAND LIST =	TAXES	TAX RATE	NAME	EDUC TAX R	ATION ATE 2	TAXES GRAND LIST =	TAXES
Municipal Local Agreement	1.0189 0.0103	x1,702.00= x1,702.00=	1,734.17 17.53	HOMESTEAD E	DUCATIO	ON 1	.3237	x1,702.00=	2,252.94
						sse side for eccalculation inf			
				Paymer	nts	TOTAL	EDUCA	TION TAX	2,252.94
				1 09/1	0/2023	EDUCATION EDUCATION		PAYMENT TAX DUE	
				2 12/1	0/2023	Mur		K SUMMARY al + Educati	
TOT	AL MUNIC	CIPAL TAX	1,751.70	3 03/1	0/2024		TOTAL	TAX	4,004.64
		PAYMENT TAX DUE		4 05/1	0/2024	TOTAL STAT			

TOWN OF READSBORO **TAX YEAR** 023-2024

1ST	PAYMENT	DUE			
09/	10/2023				
(	OWNER NAM	Æ			
BERARD W	ILLIAM A				
	PARCEL II	)			
T38X750.					
AMOUNT					
DUE					
AMOUNT		0.00			
PAID					
Bal		_			
Due					

TOWN OF READSBORO **TAX YEAR** 023-2024

2NE	PAYMENT	DUE				
12/	10/2023					
	OWNER NAM	Œ				
BERARD	WILLIAM A					
	PARCEL I	D				
T38X750	T38X750.					
AMOUNT						
DUE						
AMOUNT		0.00				
PAID						
Bal						
Due						
		·				

TOWN OF READSBORO **TAX YEAR**023-2024

3RI	PAYMENT DUE
03.	/10/2024
	OWNER NAME
BERARD	WILLIAM A
	PARCEL ID
T38X75	0.
AMOUNT	
DUE	
AMOUNT	0.00
PAID	0.00
Bal	
Due	<i></i>

<b>4</b> TH	PAYMENT	DUE
05.	/10/2024	
C	WNER NAM	E
BERARD W	ILLIAM A	
	PARCEL I	D
T38X750.		
AMOUNT		
DUE		
AMOUNT		0.00
PAID		0.00
Bal		
Due		









# TOWN OF READSBORO

#### PO BOX 187

### READSBORO VT 05350 clerk@readsborovt.org (802) 423-5405

Turn over to the new owner if you have sold this property.

PARCEL ID	BILL DATE	TAX YEAR
T31X750.	07/18/2023	2023-2024
(		

TAXES UNPAID AFTER THE DUE DATE ARE DELINQUENT. MAXIMUM INTEREST AS ALLOWED BY LAW WILL BE CHARGED IN ADDITION TO A COLLECTORS FEE OF 8%. YOUR COOPERATION IS GREATLY APPRECIATED.

Description: LAND

Location: OLD COUNTY LANE

TAX BILL

BETIT MARLENE BETIT MICHELE ET AL 1475 HORN OF THE MOON RD MONTPELIER VT 05602

SCL CODE: 161 SPAN # 513-161-10053 TOTAL PARCEL ACRES 125.60

FOR INCOME TAX PURPOSES

	1011 111001111 11111 1 01111 00110
ASSESSED VALUE	NONHOMESTEAD
REAL 118,600	118,600
TOTAL TAXABLE VALUE 118,600	118,600
GRAND LIST VALUES 1,186.00	1,186.00

	MUNICIPAL T	AYES						Tr.	DUCATIO	N ጥልሄፑ	٩		= <
TAX RATE NAME	TAX RATE	x GRAND	LIST =	TAXES	TAX	RATE	NAME		RATE		ND LIST	' = TA	XES
Municipal Local Agreement	1.0189 0.0103		86.00= 86.00=	1,208.41 12.22		OMESTE	AD EDU	JCATION	1.4391	х	1,186.00	)= 1,706	6.77
								rerse side for e calculation					
						Payme	nts	TOTA	L EDUC	ATION	TAX	1,706	5.77
					1	09/	10/202	EDUCATION EDUCAT					
					2	12/	10/202	:3	ίħ	AX SU	MMARY		
					2	00/	10/000		lunici	pal +	Educa	ation	
	TOTAL MUNI	CIPAL T	AX	1,220.63	3	03/	10/202	:4	TOTA	L TAX		2,927	.40
MU	NICIPAL STAT	E PAYME	NT		4	05/	10/202	TOTAL ST	ATE PA	YMENT	ı		
	MUNICIPAL NE	TAX D	UE					TOTAL	NET TA	X DUE			

#### DETACH THE STUBS BELOW AND RETURN WITH YOUR PAYMENT

#### TOWN OF READSBORO **TAX YEAR** 023-2024

1ST	PAYMENT DUE			
09/10/2023				
(	OWNER NAME			
BETIT MA	RLENE			
	PARCEL ID			
T31X750.				
AMOUNT				
DUE				
TRUOMA	0.00			
PAID	0.00			
Bal				
Due				

#### TOWN OF READSBORO TAX YEAR 023-2024

2NE	PAYMENT DUE
12/	10/2023
	OWNER NAME
BETIT N	MARLENE
	PARCEL ID
T31X750	).
AMOUNT	
DUE	
TRUOMA	0.00
PAID	
Bal	
Due	

#### TOWN OF READSBORO **TAX YEAR**023-2024

3RI	PAYMENT DUE
03.	/10/2024
	OWNER NAME
BETIT M	ARLENE
	PARCEL ID
T31X75	0.
AMOUNT	
DUE	
AMOUNT	0.00
PAID	0.00
Bal	
Due	

<b>4</b> TH	PAYM	ENT	DUE	`
05	/10/20	24		
C	WNER I	NAME	ı	
BETIT MA	RLENE			
	PARCE	L ID		
T31X750				
AMOUNT				
DUE				
AMOUNT			0.00	
PAID			0.00	
Bal				
Due				
υue				/











# TOWN OF READSBORO

### PO BOX 187

### READSBORO VT 05350 clerk@readsborovt.org (802) 423-5405

Turn over to the new owner if you have sold this property.

PARCEL ID	BILL DATE	TAX YEAR
ALPS010.059	07/18/2023	2023-2024

TAXES UNPAID AFTER THE DUE DATE ARE DELINQUENT. MAXIMUM INTEREST AS ALLOWED BY LAW WILL BE CHARGED IN ADDITION TO A COLLECTORS FEE OF 8%. YOUR COOPERATION IS GREATLY APPRECIATED.

Description: LAND

Location: ALPENDORF AVE

TAX BILL

 SPAN # 513-161-10959
 SCL CODE: 161

 TOTAL PARCEL ACRES
 4.40

BILL AND RED'S EXCELLENT ADVENTURE, LLC 65 ALPENDORF AVE

READSBORO VT 05350

FOR INCOME TAX PURPOSES

A	ASSESSED VALUE					NONHOMESTEAD					
REAL		16,400					16,400				
TOTAL TAXABLE	VALUE	16,400					16,400				
GRAND LIST V	ALUES	164.00					164.00				
	MUNICIPAL T	AXES			ΕĎ	UCATIO	N TAXES	$\overline{}$			
TAX RATE NAME	TAX RATE	x GRAND LIST =	TAXES	TAX RATE NAME	TAX	RATE	x GRAND LIST =	TAXES			
Municipal	1.0189	x164.00=	167.10								

	MUNICIPAL TAXES					EDUCATION TAXES								
TAX RATE NAME	TAX RATE	x GRAND	LIST =	TAXES	TAX	RATE	NAME		TAX	RATE	x GR	AND I	IST =	TAXES
Municipal Local Agreement	1.0189 0.0103		64.00= 64.00=	167.10 1.69		OMESTE.	AD EDU	CATION		1.4391		x16	4.00=	236.01
								erse side calculat						
						Payme	nts		TOTAI	EDUC	CATIO	N TA	x	236.01
					1	09/	10/202	J		N STAT			_	
					2	12/	10/202	3		Ц	AX S	UMMA	RY	
									Mι	ınici	pal	+ Ed	lucation	
	TOTAL MUNI	CTDAT T	λ <b>Υ</b>	168.79	3	03/	10/202	4		TOTA	L TA	X		404.80
MI	IOIAL MONI INICIPAL STAT			100.73	4	05/	10/202	TOTA	L STA	ATE PA	AYMEN	T		
	MUNICIPAL NE				-	05/.	10/202	l l	TAL 1	ET T	X DU	E		

#### DETACH THE STUBS BELOW AND RETURN WITH YOUR PAYMENT

# TOWN OF READSBORO TAX YEAR 023-2024

1ST	PAYMENT DUE			
09/1	10/2023			
C	OWNER NAME			
BILL AND	RED'S EXCELLENT			
]	PARCEL ID			
ALPS010.059				
AMOUNT				
DUE				
TUONA	0.00			
PAID	0.00			
Bal				
Due				

# TOWN OF READSBORO TAX YEAR 023-2024

2NE	PAYMENT DUE			
12/	10/2023			
	OWNER NAME			
BILL A	ND RED'S EXCELLENT			
	PARCEL ID			
ALPS010	ALPS010.059			
AMOUNT				
DUE				
TRUOMA	0.00			
PAID	0:00			
Bal				
Due	/			

# TOWN OF READSBORO TAX YEAR023-2024

3RI	PAYMENT DUE
03,	/10/2024
	OWNER NAME
BILL AN	D RED'S EXCELLENT
	PARCEL ID
ALPS01	0.059
AMOUNT	
DUE	
AMOUNT	0.00
PAID	0.00
Bal	
Due	
	·

<b>4</b> TH	PAYMENT DUE
05	/10/2024
	WNER NAME
BILL AND	RED'S EXCELLENT
	PARCEL ID
ALPS010	.059
AMOUNT	
DUE	
TRUOMA	0.00
PAID	0.00
Bal	
Due	









# TOWN OF READSBORO

### PO BOX 187

### READSBORO VT 05350 clerk@readsborovt.org (802) 423-5405

Turn over to the new owner if you have sold this property.

PARCEL ID BILL DATE TAX YEAR VEMN504. 07/18/2023 2023-2024

TAXES UNPAID AFTER THE DUE DATE ARE DELINQUENT. MAXIMUM INTEREST AS ALLOWED BY LAW WILL BE CHARGED IN ADDITION TO A COLLECTORS FEE OF 8%. YOUR COOPERATION IS GREATLY APPRECIATED.

Description: LAND & DWELLING Location: 80 EAST MAIN ST

TAX BILL

BIMMLER ERIC 80 EAST MAIN STREET READSBORO VT 05350

ASSESSED VALUE

MUNICIPAL NET TAX DUE

SPAN # 513-161-10544 SCL CODE: 161 TOTAL PARCEL ACRES 0.33

FOR INCOME TAX PURPOSES

NONHOMESTEAD

TOTAL TAXABLE VALUE 100,		100,600							100,600	)
		100,600							100,600	
GRAND LIST V		1,006.00							1,006.00	) 
TAX RATE NAME	MUNICIPAL TO TAX RATE	AXES x GRAND LIST =	TAXES	TAX RAT	E NAME			JCATION RATE	N TAXES * GRAND LIST =	TAXES
Municipal 1.0189	1.0189 0.0103	x1,006.00= x1,006.00=	1,024.99 10.36		TEAD EDUC			1.4391	x1,006.00=	1,447.73
						rse side : calculati				
					ments 9/10/2023	EDUCA!	rion	STAT	ATION TAX E PAYMENT T TAX DUE	1,447.73
				2 1	2/10/2023		Mu		AX SUMMARY pal + Education	on
	TOTAL MUNI	CIPAL TAX	1,035.35		3/10/2024			TOTA	L TAX	2,483.08
MU	NICIPAL STAT	TE PAYMENT		4 0	5/10/2024	TOTAL	STA	ATE PA	YMENT	

#### DETACH THE STUBS BELOW AND RETURN WITH YOUR PAYMENT

#### TOWN OF READSBORO **TAX YEAR** 023-2024

1ST	PAYMENT	DUE
09/1	10/2023	
	WNER NAM	Œ
BIMMLER	ERIC	
1	PARCEL II	<u> </u>
VEMN504.		
AMOUNT		
DUE		
TRUOMA		0.00
PAID		
Bal		
Due		

#### TOWN OF READSBORO TAX YEAR 023-2024

2ND	PAYMENT	DUE
12/	10/2023	
	OWNER NAM	Œ
BIMMLER	R ERIC	
	PARCEL I	D
VEMN504	1.	
TRUOMA		
DUE		
TRUOMA		0.00
PAID		
Bal		
Due		

#### TOWN OF READSBORO TAX YEAR023-2024

TOTAL NET TAX DUE

(3RI	PAYMENT DUE
03.	/10/2024
	OWNER NAME
BIMMLER	ERIC
	PARCEL ID
VEMN50	4.
AMOUNT	
DUE	
AMOUNT	0.00
PAID	0.00
Bal	
Due	

4TH	PAYN	<b>ENT</b>	DUE	
05.	/10/2	024		
C	WNER	NAM	E	
BIMMLER	ERIC			
	PARCE	L II	)	
VEMN504.	,			
AMOUNT				
DUE				
AMOUNT			0.00	
PAID			0.00	
Bal				
Due				







# TOWN OF READSBORO

### PO BOX 187

### READSBORO VT 05350 clerk@readsborovt.org (802) 423-5405

Turn over to the new owner if you have sold this property.

 PARCEL ID
 BILL DATE
 TAX YEAR

 T19X500.
 07/18/2023
 2023-2024

TAXES UNPAID AFTER THE DUE DATE ARE DELINQUENT. MAXIMUM INTEREST AS ALLOWED BY LAW WILL BE CHARGED IN ADDITION TO A COLLECTORS FEE OF 8%. YOUR COOPERATION IS GREATLY APPRECIATED.

Description: LAND & CAMP

TAX BILL

Location: 462 WILEY MOUNTAIN DR

BIRCH KEVIN & GARY
BIRCH NICHOLAS
PO BOX 931
JACKSONVILLE VT 05342

 SPAN # 513-161-10057
 SCL CODE: 161

 TOTAL PARCEL ACRES
 2.30

FOR INCOME TAX PURPOSES

		101/11/001111 11/11/100110
ASSESSED VALUE		NONHOMESTEAD
REAL	24,600	24,600
TOTAL TAXABLE VALUE	24,600	24,600
GRAND LIST VALUES	246.00	246.00

GRAND LIST	VALUES	240.00			240.00	
	MUNICIPAL T	AXES			EDUCATION TAXES	$\overline{}$
TAX RATE NAME	TAX RATE	x GRAND LIST =	TAXES	TAX RATE NAME	TAX RATE x GRAND LIST =	TAXES
Municipal	1.0189	x246.00=	250.65			
Local Agreement	0.0103	x246.00=	2.53	NONHOMESTEAD EDUCA	TION 1.4391 x246.00=	354.02
					se side for education alculation information.	
				Payments	TOTAL EDUCATION TAX	354.02
				1 09/10/2023	EDUCATION STATE PAYMENT	
					EDUCATION NET TAX DUE	
				2 12/10/2023	TAX SUMMARY	
					Municipal + Education	n.
			253.18	3 03/10/2024	TOTAL TAX	607.20
	TOTAL MUNI UNICIPAL STA	ICIPAL TAX	255.10		TOTAL STATE PAYMENT	
M				4 05/10/2024	MOMAT NEW WAY DIE	
	MUNICIPAL NE	ET TAX DUE			TOTAL NET TAX DUE	,

#### DETACH THE STUBS BELOW AND RETURN WITH YOUR PAYMENT

# TOWN OF READSBORO TAX YEAR 023-2024

1ST	PAYM	ENT D	UE
09/1	10/202	23	
(	OWNER	NAME	
BIRCH K	EVIN &	GARY	
:	PARCE	L ID	
T19X500.			
AMOUNT			
DUE			
TUNOMA			0.00
PAID			0.00
Bal			
Due			

# TOWN OF READSBORO TAX YEAR 023-2024

2NE	PAYMENT DUE		
12/	10/2023		
	OWNER NAME		
BIRCH	KEVIN & GARY		
	PARCEL ID		
T19X500.			
AMOUNT			
DUE			
TRUOMA	0.00		
PAID	0.00		
Bal			
Due			

# TOWN OF READSBORO TAX YEAR023-2024

3RI	PAYMENT DUE
03,	/10/2024
	OWNER NAME
BIRCH	KEVIN & GARY
	PARCEL ID
T19X50	0.
AMOUNT	
DUE	
AMOUNT	0.00
PAID	0.00
Bal	
Due	

4TH	PAYM	ENT	DUE	`			
05/10/2024							
	WNER I	NAME					
BIRCH K	EVIN &	GARY					
	PARCE	L ID	ı				
T19X500							
AMOUNT							
DUE							
AMOUNT			0.00				
PAID			0.00				
Bal							
Due							









# TOWN OF READSBORO

### PO BOX 187

### READSBORO VT 05350 clerk@readsborovt.org (802) 423-5405

Turn over to the new owner if you have sold this property.

PARCEL ID BILL DATE TAX YEAR T23X110. 07/18/2023 2023-2024

TAXES UNPAID AFTER THE DUE DATE ARE DELINQUENT. MAXIMUM INTEREST AS ALLOWED BY LAW WILL BE CHARGED IN ADDITION TO A COLLECTORS FEE OF 8%. YOUR COOPERATION IS GREATLY APPRECIATED.

Description: LAND & DWELLING Location: 10 KING HILL RD

TAX BILL

BIRCH ABIGAIL PO BOX 921

WEST BROOKFIELD MA 01585

TOTAL MUNICIPAL TAX

MUNICIPAL STATE PAYMENT

MUNICIPAL NET TAX DUE

SPAN # 513-161-10062 SCL CODE: 161 TOTAL PARCEL ACRES 0.62

FOR INCOME TAX PURPOSES

ASSESSED VALUE			NONHOMESTEAD				
REAL		138,900				138,900	)
TOTAL TAXABLE	VALUE	138,900				138,900	)
GRAND LIST V	/ALUES	1,389.00				1,389.00	)
	MUNICIPAL TA	XES			EDUCATI	ON TAXES	$\overline{}$
TAX RATE NAME	TAX RATE	x GRAND LIST =	TAXES	TAX RATE NAME	TAX RATE	x GRAND LIST =	TAXES
Municipal Local Agreement	1.0189 0.0103	x1,389.00= x1,389.00=	1,415.22 14.31	NONHOMESTEAD EDUCATI	ON 1.439	1 x1,389.00=	1,998.91
					side for educat culation informa		
				Payments	TOTAL EDU	CATION TAX	1,998.91
				-	DUCATION STA	ATE PAYMENT	
				,,	EDUCATION N	ET TAX DUE	

DETACH THE STUBS BELOW AND RETURN WITH YOUR PAYMENT

1,429.53

#### TOWN OF READSBORO **TAX YEAR** 023-2024

1ST	PAYMENT	r due
09/1	10/2023	
•	OWNER NA	AME
BIRCH AB	IGAIL	
1	PARCEL :	ID
T23X110.		
AMOUNT		
DUE		
TRUOMA		0.00
PAID		0.00
Bal		
Due		

# TOWN OF READSBORO

**TAX YEAR** 023-2024

2NE	PAYMENT	DUE		
12/	10/2023			
	OWNER NAM	Œ		
BIRCH A	ABIGAIL			
	PARCEL I	D		
T23X110.				
AMOUNT				
DUE				
AMOUNT		0.00		
PAID		0.00		
Bal				
Due				

# TOWN OF READSBORO

12/10/2023

03/10/2024

05/10/2024

**TAX YEAR**023-2024

.00
. 00

### TOWN OF READSBORO **TAX YEAR** 2023-2024

3,428.44

TAX SUMMARY Municipal + Education

TOTAL TAX

TOTAL STATE PAYMENT

TOTAL NET TAX DUE

4TH	PAYM	ENT	DUE	`
05	/10/20	024		
O	WNER	NAM	£	
BIRCH AB	IGAIL			
	PARCE	L II	)	
T23X110	,			
AMOUNT				
DUE				
AMOUNT			0.00	١
PAID			0.00	
Bal				
Due				
			•	









# TOWN OF READSBORO

#### PO BOX 187

### READSBORO VT 05350 clerk@readsborovt.org (802) 423-5405

Turn over to the new owner if you have sold this property.

PARCEL ID BILL DATE | TAX YEAR T25X050. 07/18/2023 2023-2024

TAXES UNPAID AFTER THE DUE DATE ARE DELINQUENT. MAXIMUM INTEREST AS ALLOWED BY LAW WILL BE CHARGED IN ADDITION TO A COLLECTORS FEE OF 8%. YOUR COOPERATION IS GREATLY APPRECIATED.

Description: LAND & DWELLING Location: 617 EAST MAIN ST

TAX BILL

BIRCH DANIEL BIRCH JOANNE ET AL 617 EAST MAIN ST READSBORO VT 05350

HOUSESITE TAX INFORMATION SPAN # 513-161-10060 SCL CODE: 161 TOTAL PARCEL ACRES 29.00 HOUSESITE VALUE 193,000 HOUSESITE EDUCATION TAX 2,554.74 HOUSESITE MUNICIPAL TAX 1,986.36 HOUSESITE TOTAL TAX 4,541.10

FOR INCOME TAX PURPOSES

	HOMESTEA	ע		
	225,000			
	225 <b>,</b> 000			
	2,250.00			
TAXES	TAX RATE NAME			: TAXES
2,292.49 23.18	HOMESTEAD EDUCATIO	ON 1.	3237 x2,250.00=	2,978.33
	Payments	TOTAL	EDUCATION TAX	2,978.33
	1 09/10/2023			
	2 12/10/2023	Mun	TAX SUMMARY	ion
2,315.67	3 03/10/2024			5,294.00
,	4 05/10/2024	TOTAL STAT	E PAYMENT	
		TOTAL NE	T TAX DUE	
	2,292.49 23.18	225,000 2,250.00  TAXES TAX RATE NAME  2,292.49 HOMESTEAD EDUCATION 23.18  See rever tax rate of tax r	225,000  2,250.00  TAXES TAX RATE NAME TAX R  2,292.49 HOMESTEAD EDUCATION 1.  See reverse side for ed tax rate calculation inf  Payments TOTAL 1 09/10/2023 EDUCATION EDUCATION EDUCATION 2 12/10/2023  3 03/10/2024  2,315.67  4 05/10/2024 TOTAL STAT	225,000  2,250.00  TAXES TAX RATE NAME TAX RATE x GRAND LIST =  2,292.49 HOMESTEAD EDUCATION 1.3237 x2,250.00=  See reverse side for education tax rate calculation information.  Payments TOTAL EDUCATION TAX EDUCATION STATE PAYMENT EDUCATION NET TAX DUE  2 12/10/2023 TAX SUMMARY Municipal + Educat  2,315.67

#### TOWN OF READSBORO **TAX YEAR** 023-2024

1ST_	PAYMENT	DUE		
09/1	10/2023			
(	OWNER NAM	E		
BIRCH DA	NIEL			
:	PARCEL ID	)		
T25X050.				
AMOUNT				
DUE				
AMOUNT		0.00		
PAID				
Bal				
Due				

#### TOWN OF READSBORO TAX YEAR 023-2024

2NE	PAYMENT	DUE			
12/	12/10/2023				
	OWNER NAM	Œ			
BIRCH I	DANIEL				
	PARCEL ID				
T25X050.					
AMOUNT					
DUE					
TRUOMA		0.00			
PAID					
Bal					
Due					

#### TOWN OF READSBORO **TAX YEAR**023-2024

PAYMENT DUE	`
10/2024	
OWNER NAME	
NIEL	
PARCEL ID	
0 0	Λ
0.0	U
(	OWNER NAME NIEL PARCEL ID

4TH	PAYMENT	DUE `
05	/10/2024	
	WNER NAM	1E
BIRCH DA	NIEL	
	PARCEL I	.D
T25X050		
AMOUNT		
DUE		
AMOUNT		0.00
PAID		0.00
Bal		
Due		











# TOWN OF READSBORO

#### PO BOX 187

### READSBORO VT 05350 clerk@readsborovt.org (802) 423-5405

Turn over to the new owner if you have sold this property.

	TAX YEAR
/18/2023	2023-2024
	/18/2023

TAXES UNPAID AFTER THE DUE DATE ARE DELINQUENT. MAXIMUM INTEREST AS ALLOWED BY LAW WILL BE CHARGED IN ADDITION TO A COLLECTORS FEE OF 8%. YOUR COOPERATION IS GREATLY APPRECIATED.

Description: LAND & DWELLING

TAX BILL

Location: 6935 MAIN ST

BIRCH ROBERT & ELIZABETH

**BOX 88** 

READSBORO VT 05350

 SPAN # 513-161-10061
 SCL CODE: 161

 TOTAL PARCEL ACRES
 0.31

FOR INCOME TAX PURPOSES

ASSESSED V	ALUE	-	NONHOMESTEAD
REAL	110,300		110,300
TOTAL TAXABLE VALUE	110,300		110,300
GRAND LIST VALUES	1,103.00		1,103.00
MUNICIPAL	TAXES	E	DUCATION TAXES

$\succeq$	MUNICIPAL TA	VFC						וס	DUCATIO	ለ ጥአያው	<u> </u>	
TAX RATE NAME	TAX RATE	x GRAND	LIST =	TAXES	TAX	RATE	NAME		RATE		ND LIST	TAXE
Municipal Local Agreement	1.0189 0.0103		03.00= 03.00=	1,123.83 11.36		OMESTE.	AD EDU	JCATION	1.4391	х	1,103.00	)= 1,587.
								verse side for e calculation				
						Payme	nts	TOTA	L EDUC	ATION	TAX	1,587.
					1	09/	10/202		N STAT			
					2	12/	10/202	_			MMARY	
					3	03/	10/202			pal + L TAX	Educa	2,722.
	TOTAL MUNI			1,135.19				TOTAL ST				2,722.
М	UNICIPAL STAT MUNICIPAL NE				4	05/	10/202	TOTAL				

#### DETACH THE STUBS BELOW AND RETURN WITH YOUR PAYMENT

# TOWN OF READSBORO TAX YEAR 023-2024

1ST	PAYMENT DUE					
09/1	09/10/2023					
(	OWNER NAME					
BIRCH RO	BERT & ELIZABETH					
:	PARCEL ID					
VMAN115.						
AMOUNT						
DUE						
TUOMA	0.00					
PAID	0.00					
Bal						
Due						

# TOWN OF READSBORO TAX YEAR 023-2024

2NI	PAYN	<b>ÆNT</b>	DUE	_
12/	10/20	)23		
	OWNER	NAM	Œ	
BIRCH I	ROBERT	& ELI	ZABETH	
	PARC	EL I	D	
VMAN11	5.			
AMOUNT				
DUE				
TRUOMA			0.00	
PAID			0.00	

# TOWN OF READSBORO TAX YEAR023-2024

3RI	PAYMENT DUE					
03,	03/10/2024					
	OWNER NAME					
BIRCH R	OBERT & ELIZABETH					
	PARCEL ID					
VMAN11	5.					
AMOUNT						
DUE						
AMOUNT	0.00					
PAID	0.00					
Bal						
Due						

# **TOWN OF READSBORO TAX YEAR** 2023-2024

<b>4</b> TH	PAYMENT DUE				
05/10/2024					
	WNER NAME				
BIRCH RO	BERT & ELIZABETH				
	PARCEL ID				
VMAN115	,				
AMOUNT					
DUE					
AMOUNT	0.00				
PAID	0.00				
Bal					
Due					





Bal Due







## TOWN OF READSBORO

#### PO BOX 187

### READSBORO VT 05350 clerk@readsborovt.org (802) 423-5405

Turn over to the new owner if you have sold this property.

PARCEL ID BILL DATE TAX YEAR T37X500. 07/18/2023 2023-2024

TAXES UNPAID AFTER THE DUE DATE ARE DELINQUENT. MAXIMUM INTEREST AS ALLOWED BY LAW WILL BE CHARGED IN ADDITION TO A COLLECTORS FEE OF 8%. YOUR COOPERATION IS GREATLY APPRECIATED.

Description: LAND & DWELLING Location: 104 JOHNNY CAKE HILL LN

TAX BILL

BISCEGLIE STEPHEN MICHAEL 104 JOHNNY CAKE LN

READSBORO VT 05350

HOUSESITE TAX INFORMATION SPAN # 513-161-10063 SCL CODE: 161 22.00 TOTAL PARCEL ACRES HOUSESITE VALUE 153,700 HOUSESITE EDUCATION TAX 2,034.53 HOUSESITE MUNICIPAL TAX 1,581.88 HOUSESITE TOTAL TAX 3,616.41

FOR INCOME TAX PURPOSES

	ASSESSED VAL	UE		HOMESTE	AD	
REAL		182,400		182,400		
TOTAL TAXABLE	VALUE	182,400		182,400		
GRAND LIST	VALUES	1,824.00		1,824.00		
TAX RATE NAME	MUNICIPAL TAX	KES k GRAND LIST =	TAXES	TAX RATE NAME	EDUCATION TAXES  TAX RATE	<b>≍</b>
Municipal Local Agreement	1.0189 0.0103	x1,824.00= x1,824.00=		HOMESTEAD EDUCATI		
				Payments	TOTAL EDUCATION TAX 2,414.	43
				1 09/10/2023	EDUCATION STATE PAYMENT EDUCATION NET TAX DUE	
				2 12/10/2023	TAX SUMMARY Municipal + Education	
M	TOTAL MUNIC		1,877.25	3 03/10/2024 4 05/10/2024	TOTAL TAX 4,291.	68
	MUNICIPAL NET			03/10/2021	TOTAL NET TAX DUE	_

#### TOWN OF READSBORO **TAX YEAR** 023-2024

1ST	PAYMENT DUE					
09/1	09/10/2023					
(	OWNER NAME					
BISCEGLI	E STEPHEN MICHAEL					
1	PARCEL ID					
T37X500.	T37X500.					
AMOUNT						
DUE						
TUOMA	0.00					
PAID	0.00					
Bal						
Due						

#### TOWN OF READSBORO **TAX YEAR** 023-2024

2NE	PAYMENT	DUE
12/	10/2023	
	OWNER NA	ME
BISCEGI	LIE STEPHEN	N MICHAEL
	PARCEL I	ID.
T37X500	).	
AMOUNT		
DUE		
AMOUNT		0.00
PAID		0.00
Bal		
Due		

#### TOWN OF READSBORO **TAX YEAR**023-2024

(3RI	PAYMENT DUE					
03,	03/10/2024					
	OWNER NAME					
BISCEGL	IE STEPHEN MICHAEL					
	PARCEL ID					
T37X50	0.					
AMOUNT						
DUE						
AMOUNT	0.00					
PAID	0.00					
Bal						
Due						

<b>4</b> TH	PAYMENT DUE			
05,	/10/2024			
C	WNER NAME			
BISCEGLI	E STEPHEN MICHAEL			
	PARCEL ID			
T37X500.	T37X500.			
TRUOMA				
DUE				
TUUOMA	0.00			
PAID	0.00			
Bal				
Due				











# TOWN OF READSBORO

#### PO BOX 187

### READSBORO VT 05350 clerk@readsborovt.org (802) 423-5405

Turn over to the new owner if you have sold this property.

PARCEL ID BILL DATE TAX YEAR VMAN116. 07/18/2023 2023-2024

TAXES UNPAID AFTER THE DUE DATE ARE DELINQUENT. MAXIMUM INTEREST AS ALLOWED BY LAW WILL BE CHARGED IN ADDITION TO A COLLECTORS FEE OF 8%. YOUR COOPERATION IS GREATLY APPRECIATED.

Description: LAND & DWELLING

TAX BILL

Location: 6934 MAIN ST

BISHOP JOSEPH SUSEE KRISTIN 6934 MAIN ST

READSBORO VT 05350

HOUSESITE TAX INFORMATION

SPAN # 513-161-10670 SCL CODE: 161

TOTAL PARCEL ACRES 0.17 HOUSESITE VALUE 117,100

HOUSESITE EDUCATION TAX 1,550.05 HOUSESITE MUNICIPAL TAX 1,205.19

HOUSESITE TOTAL TAX 2,755.24

FOR INCOME TAX PURPOSES

ASS	ESSED VALUE			HOMESTEA	AD
REAL		117,100		117,100	
TOTAL TAXABLE VA	LUE	117,100		117,100	
GRAND LIST VAL	UES	1,171.00		1,171.00	
TAX RATE NAME	UNICIPAL TAXES TAX RATE x G	RAND LIST =	TAXES	TAX RATE NAME	EDUCATION TAXES  TAX RATE ** GRAND LIST = TAXES
Municipal Local Agreement	1.0189 0.0103	x1,171.00= x1,171.00=	1,193.13 12.06	HOMESTEAD EDUCATION	ON 1.3237 x1,171.00= 1,550.05
					rse side for education calculation information.
				Payments	TOTAL EDUCATION TAX 1,550.05
				1 09/10/2023	EDUCATION STATE PAYMENT EDUCATION NET TAX DUE
				2 12/10/2023	TAX SUMMARY Municipal + Education
1	TOTAL MUNICIP	AL TAX	1,205.19	3 03/10/2024	TOTAL TAX 2,755.24
	CIPAL STATE P			4 05/10/2024	TOTAL STATE PAYMENT TOTAL NET TAX DUE

#### TOWN OF READSBORO **TAX YEAR** 023-2024

1ST	PAYMENT	DUE
09/	10/2023	
(	OWNER NAM	E
BISHOP J	OSEPH	
	PARCEL II	)
VMAN116.		
AMOUNT		
DUE		
THUUMA		0.00
PAID		0.00
Bal		
Due		

#### TOWN OF READSBORO TAX YEAR 023-2024

			. 02		
2NE	)	PAYMI	ENT	DU	E
12/	1	0/202	23		
	OI	WNER	NAM	Œ	
BISHOP	J	OSEPH			
	P	ARCE	LI	D	
VMAN11	ó.				
AMOUNT					
DUE					
TRUOMA				Ο	.00
PAID					• 00
Bal					
Due					

#### TOWN OF READSBORO **TAX YEAR**023-2024

(3RI	PAYMENT DUE
03.	/10/2024
	OWNER NAME
BISHOP	JOSEPH
	PARCEL ID
VMAN11	6.
AMOUNT	
DUE	
AMOUNT	0.00
PAID	0.00
Bal	
Due	

<b>4</b> TH	PAYMENT	DUE			
05/10/2024					
C	WNER NAM	E			
BISHOP J	OSEPH				
	PARCEL II	)			
VMAN116.	,				
AMOUNT					
DUE					
TRUOMA		0.00			
PAID		0.00			
Bal					
Due					











# TOWN OF READSBORO

### PO BOX 187

### READSBORO VT 05350 clerk@readsborovt.org (802) 423-5405

Turn over to the new owner if you have sold this property.

BILL DATE	TAX YEAR
07/18/2023	2023-2024
	<b>BILL DATE</b> 07/18/2023

TAXES UNPAID AFTER THE DUE DATE ARE DELINQUENT. MAXIMUM INTEREST AS ALLOWED BY LAW WILL BE CHARGED IN ADDITION TO A COLLECTORS FEE OF 8%. YOUR COOPERATION IS GREATLY APPRECIATED.

Description: LAND

Location: GOLD MINE RD

TAX BILL

BIXBY GEORGE F
BIXBY NATALIE A
319 PROSPECT ST
NORTHAMPTON MA 01060

 SPAN # 513-161-10064
 SCL CODE: 161

 TOTAL PARCEL ACRES
 82.77

FOR INCOME TAX PURPOSES

ASSESSED	VALUE	NONHOMESTEAD
REAL	137,900	137,900
EXEMPTION		
LAND USE	110,600	110,600
TOTAL TAXABLE VALUE	27,300	27,300
GRAND LIST VALUES	273.00	273.00

	MUNICIPAL T	AXES		•			•		EDU	CATIO	N TAX	ES	•	
TAX RATE NAME	TAX RATE	x GRAND	LIST =	TAXES	TAX	RATE	NAME		TAX 1	RATE	x GR	AND :	LIST =	TAXES
Municipal Local Agreement	1.0189 0.0103		73.00= 73.00=	278.16 2.81		MESTE	AD EDU	CATION	1	.4391		x27	73.00=	392.87
								erse side calculat						
						Payme	nts	<del></del>	TOTAL	EDUC	CATIO	N TA	х	392.87
					1		10/202	3 EDUC.	ATION	STA	CE PA	YMEN	T	
								ED	UCATI	ON NE	ET TA	X DU	E	
					2	12/	10/202	3		15	AX S	UMMZ	ARY	
									Mu	nici	pal	+ Ec	ducation	
	MOM3 T 147317	CIDAL M	3.7	280.97	3	03/	10/202	4		TOTA	L TA	X		673.84
м	TOTAL MUNI UNICIPAL STA			200.57	1			TOTA	L STA	TE PA	AYMEN	T		
P	MUNICIPAL NE				4	05/	10/202		TAL N	ET TA	עס א	E		
			~											

#### DETACH THE STUBS BELOW AND RETURN WITH YOUR PAYMENT

# TOWN OF READSBORO TAX YEAR 023-2024

1ST	PAYMENT	DUE
09/1	10/2023	
(	OWNER NAM	Œ
BIXBY GE	ORGE F	
:	PARCEL II	)
T07X700.		
AMOUNT		
DUE		
TUOMA		0.00
PAID		0.00
Bal		
Due		

# TOWN OF READSBORO TAX YEAR 023-2024

OWNER NAME

BIXBY GEORGE F

PARCEL ID

T07X700.

AMOUNT
DUE

AMOUNT
PAID

Bal
Due

# TOWN OF READSBORO TAX YEAR023-2024

3RD PAYMENT DUE

03/10/2024

OWNER NAME

BIXBY GEORGE F

PARCEL ID

T07X700.

AMOUNT
DUE

AMOUNT
PAID

Bal
Due

0
0











# TOWN OF READSBORO

### PO BOX 187

### READSBORO VT 05350 clerk@readsborovt.org (802) 423-5405

Turn over to the new owner if you have sold this property.

 PARCEL ID
 BILL DATE
 TAX YEAR

 ALPS080.017
 07/18/2023
 2023-2024

TAXES UNPAID AFTER THE DUE DATE ARE DELINQUENT. MAXIMUM INTEREST AS ALLOWED BY LAW WILL BE CHARGED IN ADDITION TO A COLLECTORS FEE OF 8%. YOUR COOPERATION IS GREATLY APPRECIATED.

Description: LAND

Location: HEARTWELLVILLE VIEW DR

TAX BILL

BLAIR DUSTIN ALAN
BLAIR DOUGLAS E.
35 LANGEVIN ST
CHICOPEE MA 01020

 SPAN # 513-161-10157
 SCL CODE: 161

 TOTAL PARCEL ACRES
 2.20

FOR INCOME TAX PURPOSES

		101: 11:00111 1111 1011 0020
ASSESSED VA	LUE	NONHOMESTEAD
REAL	12,600	12,600
TOTAL TAXABLE VALUE	12,600	12,600
GRAND LIST VALUES	126.00	126.00

MUNICIPAL TAXES									EDUCA	TION	TAXE	S		$\overline{}$
TAX RATE NAME	TAX RATE	x GRAND	LIST =	TAXES	TAX	RATE	NAME		TAX RA	TE 2	k GRA	ND LIST	=	TAXES
Municipal Local Agreement	1.0189 0.0103		26.00= 26.00=	128.37 1.30	NONH	OMESTE	AD EDU	CATION	1.4	391		x126.00=	=	181.33
								erse side calculati						
						Payme	nts	— т	OTAL E	DUCA	TION	TAX		181.33
					1	09/	10/202	3 EDUCA	TION S	TATE	PAY	MENT		
								EDU	CATION	NET	TAX	DUE		
					2	12/	10/202	3		ΠA	X SU	MMARY		
									Muni	cip	al +	Educa	tion	
				100 67	3	03/	10/202	4	Т	OTAL	TAX			311.00
3.07	TOTAL MUN			129.67	_			TOTAL	STATE	PAY	MENT			
	JNICIPAL STA				4	05/	10/202	4	AL NET					
	MUNICIPAL NE	T TAX D	OE.					101	AL NEI	THY	DOE			

#### DETACH THE STUBS BELOW AND RETURN WITH YOUR PAYMENT

# TOWN OF READSBORO TAX YEAR 023-2024

$\overline{}$		$\overline{}$			
1ST	PAYMENT	DUE			
09/	10/2023				
OWNER NAME					
BLAIR DU	STIN ALAN				
	PARCEL II	)			
ALPS080.	017				
TUOMA					
DUE					
TUNOMA		0.00			
PAID		0.00			
Bal					
Due					

# TOWN OF READSBORO TAX YEAR 023-2024

2NE	PAYMENT DUE				
12/	10/2023				
	OWNER NAME				
BLAIR DUSTIN ALAN					
	PARCEL ID				
ALPS080	0.017				
AMOUNT					
DUE					
TRUOMA	0.00				
PAID	0.00				
Bal					
Due					

# TOWN OF READSBORO TAX YEAR023-2024

3RI	PAYMENT DUE						
03,	03/10/2024						
	OWNER NAME						
BLAIR D	USTIN ALAN						
	PARCEL ID						
ALPS08	0.017						
AMOUNT							
DUE							
AMOUNT	0.00						
PAID	0.00						
Bal							
Due							

4TH	PAYMENT	DUE `
05	/10/2024	
C	WNER NAM	C.
BLAIR DU	STIN ALAN	
	PARCEL II	)
ALPS080	.017	
AMOUNT		
DUE		
AMOUNT		0.00
PAID		0.00
Bal		
Due		
-		









# TOWN OF READSBORO

#### PO BOX 187

### READSBORO VT 05350 clerk@readsborovt.org (802) 423-5405

Turn over to the new owner if you have sold this property.

0.75

PARCEL ID	BILL DATE	TAX YEAR
T25X310.	07/18/2023	2023-2024

TAXES UNPAID AFTER THE DUE DATE ARE DELINQUENT. MAXIMUM INTEREST AS ALLOWED BY LAW WILL BE CHARGED IN ADDITION TO A COLLECTORS FEE OF 8%. YOUR COOPERATION IS GREATLY APPRECIATED.

Description: LAND & CAMP Location: 775 POTTER HILL RD

TAX BILL

SPAN # 513-161-10530 SCL CODE: 161 TOTAL PARCEL ACRES

BLAZIER JOANN V

EST OF SHIRLEY BEAUDOIN, ELLEN MITCHELL

109 PORT ROYAL DRIVE TOMS RIVER NJ 08757

FOR INCOME TAX PURPOSES

	ASSESSED VA	LUE				NONHOMESTEAD	
REAL		83,300				83,300	
TOTAL TAXABLE	VALUE	83,300				83,300	
GRAND LIST	/ALUES	833.00				833.00	
	MUNICIPAL T	AXES			EDUCATIO	N TAXES	$\overline{}$
TAX RATE NAME	TAX RATE	x GRAND LIST =	TAXES	TAX RATE NAME	TAX RATE	x GRAND LIST =	TAXES
Municipal	1.0189	x833.00=	848.73				

See reverse side for education tax rate calculation information.    Payments		MUNICIPAL TA	XES				ED	UCATIO	N TAXES	3	
Local Agreement 0.0103 x833.00= 8.58 NONHOMESTEAD EDUCATION 1.4391 x833.00= 1,198.77  See reverse side for education tax rate calculation information.    Payments   TOTAL EDUCATION TAX   1,198.77	TAX RATE NAME	TAX RATE	x GRAND LIST	= TAXES	TAX RATE	NAME	TAX	RATE	x GRAN	ID LIST =	TAXES
See reverse side for education tax rate calculation information.    Payments	Municipal	1.0189	x833.00	= 848.73							
TOTAL MUNICIPAL TAX MUNICIPAL STATE PAYMENT    tax rate calculation information.    Payments   TOTAL EDUCATION TAX   1,198.77	Local Agreement	0.0103	x833.00	8.58	NONHOMESTE	EAD EDU	CATION	1.4391		x833.00=	1,198.77
1					-						
EDUCATION NET TAX DUE  2 12/10/2023 TAX SUMMARY  Municipal + Education  TOTAL MUNICIPAL TAX 857.31 MUNICIPAL STATE PAYMENT  4 05/10/2024 TOTAL TAX 2,056.08					Payme	ents	TOTA	L EDUC	ATION	TAX	1,198.77
2 12/10/2023 TAX SUMMARY  Municipal + Education  TOTAL MUNICIPAL TAX 857.31 MUNICIPAL STATE PAYMENT  4 05/10/2024 TOTAL TAX 2,056.08					1 09/	10/202	3 EDUCATIO	N STAT	E PAYN	ÆNT	
TOTAL MUNICIPAL TAX 857.31 MUNICIPAL STATE PAYMENT  **TOTAL MUNICIPAL TAX 05/10/2024**  **TOTAL TAX 2,056.08**  **TOTAL TAX 2,056.08**  **TOTAL STATE PAYMENT**							EDUCAT	ION NE	T TAX	DUE	
TOTAL MUNICIPAL TAX 857.31 3 03/10/2024 TOTAL TAX 2,056.08  MUNICIPAL STATE PAYMENT 4 05/10/2024 TOTAL STATE PAYMENT					2 12/	10/202	3	<b>ע</b> וז	AX SUN	MARY	
TOTAL MUNICIPAL TAX 857.31  MUNICIPAL STATE PAYMENT  4 05/10/2024  TOTAL TAX 2,056.08							M	unici	pal +	Educati	.on
MUNICIPAL STATE PAYMENT  4 05/10/2024  TOTAL STATE PAYMENT				0.5.7.2.1	,	10/202	4	TOTA	L TAX		2,056.08
MUNICIPAL SIAIE PAIMENI 4 05/10/2024				857.31			ייים דאד פייי	אידע אידע	VMENT		
MUNICIPAL NET TAX DUE TOTAL NET TAX DUE	M	UNICIPAL STAT	E PAYMENT		4 05/	10/202	4	ALE FA	THENT		
		MUNICIPAL NE	T TAX DUE				TOTAL 1	NET TA	X DUE		

#### DETACH THE STUBS BELOW AND RETURN WITH YOUR PAYMENT

#### TOWN OF READSBORO **TAX YEAR** 023-2024

1ST PAYMENT DUE 09/10/2023 OWNER NAME BLAZIER JOANN V PARCEL ID T25X310. TUUOMA DUE THUUNA 0.00 PAID Bal

# TOWN OF READSBORO

**TAX YEAR** 023-2024

2NE	PAYMENT DUE
12/	10/2023
	OWNER NAME
BLAZIE	R JOANN V
	PARCEL ID
T25X310	).
AMOUNT	
DUE	
AMOUNT	0.00
PAID	
Bal	
Due	

# TOWN OF READSBORO

**TAX YEAR**023-2024

3RI	PAYMENT DUE						
03,	03/10/2024						
	OWNER NAME						
BLAZIER	JOANN V						
	PARCEL ID						
T25X31	T25X310.						
AMOUNT							
DUE							
AMOUNT	0.00						
PAID	0.00						
Bal	_						
Due							

### TOWN OF READSBORO **TAX YEAR** 2023-2024

<b>4</b> TH	PAYM	ENT	DUE	`
05.	/10/2	024		
C	WNER	NAM	E	
BLAZIER	JOANN	V		
	PARCE	L II	)	
T25X310.				
AMOUNT				
DUE				
AMOUNT			0.00	
PAID			0.00	
Bal				
Due				)
	•			









# TOWN OF READSBORO

### PO BOX 187

### READSBORO VT 05350 clerk@readsborovt.org (802) 423-5405

Turn over to the new owner if you have sold this property.

PARCEL ID	BILL DATE	TAX YEAR
ALPS010.080	07/18/2023	2023-2024

TAXES UNPAID AFTER THE DUE DATE ARE DELINQUENT. MAXIMUM INTEREST AS ALLOWED BY LAW WILL BE CHARGED IN ADDITION TO A COLLECTORS FEE OF 8%. YOUR COOPERATION IS GREATLY APPRECIATED.

Description: LAND

Location: ALPENDORF AVE

TAX BILL

 SPAN # 513-161-10067
 SCL CODE: 161

 TOTAL PARCEL ACRES
 1.40

BLEAU ROBERT JR & GRACE

TOTAL MUNICIPAL TAX

MUNICIPAL STATE PAYMENT

MUNICIPAL NET TAX DUE

91 DALLAS AVE

PLAINVILLE CT 06062

ASSESSED VALUE

FOR INCOME TAX PURPOSES

NONHOMESTEAD

REAL		12,800				12,800
TOTAL TAXABLE	VALUE	12,800				12,800
GRAND LIST	VALUES	128.00				128.00
TAX RATE NAME	MUNICIPAL T TAX RATE	AXES x GRAND LIST =	TAXES	TAX RA	TE NAME	EDUCATION TAXES  TAX RATE x GRAND LIST = TAXES
Municipal Local Agreement	1.0189 0.0103	x128.00= x128.00=	130.40		STEAD EDUC	CATION 1.4391 x128.00= 184.20
						erse side for education calculation information.
				Pa	yments	TOTAL EDUCATION TAX 184.20
				1	09/10/2023	EDUCATION STATE PAYMENT EDUCATION NET TAX DUE
				2	12/10/2023	TAX SUMMARY Municipal + Education
			101 70	3	03/10/2024	

#### DETACH THE STUBS BELOW AND RETURN WITH YOUR PAYMENT

131.72

# TOWN OF READSBORO TAX YEAR 023-2024

O9/10/2023

OWNER NAME

BLEAU ROBERT JR & GRACE

PARCEL ID

ALPS010.080

AMOUNT
DUE

AMOUNT
PAID

0.00

# TOWN OF READSBORO

**TAX YEAR** 023-2024

2NE	PAYMENT DUE
12/	10/2023
	OWNER NAME
BLEAU I	ROBERT JR & GRACE
	PARCEL ID
ALPS010	0.080
AMOUNT	
DUE	
TUUOMA	0.00
PAID	0.00
Bal	
Due	

# TOWN OF READSBORO TAX YEAR023-2024

05/10/2024

TOTAL STATE PAYMENT

TOTAL NET TAX DUE

3RD PAYMENT DUE

03/10/2024

OWNER NAME

BLEAU ROBERT JR & GRACE

PARCEL ID

ALPS010.080

AMOUNT
DUE

AMOUNT
PAID

Bal
Due

# TOWN OF READSBORO TAX YEAR 2023-2024

PAYMENT DUE						
05/10/2024						
WNER NAME						
BERT JR & GRACE						
PARCEL ID						
.080						
0.00						
0.00						



Bal







# TOWN OF READSBORO

PO BOX 187

### READSBORO VT 05350 clerk@readsborovt.org (802) 423-5405

Turn over to the new owner if you have sold this property.

PARCEL ID BILL DATE TAX YEAR ALPS080.077 07/18/2023 2023-2024

TAXES UNPAID AFTER THE DUE DATE ARE DELINQUENT. MAXIMUM INTEREST AS ALLOWED BY LAW WILL BE CHARGED IN ADDITION TO A COLLECTORS FEE OF 8%. YOUR COOPERATION IS GREATLY APPRECIATED.

Description: LAND & DWELLING

TAX BILL

Location: 211 HEARTWELLVILLE VIEW DR

BLEVINS RICHARD AND TONI 211 HEARTWELLVILLE VIEW ROAD READSBORO VT 05350

HOUSESITE TAX INFORMATION

SPAN # 513-161-10329 SCL CODE: 161

1.10 TOTAL PARCEL ACRES HOUSESITE VALUE 247,100

HOUSESITE EDUCATION TAX 3,270.86 HOUSESITE MUNICIPAL TAX 2,543.14

HOUSESITE TOTAL TAX 5,814.00

FOR INCOME TAX PURPOSES

A	SSESSED VA	LUE		HOMESTEA	D			
REAL		247,100		247,100				
TOTAL TAXABLE	VALUE	247,100		247,100				
GRAND LIST V	ALUES	2,471.00		2,471.00				
TAX RATE NAME	MUNICIPAL TAX RATE	AXES x GRAND LIST =	TAXES	TAX RATE NAME	EDU TAX	CATION RATE :	TAXES x GRAND LIST =	TAXES
Municipal Local Agreement	1.0189 0.0103	x2,471.00= x2,471.00=	2,517.69 25.45	HOMESTEAD EDUCATION	N :	1.3237	x2,471.00=	3,270.86
					se side for e alculation ir			
				Payments 1 09/10/2023	EDUCATION	STATE	TION TAX PAYMENT TAX DUE	3,270.86
				2 12/10/2023		TΆ	X SUMMARY al + Educati	on
	TOTAL MUNI	E PAYMENT	2,543.14	3 03/10/2024 4 05/10/2024	TOTAL STA	TOTAL TE PAY	TAX MENT	5,814.00
	MUNICIPAL NE	TAX DUE			TOTAL N	_	. DOE	

TOWN OF READSBORO TAX YEAR 023-2024

15T	PAYMENT DUE
09/	10/2023
(	OWNER NAME
BLEVINS	RICHARD AND TONI
	PARCEL ID
ALPS080.	077
INUOMA	
DUE	
TUNOMA	0.00
PAID	0.00
Bal	
Due	)

TOWN OF READSBORO **TAX YEAR** 023-2024

2ND PAYMENT DUE 12/10/2023 OWNER NAME BLEVINS RICHARD AND TONI PARCEL ID ALPS080.077 AMOUNT DUE TRUOMA 0.00 PAID Bal

TOWN OF READSBORO **TAX YEAR**023-2024

( 3RI	PAYMENT DUE				
03.	/10/2024				
	OWNER NAME				
BLEVINS	RICHARD AND TONI				
	PARCEL ID				
ALPS08	ALPS080.077				
AMOUNT					
DUE					
AMOUNT	0.00				
PAID	0.00				
Bal					
Due					

TOWN OF READSBORO **TAX YEAR** 2023-2024

<b>4</b> TH	PAYMENT DUE					
05,	05/10/2024					
C	OWNER NAME					
BLEVINS	RICHARD AND TONI					
	PARCEL ID					
ALPS080.	ALPS080.077					
AMOUNT						
DUE						
AMOUNT	0.00					
PAID	0.00					
Bal						
Due						









# TOWN OF READSBORO

#### PO BOX 187

### READSBORO VT 05350 clerk@readsborovt.org (802) 423-5405

Turn over to the new owner if you have sold this property.

BILL DATE	TAX YEAR
7/18/2023	2023-2024
_	

TAXES UNPAID AFTER THE DUE DATE ARE DELINQUENT. MAXIMUM INTEREST AS ALLOWED BY LAW WILL BE CHARGED IN ADDITION TO A COLLECTORS FEE OF 8%. YOUR COOPERATION IS GREATLY APPRECIATED.

Description: LAND

Location: ALPENWALD LANE

TAX BILL

BLOOM MARK & SUSAN 185 EAST 85TH STREET APT 12-K NEW YORK NY 10028 
 SPAN # 513-161-10068
 SCL CODE: 161

 TOTAL PARCEL ACRES
 1.00

FOR INCOME TAX PURPOSES

	ASSESSED VA	LUE				NONHOMESTEAD	`
REAL		12,000				12,000	
TOTAL TAXABLE	WAT.IIE	12,000				12,000	
1011111 1111111111111111111111111111111	***************************************	12,000				12,000	
GRAND LIST V	ALUES	120.00				120.00	
	MUNICIPAL T	AXES			EDUCATIO	N TAXES	
TAX RATE NAME	TAX RATE	x GRAND LIST =	TAXES	TAX RATE NAME	TAX RATE	x GRAND LIST =	TAXES
Municipal	1.0189	x120.00=	122.23				

MUNICIPAL TAXES					EDUCATION TAXES									
TAX RATE NAME	TAX RATE	x GRAND	LIST =	TAXES	TAX	RATE	NAME		TAX	RATE	x GR	AND LI	IST =	TAXES
Municipal Local Agreement	1.0189 0.0103		20.00= 20.00=	122.23 1.24		OMESTE	AD EDU	JCATION		1.4391		x120	.00=	172.69
								erse side calculat						
						Payme	nts		IATO	EDUC	CATIO	XAT N		172.69
					1	09/	10/202			STAT				
					2	12/	10/202	3		15	AX S	JMMAF	RY	
									Mυ	nici	pal ·	+ Edu	cation	
	TOTAL MUNI	СТРАТ. Т	ΔΥ	123.47	3	03/	10/202	4		TOTA	L TA	<b>{</b>		296.16
M	UNICIPAL STAT			120.17	4	05/	10/202	TOTAL	L STA	ATE PA	YMEN'	T		
	MUNICIPAL NE	T TAX D	JE		=	037	10/202		CAL N	ET T	X DUI	E		

#### DETACH THE STUBS BELOW AND RETURN WITH YOUR PAYMENT

# TOWN OF READSBORO TAX YEAR 023-2024

$\overline{}$	_					
1ST	PAYMENT DUE					
09/	09/10/2023					
	OFFICE MANE					
	OWNER NAME					
BLOOM	MARK & SUSAN					
	PARCEL ID					
ALPS010.243						
	243					
2207777	4					
INDOMA						
DUE						
AMOUNT	0.00					
PAID	0.00					
Bal						
Due						

# TOWN OF READSBORO

**TAX YEAR** 023-2024

2NE	PAYMENT DUE				
12/10/2023					
	OWNER NAME				
BLOOM	MARK & SUSAN				
	PARCEL ID				
ALPS010	0.243				
AMOUNT					
DUE					
AMOUNT	0.00				
PAID					
Bal					
Due					

# TOWN OF READSBORO TAX YEAR023-2024

3RD PAYMENT DUE

03/10/2024

OWNER NAME

BLOOM MARK & SUSAN

PARCEL ID

ALPS010.243

AMOUNT
DUE

AMOUNT
PAID

Bal
Due

4TF	H PAYMENT DUE					
05	05/10/2024					
OWNER NAME						
BLOOM	MARK & SUSAN					
	PARCEL ID					
ALPS010	ALPS010.243					
AMOUNT						
DUE						
AMOUNT	0.00					
PAID	0.00					
Bal						
Due						









# TOWN OF READSBORO

#### PO BOX 187

### READSBORO VT 05350 clerk@readsborovt.org (802) 423-5405

Turn over to the new owner if you have sold this property.

PARCEL ID BILL DATE TAX YEAR ALPS020.166 07/18/2023 2023-2024

TAXES UNPAID AFTER THE DUE DATE ARE DELINQUENT. MAXIMUM INTEREST AS ALLOWED BY LAW WILL BE CHARGED IN ADDITION TO A COLLECTORS FEE OF 8%. YOUR COOPERATION IS GREATLY APPRECIATED.

Description: LAND & DWELLING Location: 604 OBERDORF RD

TAX BILL

TOTAL PARCEL ACRES

SCL CODE: 161 SPAN # 513-161-10070

3.50

BODONY ANDREW & AGNES 41 EVERGREEN CIRCLE GRACEWOOD

MANHASSET NY 11030

FOR INCOME TAX PURPOSES

NONHOMESTEAD

A	SSESSED VA	LUE				NONHOMESTE	AD
REAL		205 <b>,</b> 800				205,8	300
TOTAL TAXABLE V	/ALUE	205,800				205,8	300
GRAND LIST V	ALUES	2,058.00				2,058	.00
TAX RATE NAME	MUNICIPAL TO TAX RATE	AXES x GRAND LIST =	TAXES	TAX RATE NAME		CATION TAXES RATE × GRAND LIST	= TAXES
Municipal Local Agreement	1.0189 0.0103	x2,058.00= x2,058.00=	2,096.89 21.20	NONHOMESTEAD EDUCA	ATION	1.4391 x2,058.00=	2,961.67
					se side for e alculation in		
				Payments	_	EDUCATION TAX	2,961.67
				1 09/10/2023		STATE PAYMENT ON NET TAX DUE	
				2 12/10/2023	Mı	TAX SUMMARY	tion
	TOTAL MUNI	CIPAL TAX	2,118.09	3 03/10/2024		TOTAL TAX	5,079.76
_	NICIPAL STAT UNICIPAL NE			4 05/10/2024		ATE PAYMENT IET TAX DUE	

#### DETACH THE STUBS BELOW AND RETURN WITH YOUR PAYMENT

#### TOWN OF READSBORO TAX YEAR 023-2024

1ST PAYMENT DUE 09/10/2023 OWNER NAME BODONY ANDREW & AGNES PARCEL ID ALPS020.166 TUUOMA DUE THUUNA 0.00 PAID

# TOWN OF READSBORO

TAX YEAR 023-2024

PAYMENT DUE						
12/10/2023						
OWNER NAME						
ANDREW & AGNES						
PARCEL ID						
ALPS020.166						
0.00						
<b>0.</b> 00						

#### TOWN OF READSBORO **TAX YEAR**023-2024

3RD PAYMENT DUE 03/10/2024 OWNER NAME BODONY ANDREW & AGNES PARCEL ID ALPS020.166 AMOUNT DUE AMOUNT 0.00 PAID Bal Due

#### TOWN OF READSBORO **TAX YEAR** 2023-2024

4TH	PAYMENT DUE			
05/10/2024				
C	WNER NAME			
BODONY A	NDREW & AGNES			
	PARCEL ID			
ALPS020	.166			
AMOUNT				
DUE				
AMOUNT	0.00			
PAID	0.00			
Bal				
Due				



Bal







# TOWN OF READSBORO

### PO BOX 187

### READSBORO VT 05350 clerk@readsborovt.org (802) 423-5405

Turn over to the new owner if you have sold this property.

PARCEL ID BILL DATE TAX YEAR ALPS020.152 07/18/2023 2023-2024

TAXES UNPAID AFTER THE DUE DATE ARE DELINQUENT. MAXIMUM INTEREST AS ALLOWED BY LAW WILL BE CHARGED IN ADDITION TO A COLLECTORS FEE OF 8%. YOUR COOPERATION IS GREATLY APPRECIATED.

Description: LAND & DWELLING Location: 379 OBERDORF RD

TAX BILL

BOEHM JO-AN BOEHM KARL

157 GREAT POND ROAD SIMSBURY CT 06070

SPAN # 513-161-10731 SCL CODE: 161 TOTAL PARCEL ACRES 1.20

FOR INCOME TAX PURPOSES

ASSESSED V	ALUE	NONHOMESTEAD
REAL	127,800	127,800
TOTAL TAXABLE VALUE	127,800	127,800
GRAND LIST VALUES	1,278.00	1,278.00
184177751		MATTOR ME COLUMN TO THE COLUMN

	MUNICIPAL TZ	AYES						E.	UCATIO	N ጥልሂፑ	٩	
TAX RATE NAME	TAX RATE	x GRAND	LIST =	TAXES	TAX	RATE	NAME		RATE		ND LIST	= TAXE
Municipal Local Agreement	1.0189 0.0103		78.00= 78.00=	1,302.15 13.16		OMESTE.	AD EDU	JCATION	1.4391	х	1,278.00	1,839.
								verse side for e calculation				
						Payme	nts	TOTA	L EDUC	ATION	TAX	1,839.
					1	09/	10/202	EDUCATION EDUCATION				
					2	12/	10/202	23	11)	AX SU	MMARY	
					2	00.7	10/000		unici	pal +	Educa	ation
	TOTAL MUNI	CIPAL T	AX	1,315.31	3	03/.	10/202	24	TOTA	L TAX		3,154.4
MU	JNICIPAL STAT			•	4	05/	10/202	TOTAL ST	ATE PA	YMENT		
	MUNICIPAL NE	TAX D	UE			007.	10,202	TOTAL	NET TA	X DUE		

#### DETACH THE STUBS BELOW AND RETURN WITH YOUR PAYMENT

#### TOWN OF READSBORO **TAX YEAR** 023-2024

		$\overline{}$			
1ST	PAYMENT	DUE			
09/10/2023					
(	OWNER NAM	Œ			
военм јо	-AN				
:	PARCEL II	)			
ALPS020.152					
AMOUNT					
DUE					
TOUOMA		0.00			
PAID		0.00			
Bal					
Due		,			

#### TOWN OF READSBORO **TAX YEAR** 023-2024

2NE	PAYMENT DUE			
12/	/10/2023			
	OWNER NAME			
военм с	JO-AN			
	PARCEL ID			
ALPS020	ALPS020.152			
AMOUNT				
DUE				
AMOUNT	0.00			
PAID	0.00			
Bal				
Due				

#### TOWN OF READSBORO **TAX YEAR**023-2024

PAYMENT DUE				
03/10/2024				
OWNER NAME				
O-AN				
PARCEL ID				
0.152				
0.00				
0.00				

<b>4</b> TH	PAYMENT	DUE	`		
05/10/2024					
0	WNER NAM	2			
военм јо	-AN				
	PARCEL II	)			
ALPS020	.152				
AMOUNT					
DUE					
AMOUNT		0.00			
PAID		0.00			
Bal					
Due			,		











# TOWN OF READSBORO

#### PO BOX 187

### READSBORO VT 05350 clerk@readsborovt.org (802) 423-5405

Turn over to the new owner if you have sold this property.

PARCEL ID BILL DATE TAX YEAR T04X250. 07/18/2023 2023-2024

TAXES UNPAID AFTER THE DUE DATE ARE DELINQUENT. MAXIMUM INTEREST AS ALLOWED BY LAW WILL BE CHARGED IN ADDITION TO A COLLECTORS FEE OF 8%. YOUR COOPERATION IS GREATLY APPRECIATED.

Description: LAND & DWELLING Location: 989 HOWE POND RD

TAX BILL

BOISVERT BENJAMIN 989 HOWE POND RD READSBORO VT 05350

HOUSESITE TAX INFORMATION SPAN # 513-161-10071 SCL CODE: 161 TOTAL PARCEL ACRES 5.00 HOUSESITE VALUE 228,200 HOUSESITE EDUCATION TAX 3,020.68 HOUSESITE MUNICIPAL TAX 2,348.63 HOUSESITE TOTAL TAX 5,369.31

FOR INCOME TAX PURPOSES

LUE		HOMESTEA	D		
235,700		235,700			
235,700		235,700			
2,357.00		2,357.00			
	TAXES	TAX RATE NAME	EDUCATION TAX RATE	ON TAXES  * GRAND LIST =	TAXES
x2,357.00= x2,357.00=	2,401.52 24.28	HOMESTEAD EDUCATIO	N 1.3237	x2,357.00=	3,119.96
		Payments	TOTAL EDU	CATION TAX	3,119.96
		1 09/10/2023			
		2 12/10/2023			on
	2 425 90	3 03/10/2024			5,545.76
	,	A 05 (10 (000A	TOTAL STATE P	AYMENT	
		05/10/2024	TOTAL NET T	AX DUE	
	235,700 2,357.00 XES x GRAND LIST = x2,357.00=	235,700  235,700  2,357.00  2,357.00=  x2,357.00=  x2,357.00=  x2,357.00=  2,401.52  24.28  CIPAL TAX  2,425.80	235,700 235,700 235,700 2,357.00 2,357.00 2,357.00  xxes x GRAND LIST = TAXES TAX RATE NAME  x2,357.00= x2,357.00= x2,357.00= 2,401.52 4.28  See rever tax rate of	235,700 235,700 2,357.00 2,357.00 2,357.00  xes x GRAND LIST = TAXES x2,357.00= x2,357.00= 2,401.52 24.28  See reverse side for educat tax rate calculation informa  Payments 1 09/10/2023 EDUCATION N 2 12/10/2023  Munice CIPAL TAX 2,425.80 4 05/10/2024 TOTAL STATE P	235,700 235,700 2,357.00 2,357.00  2,357.00  2,357.00  2,357.00   EDUCATION TAXES

TOWN OF READSBORO **TAX YEAR** 023-2024

1ST	PAYMENT	DUE
09/1	10/2023	
(	OWNER NAM	Æ
BOISVERT	BENJAMIN	
1	PARCEL II	)
T04X250.		
AMOUNT		
DUE		
AMOUNT		0.00
PAID		0.00
Bal		
Due		

TOWN OF READSBORO **TAX YEAR** 023-2024

2ND	PAYMENT DUE
12/	10/2023
	OWNER NAME
BOISVER	RT BENJAMIN
	PARCEL ID
T04X250	).
AMOUNT	
DUE	
TRUOMA	0.00
PAID	0.00
Bal	_
Due	

TOWN OF READSBORO **TAX YEAR**023-2024

3RI	PAYMENT DUE	١
03.	/10/2024	
	OWNER NAME	
BOISVER	T BENJAMIN	
	PARCEL ID	
T04X25	0.	
AMOUNT		
DUE		
AMOUNT	0.00	
PAID	0.00	
Bal		
Due		,

<b>4TH</b>	PAYMENT	DUE			
05,	05/10/2024				
C	WNER NAM	2			
BOISVERT	BENJAMIN				
	PARCEL II	)			
T04X250.	,				
AMOUNT					
DUE					
AMOUNT		0.00			
PAID		0.00			
Bal					
Due					









# TOWN OF READSBORO

### PO BOX 187

### READSBORO VT 05350 clerk@readsborovt.org (802) 423-5405

Turn over to the new owner if you have sold this property.

 PARCEL ID
 BILL DATE
 TAX YEAR

 T01X710.
 07/18/2023
 2023-2024

TAXES UNPAID AFTER THE DUE DATE ARE DELINQUENT. MAXIMUM INTEREST AS ALLOWED BY LAW WILL BE CHARGED IN ADDITION TO A COLLECTORS FEE OF 8%. YOUR COOPERATION IS GREATLY APPRECIATED.

Description: LAND & DWELING Location: 2949 VT ROUTE 100

TAX BILL

BOISVERT MICHAEL
BOISVERT KAREN
PO BOX 134
READSBORO VT 05350

HOUSESITE TAX INFORMATION
SPAN # 513-161-10761 SCL CODE: 161
TOTAL PARCEL ACRES 16.00
HOUSESITE VALUE 202,800
HOUSESITE EDUCATION TAX 2,684.46
HOUSESITE MUNICIPAL TAX 2,087.22
HOUSESITE TOTAL TAX 4,771.68

FOR INCOME TAX PURPOSES

ASSESSED VALUE				HOMESTEA	AD	
REAL		224,200		224,200		
TOTAL TAXABLE	E VALUE	224,200		224,200		
GRAND LIST		2,242.00		2,242.00		
TAX RATE NAME	MUNICIPAL TAX RATE	XES x GRAND LIST =	TAXES	TAX RATE NAME	EDUCATION TAXES  TAX RATE	TAXES
Municipal Local Agreement	1.0189 0.0103	x2,242.00= x2,242.00=	2,284.37 23.09	HOMESTEAD EDUCATION	ON 1.3237 x2,242.00=	2,967.74
					rse side for education calculation information.	
				Payments	TOTAL EDUCATION TAX	2,967.74
				1 09/10/2023	EDUCATION STATE PAYMENT EDUCATION NET TAX DUE	
				2 12/10/2023	TAX SUMMARY Municipal + Education	
	TOTAL MUNI	CIPAL TAX	2,307.46	3 03/10/2024	TOTAL TAX	5,275.20
1	MUNICIPAL STAT MUNICIPAL NE			4 05/10/2024	TOTAL STATE PAYMENT TOTAL NET TAX DUE	

#### DETACH THE STUBS BELOW AND RETURN WITH YOUR PAYMENT

# TOWN OF READSBORO TAX YEAR 023-2024

1ST	PAYMENT	DUE
09/1	.0/2023	
C	WNER NAM	1E
BOISVERT	MICHAEL	
I	PARCEL II	)
T01X710.		
AMOUNT		
DUE		
TRUOMA		0.00
PAID		0.00
Bal		
Due		,

# TOWN OF READSBORO TAX YEAR 023-2024

2ND PAYMENT DUE
12/10/2023

OWNER NAME
BOISVERT MICHAEL

PARCEL ID

AMOUNT	
DUE	
TUNOMA	0.00
PAID	0.00
Bal	

T01X710.

Due

# TOWN OF READSBORO TAX YEAR023-2024

3RI	PAYMENT DUE
03,	/10/2024
	OWNER NAME
BOISVER	T MICHAEL
	PARCEL ID
T01X71	0.
AMOUNT	
DUE	
AMOUNT	0.00
PAID	0.00
Bal	
Due	

<b>4</b> TH	PAYMENT	DUE
05,	/10/2024	
C	WNER NAM	<u>c</u>
BOISVERT	MICHAEL	
	PARCEL II	)
T01X710.	,	
TRUOMA		
DUE		
TUUOMA		0.00
PAID		0.00
Bal		·
Due		









# TOWN OF READSBORO

#### PO BOX 187

### READSBORO VT 05350 clerk@readsborovt.org (802) 423-5405

Turn over to the new owner if you have sold this property.

PARCEL ID	BILL DATE	TAX YEAR
T04X670.	07/18/2023	2023-2024

TAXES UNPAID AFTER THE DUE DATE ARE DELINQUENT. MAXIMUM INTEREST AS ALLOWED BY LAW WILL BE CHARGED IN ADDITION TO A COLLECTORS FEE OF 8%. YOUR COOPERATION IS GREATLY APPRECIATED.

Description: LAND & DWELLINGS Location: 2373 HOWE POND RD

TAX BILL

BOISVERT NICHOLAS M BOISVERT ELISHA B 2373 HOWE POND RD READSBORO VT 05350 HOUSESITE TAX INFORMATION
SPAN # 513-161-10395 SCL CODE: 161
TOTAL PARCEL ACRES 60.45
HOUSESITE VALUE 287,100
HOUSESITE EDUCATION TAX 3,800.34
HOUSESITE MUNICIPAL TAX 2,954.83
HOUSESITE TOTAL TAX 6,755.17

FOR INCOME TAX PURPOSES

ASSESSED VALUE			D.	
426,600		426,600		
		426,600		
4,266.00		4,266.00		
	TAXES	TAX RATE NAME	EDUCATION TAXES TAX RATE x GRAND LIST =	TAXES
1.0189	•		ON 1.3237 x4,266.00=	5,646.90
		tax rate o	alculation information.	5,646.90
		1 09/10/2023	EDUCATION STATE PAYMENT EDUCATION NET TAX DUE	3,040.30
		2 12/10/2023	TAX SUMMARY Municipal + Education	n
PAL STATE PAYMENT	4,390.54		TOTAL TAX 1  TOTAL STATE PAYMENT  TOTAL NET TAX DUE	.0,037.44
	426,600  E 426,600  S 4,266.00  ICIPAL TAXES  AX RATE × GRAND LIST =  1.0189 ×4,266.00=	426,600  E	426,600 426,600  426,600  426,600  426,600  4,266.00  4,266.00  1.0189	## ## ## ## ## ## ## ## ## ## ## ## ##

#### DETACH THE STUBS BELOW AND RETURN WITH YOUR PAYMENT

# TOWN OF READSBORO TAX YEAR 023-2024

$\overline{}$	
1ST	PAYMENT DUE
09/1	0/2023
C	WNER NAME
BOISVERT	NICHOLAS M
I	PARCEL ID
T04X670.	
AMOUNT	
DUE	
TUUOMA	0.00
PAID	0.00
Bal	
Due	

# TOWN OF READSBORO TAX YEAR 023-2024

0375	
2NL	PAYMENT DUE
12/	10/2023
	OWNER NAME
BOISVE	RT NICHOLAS M
	PARCEL ID
T04X670	).
AMOUNT	
DUE	
TRUOMA	0.00
PAID	0.00
Bal	
Due	

# TOWN OF READSBORO TAX YEAR023-2024

3RI	PAYMENT DUE					
03.	03/10/2024					
	OWNER NAME					
BOISVER	T NICHOLAS M					
	PARCEL ID					
T04X67	0.					
AMOUNT						
DUE						
AMOUNT	0.00					
PAID	0.00					
Bal						
Due						

# TOWN OF READSBORO TAX YEAR 2023-2024

<b>4</b> TH	PAYMENT DUE
05,	/10/2024
O	WNER NAME
BOISVERT	NICHOLAS M
	PARCEL ID
T04X670.	,
TRUOMA	
DUE	
AMOUNT	0.00
PAID	0.00
Bal	
Due	











## TOWN OF READSBORO

### PO BOX 187

### READSBORO VT 05350 clerk@readsborovt.org (802) 423-5405

Turn over to the new owner if you have sold this property.

PARCEL ID BILL DATE TAX YEAR VGLN612. 07/18/2023 2023-2024

TAXES UNPAID AFTER THE DUE DATE ARE DELINQUENT. MAXIMUM INTEREST AS ALLOWED BY LAW WILL BE CHARGED IN ADDITION TO A COLLECTORS FEE OF 8%. YOUR COOPERATION IS GREATLY APPRECIATED.

Description: LAND & DWELLING

TAX BILL

Location: 198 GLEN AVE

BOLNER JOHN 198 GLENN AVE

READSBORO VT 05350

HOUSESITE TAX INFORMATION

SPAN # 513-161-10072 SCL CODE: 161

0.91 TOTAL PARCEL ACRES HOUSESITE VALUE 125,700

HOUSESITE EDUCATION TAX 1,663.89 HOUSESITE MUNICIPAL TAX

1,293.67 HOUSESITE TOTAL TAX 2,957.56

FOR INCOME TAX PURPOSES

ASSESSED VALUE				H	OMESTEA	D			
REAL		125,700		125	,700				
TOTAL TAXABLE VALUE		125,700		125		125,700			
GRAND LIST V	ALUES	1,257.00		1,25	57.00				
	MUNICIPAL T	AXES				131	DUCATION	TAXES	
TAX RATE NAME	TAX RATE	x GRAND LIST =	TAXES	TAX RAT	E NAME	TAX	RATE	x GRAND LIST =	TAXES
Municipal Local Agreement	1.0189 0.0103	x1,257.00= x1,257.00=	1,280.72 12.95		D EDUCATIO	DN	1.3237	x1,257.00=	1,663.89
				See reverse side for tax rate calculation					
				Pav	ments	TOTA	L EDUC	ATION TAX	1,663.89
					9/10/2023			E PAYMENT T TAX DUE	
				2 1	2/10/2023	M		AX SUMMARY pal + Educati	on
	TOTAL MUN		1,293.67		3/10/2024	TOTAL ST	TOTA	L TAX	2,957.56
	NICIPAL STA: MUNICIPAL NE			4 0	5/10/2024		NET TA		

#### DETACH THE STUBS BELOW AND RETURN WITH YOUR PAYMENT

TOWN OF READSBORO TAX YEAR 023-2024

1ST PAYMENT DUE 09/10/2023 OWNER NAME BOLNER JOHN PARCEL ID VGLN612. TUUOMA DUE TUUOMA 0.00 PAID Bal Due

TOWN OF READSBORO TAX YEAR 023-2024

2ND PAYMENT DUE 12/10/2023 OWNER NAME BOLNER JOHN PARCEL ID VGLN612. AMOUNT DUE THUUMA 0.00 PAID Bal Due

TOWN OF READSBORO **TAX YEAR**023-2024

3RD PAYMENT DUE 03/10/2024 OWNER NAME BOLNER JOHN PARCEL ID VGLN612. AMOUNT DUE AMOUNT 0.00 PAID Bal Due

<b>4</b> TH	PAYM	ENT I	DUE	١
05,	/10/20	024		
C	WNER	NAME		
BOLNER J	OHN			
	PARCE	L ID		
VGLN612.	,			
AMOUNT				
DUE				
AMOUNT			0.00	
PAID			0.00	
Bal				
Due				,









# TOWN OF READSBORO

#### PO BOX 187

### READSBORO VT 05350 clerk@readsborovt.org (802) 423-5405

Turn over to the new owner if you have sold this property.

PARCEL ID BILL DATE TAX YEAR T06X050. 07/18/2023 2023-2024

TAXES UNPAID AFTER THE DUE DATE ARE DELINQUENT. MAXIMUM INTEREST AS ALLOWED BY LAW WILL BE CHARGED IN ADDITION TO A COLLECTORS FEE OF 8%. YOUR COOPERATION IS GREATLY APPRECIATED.

Description: LAND & DWELLING

TAX BILL

Location: 336 CASE LANE

**BOLOGNANI JON** 336 CASE LANE

READSBORO VT 05350-0051

HOUSESITE TAX INFORMATION

SPAN # 513-161-10077 SCL CODE: 161

TOTAL PARCEL ACRES 1.00 HOUSESITE VALUE 116,900

HOUSESITE EDUCATION TAX 1,547.41

HOUSESITE MUNICIPAL TAX 1,203.11

HOUSESITE TOTAL TAX 2,750.52

					FOR INCOME	TAX PURPOSES	<u> </u>
	ASSESSED VA	LUE		HOMESTE	AD.		
REAL		116,900		116,900			
TOTAL TAXABLE	VALUE	116,900	-	116,900			
GRAND LIST	VALUES	1,169.00		1,169.00			
TAX RATE NAME	MUNICIPAL T	AXES x GRAND LIST =	TAXES	TAX RATE NAME	EDUCATIO TAX RATE	N TAXES  x GRAND LIST =	TAXES
Municipal Local Agreement	1.0189 0.0103	x1,169.00= x1,169.00=		HOMESTEAD EDUCATION	ON 1.3237	x1,169.00=	1,547.4
				tax rate (	rse side for educat. calculation informa	tion.	1 545 4
				Payments		CATION TAX	1,547.4
				1 09/10/2023	EDUCATION STA		
				2 12/10/2023		AX SUMMARY pal + Educati	on
	TOTAL MUN	ICIPAL TAX	1,203.11	3 03/10/2024	TOTA	AL TAX	2,750.52
M	UNICIPAL STA' MUNICIPAL NI			4 05/10/2024	TOTAL STATE P		
			BELOW AND	RETURN WITH YO			-

#### TOWN OF READSBORO **TAX YEAR** 023-2024

1ST	PAYMENT	DUE
09/1	10/2023	
(	OWNER NAM	Æ
BOLOGNAN	I JON	
1	PARCEL I	)
T06X050.		
AMOUNT		
DUE		
TUONA		0.00
PAID		0.00
Bal		
Due		

### TOWN OF READSBORO

**TAX YEAR**023-2024

2NE	PAYMENT DUE
12/	10/2023
	OWNER NAME
BOLOGNA	ANI JON
	PARCEL ID
T06X050	).
AMOUNT	
DUE	
AMOUNT	0.00
PAID	
Bal	
Due	

### TOWN OF READSBORO

**TAX YEAR**023-2024

PAYMENT DUE
/10/2024
OWNER NAME
NI JON
PARCEL ID
0.
0.00
0.00

### TOWN OF READSBORO

**TAX YEAR** 2023-2024

<b>4TH</b>	PAYN	ŒNT	DUE `
05,	/10/2	024	
C	WNER	NAM	E
BOLOGNAN	I JON		
	PARCE	L I	D
T06X050.	,		
AMOUNT			
DUE			
AMOUNT			0.00
PAID			0.00
Bal			
Due			









# TOWN OF READSBORO

#### PO BOX 187

### READSBORO VT 05350 clerk@readsborovt.org (802) 423-5405

Turn over to the new owner if you have sold this property.

BILL DATE	TAX YEAR
07/18/2023	2023-2024
	07/18/2023

TAXES UNPAID AFTER THE DUE DATE ARE DELINQUENT. MAXIMUM INTEREST AS ALLOWED BY LAW WILL BE CHARGED IN ADDITION TO A COLLECTORS FEE OF 8%. YOUR COOPERATION IS GREATLY APPRECIATED.

Description: LAND & DWELLING

TAX BILL

Location: 45 CHISTE RD

BOLOGNANI KUNIGUNDA TRUSTEE OF K M BOLOGNANI 2002 REVOCABLE TRUST

PO BOX 183

READSBORO VT 05350

HOUSESITE TAX INFORMATION

SPAN # 513-161-10074 SCL CODE: 161

61.00 TOTAL PARCEL ACRES

HOUSESITE VALUE 171,000 HOUSESITE EDUCATION TAX

HOUSESITE MUNICIPAL TAX

2,263.53 1,759.93

HOUSESITE TOTAL TAX

4,023.46

FOR INCOME TAX PURPOSES

			FOR INCOME TAX FORFORD
ASSESSED	VALUE	HOMESTEAD	
REAL	235,600	235,600	
EXEMPTION			
VETERANS	40,000	40,000	
TOTAL TAXABLE VALUE	195,600	195,600	
GRAND LIST VALUES	1,956.00	1,956.00	
MUNICIPA			EDUCATION TAXES
TAX RATE NAME TAX RA'	TE x GRAND LIST =	TAXES TAX RATE NAME	TAX RATE x GRAND LIST = TAXES

	MUNICIPAL T	AXES						ED	UCATIO	TAXE	s	$\longrightarrow$
TAX RATE NAME	TAX RATE	x GRAND	LIST =	TAXES	TAX	RATE	NAME		RATE		ND LIST =	TAXES
Municipal Local Agreement	1.0189 0.0103		56.00= 56.00=	1,992.97 20.15		STEAD	EDUCAT	CION	1.3237	х	1,956.00=	2,589.16
								erse side for calculation i				
						Payme	nts	TOTA	L EDUC	ATION	TAX	2,589.16
					1	09/	10/202	EDUCATION EDUCAT				
					2	12/	10/202	13	ı V	AX SU	MMARY	
								M	unici	pal +	Educat	ion
	TOTAL MUNI	CTDAT TO	7.V	2,013.12	3	03/	10/202	4	TOTA	L TAX		4,602.28
мт	IOIAL MONI UNICIPAL STAT			2,013.12	1	0.5.7	10/000	TOTAL ST	ATE PA	YMENT		
	MUNICIPAL NE				7	05/	10/202	TOTAL 1	NET TA	X DUE		

#### DETACH THE STUBS BELOW AND RETURN WITH YOUR PAYMENT

#### TOWN OF READSBORO **TAX YEAR** 023-2024

$\overline{}$	
1ST	PAYMENT DUE
09/	10/2023
(	OWNER NAME
BOLOGNAN	I KUNIGUNDA
	PARCEL ID
VJRV909.	
AMOUNT	
DUE	
AMOUNT	0.00
PAID	0.00
Bal	
Due	

# TOWN OF READSBORO

**TAX YEAR** 023-2024

2NE	PAYMENT DUE						
12/	12/10/2023						
	OWNER NAME						
BOLOGNA	ANI KUNIGUNDA						
	PARCEL ID						
VJRV909	9.						
AMOUNT							
DUE							
TUUOMA	0.00						
PAID	0.00						
Bal							
Due							

#### TOWN OF READSBORO **TAX YEAR**023-2024

3RI	PAYMENT DUE					
03/10/2024						
	OWNER NAME					
BOLOGNA	NI KUNIGUNDA					
PARCEL ID						
VJRV909.						
AMOUNT						
DUE						
AMOUNT	0.00					
PAID	0.00					
Bal						

#### TOWN OF READSBORO **TAX YEAR** 2023-2024

<b>4</b> TH	PAYMENT DUE
05.	/10/2024
C	WNER NAME
BOLOGNAN	I KUNIGUNDA
	PARCEL ID
VJRV909.	•
AMOUNT	
DUE	
AMOUNT	0.00
PAID	0.00
Bal	
Due	<b> </b>









# TOWN OF READSBORO

#### PO BOX 187

### READSBORO VT 05350 clerk@readsborovt.org (802) 423-5405

Turn over to the new owner if you have sold this property.

PARCEL ID	BILL DATE	TAX YEAR
T23X600.	07/18/2023	2023-2024

TAXES UNPAID AFTER THE DUE DATE ARE DELINQUENT. MAXIMUM INTEREST AS ALLOWED BY LAW WILL BE CHARGED IN ADDITION TO A COLLECTORS FEE OF 8%. YOUR COOPERATION IS GREATLY APPRECIATED.

Description: LAND & DWELLING Location: 1471 KING HILL RD

TAX BILL

BOLOGNANI LEE J & DIANE M 1471 KING HILL RD READSBORO VT 05350

HOUSESITE TAX INFORMATION SPAN # 513-161-10078 SCL CODE: 161 4.10 TOTAL PARCEL ACRES HOUSESITE VALUE 122,600 HOUSESITE EDUCATION TAX 1,622.86 HOUSESITE MUNICIPAL TAX 1,261.80 HOUSESITE TOTAL TAX 2,884.66

FOR INCOME TAX PURPOSES

VALUE		HOMESTEA	D	`
126,300		126,300		
126,300		126,300		
1,263.00		1,263.00		
	TAXES	TAX RATE NAME	EDUCATION TAXES TAX RATE x GRAND LIST =	TAXES
•	1,286.84 13.01			1,671.83
			alculation information.  TOTAL EDUCATION TAX	1,671.83
		1 09/10/2023	EDUCATION NET TAX DUE	
			Municipal + Education	
	1,299.85	4 05/10/2024	TOTAL TAX  TOTAL STATE PAYMENT  TOTAL NET TAX DUE	2,971.68
	126,300  1,263.00  1,263.00  E x GRAND LIST =  89	126,300  1,263.00  1,263.00  TAXES E x GRAND LIST = TAXES 89 x1,263.00= 1,286.84 03 x1,263.00= 13.01  UNICIPAL TAX TATE PAYMENT  1,299.85	126,300 126,300  1,263.00 1,263.00  1,263.00 1,263.00  TAXES BY X1,263.00= 1,286.84 HOMESTEAD EDUCATION  3 x1,263.00= 1,286.84 HOMESTEAD EDUCATION  See rever tax rate of tax	126,300  1,263.00  1,263.00  1,263.00  1,263.00  1,263.00  1,263.00  1,263.00  1,286.84 HOMESTEAD EDUCATION 1.3237 x1,263.00=  x1,263.00=  x1,263.00=  1,286.84 13.01  See reverse side for education tax rate calculation information.  Payments  1 09/10/2023  FAX RATE PAYMENT  1 09/10/2024  TOTAL EDUCATION TAX EDUCATION NET TAX DUE  2 12/10/2023  TAX SUMMARY Municipal + Education TOTAL TAX TOTAL TAX TOTAL TAX TOTAL STATE PAYMENT

#### TOWN OF READSBORO TAX YEAR 023-2024

$\overline{}$	
1ST	PAYMENT DUE
09/1	10/2023
	OWNER NAME
•	MNEK NAME
BOLOGNAN	I LEE J & DIANE M
	PARCEL ID
T23X600.	
AMOUNT	
DUE	
TUNOMA	0.00
PAID	0.00
Bal	
Due	

#### TOWN OF READSBORO **TAX YEAR** 023-2024

2ND PAYMENT DUE 12/10/2023 OWNER NAME BOLOGNANI LEE J & DIANE M

PARCEL ID T23X600. AMOUNT DUE THUUMA 0.00 PAID Bal

#### TOWN OF READSBORO **TAX YEAR**023-2024

3RI	PAYMENT DUE
03,	/10/2024
	OWNER NAME
BOLOGNA	NI LEE J & DIANE M
	PARCEL ID
T23X60	0.
AMOUNT	
DUE	
AMOUNT	0.00
PAID	0.00
Bal	
Due	

#### TOWN OF READSBORO **TAX YEAR** 2023-2024

<b>4</b> TH	PAYMENT DUE
05,	/10/2024
C	WNER NAME
BOLOGNAN	I LEE J & DIANE M
	PARCEL ID
T23X600.	,
AMOUNT	
DUE	
AMOUNT	0.00
PAID	0.00
Bal	
Due	











# TOWN OF READSBORO

#### PO BOX 187

### READSBORO VT 05350 clerk@readsborovt.org (802) 423-5405

Turn over to the new owner if you have sold this property.

 PARCEL ID
 BILL DATE
 TAX YEAR

 VMAN142.
 07/18/2023
 2023-2024

TAXES UNPAID AFTER THE DUE DATE ARE DELINQUENT. MAXIMUM INTEREST AS ALLOWED BY LAW WILL BE CHARGED IN ADDITION TO A COLLECTORS FEE OF 8%. YOUR COOPERATION IS GREATLY APPRECIATED.

Description: LAND & DWELLING

TAX BILL

Location: 7050 MAIN ST

BOLOGNANI MARIO BOLOGNANI ROSE

PO BOX 42

READSBORO VT 05350

HOUSESITE TAX INFORMATION

SPAN # 513-161-10079 SCL CODE: 161

TOTAL PARCEL ACRES 0.17 HOUSESITE VALUE 116,700

HOUSESITE VALUE 116,700 HOUSESITE EDUCATION TAX 1,544.76

HOUSESITE MUNICIPAL TAX 1,201.08

HOUSESITE TOTAL TAX 2,745.84

FOR INCOME TAX PURPOSES

	ASSESSED VA	LUE		HOMESTE	AD			
REAL		116,700		116,700				
TOTAL TAXAB	LE VALUE	116,700		116,700				
GRAND LIS	T VALUES	1,167.00		1,167.00				
TAX RATE NAME	MUNICIPAL T	AXES x GRAND LIST =	TAXES	TAX RATE NAME	EDU TAX	CATION !	TAXES GRAND LIST =	TAXES
Municipal Local Agreement	1.0189 0.0103	x1,167.00= x1,167.00=		HOMESTEAD EDUCATION		1.3237	x1,167.00=	1,544.76
					rse side for e calculation in		n.	
				Payments	TOTAL	EDUCAT	ION TAX	1,544.76
				1 09/10/2023	EDUCATION EDUCATI		PAYMENT TAX DUE	
				2 12/10/2023	Mu		SUMMARY 1 + Educati	on
		ICIPAL TAX	1,201.08	3 03/10/2024	TOTAL STA	TOTAL	TAX	2,745.84
	MUNICIPAL STA			4 05/10/2024	TOTAL N			

#### DETACH THE STUBS BELOW AND RETURN WITH YOUR PAYMENT

TOWN OF READSBORO
TAX YEAR 023-2024

1ST PAYMENT DUE

09/10/2023

OWNER NAME

BOLOGNANI MARIO

PARCEL ID

VMAN142.

AMOUNT
DUE

AMOUNT
PAID

Bal
Due

TOWN OF READSBORO

TAX YEAR 023-2024

2NI	PAYMENT	DUE
12/	10/2023	
	OWNER NAM	Æ
BOLOGN	ANI MARIO	
	PARCEL I	D
VMAN142	2.	
AMOUNT		
DUE		
TUNOMA		0.00
PAID		
Bal		
Due		

TOWN OF READSBORO
TAX YEAR023-2024

(3RI	PAYMENT DUE
03.	/10/2024
	OWNER NAME
BOLOGNA	NI MARIO
	PARCEL ID
VMAN14	2.
AMOUNT	_
DUE	
AMOUNT	0.00
PAID	0.00
Bal	
Due	

( 4TH	PAY	MENI	י שם	E
05,	/10/2	2024		
C	WNER	NAN	Æ	
BOLOGNAN	I MAR	IO		
	PARC	EL I	:D	
VMAN142.				
AMOUNT				
DUE				
AMOUNT			0	.00
PAID			0 .	. 00
Bal				
Due				









# TOWN OF READSBORO

#### PO BOX 187

### READSBORO VT 05350 clerk@readsborovt.org (802) 423-5405

Turn over to the new owner if you have sold this property.

3,823.46

PARCEL ID	BILL DATE	TAX YEAR
T01X960.	07/18/2023	2023-2024

TAXES UNPAID AFTER THE DUE DATE ARE DELINQUENT. MAXIMUM INTEREST AS ALLOWED BY LAW WILL BE CHARGED IN ADDITION TO A COLLECTORS FEE OF 8%. YOUR COOPERATION IS GREATLY APPRECIATED.

Description: LAND & DWELLING Location: 1109 VT ROUTE 100

TAX BILL

BOLTE TRAVIS W. BOLTE MARYELLEN 1109 RT. 100

READSBORO VT 05350

HOUSESITE TAX INFORMATION

SPAN # 513-161-10607 SCL CODE: 161

3.22 TOTAL PARCEL ACRES HOUSESITE VALUE

162,500 HOUSESITE EDUCATION TAX 2,151.01

HOUSESITE MUNICIPAL TAX 1,672.45 HOUSESITE TOTAL TAX

FOR INCOME TAX PURPOSES

I	ASSESSED VAL	UE		HOMESTEA	D	
REAL		165,600		165,600		
TOTAL TAXABLE	VALUE	165,600		165,600		
GRAND LIST V	ALUES	1,656.00		1,656.00		
TAX RATE NAME	MUNICIPAL TAX TAX RATE >	KES GRAND LIST =	TAXES	TAX RATE NAME	EDUCATION TAXES TAX RATE x GRAND	LIST = TAXES
Municipal Local Agreement	1.0189 0.0103	x1,656.00= x1,656.00=	1,687.29 17.06		2.020	2,192.05
					TOTAL EDUCATION TOTAL EDUCATION TOTAL EDUCATION TOTAL EDUCATION TOTAL EDUCATION TOTAL EDUCATION NET TAX D	NT
				2 12/10/2023	TAX SUMM Municipal + E	
	TOTAL MUNIC NICIPAL STATE MUNICIPAL NET	E PAYMENT	1,704.35	3 03/10/2024 4 05/10/2024	TOTAL TAX TOTAL STATE PAYMENT TOTAL NET TAX DUE	3,896.40

#### TOWN OF READSBORO TAX YEAR 023-2024

1ST PAYMENT DUE 09/10/2023 OWNER NAME BOLTE TRAVIS W. PARCEL ID T01X960. TUUOMA DUE THUUNA 0.00 PAID

# TOWN OF READSBORO

TAX YEAR 023-2024

2NE	PAYMENT DUE				
12/10/2023					
	OWNER NAME				
BOLTE 1	TRAVIS W.				
	PARCEL ID				
T01X960.					
AMOUNT					
DUE					
TRUOMA	0.00				
PAID					
Bal					
Due					

#### TOWN OF READSBORO **TAX YEAR**023-2024

3RD PAYMENT DUE 03/10/2024 OWNER NAME BOLTE TRAVIS W. PARCEL ID T01X960. AMOUNT DUE AMOUNT 0.00 PAID Bal Due

#### TOWN OF READSBORO **TAX YEAR** 2023-2024

4TH PAYMENT DUE

05/10/2024 OWNER NAME BOLTE TRAVIS W. PARCEL ID T01X960. AMOUNT DUE AMOUNT

PAID

Bal

Due

Bal

Due







0.00

# TOWN OF READSBORO

#### PO BOX 187

### READSBORO VT 05350 clerk@readsborovt.org (802) 423-5405

Turn over to the new owner if you have sold this property.

PARCEL ID BILL DATE TAX YEAR ALPS010.027 07/18/2023 2023-2024

TAXES UNPAID AFTER THE DUE DATE ARE DELINQUENT. MAXIMUM INTEREST AS ALLOWED BY LAW WILL BE CHARGED IN ADDITION TO A COLLECTORS FEE OF 8%. YOUR COOPERATION IS GREATLY APPRECIATED.

Description: LAND & DWELLING Location: 71 LEBENSDORF LANE

TAX BILL

BONATZ JOHN R & MAYA W 27 LEBENSDORF LN BOX A-27 READSBORO VT 05350

HOUSESITE TAX INFORMATION SPAN # 513-161-10085 SCL CODE: 161 TOTAL PARCEL ACRES 1.00 HOUSESITE VALUE 130,400 HOUSESITE EDUCATION TAX 1,726.10 HOUSESITE MUNICIPAL TAX 1,342.06 HOUSESITE TOTAL TAX 3,068.16

FOR INCOME TAX PURPOSES

					TON INCOME TAX TONEOSEC	
ASSESSED VALUE		UE		HOMESTEA	AD.	
REAL		130,400		130,400		
TOTAL TAXABLE	VALUE	130,400		130,400		
GRAND LIST	VALUES	1,304.00		1,304.00		
	MUNICIPAL TAX	ŒS			EDUCATION TAXES	$\longrightarrow$
TAX RATE NAME	TAX RATE >	GRAND LIST =	TAXES	TAX RATE NAME	TAX RATE x GRAND LIST =	TAXES
Municipal Local Agreement	1.0189 0.0103	x1,304.00= x1,304.00=	1,328.63 13.43	HOMESTEAD EDUCATIO	DN 1.3237 x1,304.00=	1,726.10
					rse side for education calculation information.	
				Payments	TOTAL EDUCATION TAX	1,726.10
				1 09/10/2023	EDUCATION STATE PAYMENT	
				03/10/2023	EDUCATION NET TAX DUE	
				2 12/10/2023	TAX SUMMARY	
					Municipal + Educati	on
				3 03/10/2024	TOTAL TAX	3,068.16
	TOTAL MUNIC	CIPAL TAX	1,342.06			3,000.10
М	UNICIPAL STATE	PAYMENT		4 05/10/2024	TOTAL STATE PAYMENT	
	MUNICIPAL NET	TAX DUE			TOTAL NET TAX DUE	
	DETT	כם החב כשווהם	BELOW AND	PETTION WITH VO	NID DAVMENT	

#### TOWN OF READSBORO **TAX YEAR** 023-2024

$\overline{}$					
1ST	PAYMENT DUE				
09/10/2023					
OWNER NAME					
BONATZ (	JOHN R & MAYA W				
	PARCEL ID				
ALPS010.027					
AMOUN!	Ţ.				
DUE					
TUUOMA	0.00				
PAID	0.00				
Bal					
Due					

#### TOWN OF READSBORO **TAX YEAR** 023-2024

2NE	PAYMENT DUE				
12/10/2023					
	OWNER NAME				
BONATZ	JOHN R & MAYA W				
	PARCEL ID				
ALPS010	0.027				
AMOUNT					
DUE					
TRUOMA	0.00				
PAID	0.00				
Bal					
Due					

#### TOWN OF READSBORO **TAX YEAR**023-2024

3RI	PAYMENT DUE				
03/10/2024					
OWNER NAME					
BONATZ	JOHN R & MAYA W				
	PARCEL ID				
ALPS01	0.027				
AMOUNT					
DUE					
AMOUNT	0.00				
PAID	0.00				
Bal					
Due					

<b>4</b> TH	PAYMENT DUE				
05/10/2024					
C	WNER NAME				
BONATZ J	OHN R & MAYA W				
	PARCEL ID				
ALPS010	.027				
TRUOMA					
DUE					
THUUMA	0.00				
PAID	0.00				
Bal					
Due					









# TOWN OF READSBORO

#### PO BOX 187

### READSBORO VT 05350 clerk@readsborovt.org (802) 423-5405

Turn over to the new owner if you have sold this property.

PARCEL ID BILL DATE | TAX YEAR ALPS010.015 07/18/2023 2023-2024

TAXES UNPAID AFTER THE DUE DATE ARE DELINQUENT. MAXIMUM INTEREST AS ALLOWED BY LAW WILL BE CHARGED IN ADDITION TO A COLLECTORS FEE OF 8%. YOUR COOPERATION IS GREATLY APPRECIATED.

Description: LAND

Location: LEBENSDORF LANE

TAX BILL

BOROVSKY JAMES & GEORGE

BREAULT ELLEN 741 WEST STREET

SOUTHINGTON CT 06489

SPAN # 513-161-10089 SCL CODE: 161 TOTAL PARCEL ACRES

1.00

FOR INCOME TAX PURPOSES

		101(11(001111 11111 1 0111 00110
ASSESSED VAI	LUE	NONHOMESTEAD
REAL	9,600	9,600
TOTAL TAXABLE VALUE	9,600	9,600
GRAND LIST VALUES	96.00	96.00
MINITOTE AT TO	YEC	EDUCATION TAYES

$\succeq$	\#******** #\$***						*****	· maire	-	
	MUNICIPAL TAX						DUCATION			`
TAX RATE NAME	TAX RATE x	GRAND LIST =	TAXES	TAX RA	TE NAME	KAT 2	RATE	x GRA	ND LIST =	TAXES
Municipal	1.0189	x96.00=	97.78							
Local Agreement	0.0103	x96.00=	0.99	NONHOME	STEAD EI	DUCATION	1.4391		x96.00=	138.15
						everse side for ce calculation				
				Pa	yments	TOTA	L EDUC	ATION	TAX	138.15
				1	<u>-</u> 09/10/20	EDUCATIO	N STAT	E PAY	MENT	
					,,	-	ION NE	T TAX	DUE	
				2	12/10/20	)23	ĮŲ.	AX SU	MMARY	
							unici	pal +	Education	
			98.77	3	03/10/20	024	TOTA	L TAX		236.92
	TOTAL MUNICI		30.11	_		TOTAL ST	ATE PA	YMENT		
M	UNICIPAL STATE			4	05/10/20	124				
	MUNICIPAL NET	TAX DUE				TOTAL	NET TA	X DUE		,

#### DETACH THE STUBS BELOW AND RETURN WITH YOUR PAYMENT

#### TOWN OF READSBORO **TAX YEAR** 023-2024

$\overline{}$					
1ST	PAYMENT DUE				
09/10/2023					
OWNER NAME					
BOROVSKY	JAMES & GEORGE				
:	PARCEL ID				
ALPS010.	ALPS010.015				
AMOUNT					
DUE					
AMOUNT	0.00				
PAID	0.00				
Bal					
Due	<b> </b>				

#### TOWN OF READSBORO **TAX YEAR** 023-2024

2NE	PAYMENT DUE				
12/10/2023					
	OWNER NAME				
BOROVSKY JAMES & GEORGE					
	PARCEL ID				
ALPS010.015					
AMOUNT					
DUE					
AMOUNT	0.00				
PAID					
Bal					
Due					

#### TOWN OF READSBORO TAX YEAR023-2024

(3RI	PAYMENT DUE
03.	/10/2024
	OWNER NAME
BOROVSK	Y JAMES & GEORGE
	PARCEL ID
ALPS01	0.015
AMOUNT	
DUE	
AMOUNT	0.00
PAID	0.00
Bal	
Due	

<b>4</b> TH	PAYMENT DUE			
05/10/2024				
C	WNER NAME			
BOROVSKY	JAMES & GEORGE			
	PARCEL ID			
ALPS010.	.015			
TRUOMA				
DUE				
AMOUNT	0.00			
PAID	0.00			
Bal				
Due				









# TOWN OF READSBORO

### PO BOX 187

### READSBORO VT 05350 clerk@readsborovt.org (802) 423-5405

Turn over to the new owner if you have sold this property.

PARCEL ID BILL DATE | TAX YEAR T09X300. 07/18/2023 2023-2024

TAXES UNPAID AFTER THE DUE DATE ARE DELINQUENT. MAXIMUM INTEREST AS ALLOWED BY LAW WILL BE CHARGED IN ADDITION TO A COLLECTORS FEE OF 8%. YOUR COOPERATION IS GREATLY APPRECIATED.

Description: LAND & DWELLING Location: 792 BOSLEY HILL RD

TAX BILL

BOSLEY ROBERT BOSLEY ISABEL 792 BOSLEY HILL RD READSBORO VT 05350 SPAN # 513-161-10090 SCL CODE: 161 TOTAL PARCEL ACRES 138.00

FOR INCOME TAX PURPOSES

A	ASSESSED VA	TUE				NONHOMESTEAD	
REAL		289,200				289,200	
TOTAL TAXABLE	VALUE	289,200				289,200	
GRAND LIST V	/ALUES	2,892.00				2,892.00	
	MUNICIPAL T	AXES			EDUCATIO	N TAXES	
TAX RATE NAME	TAX RATE	x GRAND LIST =	TAXES	TAX RATE NAME	TAX RATE	x GRAND LIST =	TAXES
Municipal	1.0189	x2,892.00=	2,946.65				
Local Agreement	0.0103	x2,892.00=	29.79	NONHOMESTEAD EDUCATION	1.4391	x2,892.00=	4,161.88
ı				See reverse side	e for educati	.on	

(	MUNICIPAL 1.	AVES					EDUCATION TAXES
TAX RATE NAME	TAX RATE	x GRAND LIST =	TAXES	TAX	RATE	NAME	E TAX RATE x GRAND LIST = TAXES
Municipal Local Agreement	1.0189 0.0103	x2,892.00= x2,892.00=	2,946.65 29.79		OMESTE	AD ED	DUCATION 1.4391 x2,892.00= 4,161.88
							everse side for education ce calculation information.
					Payme	nts	TOTAL EDUCATION TAX 4,161.88
				1	09/1	10/20	EDUCATION STATE PAYMENT
							EDUCATION NET TAX DUE
				2	12/1	10/20	TAX SUMMARY
							Municipal + Education
	TOTAL MINI	CIPAL TAX	2,976.44	3	03/1	10/20	TOTAL TAX 7,138.32
M	UNICIPAL STA		2,370.44	Δ	05/1	10/00	TOTAL STATE PAYMENT
	MUNICIPAL NE			-	05/1	10/20	TOTAL NET TAX DUE
							)

#### DETACH THE STUBS BELOW AND RETURN WITH YOUR PAYMENT

#### TOWN OF READSBORO **TAX YEAR** 023-2024

1ST	PAYMENT DUE
09/1	10/2023
(	OWNER NAME
BOSLEY R	OBERT
	PARCEL ID
г09Х300.	
AMOUNT	
DUE	
AMOUNT	0.00
PAID	0.00
Bal	
Due	,

#### TOWN OF READSBORO **TAX YEAR** 023-2024

2NE	PAYMENT	DUE
12/	10/2023	
	OWNER NAM	Œ
BOSLEY	ROBERT	
	PARCEL I	D
T09X300	).	
AMOUNT		
DUE		
TOUNT		0.00
PAID		0.00
Bal		
Due		

#### TOWN OF READSBORO **TAX YEAR**023-2024

3RI	PAYMENT DUE
03	/10/2024
	OWNER NAME
BOSLEY	ROBERT
	PARCEL ID
T09X30	0.
AMOUNT	
DUE	
AMOUNT	0.00
PAID	0.00
Bal	
Due	

<b>4</b> TH	I PAYMENT DUE							
05,	/10/2024							
C	OWNER NAME							
BOSLEY R	OBERT							
	PARCEL ID							
T09X300.	•							
AMOUNT								
DUE								
AMOUNT	0.00							
PAID	0.00							
Bal								
Due								











## TOWN OF READSBORO

### PO BOX 187

### READSBORO VT 05350 clerk@readsborovt.org (802) 423-5405

Turn over to the new owner if you have sold this property.

 PARCEL ID
 BILL DATE
 TAX YEAR

 T18X210.
 07/18/2023
 2023-2024

TAXES UNPAID AFTER THE DUE DATE ARE DELINQUENT. MAXIMUM INTEREST AS ALLOWED BY LAW WILL BE CHARGED IN ADDITION TO A COLLECTORS FEE OF 8%. YOUR COOPERATION IS GREATLY APPRECIATED.

Description: LAND & DWELLING Location: 600 SMITH DRIVE

TAX BILL

BOTTHOF THOMAS BOTTHOF CLAUDIA 73 PEPIN ST

WEST WARWICK RI 02893

 SPAN # 513-161-10030
 SCL CODE: 161

 TOTAL PARCEL ACRES
 11.12

FOR INCOME TAX PURPOSES

REAL 171,600	171,600
TOTAL TAXABLE VALUE 171,600	171,600
GRAND LIST VALUES 1,716.00	1,716.00

( GRAND LIST	VALUES	-,	-0.00									-	, , _ 0	• 0 0		,
	MUNICIPAL T	AXES							ED	UCATI	ON 1	'AXES				$\prec$
TAX RATE NAME	TAX RATE	x GRAND I	LIST =	TAXES	TAX	RATE	NAME		TAX	RATE	ж	GRAND	LIST	=	TAX	ES
Municipal	1.0189	x1,71	6.00=	1,748.43												
Local Agreement	0.0103	x1,71	6.00=	17.67	NONH	OMESTE	AD EDUC	CATION		1.439	L	x1,	716.00	=	2,469	.50
								erse side calculat				ı.				
						Payme	nts	_ т	ATO!	L EDU	CAT	ION 1	'AX		2,469.	50
					1	09/	10/2023			N STA						
					2	12/	10/2023	3			'AX	SUM	MARY			
									M	unic	ipa	1 + 1	Educa	tio	า	
			••	1,766.10	3	03/	10/2024	4		TOT	AL	TAX			4,235.	60
_	TOTAL MUN			1,700.10				TOTAL	. ст	ATE F	AYM	ENT				
ı	MUNICIPAL STA				4	05/	10/2024	1								
	MUNICIPAL N	ET TAX DU	Œ					TOT	'AL	NET I	'ΑΧ	DUE				J

#### DETACH THE STUBS BELOW AND RETURN WITH YOUR PAYMENT

# TOWN OF READSBORO TAX YEAR 023-2024

_		
1ST	PAYMENT	DUE
09/	10/2023	
(	OWNER NAM	Œ
воттног	THOMAS	
	PARCEL II	)
T18X210.		
AMOUNT		
DUE		
TRUOMA		0.00
PAID		
Bal		
Due		

# TOWN OF READSBORO TAX YEAR 023-2024

2ND	PAYMENT	DUE
12/	10/2023	
	OWNER NAM	Œ
BOTTHOE	THOMAS	
	PARCEL I	D
T18X210	).	
AMOUNT		
DUE		
TRUOMA		0.00
PAID		0.00
Bal		
Due		

# TOWN OF READSBORO TAX YEAR023-2024

3RI	PAYMENT DUE
03,	/10/2024
	OWNER NAME
BOTTHOF	THOMAS
	PARCEL ID
T18X21	0.
AMOUNT	
DUE	
AMOUNT	0.00
PAID	0.00
Bal	
Due	

4TH	PAYM	ENT	DUE	
05	/10/20	24		
C	WNER	NAMI	£	
BOTTHOF	THOMAS			
	PARCE	L II	)	
T18X210				
TRUOMA				
DUE				
AMOUNT			0.00	
PAID			0.00	
Bal				
Due				ر









# TOWN OF READSBORO

#### PO BOX 187

### READSBORO VT 05350 clerk@readsborovt.org (802) 423-5405

Turn over to the new owner if you have sold this property.

PARCEL ID BILL DATE TAX YEAR T04X470. 07/18/2023 2023-2024

TAXES UNPAID AFTER THE DUE DATE ARE DELINQUENT. MAXIMUM INTEREST AS ALLOWED BY LAW WILL BE CHARGED IN ADDITION TO A COLLECTORS FEE OF 8%. YOUR COOPERATION IS GREATLY APPRECIATED.

Description: LAND & DWELLING Location: 2810 HOWE POND RD

TAX BILL

BOUCHARD DAMIAN BOUCHARD ERIN 2810 HOWE POND ROAD READSBORO VT 05350

HOUSESITE TAX INFORMATION SPAN # 513-161-10075 SCL CODE: 161 TOTAL PARCEL ACRES 20.00 HOUSESITE VALUE 164,700 HOUSESITE EDUCATION TAX 2,180.13 HOUSESITE MUNICIPAL TAX 1,695.09 HOUSESITE TOTAL TAX 3,875.22

FOR INCOME TAX PURPOSES

ASSESSED VALUE				HOMESTE	AD.		
REAL		194,700		194,700			
TOTAL TAXABLI	-	194,700		194,700			
GRAND LIST		1,947.00		1,947.00			
TAX RATE NAME	MUNICIPAL T	AXES x GRAND LIST =	TAXES	TAX RATE NAME		CATION TAXES RATE x GRAND	LIST = TAXES
Municipal Local Agreement	1.0189	x1,947.00= x1,947.00=		HOMESTEAD EDUCATION			47.00= 2,577.24
					rse side for e calculation ir		
				Payments	TOTAL	EDUCATION T	<b>AX</b> 2,577.24
				1 09/10/2023		STATE PAYMEN ON NET TAX DU	
				2 12/10/2023	Mu	TAX SUMM nicipal + E	
				3 03/10/2024		TOTAL TAX	4,581.08
		ICIPAL TAX	2,003.84		TOTAL STA	TE PAYMENT	-,
	MUNICIPAL STA MUNICIPAL N			4 05/10/2024		ET TAX DUE	
		MACH THE STILLS					

#### TOWN OF READSBORO **TAX YEAR** 023-2024

1ST	PAYMENT	DUE
09/1	0/2023	
C	WNER NAM	Œ
BOUCHARD	DAMIAN	
]	PARCEL II	<u> </u>
T04X470.		
THUUMA		
DUE		
TRUOMA		0.00
PAID		0.00
Bal		
Due		,

#### TOWN OF READSBORO **TAX YEAR** 023-2024

2NE	PAYMENT	DUE
12/	10/2023	
	OWNER NAM	Œ
BOUCHAR	RD DAMIAN	
	PARCEL I	D
T04X470	).	
AMOUNT		
DUE		
AMOUNT		0.00
PAID		0.00
Bal		
Due		

#### TOWN OF READSBORO **TAX YEAR**023-2024

3RI	D PAYMENT DUE
03.	/10/2024
	OWNER NAME
BOUCHAR	D DAMIAN
	PARCEL ID
T04X47	0.
AMOUNT	
DUE	
AMOUNT	0.00
PAID	0.00
Bal	
Due	

<b>4</b> TH	PAYMENT	DUE						
05/10/2024								
C	WNER NAM	E						
BOUCHARD	DAMIAN							
	PARCEL II	D						
T04X470.	,							
TRUOMA								
DUE								
AMOUNT		0.00						
PAID		0.00						
Bal								
Due								











## TOWN OF READSBORO

### PO BOX 187

### READSBORO VT 05350 clerk@readsborovt.org (802) 423-5405

Turn over to the new owner if you have sold this property.

PARCEL ID BILL DATE TAX YEAR DHOX016. 07/18/2023 2023-2024

TAXES UNPAID AFTER THE DUE DATE ARE DELINQUENT. MAXIMUM INTEREST AS ALLOWED BY LAW WILL BE CHARGED IN ADDITION TO A COLLECTORS FEE OF 8%. YOUR COOPERATION IS GREATLY APPRECIATED.

Description: LAND

Location: RUE MADELINE

TAX BILL

BOUCHARD ROGER 213 STARK ST BENNINGTON VT 05201 SPAN # 513-161-10862 SCL CODE: 161 TOTAL PARCEL ACRES 1.00

FOR INCOME TAX PURPOSES

ASSESSED VAL	LUE	NONHOMESTEAD
REAL	12,000	12,000
TOTAL TAXABLE VALUE	12,000	12,000
GRAND LIST VALUES	120.00	120.00
MUNICIPAL TA	XES	EDUCATION TAXES

MUNICIPAL TAXES							पाप	UCATION	πανπ:	ς	
TAX RATE NAME		GRAND LIS	T = TAXES	TAX	RATE	NAME		RATE		ND LIST =	TAXES
Municipal Local Agreement	1.0189 0.0103	x120.0 x120.0			)MESTE	AD EDU	JCATION	1.4391		x120.00=	172.69
							verse side for e calculation i				
				1	Payme	<b>nts</b>		L EDUC			172.69
					037	20,202	EDUCAT	ION NE	T TAX	DUE	
				2	12/	10/202				MMARY	
				3	03/1	10/202			al + L TAX	Education	296.16
	TOTAL MUNICI		123.47				TOTAL ST				290.10
	NICIPAL STATE MUNICIPAL NET			4	05/1	10/202	TOTAL				

#### DETACH THE STUBS BELOW AND RETURN WITH YOUR PAYMENT

#### TOWN OF READSBORO **TAX YEAR** 023-2024

1ST	PAYMENT	DUE
09/1	10/2023	
C	WNER NAM	Œ
BOUCHARD	ROGER	
]	PARCEL I	D
DHOX016.		
AMOUNT		
DUE		
TRUOMA		0.00
PAID		
Bal		_
Due		

#### TOWN OF READSBORO TAX YEAR 023-2024

$\overline{}$	
2NE	PAYMENT DUE
12/	10/2023
	OWNER NAME
BOUCHAI	RD ROGER
	PARCEL ID
DHOX01	5.
AMOUNT	
DUE	
TRUOMA	0.00
PAID	0.00
Bal	
Due	

#### TOWN OF READSBORO **TAX YEAR**023-2024

0.00
.00

<b>4</b> TH	PAYME	NT	DUE	
05,	/10/202	24		
O	WNER N	AM	E	
BOUCHARD	ROGER			
	PARCEL	II	)	
DHOX016.				
AMOUNT				
DUE				
AMOUNT			0.00	١
PAID			0.00	
Bal				
Due				











# TOWN OF READSBORO

#### PO BOX 187

### READSBORO VT 05350 clerk@readsborovt.org (802) 423-5405

Turn over to the new owner if you have sold this property.

PARCEL ID BILL DATE TAX YEAR VTNL065. 07/18/2023 2023-2024

TAXES UNPAID AFTER THE DUE DATE ARE DELINQUENT. MAXIMUM INTEREST AS ALLOWED BY LAW WILL BE CHARGED IN ADDITION TO A COLLECTORS FEE OF 8%. YOUR COOPERATION IS GREATLY APPRECIATED.

HOUSESITE MUNICIPAL TAX

Description: LAND & DWELLING

TAX BILL

Location: 497 TUNNEL ST

BOUDREAU THOMAS & JOANNE

PO BOX 182

READSBORO VT 05350

HOUSESITE TAX INFORMATION

SPAN # 513-161-10091 SCL CODE: 161

TOTAL PARCEL ACRES 0.46

HOUSESITE VALUE 103,700

HOUSESITE EDUCATION TAX 1,372.68

1,067.28 HOUSESITE TOTAL TAX 2,439.96

FOR INCOME TAX PURPOSES

	ASSESSED VAI	.UE		HOMESTE	AD.	
REAL		103,700		103,700		
TOTAL TAXABLE	VALUE	103,700		103,700		
GRAND LIST	VALUES	1,037.00		1,037.00		
TAX RATE NAME	MUNICIPAL TA TAX RATE	XES x GRAND LIST =	TAXES	TAX RATE NAME	EDUCATION TAXES TAX RATE x GRAND LIST =	TAXES
Municipal Local Agreement	1.0189 0.0103	x1,037.00= x1,037.00=	1,056.60 10.68	HOMESTEAD EDUCATION	ON 1.3237 x1,037.00=	1,372.68
					rse side for education calculation information.	
				Payments	TOTAL EDUCATION TAX	1,372.68
				1 09/10/2023	EDUCATION STATE PAYMENT EDUCATION NET TAX DUE	
				2 12/10/2023	TAX SUMMARY Municipal + Educati	.on
	TOTAL MUNI	CIPAL TAX	1,067.28	3 03/10/2024	TOTAL TAX	2,439.96
м	UNICIPAL STAT MUNICIPAL NE			4 05/10/2024	TOTAL STATE PAYMENT TOTAL NET TAX DUE	

#### DETACH THE STUBS BELOW AND RETURN WITH YOUR PAYMENT

TOWN OF READSBORO TAX YEAR 023-2024

1ST	PAYMENT DUE	
09/1	0/2023	
OWNER NAME		
BOUDREAU	THOMAS & JOANNE	
1	PARCEL ID	
VTNL065.		
AMOUNT		
DUE		
THUOMA	0.00	
PAID	0.00	
Bal		
Due		

TOWN OF READSBORO TAX YEAR 023-2024

2ND PAYMENT DUE 12/10/2023 OWNER NAME BOUDREAU THOMAS & JOANNE PARCEL ID VTNL065.

AMOUNT	
DUE	
TUNOMA	0.00
PAID	0.00
Bal	

Due

TOWN OF READSBORO **TAX YEAR**023-2024

3RI	PAYMENT DUE
03	/10/2024
	OWNER NAME
BOUDREA	U THOMAS & JOANNE
	PARCEL ID
VTNL06	5.
AMOUNT	
DUE	
AMOUNT	0.00
PAID	0.00
Bal	
Due	

<b>4</b> TH	PAYMENT DUE	
05/10/2024		
С	WNER NAME	
BOUDREAU	THOMAS & JOANNE	
	PARCEL ID	
VTNL065.	,	
AMOUNT		
DUE		
AMOUNT	0.00	
PAID	0.00	
Bal		
Due		









# TOWN OF READSBORO

#### PO BOX 187

### READSBORO VT 05350 clerk@readsborovt.org (802) 423-5405

Turn over to the new owner if you have sold this property.

 PARCEL ID
 BILL DATE
 TAX YEAR

 T14X050.3
 07/18/2023
 2023-2024

TAXES UNPAID AFTER THE DUE DATE ARE DELINQUENT. MAXIMUM INTEREST AS ALLOWED BY LAW WILL BE CHARGED IN ADDITION TO A COLLECTORS FEE OF 8%. YOUR COOPERATION IS GREATLY APPRECIATED.

Description: LAND & MHO Location: 66 BOWEN DRIVE

TAX BILL

BOWEN VIRGINIA J 66 BOWEN DR

READSBORO VT 05350

HOUSESITE TAX INFORMATION
SPAN # 513-161-10094 SCL CODE:161
TOTAL PARCEL ACRES 10.00
HOUSESITE VALUE 43,800
HOUSESITE EDUCATION TAX 579.78
HOUSESITE MUNICIPAL TAX 450.79
HOUSESITE TOTAL TAX 1,030.57

FOR INCOME TAX PURPOSES

	ASSESSED VALUE	3			HOMESTEA	<b>A</b> D
REAL		63,100			63,100	
TOTAL TAXABLE	VALUE	63,100			63 <b>,</b> 100	
GRAND LIST	VALUES	631.00			631.00	
TAX RATE NAME	MUNICIPAL TAXE TAX RATE x	S GRAND LIST =	TAXES	TAX R	ATE NAME	EDUCATION TAXES  TAX RATE  x GRAND LIST = TAXES
Municipal Local Agreement	1.0189 0.0103	x631.00= x631.00=	642.93 6.50	HOMEST	CEAD EDUCATION	TON 1.3237 x631.00= 835.2
						rse side for education calculation information.
				P	ayments	TOTAL EDUCATION TAX 835.2
				1	09/10/2023	EDUCATION STATE PAYMENT EDUCATION NET TAX DUE
				2	12/10/2023	TAX SUMMARY Municipal + Education
	TOTAL MUNICI	PAL TAX	649.43	3	03/10/2024	TOTAL TAX 1,484.6
М	UNICIPAL STATE MUNICIPAL NET			4	05/10/2024	TOTAL STATE PAYMENT TOTAL NET TAX DUE

#### DETACH THE STUBS BELOW AND RETURN WITH YOUR PAYMENT

# TOWN OF READSBORO TAX YEAR 023-2024

1ST	PAYMENT	DUE	
09/1	10/2023		
OWNER NAME			
BOWEN VI	RGINIA J		
PARCEL ID			
T14X050.3			
AMOUNT			
DUE			
AMOUNT		0.00	
PAID			
Bal			
Due			

# TOWN OF READSBORO TAX YEAR 023-2024

2ND PAYMENT DUE

12/10/2023

OWNER NAME

BOWEN VIRGINIA J

PARCEL ID

0.00
J . 0 0

T14X050.3

Due

# TOWN OF READSBORO TAX YEAR023-2024

3RD PAYMENT DUE

03/10/2024

OWNER NAME

BOWEN VIRGINIA J

PARCEL ID

T14X050.3

AMOUNT
DUE

AMOUNT
PAID

Bal

# **TOWN OF READSBORO TAX YEAR** 2023-2024

<b>4</b> TH	PAYMENT DUE		
05,	05/10/2024		
O	WNER NAME		
BOWEN VIRGINIA J			
	PARCEL ID		
T14X050.3			
AMOUNT			
DUE			
AMOUNT	0.00		
PAID	0.00		
Bal			
Due			









### TOWN OF READSBORO

#### PO BOX 187

#### READSBORO VT 05350 clerk@readsborovt.org (802) 423-5405

Turn over to the new owner if you have sold this property.

PARCEL ID BILL DATE TAX YEAR T01X840. 07/18/2023 2023-2024

TAXES UNPAID AFTER THE DUE DATE ARE DELINQUENT. MAXIMUM INTEREST AS ALLOWED BY LAW WILL BE CHARGED IN ADDITION TO A COLLECTORS FEE OF 8%. YOUR COOPERATION IS GREATLY APPRECIATED.

Description: LAND & DWELLING Location: 1891 VT ROUTE 100

TAX BILL

BOYD BENJAMIN M. BOYD KAITLYNN K. 1891 VT. ROUTE 100 READSBORO VT 05350

HOUSESITE TAX INFORMATION SPAN # 513-161-10671 SCL CODE: 161 TOTAL PARCEL ACRES 9.84 HOUSESITE VALUE 145,000 HOUSESITE EDUCATION TAX 1,919.37 HOUSESITE MUNICIPAL TAX 1,492.34 HOUSESITE TOTAL TAX 3,411.71

FOR INCOME TAX PURPOSES

	ASSESSED VA	LUE		HOMESTEA	D			
REAL		164,600		164,600				
TOTAL TAXABLE	VALUE	164,600		164,600				
GRAND LIST	VALUES	1,646.00		1,646.00				
TAX RATE NAME	MUNICIPAL TAX RATE	XES x GRAND LIST =	TAXES	TAX RATE NAME	EDU TAX 1	CATION RATE 2	TAXES GRAND LIST =	TAXES
Municipal Local Agreement	1.0189 0.0103	x1,646.00= x1,646.00=	1,677.08 16.95	HOMESTEAD EDUCATIO	N 1	.3237	x1,646.00=	2,178.81
					se side for e alculation in			
				Payments	TOTAL	EDUCA	TION TAX	2,178.81
				1 09/10/2023	EDUCATION EDUCATION		PAYMENT TAX DUE	
				2 12/10/2023	Mu		X SUMMARY al + Educati	on
	TOTAL MUNI	CIDAI MAY	1,694.03	3 03/10/2024		TOTAL		3,872.84
M	IOIAL MONI INICIPAL STAT		1,004.00	4 05/10/2024	TOTAL STA	TE PAY	MENT	
	MUNICIPAL NE	T TAX DUE		00,10,2024	TOTAL N	ET TAX	DUE	
	DE	יארש ששה פחוופס ו	BELOW AND	DETTION WITTO VO	ID DAVMENT			

#### TOWN OF READSBORO **TAX YEAR** 023-2024

1ST	PAYMENT I	UE				
09/1	09/10/2023					
(	OWNER NAME	l				
BOYD BEN	BOYD BENJAMIN M.					
	PARCEL ID					
T01X840.						
AMOUNT						
DUE						
AMOUNT		0.00				
PAID		0.00				
Bal						
Due						

#### TOWN OF READSBORO **TAX YEAR** 023-2024

2NIC	PAYMENT DUE					
ZIIL	FAIRENI DOE					
12/	10/2023					
	OWNER NAME					
BOYD BE	ENJAMIN M.					
	PARCEL ID					
T01X840	T01X840.					
AMOUNT						
DUE						
AMOUNT	0.00					
PAID						
Bal						
Due						

#### TOWN OF READSBORO **TAX YEAR**023-2024

(3RI	PAYMENT DUE
03.	/10/2024
	OWNER NAME
BOYD BE	NJAMIN M.
	PARCEL ID
T01X84	0.
AMOUNT	
DUE	
AMOUNT	0.00
PAID	0.00
Bal	
Due	

<b>4</b> TH	PAYMENT DUE					
05,	05/10/2024					
C	WNER NAME					
BOYD BEN	JAMIN M.					
	PARCEL ID					
T01X840.	•					
AMOUNT						
DUE						
AMOUNT	0.00					
PAID	0.00					
Bal						
Due						











### TOWN OF READSBORO

#### PO BOX 187

#### READSBORO VT 05350 clerk@readsborovt.org (802) 423-5405

Turn over to the new owner if you have sold this property.

PARCEL ID BILL DATE TAX YEAR T07X400. 07/18/2023 2023-2024

TAXES UNPAID AFTER THE DUE DATE ARE DELINQUENT. MAXIMUM INTEREST AS ALLOWED BY LAW WILL BE CHARGED IN ADDITION TO A COLLECTORS FEE OF 8%. YOUR COOPERATION IS GREATLY APPRECIATED.

Description: LAND & DWELLING Location: 1258 GOLD MINE RD

TAX BILL

BOYD ZACHARI E. BOYD CAITLYN L. 1258 GOLDMINE ROAD READSBORO VT 05350

HOUSESITE TAX INFORMATION SPAN # 513-161-10276 SCL CODE: 161 TOTAL PARCEL ACRES 12.98 HOUSESITE VALUE 218,600 HOUSESITE EDUCATION TAX 2,893.61 HOUSESITE MUNICIPAL TAX 2,249.83 HOUSESITE TOTAL TAX 5,143.44

FOR INCOME TAX PURPOSES

	ASSESSED VA	LUE		HOM	ESTEA	D.			
REAL		233,700		233,7	00				
TOTAL TAXABLE	VALUE	233,700		233,7					
GRAND LIST	VALUES	2,337.00		2,337.	00				
	MUNICIPAL T	AXES				EDU	CATION	TAXES	
TAX RATE NAME	TAX RATE	x GRAND LIST =	TAXES	TAX RATE N	IAME	TAX I	RATE :	k GRAND LIST =	TAXES
Municipal Local Agreement	1.0189 0.0103	x2,337.00= x2,337.00=	2,381.16 24.07	HOMESTEAD E	DUCATIO	DN 1	.3237	x2,337.00=	3,093.49
						se side for ecalculation in			
				Paymen	ts	TOTAL	EDUCA	TION TAX	3,093.49
				1 09/10	0/2023	EDUCATION EDUCATION		PAYMENT TAX DUE	
				2 12/10	0/2023	Mu		X SUMMARY al + Educati	on
	TOTAL MUN	CIPAL TAX	2,405.23		0/2024		TOTAL	TAX	5,498.72
м	JNICIPAL STA' MUNICIPAL NE			4 05/10	0/2024	TOTAL STA			
`	DE.	TACH THE STURS I	RELOW AND	RETTIEN WIT	тн уог	IIR PAYMENT			

#### TOWN OF READSBORO **TAX YEAR** 023-2024

1ST	PAYMENT	DUE				
09/1	09/10/2023					
(	OWNER NAM	Œ				
BOYD ZAC	HARI E.					
:	PARCEL II	<u> </u>				
T07X400.	T07X400.					
AMOUNT						
DUE						
TUNOMA		0.00				
PAID		0.00				
Bal						
Due						

#### TOWN OF READSBORO **TAX YEAR** 023-2024

2NE	PAYMENT DUE			
12/	10/2023			
	OWNER NAME			
BOYD Z	ACHARI E.			
	PARCEL ID			
T07X400.				
AMOUNT				
DUE				
AMOUNT	0.00			
PAID				
Bal				
Due				

#### TOWN OF READSBORO **TAX YEAR**023-2024

3RI	PAYMENT DUE						
03,	03/10/2024						
	OWNER NAME						
BOYD ZA	CHARI E.						
	PARCEL ID						
T07X40	0.						
AMOUNT							
DUE							
AMOUNT	0.00						
PAID	0.00						
Bal							
Due							

<b>4</b> TH	PA	YMENI	. D	UE	
05	/10/	2024			
C	WNE	R NAM	Æ		
BOYD ZAC	HARI	Ε.			
	PAR	CEL 1	D		
T07X400					
AMOUNT					
DUE					
THUOMA				0.0	Λ
PAID				0.0	0
Bal					
Due					







### TOWN OF READSBORO

#### PO BOX 187

#### READSBORO VT 05350 clerk@readsborovt.org (802) 423-5405

Turn over to the new owner if you have sold this property.

BILL DATE | TAX YEAR PARCEL ID VBRK401. 07/18/2023 2023-2024

TAXES UNPAID AFTER THE DUE DATE ARE DELINQUENT. MAXIMUM INTEREST AS ALLOWED BY LAW WILL BE CHARGED IN ADDITION TO A COLLECTORS FEE OF 8%. YOUR COOPERATION IS GREATLY APPRECIATED.

Description: LAND & DWELLING Location: 47 BRANCH HILL RD

TAX BILL

BOYINGTON ELIZABETH 47 BRANCH HILL ROAD READSBORO VT 05350

HOUSESITE TAX INFORMATION SPAN # 513-161-10384 SCL CODE: 161 TOTAL PARCEL ACRES 0.10 HOUSESITE VALUE 64,100 HOUSESITE EDUCATION TAX 848.49 HOUSESITE MUNICIPAL TAX 659.71 HOUSESITE TOTAL TAX 1,508.20

FOR INCOME TAX PURPOSES

ASSESSE	D VALUE		HOMESTEA	D	
REAL	64,100		64,100		
TOTAL TAXABLE VALUE	64,100		64,100		
GRAND LIST VALUES	641.00		641.00		
MUNICI TAX RATE NAME TAX	PAL TAXES RATE x GRAND LIST =	TAXES	TAX RATE NAME	EDUCATION TAXES TAX RATE x GRAND LIST =	TAXES
-	.0189 x641.00= .0103 x641.00=	653.11 6.60		ON 1.3237 x641.00=	848.49
			tax rate c	alculation information.	848.49
			Payments	TOTAL EDUCATION TAX EDUCATION STATE PAYMENT	848.49
			1 09/10/2023	EDUCATION NET TAX DUE	
			2 12/10/2023	TAX SUMMARY  Municipal + Education	ล
TOTAL	MUNICIPAL TAX	659.71	3 03/10/2024	TOTAL TAX	1,508.20
	. STATE PAYMENT AL NET TAX DUE		4 05/10/2024	TOTAL STATE PAYMENT TOTAL NET TAX DUE	

#### DETACH THE STUBS BELOW AND RETURN WITH YOUR PAYMENT

TOWN OF READSBORO **TAX YEAR** 023-2024

1ST	PAYMENT DUE				
09/2	10/2023				
(	OWNER NAME				
BOYINGTO	N ELIZABETH				
:	PARCEL ID				
VBRK401.					
AMOUNT					
DUE					
TOUOMA	0.00				
PAID	0.00				
Bal					
Due	,				

TOWN OF READSBORO **TAX YEAR** 023-2024

2NE	PAYMENT DUE		
12/	10/2023		
	OWNER NAME		
BOYING	ON ELIZABETH		
PARCEL ID			
VBRK401.			
AMOUNT			
DUE			
AMOUNT	0.00		
PAID			
Bal			
Due			

TOWN OF READSBORO TAX YEAR023-2024

3RI	PAYMENT DUE			
03.	/10/2024			
	OWNER NAME			
BOYINGT	ON ELIZABETH			
	PARCEL ID			
VBRK40	VBRK401.			
AMOUNT				
DUE				
AMOUNT	0.00			
PAID	0.00			
Bal				
Due				

<b>4</b> TH	PAYMENT	DUE
05.	/10/2024	
C	WNER NAM	2
BOYINGTO	N ELIZABETH	
	PARCEL II	)
VBRK401.		
AMOUNT		
DUE		
AMOUNT		0.00
PAID		0.00
Bal		
Due		











# TOWN OF READSBORO

#### PO BOX 187

#### READSBORO VT 05350 clerk@readsborovt.org (802) 423-5405

Turn over to the new owner if you have sold this property.

PARCEL ID BILL DATE TAX YEAR T01X901. 07/18/2023 2023-2024

TAXES UNPAID AFTER THE DUE DATE ARE DELINQUENT. MAXIMUM INTEREST AS ALLOWED BY LAW WILL BE CHARGED IN ADDITION TO A COLLECTORS FEE OF 8%. YOUR COOPERATION IS GREATLY APPRECIATED.

Description: LAND & DWELLING Location: 1661 VT ROUTE 100

TAX BILL

BRAMAN MARK S 1661 VT RT 100 READSBORO VT 05350

HOUSESITE TAX INFORMATION SPAN # 513-161-10098 SCL CODE: 161 TOTAL PARCEL ACRES 1.50 HOUSESITE VALUE 110,800 HOUSESITE EDUCATION TAX 1,466.66 HOUSESITE MUNICIPAL TAX 1,140.35 HOUSESITE TOTAL TAX 2,607.01

FOR INCOME TAX PURPOSES

[	ASSESSED VA	LUE		HOMESTEA	D	NONHOMESTEAL	)
REAL		187,200		140,700		46,50	0
TOTAL TAXABLE	VALUE	187,200		140,700		46,50	0
GRAND LIST V	ALUES	1,872.00		1,407.00		465.0	0
	MUNICIPAL T				EDUCATIO	N TAXES	
TAX RATE NAME	TAX RATE	x GRAND LIST =	TAXES	TAX RATE NAME	TAX RATE	x GRAND LIST =	TAXES
Municipal Local Agreement	1.0189 0.0103	x1,872.00= x1,872.00=	•	HOMESTEAD EDUCATION NONHOMESTEAD EDUCA		x1,407.00= x465.00=	1,862.45 669.18
					se side for educat: alculation informat		
				Payments	TOTAL EDUC	CATION TAX	2,531.63
				1 09/10/2023	EDUCATION STATE		
				2 12/10/2023		AX SUMMARY pal + Educati	on
			1 006 65	3 03/10/2024	TOTA	L TAX	4,458.28
	TOTAL MUNI		1,926.65		TOTAL STATE P	AYMENT	•
_	NICIPAL STAT MUNICIPAL NE			4 05/10/2024	TOTAL NET TA		
	MONICIPAL NE	II IWV DOE			TOTAL NEI II	AN DOE	

#### DETACH THE STUBS BELOW AND RETURN WITH YOUR PAYMENT

#### TOWN OF READSBORO TAX YEAR 023-2024

1ST	PAYMENT DUE		
09/2	10/2023		
(	OWNER NAME		
BRAMAN M	ARK S		
PARCEL ID			
T01X901.			
AMOUNT			
DUE			
TUUOMA	0.00		
PAID	0.00		
Bal			
Due			

## TOWN OF READSBORO

TAX YEAR 023-2024 2ND PAYMENT DUE

12/	12/10/2023				
	OWNE	R :	NAM	E	
BRAMAN	MARK	S			
	PARC	ŒI	. II	D	
T01X90	1.				
AMOUNT					
DUE					
TRUDOMA				Λ	0.0
PAID				0.	00
Bal				_	•
Due					

#### TOWN OF READSBORO TAX YEAR023-2024

3RI	PAYMENT DUE		
03/10/2024			
	OWNER NAME		
BRAMAN	MARK S		
	PARCEL ID		
T01X90	T01X901.		
AMOUNT			
DUE			
AMOUNT	0.00		
PAID	0.00		
Bal			
Due			

<b>4</b> TH	PAYMEN'	r due `		
05,	05/10/2024			
C	WNER NA	ME		
BRAMAN M	ARK S			
	PARCEL	ID		
T01X901.				
TRUOMA				
DUE				
TRUOMA		0.00		
PAID		0.00		
Bal	·			
Due				











# TOWN OF READSBORO

#### PO BOX 187

#### READSBORO VT 05350 clerk@readsborovt.org (802) 423-5405

Turn over to the new owner if you have sold this property.

3,336.42

PARCEL ID	BILL DATE	TAX YEAR
T23X680.	07/18/2023	2023-2024

TAXES UNPAID AFTER THE DUE DATE ARE DELINQUENT. MAXIMUM INTEREST AS ALLOWED BY LAW WILL BE CHARGED IN ADDITION TO A COLLECTORS FEE OF 8%. YOUR COOPERATION IS GREATLY APPRECIATED.

Description: LAND & DWELLING Location: 1964 KING HILL RD

TAX BILL

BRAULT STEVEN G 1964 KING HILL ROAD READSBORO VT 05350

HOUSESITE TAX INFORMATION SPAN # 513-161-10809 SCL CODE: 161 TOTAL PARCEL ACRES 11.25 HOUSESITE VALUE 141,800 HOUSESITE EDUCATION TAX 1,877.01 HOUSESITE MUNICIPAL TAX 1,459.41 HOUSESITE TOTAL TAX

FOR INCOME TAX PURPOSES

AS	SESSED VAL	.UE		HOMESTEA	D			
REAL		157,300		157,300				
TOTAL TAXABLE V	ALUE	157,300		157,300				
GRAND LIST VA	LUES	1,573.00		1,573.00				
TAX RATE NAME	MUNICIPAL TA TAX RATE :	XES k GRAND LIST =	TAXES	TAX RATE NAME		CATION RATE	TAXES x GRAND LIST =	TAXES
Municipal Local Agreement	1.0189 0.0103	x1,573.00= x1,573.00=	1,602.70 16.20	HOMESTEAD EDUCATIO	N se side for e	1.3237	x1,573.00=	2,082.18
					TOTAL EDUCATION	nformati EDUCA STATE	on. ATION TAX	2,082.18
				2 12/10/2023 3 03/10/2024	Mu		X SUMMARY al + Educati	
_	TOTAL MUNICIPAL STATE	E PAYMENT	1,618.90	3 03/10/2024 4 05/10/2024	TOTAL STA		MENT	3,701.08

#### TOWN OF READSBORO **TAX YEAR** 023-2024

1ST	PAYMENT	DUE
09/	10/2023	
	OWNER NAM	Œ
BRAULT	STEVEN G	
	PARCEL II	)
T23X680	,	
MOUN	2	
DUE		
TUUOMA		0.00
PAID		0.00
Bal		
Due		

#### TOWN OF READSBORO **TAX YEAR** 023-2024

2ND	PAYMENT	DUE
12/	10/2023	
	OWNER NAM	Œ
BRAULT	STEVEN G	
	PARCEL I	D
T23X680	).	
TRUDOMA		
DUE		
TRUDOMA		0.00
PAID		0.00
Bal		
Due		

#### TOWN OF READSBORO **TAX YEAR**023-2024

3RI	PAYMENT DUE
03,	/10/2024
	OWNER NAME
BRAULT	STEVEN G
	PARCEL ID
T23X68	0.
AMOUNT	
DUE	
AMOUNT	0.00
PAID	0.00
Bal	_
Due	

<b>4</b> TH	PAYMENT	DUE
05	/10/2024	
	WNER NAM	Ε
BRAULT	STEVEN G	
	PARCEL II	)
T23X680	•	
AMOUNT		
DUE		
AMOUNT		0.00
PAID		0.00
Bal		•
Due		









### TOWN OF READSBORO

#### PO BOX 187

#### READSBORO VT 05350 clerk@readsborovt.org (802) 423-5405

Turn over to the new owner if you have sold this property.

51.00

PARCEL ID BILL DATE TAX YEAR T18X130. 07/18/2023 2023-2024

TAXES UNPAID AFTER THE DUE DATE ARE DELINQUENT. MAXIMUM INTEREST AS ALLOWED BY LAW WILL BE CHARGED IN ADDITION TO A COLLECTORS FEE OF 8%. YOUR COOPERATION IS GREATLY APPRECIATED.

Description: LAND & CAMP Location: 535 SMITH DRIVE

TAX BILL

SPAN # 513-161-10641 SCL CODE: 161 TOTAL PARCEL ACRES

BREAULT KEVIN E & MARCI M

55 SALEM RD

EAST HARTFORD CT 06118

FOR INCOME TAX PURPOSES

ASSESSED	VALUE	NONHOMESTEAD
REAL	153,400	153,400
EXEMPTION		
LAND USE	38,600	38,600
TOTAL TAXABLE VALUE	114,800	114,800
GRAND LIST VALUES	1,148.00	1,148.00

( GRAND LIST	VALUES	-,	140.00									_	, 110	• 0 0	
	MUNICIPAL	TAXES							ED	UCATIO	N TA	XES			
TAX RATE NAME	TAX RATE	E x GRANI	D LIST =	TAXES	TAX	RATE	NAME		TAX	RATE	жG	RAND	LIST	=	TAXES
Municipal Local Agreement	1.018 0.010		,148.00= ,148.00=	1,169.69 11.82		OMESTE	AD EDU	CATION		1.4391		x1,1	48.00=	=	1,652.09
								erse side calculat							
1						Payme	nts	_ '	TOTA	L EDU	CATI	ON T	AX		1,652.09
					1	09/	10/202	J		N STA					
1					2	12/	10/202	3	M	T unici		SUMM		tion	
	TOTAL MU	JNICIPAL	TAX	1,181.51	3	03/	10/202	4			AL T		uuca		i 2,833.60
. N	MUNICIPAL ST			•	4	05/	10/202	TOTA	L ST	ATE P	AYME	NT			
	MUNICIPAL	NET TAX	DUE			037	10/202		TAL	NET T	AX D	UE			

#### DETACH THE STUBS BELOW AND RETURN WITH YOUR PAYMENT

#### TOWN OF READSBORO **TAX YEAR** 023-2024

1ST	PAYMENT DUE
09/2	10/2023
(	OWNER NAME
BREAULT	KEVIN E & MARCI M
	PARCEL ID
T18X130.	
AMOUNT	
DUE	
TUNOMA	0.00
PAID	0.00
Bal	
Due	,

#### TOWN OF READSBORO **TAX YEAR** 023-2024

2NE	PAYMENT DUE
12/	10/2023
	OWNER NAME
BREAULT	KEVIN E & MARCI M
	PARCEL ID
T18X130	).
AMOUNT	
DUE	
TUUOMA	0.00
PAID	0.00
Bal	
Due	

#### TOWN OF READSBORO **TAX YEAR**023-2024

3RI	PAYMENT DUE
03,	/10/2024
	OWNER NAME
BREAULT	KEVIN E & MARCI M
	PARCEL ID
T18X13	0.
AMOUNT	
DUE	
AMOUNT	0.00
PAID	0.00
Bal	
Due	

<b>4</b> TH	PAYMENT DUE				
05/10/2024					
C	WNER NAME				
BREAULT	KEVIN E & MARCI M				
	PARCEL ID				
T18X130.	,				
AMOUNT					
DUE					
AMOUNT	0.00				
PAID	0.00				
Bal					
Due					









# TOWN OF READSBORO

#### PO BOX 187

#### READSBORO VT 05350 clerk@readsborovt.org (802) 423-5405

Turn over to the new owner if you have sold this property.

PARCEL ID BILL DATE TAX YEAR T38X500. 07/18/2023 2023-2024

TAXES UNPAID AFTER THE DUE DATE ARE DELINQUENT. MAXIMUM INTEREST AS ALLOWED BY LAW WILL BE CHARGED IN ADDITION TO A COLLECTORS FEE OF 8%. YOUR COOPERATION IS GREATLY APPRECIATED.

Description: LAND & DWELLING Location: 72 WHITNEY DRIVE

RR BOX 214

TAX BILL

BREWER LAWRENCE & DONNA

READSBORO VT 05350

SPAN # 513-161-10101 SCL CODE: 161 TOTAL PARCEL ACRES 2.25 HOUSESITE VALUE 123,300 HOUSESITE EDUCATION TAX 1,632.12 HOUSESITE MUNICIPAL TAX 1,269.00 HOUSESITE TOTAL TAX 2,901.12

HOUSESITE TAX INFORMATION

FOR INCOME TAX PURPOSES

ASS	SESSED VA	LUE		HOMESTEA	AD .
REAL		123,900		123,900	
TOTAL TAXABLE VA	LUE	123,900		123,900	
GRAND LIST VAI	LUES	1,239.00		1,239.00	
TAX RATE NAME	MUNICIPAL TA TAX RATE	XES x GRAND LIST =	TAXES	TAX RATE NAME	EDUCATION TAXES  TAX RATE ** GRAND LIST = TAXES
Municipal Local Agreement	1.0189 0.0103	x1,239.00= x1,239.00=	1,262.42 12.76	HOMESTEAD EDUCATIO	ON 1.3237 x1,239.00= 1,640.06
					rse side for education calculation information.
				Payments	TOTAL EDUCATION TAX 1,640.06
				1 09/10/2023	EDUCATION STATE PAYMENT EDUCATION NET TAX DUE
				2 12/10/2023	TAX SUMMARY
PENALTY FOR LATE FILED HOMESTEAD DECLARATION.	.0300	x1,640.06=	49.20		Municipal + Education
	TOTAL MUNI	CTPAL TAX	1,373.58	3 03/10/2024	TOTAL TAX 2,964.44
MUNICIPAL STATE PAYMENT				4 05/10/2024	TOTAL STATE PAYMENT
MU	NICIPAL NE	T TAX DUE		13, 10, 2021	TOTAL NET TAX DUE
	200	ACT MITE OFFIDA	DELOG AND	DEBLIDA MIRE VO	

TOWN OF READSBORO **TAX YEAR** 023-2024

<b>1ST</b>	PAYMENT DUE
09/1	10/2023
(	OWNER NAME
BREWER L	AWRENCE & DONNA
1	PARCEL ID
T38X500.	
AMOUNT	
DUE	
TUONA	0.00
PAID	0.00
Bal	
Due	

TOWN OF READSBORO **TAX YEAR** 023-2024

$\overline{}$	
2NE	PAYMENT DUE
12/	10/2023
	OWNER NAME
BREWER	LAWRENCE & DONNA
	PARCEL ID
T38X500	).
AMOUNT	
DUE	
AMOUNT	0.00
PAID	0.00
Bal	
Due	

TOWN OF READSBORO **TAX YEAR**023-2024

3RI	PAYMENT DUE
03.	/10/2024
	OWNER NAME
BREWER	LAWRENCE & DONNA
	PARCEL ID
T38X50	0.
AMOUNT	
DUE	
AMOUNT	0.00
PAID	0.00
Bal	
Due	

<b>4</b> TH	PAYMENT DUE					
05,	05/10/2024					
C	WNER NAME					
BREWER L	AWRENCE & DONNA					
	PARCEL ID					
T38X500.	,					
TRUOMA						
DUE						
TUUOMA	0.00					
PAID	0.00					
Bal						
Due						











### TOWN OF READSBORO

#### PO BOX 187

### READSBORO VT 05350 clerk@readsborovt.org (802) 423-5405

Turn over to the new owner if you have sold this property.

PARCEL ID	BILL DATE	TAX YEAR
T32X250.	07/18/2023	2023-2024

TAXES UNPAID AFTER THE DUE DATE ARE DELINQUENT. MAXIMUM INTEREST AS ALLOWED BY LAW WILL BE CHARGED IN ADDITION TO A COLLECTORS FEE OF 8%. YOUR COOPERATION IS GREATLY APPRECIATED.

Description: LAND Location: DAUBNEY DR

TAX BILL

BRIAN G BERRY LIVING TRUST

106 MALMALICK AVE WATERBURY CT 06708

 SPAN # 513-161-10106
 SCL CODE: 161

 TOTAL PARCEL ACRES
 15.30

FOR INCOME TAX PURPOSES

[ A	ASSESSED VA	LUE				NONHOMESTEAD	
REAL		27,900				27,900	
TOTAL TAXABLE	VALUE	27,900				27,900	
GRAND LIST V	ALUES	279.00				279.00	
	MUNICIPAL T	AXES			EDUCATIO	N TAXES	$\overline{}$
TAX RATE NAME	TAX RATE	x GRAND LIST =	TAXES	TAX RATE NAME	TAX RATE	x GRAND LIST =	TAXES
Municipal	1.0189	x279.00=	284.26				
Local Agreement	0.0103	x279.00=	2.87	NONHOMESTEAD EDUCATION	1.4391	x279.00=	401.51
				See reverse side	e for educati	Lon	
•							

al Agreement	0.0103	x279.00=	2.87	NONHOMESTEAD	EDUCATI	ION 1.	.4391	x279.00=	401.51
						e side for ed culation inf			
				Payment	s	TOTAL	EDUCATIO	N TAX	401.51
				1 09/10.	/2023 <b>I</b>	EDUCATION	STATE PA	YMENT	
						EDUCATIO	N NET TA	X DUE	
				2 12/10	/2023		TAX S	UMMARY	
						Mur	nicipal	+ Education	
	momar agrardana	T MAY	287.13	3 03/10	/2024		TOTAL TA	x	688.64
MITAT	TOTAL MUNICIPA ICIPAL STATE PA		207.13			TOTAL STAT	E PAYMEN	T	
				4 05/10	/2024	MOMBT NE	.m may Di	10	
MU	UNICIPAL NET TA	X DOE				TOTAL NE	T TAX DU	E.	

#### DETACH THE STUBS BELOW AND RETURN WITH YOUR PAYMENT

# TOWN OF READSBORO TAX YEAR 023-2024

1ST PAYMENT DUE

09/10/2023

OWNER NAME
BRIAN G BERRY LIVING TRUST

PARCEL ID

T32X250.

AMOUNT
DUE

AMOUNT
PAID

Bal
Due

## TOWN OF READSBORO

**TAX YEAR**023-2024

2NE	PAYMENT DUE
12/	10/2023
	OWNER NAME
BRIAN (	G BERRY LIVING
	PARCEL ID
T32X250	0.
AMOUNT	
DUE	
AMOUNT	0.00
PAID	0.00
Bal	
Due	

# TOWN OF READSBORO TAX YEAR023-2024

3RI	PAYMENT DUE
03,	/10/2024
	OWNER NAME
BRIAN G	BERRY LIVING TRUST
	PARCEL ID
T32X25	0.
AMOUNT	
DUE	
AMOUNT	0.00
PAID	0.00
Bal	
Due	

<b>4</b> TH	PAY	MENT	DUE
05	/10/2	2024	
0	WNER	NAM	2
BRIAN G	BERRY	LIVIN	G TRUST
	PARC	EL II	)
T32X250	•		
AMOUNT			
DUE			
THUOMA			0.00
PAID			0.00
Bal			
Due			









123007803

### TOWN OF READSBORO

### PO BOX 187

#### READSBORO VT 05350 clerk@readsborovt.org (802) 423-5405

Turn over to the new owner if you have sold this property.

PARCEL ID BILL DATE TAX YEAR T32X270. 07/18/2023 2023-2024

TAXES UNPAID AFTER THE DUE DATE ARE DELINQUENT. MAXIMUM INTEREST AS ALLOWED BY LAW WILL BE CHARGED IN ADDITION TO A COLLECTORS FEE OF 8%. YOUR COOPERATION IS GREATLY APPRECIATED.

Description: LAND

Location: 680 DAUBNEY DR

TAX BILL

BRIAN G BERRY LIVING TRUST 106 MALMALICK AVE

WATERBURY CT 06708

SPAN # 513-161-10107 SCL CODE: 161 TOTAL PARCEL ACRES 12.50

FOR INCOME TAX PURPOSES

ASSESSED VALUE						NONHOMESTEAD	
REAL	57 <b>,</b> 600					57 <b>,</b> 600	
TOTAL TAXABLE VALUE	57,600					57 <b>,</b> 600	
GRAND LIST VALUES	576.00					576.00	
MUNICIPAL TAXES	3			ΕĎ	UCATIO	N TAXES	$\overline{}$
TAX RATE NAME TAX RATE x 0	RAND LIST =	TAXES	TAX RATE NAME	TAX	RATE	x GRAND LIST =	TAXES

MUNICIPAL TAXES								EDU	JCATIO	N TAX	ES			
TAX RATE NAME	TAX RATE	x GRAND	LIST =	TAXES	TAX	RATE	NAME		TAX	RATE	x GR	AND L	IST =	TAXES
Municipal Local Agreement	1.0189 0.0103		76.00= 76.00=	586.87 5.93	NONHO	OMESTE	AD EDU	JCATION		1.4391		x576	.00=	828.92
								erse side calculat						
						Payme	nts	7	COTAL	EDUC	ATIO	N TAX		828.92
					1	09/	10/202	3		STAT				
					2	12/	10/202	3	Ma			UMMAI	RY ucatio	35
	TOTAL MUNI	CIPAL T	AX	592.80	3	03/	10/202	4	ΙΔ(C	•	L TAX		ICAL I	1,421.72
тм	UNICIPAL STAT	E PAYME	NT		4	05/	10/202	TOTAI	L STA	TE PA	YMEN	T		
	MUNICIPAL NE	TAX D	UE			30,	,		CAL N	ET TA	X DU	E		

#### DETACH THE STUBS BELOW AND RETURN WITH YOUR PAYMENT

#### TOWN OF READSBORO **TAX YEAR** 023-2024

1ST	PAYMENT DUE
09/2	10/2023
(	OWNER NAME
BRIAN G	BERRY LIVING TRUST
	PARCEL ID
T32X270.	
AMOUNT	
DUE	
TUNOMA	0.00
PAID	0.00
Bal	
Due	

## TOWN OF READSBORO

**TAX YEAR** 023-2024

2NE	PAYMENT DUE
12/	10/2023
	OWNER NAME
BRIAN (	G BERRY LIVING
	PARCEL ID
T32X270	).
AMOUNT	
DUE	
AMOUNT	0.00
PAID	0.00
Bal	
Due	

## TOWN OF READSBORO

TAX YEAR023-2024

3RI	PAYMENT DUE
03,	/10/2024
	OWNER NAME
BRIAN G	BERRY LIVING TRUST
	PARCEL ID
T32X27	0.
AMOUNT	
DUE	
AMOUNT	0.00
PAID	0.00
Bal	
Due	

<b>4</b> TH	PAYMENT DUE						
05,	05/10/2024						
C	WNER NAME						
BRIAN G	BERRY LIVING TRUST						
	PARCEL ID						
T32X270.							
TRUOMA							
DUE							
TRUOMA	0.00						
PAID	0.00						
Bal							
Due							









# TOWN OF READSBORO

### PO BOX 187

#### READSBORO VT 05350 clerk@readsborovt.org (802) 423-5405

Turn over to the new owner if you have sold this property.

 PARCEL ID
 BILL DATE
 TAX YEAR

 VDP0811.
 07/18/2023
 2023-2024

TAXES UNPAID AFTER THE DUE DATE ARE DELINQUENT. MAXIMUM INTEREST AS ALLOWED BY LAW WILL BE CHARGED IN ADDITION TO A COLLECTORS FEE OF 8%. YOUR COOPERATION IS GREATLY APPRECIATED.

Description: LAND & DWELLING

TAX BILL

Location: 153 DEPOT ST

BRIGGS BRUCE J
MUIR CHRISTIN F
153 DEPOT ST
READSBORO VT 05350

HOUSESITE TAX INFORMATION

SPAN # 513-161-10099 SCL CODE: 161

TOTAL PARCEL ACRES 1.13
HOUSESITE VALUE 124,900

HOUSESITE EDUCATION TAX 1,653.30 HOUSESITE MUNICIPAL TAX 1,285.46

HOUSESITE TOTAL TAX 2,938.76

				FOR INCOME TAX PURPOSES
	ASSESSED '	VALUE	HOMESTEAD	
REAL		124,900	124,900	
TOTAL TAXABLE	VALUE	124,900	124,900	
GRAND LIST	VALUES	1,249.00	1,249.00	

	MUNICIPAL	TAXES						ED	UCATIO	N TAXE	S	
TAX RATE NAME	TAX RATE	x GRAN	ND LIST =	TAXES	TAX	RATE	NAME	TAX	RATE	x GRA	ND LIST =	TAXES
Municipal Local Agreement	1.0189		,249.00= ,249.00=	1,272.60 12.86		STEAD 1	EDUCAT	CION	1.3237	3	1,249.00=	1,653.30
								erse side for calculation i				
						Payme	nts	TOTAL	L EDUC	ATION	TAX	1,653.30
					1	09/1	10/202	EDUCATION EDUCAT				
					2	12/1	10/202				MMARY Educati	on
	TOTAL MUI	NICIPAL	TAX	1,285.46	3	03/2	10/202	4	TOTA	L TAX		2,938.76
М	UNICIPAL ST	ATE PAY	MENT		4	05/2	10/202	TOTAL ST	ATE PA	YMENT	!	
	MUNICIPAL 1	NET TAX	DUE					TOTAL 1	NET TA	X DUE	ł	

#### DETACH THE STUBS BELOW AND RETURN WITH YOUR PAYMENT

# TOWN OF READSBORO TAX YEAR 023-2024

1ST	PAYMENT	DUE					
09/3	09/10/2023						
(	OWNER NAM	E					
BRIGGS B	RUCE J						
PARCEL ID							
VDP0811.							
AMOUNT							
DUE							
AMOUNT		0.00					
PAID		0.00					
Bal							
Due		,					

# TOWN OF READSBORO TAX YEAR 023-2024

2ND PAYMENT DUE
12/10/2023
OWNER NAME

PARCEL ID

DP081	1.

BRIGGS BRUCE J

AMOUNT	
DUE	
TUNOMA	0.00
PAID	0.00
Bal	
Due	

# TOWN OF READSBORO TAX YEAR023-2024

3RI	PAY	MENT	DUE `					
03.	03/10/2024							
	OWNE	R NAM	Œ					
BRIGGS	BRUCE	J						
	PARC	CEL I	D					
VDP0811.								
AMOUNT								
DUE								
AMOUNT			0.00					
PAID			0.00					
Bal			·					
Due								

<b>4</b> TH	PAYMENT	DUE						
05,	05/10/2024							
C	WNER NAM	C						
BRIGGS B	RUCE J							
PARCEL ID								
VDP0811.								
AMOUNT								
DUE								
TUUOMA		0.00						
PAID		0.00						
Bal								
Due								









# TOWN OF READSBORO

### PO BOX 187

### READSBORO VT 05350 clerk@readsborovt.org (802) 423-5405

Turn over to the new owner if you have sold this property.

 PARCEL ID
 BILL DATE
 TAX YEAR

 VGLN610.
 07/18/2023
 2023-2024

TAXES UNPAID AFTER THE DUE DATE ARE DELINQUENT. MAXIMUM INTEREST AS ALLOWED BY LAW WILL BE CHARGED IN ADDITION TO A COLLECTORS FEE OF 8%. YOUR COOPERATION IS GREATLY APPRECIATED.

HOUSESITE TOTAL TAX

Description: LAND & DWELLING

TAX BILL

Location: 190 GLEN AVE

BROCK VIRGINIA 190 GLEN AVENUE READSBORO VT 05350 HOUSESITE TAX INFORMATION
SPAN # 513-161-10574 SCL CODE: 161
TOTAL PARCEL ACRES 0.50
HOUSESITE VALUE 80,000
HOUSESITE EDUCATION TAX 1,058.96
HOUSESITE MUNICIPAL TAX 823.36

TE TOTAL TAX 1,882.32
FOR INCOME TAX PURPOSES

	ASSESSED VALUE	E		HOMESTEA	D.	
REAL		80,000		80,000		
TOTAL TAXABLE	VALUE	80,000		80,000		
GRAND LIST	VALUES	800.00		800.00		
TAX RATE NAME	MUNICIPAL TAXE TAX RATE x	S GRAND LIST =	TAXES	TAX RATE NAME	EDUCATION TAXES TAX RATE x GRAND LIST =	TAXES
Municipal Local Agreement	1.0189 0.0103	x800.00= x800.00=	815.12 8.24	See rever	ON 1.3237 x800.00=  see side for education alculation information.	1,058.9
				Payments 1 09/10/2023	TOTAL EDUCATION TAX EDUCATION STATE PAYMENT EDUCATION NET TAX DUE	1,058.96
				2 12/10/2023 3 03/10/2024	TAX SUMMARY Municipal + Educati	
М	TOTAL MUNICI UNICIPAL STATE MUNICIPAL NET	PAYMENT	823.36		TOTAL TAX  TOTAL STATE PAYMENT  TOTAL NET TAX DUE	1,882.32

#### DETACH THE STUBS BELOW AND RETURN WITH YOUR PAYMENT

TOWN OF READSBORO
TAX YEAR 023-2024

1ST	PAYMENT	DUE						
09/	09/10/2023							
(	OWNER NAM	Œ						
BROCK V	IRGINIA							
	PARCEL ID							
VGLN610.								
	1							
AMOUNT								
DUE								
THUUOMA		0.00						
PAID		0.00						
Bal								
Due		)						

TOWN OF READSBORO
TAX YEAR 023-2024

2NE	PAYMENT	DUE			
12/	10/2023				
	OWNER NAM	Œ			
BROCK	VIRGINIA				
	PARCEL I	D			
VGLN610.					
AMOUNT					
DUE					
TRUOMA		0.00			
PAID					
Bal					
Due					

TOWN OF READSBORO
TAX YEAR023-2024

3RI	PAYMENT DUE
03,	/10/2024
	OWNER NAME
BROCK	VIRGINIA
	PARCEL ID
VGLN61	0.
AMOUNT	
DUE	
AMOUNT	0.00
PAID	0.00
Bal	
Due	

 TOWN
 OF
 READSBORO

 TAX
 YEAR
 2023-2024

<b>4</b> TH	PAYMEN	T DUE						
05,	/10/2024	l						
C	OWNER NAME							
BROCK V	IRGINIA							
	PARCEL	ID						
VGLN610.								
TRUOMA								
DUE								
TUUOMA		0.00						
PAID		0.00						
Bal	·							
Due								











### TOWN OF READSBORO

### PO BOX 187

### READSBORO VT 05350 clerk@readsborovt.org (802) 423-5405

Turn over to the new owner if you have sold this property.

PARCEL ID	BILL DATE	TAX YEAR
T01X650.	07/18/2023	2023-2024

TAXES UNPAID AFTER THE DUE DATE ARE DELINQUENT. MAXIMUM INTEREST AS ALLOWED BY LAW WILL BE CHARGED IN ADDITION TO A COLLECTORS FEE OF 8%. YOUR COOPERATION IS GREATLY APPRECIATED.

Description: LAND

Location: VT ROUTE 100

TAX BILL

BROSE JEAN PO BOX 935

OLD LYME CT 06371

SPAN # 513-161-10104 SCL CODE: 161 TOTAL PARCEL ACRES 2.00

FOR INCOME TAX PURPOSES

ASSESSED V	/ALUE		NONHOMESTEAD
REAL	19,500		19,500
TOTAL TAXABLE VALUE	19,500		19,500
GRAND LIST VALUES	195.00		195.00
MUNICIPAL	TAXES		EDUCATION TAXES
ייזע סאיד אוא אוד ייזע סאידע איזע סאידע	V CDAND LICT -	יימעיים יימע סמיים אומשיי	TAY DATE V CDAND LICT - TAYED

$\succeq$	MUNICIPAL TA	VEC						Tr'	DUCATIO	ለ መአህሮ	70	$\longrightarrow$
TAX RATE NAME		x GRAND	LIST =	TAXES	TAX	RATE	NAME		K RATE		ND LIST =	TAXES
Municipal Local Agreement	1.0189 0.0103		95.00= 95.00=	198.65 2.01	NONH	OMESTE	AD EDU	JCATION	1.4391		x195.00=	280.62
								verse side for e calculation				
						Payme	nts		L EDUC			280.62
					1	09/	10/202	-	ON STAT			
					2	12/	10/202	23	ιή	AX SU	JMMARY	
					3	03/	10/202				- Education	
	TOTAL MUNI			200.66		,	.,	TOTAL S		L TAX		481.28
м	UNICIPAL STAT MUNICIPAL NE				4	05/	10/202	24	NET TA			

#### DETACH THE STUBS BELOW AND RETURN WITH YOUR PAYMENT

#### TOWN OF READSBORO TAX YEAR 023-2024

1ST	PAYMENT DUE
09/	10/2023
(	OWNER NAME
BROSE JE	AN
	PARCEL ID
T01X650.	
AMOUNT	
DUE	
AMOUNT	0.90
PAID	0.30
Bal	
Due	)

#### TOWN OF READSBORO **TAX YEAR** 023-2024

2ND PAYMENT DUE 12/10/2023 OWNER NAME BROSE JEAN PARCEL ID T01X650.

AMOUNT	
DUE	
TRUOMA	0.00
PAID	0.00
Bal	
Due	

#### TOWN OF READSBORO TAX YEAR023-2024

3RD PAYMENT DUE 03/10/2024 OWNER NAME BROSE JEAN PARCEL ID T01X650. AMOUNT DUE AMOUNT 0.00 PAID Bal Due

<b>4</b> TH	PAYMEN	T DUE
05	/10/2024	
C	WNER NA	ME
BROSE JE	AN	
	PARCEL	ID
T01X650		
AMOUNT		
DUE		
AMOUNT		0.00
PAID		0.00
Bal		
Due		









### TOWN OF READSBORO

### PO BOX 187

### READSBORO VT 05350 clerk@readsborovt.org (802) 423-5405

Turn over to the new owner if you have sold this property.

PARCEL ID	BILL DATE	TAX YEAR
T16X202.	07/18/2023	2023-2024

TAXES UNPAID AFTER THE DUE DATE ARE DELINQUENT. MAXIMUM INTEREST AS ALLOWED BY LAW WILL BE CHARGED IN ADDITION TO A COLLECTORS FEE OF 8%. YOUR COOPERATION IS GREATLY APPRECIATED.

Description: LAND & CAMP

TAX BILL

Location: 673 SHIPPEE HILL RD

BROWN ROY O
BROWN MARGARET E
29 BLANCHARD DRIVE
SOUTHBRIDGE MA 01550

 SPAN # 513-161-10483
 SCL CODE: 161

 TOTAL PARCEL ACRES
 20.20

FOR INCOME TAX PURPOSES

ASSESSED V	ALUE	NONHOMESTEAD
REAL	110,900	110,900
TOTAL TAXABLE VALUE	110,900	110,900
GRAND LIST VALUES	1,109.00	1,109.00

$\succeq$	MUNICIPAL TZ	AXES						F	DUCATIO	N TAXE	S		
TAX RATE NAME	TAX RATE	x GRAND	LIST =	TAXES	TAX	RATE	NAME		X RATE		ND LI	ST =	TAXES
Municipal Local Agreement	1.0189 0.0103		09.00= 09.00=	1,129.94 11.42		OMESTE	AD EDU	JCATION	1.4391	2	k1 <b>,</b> 109	.00=	1,595.96
								erse side for calculation					
						Payme	nts	TOT	AL EDUC	ATION	TAX		1,595.96
					1	09/	10/202		ON STAT				
					2	12/	10/202	_		AX SU			
					3	03/	10/202		Munici Tota	pa⊥ - L TAX		icatı	on 2,737.32
	TOTAL MUNI			1,141.36				TOTAL S	TATE PA	YMENT	ŗ		,
M	UNICIPAL STAT MUNICIPAL NE				4	05/	10/202	4	NET TA				

#### DETACH THE STUBS BELOW AND RETURN WITH YOUR PAYMENT

# TOWN OF READSBORO TAX YEAR 023-2024

							_
1ST	PA	ΥM	EN	T	DUI	C	
09/2	10/	202	23				
(	NWC	ER	N	AM	E		
BROWN R	OY	0					
	PAR	CE	L	ID			
Г16Х202.							
AMOUNT							
DUE							
TOUOMA					0	.00	)
PAID					O	• • •	,
Bal							
Due							

# TOWN OF READSBORO TAX YEAR 023-2024

2ND	PA	YMEN	т	DUE
12/	10/	2023	3	
	OWN	ER N	AΜ	E
BROWN	ROY	0		
	PAR	CEL	II	)
T16X202	2.			
AMOUNT				
DUE				
TRUDOMA				0.00
PAID				0.00
Bal				
Due				

# TOWN OF READSBORO TAX YEAR023-2024

3RI	D PA	MYA	ENT	DUE					
03/10/2024									
	OWN	ΙER	NA	ME					
BROWN	ROY	0							
	PA	RCE	LI	:D					
T16X20	2.								
AMOUNT									
DUE									
AMOUNT				0.00					
PAID				0.00					
Bal									
Due									

4TH	P	AYM	ŒΝ	ΙΤ	DUE		
05	/10	/2	02	4			
C	NWC	ER	NZ	ME	C		
BROWN R	YO.	0					
	PA	RCE	L	ID	)		
T16X202							
AMOUNT							
DUE							
AMOUNT					0.	00	
PAID					٠.	00	
Bal							
Due							J









### TOWN OF READSBORO

#### PO BOX 187

#### READSBORO VT 05350 clerk@readsborovt.org (802) 423-5405

Turn over to the new owner if you have sold this property.

PARCEL ID BILL DATE TAX YEAR VTNL070. 07/18/2023 2023-2024

TAXES UNPAID AFTER THE DUE DATE ARE DELINQUENT. MAXIMUM INTEREST AS ALLOWED BY LAW WILL BE CHARGED IN ADDITION TO A COLLECTORS FEE OF 8%. YOUR COOPERATION IS GREATLY APPRECIATED.

Description: LAND & DWELLING

TAX BILL

Location: 528 TUNNEL ST

BROWN ROGER BROWN SUE ELLEN

BOX 15

READSBORO VT 05350 HOUSESITE TAX INFORMATION

SPAN # 513-161-10108 SCL CODE: 161

3.50 TOTAL PARCEL ACRES

HOUSESITE VALUE 143,600

HOUSESITE EDUCATION TAX 1,900.83 HOUSESITE MUNICIPAL TAX 1,477.93

HOUSESITE TOTAL TAX 3,378.76

FOR INCOME TAX PURPOSES

ASSESSED	VALUE		HOMESTEA	D		
REAL	146,600		146,600			
TOTAL TAXABLE VALUE	146,600		146,600			
GRAND LIST VALUES	1,466.00		1,466.00			
MUNICIPAL TAX RATE NAME TAX RAT		TAXES	TAX RATE NAME	EDUCAT TAX RAT	TON TAXES E x GRAND LIST =	TAXES
Municipal 1.01 Local Agreement 0.01	•	1,493.68 15.10	HOMESTEAD EDUCATION	DN 1.32	37 x1,466.00=	1,940.54
				se side for educ alculation infor		
			Payments	TOTAL EI	UCATION TAX	1,940.54
			1 09/10/2023	EDUCATION ST EDUCATION	TATE PAYMENT NET TAX DUE	
			2 12/10/2023	Muni	TAX SUMMARY cipal + Educati	on
TOTAL M	UNICIPAL TAX	1,508.78	3 03/10/2024	TC	TAL TAX	3,449.32
	TATE PAYMENT NET TAX DUE		4 05/10/2024	TOTAL STATE		

#### TOWN OF READSBORO TAX YEAR 023-2024

1ST PAYMENT DUE 09/10/2023 OWNER NAME BROWN ROGER PARCEL ID VTNL070. TUUOMA DUE THUUNA 0.00 PAID Bal

## TOWN OF READSBORO

**TAX YEAR** 023-2024

2NE	PAYMENT DUE							
12/	10/2023							
	OWNER NAME							
BROWN I	ROGER							
PARCEL ID								
VTNL070.								
AMOUNT								
DUE								
AMOUNT	0.00							
PAID	0.00							
Bal								
Due								

#### TOWN OF READSBORO **TAX YEAR**023-2024

3RD PAYMENT DUE 03/10/2024 OWNER NAME BROWN ROGER PARCEL ID VTNL070. AMOUNT DUE AMOUNT 0.00 PAID Bal Due

#### TOWN OF READSBORO **TAX YEAR** 2023-2024

4TH PAYMENT DUE 05/10/2024 OWNER NAME BROWN ROGER PARCEL ID VTNL070. AMOUNT DUE AMOUNT 0.00 PAID Bal Due



Due







### TOWN OF READSBORO

#### PO BOX 187

#### READSBORO VT 05350 clerk@readsborovt.org (802) 423-5405

Turn over to the new owner if you have sold this property.

BILL DATE | TAX YEAR PARCEL ID VECR079. 07/18/2023 2023-2024

TAXES UNPAID AFTER THE DUE DATE ARE DELINQUENT. MAXIMUM INTEREST AS ALLOWED BY LAW WILL BE CHARGED IN ADDITION TO A COLLECTORS FEE OF 8%. YOUR COOPERATION IS GREATLY APPRECIATED.

Description: LAND & DWELLING Location: 85 ECCHER LANE

TAX BILL

BROWN TIMOTHY ROGER PO BOX 15

READSBORO VT 05350

HOUSESITE TAX INFORMATION SPAN # 513-161-10109 SCL CODE: 161

TOTAL PARCEL ACRES 3.35

HOUSESITE VALUE 116,700 HOUSESITE EDUCATION TAX 1,544.76 HOUSESITE MUNICIPAL TAX 1,201.08

HOUSESITE TOTAL TAX 2,745.84 FOR INCOME TAX PURPOSES

ASSESSED VALU	E		HOMESTEA	D	
REAL	119,400		119,400		
TOTAL TAXABLE VALUE	119,400		119,400		
GRAND LIST VALUES	1,194.00		1,194.00		
MUNICIPAL TAXE TAX RATE NAME TAX RATE x	S GRAND LIST =	TAXES	TAX RATE NAME	EDUCATION TAXES TAX RATE x GRAND LIST =	TAXES
Municipal 1.0189 Local Agreement 0.0103	x1,194.00= x1,194.00=	1,216.56 12.30	HOMESTEAD EDUCATION	N 1.3237 x1,194.00=	1,580.50
				se side for education alculation information.	
			Payments	TOTAL EDUCATION TAX	1,580.50
			1 09/10/2023	EDUCATION STATE PAYMENT EDUCATION NET TAX DUE	
			2 12/10/2023	TAX SUMMARY Municipal + Education	on
TOTAL MUNICI		1,228.86	3 03/10/2024	TOTAL TAX TOTAL STATE PAYMENT	2,809.36
MUNICIPAL STATE MUNICIPAL NET			4 05/10/2024	TOTAL NET TAX DUE	

#### DETACH THE STUBS BELOW AND RETURN WITH YOUR PAYMENT

TOWN OF READSBORO **TAX YEAR** 023-2024

1ST	PAYMENT DUE
09/	10/2023
(	OWNER NAME
BROWN TI	MOTHY ROGER
	PARCEL ID
VECR079.	
AMOUNT	
DUE	
TUNOMA	0.00
PAID	0.00
Bal	
Due	/

TOWN OF READSBORO **TAX YEAR** 023-2024

_	
2NE	PAYMENT DUE
12/	10/2023
	OWNER NAME
BROWN 7	TIMOTHY ROGER
	PARCEL ID
VECR079	9.
AMOUNT	
DUE	
TRUOMA	0.00
PAID	0.00
Bal	
Due	

TOWN OF READSBORO **TAX YEAR**023-2024

/10/2024
OWNER NAME
IMOTHY ROGER
PARCEL ID
9.
0.00
0.00

( 4TH	PAY	MEN	T	DUE
05,	/10/2	2024	1	
C	WNER	NA	ME	2
BROWN TI	MOTHY	ROG	ER	
	PARC	EL	ID	)
VECR079.	,			
AMOUNT				
DUE				
AMOUNT				0.00
PAID				0.00
Bal				
Due				











### TOWN OF READSBORO

#### PO BOX 187

#### READSBORO VT 05350 clerk@readsborovt.org (802) 423-5405

Turn over to the new owner if you have sold this property.

PARCEL ID BILL DATE TAX YEAR ALPS020.230 07/18/2023 2023-2024

TAXES UNPAID AFTER THE DUE DATE ARE DELINQUENT. MAXIMUM INTEREST AS ALLOWED BY LAW WILL BE CHARGED IN ADDITION TO A COLLECTORS FEE OF 8%. YOUR COOPERATION IS GREATLY APPRECIATED.

Description: LAND

Location: ALPENWALD LANE

TAX BILL

BRUNO DANIEL BRUNO CAROLYN

5 FREEMAN COLBY ROAD HENNIKER NH 03242

SPAN # 513-161-10110 SCL CODE: 161 TOTAL PARCEL ACRES 1.20

FOR INCOME TAX PURPOSES

		TON THOOLE THE TONE OPEN
ASSESSED V	ALUE	NONHOMESTEAD
REAL	11,200	11,200
TOTAL TAXABLE VALUE	11,200	11,200
GRAND LIST VALUES	112.00	112.00

	MUNICIPAL T	AXES			EDUCATION TAXES								
TAX RATE NAME	TAX RATE	x GRAND	LIST =	TAXES	TAX	RATE	NAME		TAX RA	ATE :	x GRAN	ND LIST =	TAXES
Municipal Local Agreement	1.0189 0.0103		.12.00= .12.00=	114.11 1.15		OMESTE <i>I</i>	D EDU	CATION	1.	4391		x112.00=	161.18
								erse side calculati					
						Paymer	nts		OTAL 1	EDUCA	TION	TAX	161.18
					1		0/2023		TION :				
					2	12/1	0/2023	3	Mun			MMARY Education	
	TOTAL MUNI	CIPAL T	'AX	115.26	3	03/1	0/2024		7	TOTAL	TAX		276.44
M	MUNICIPAL STAT MUNICIPAL NE				4	05/1	0/2024		STAT				

#### DETACH THE STUBS BELOW AND RETURN WITH YOUR PAYMENT

#### TOWN OF READSBORO **TAX YEAR** 023-2024

1ST PAYMENT DUE 09/10/2023 OWNER NAME BRUNO DANIEL PARCEL ID ALPS020.230 TUUOMA DUE THUUNA 0.00 PAID Bal Due

#### TOWN OF READSBORO **TAX YEAR** 023-2024

2NI	PAYMENT DUE				
12/	10/2023				
	OWNER NAME				
BRUNO I	DANIEL				
PARCEL ID					
ALPS020.230					
AMOUNT					
DUE					
TRUOMA	0.00				
PAID	0.00				
Bal	_				
Due					

#### TOWN OF READSBORO **TAX YEAR**023-2024

_						
3RI	PAYMENT DUE					
03.	03/10/2024					
OWNER NAME						
BRUNO D	ANIEL					
	PARCEL ID					
ALPS02	ALPS020.230					
AMOUNT						
DUE						
AMOUNT	0.00					
PAID	0.00					
Bal						
Due						

4TH	PAY	MENT	DUE			
05	05/10/2024					
C	WNER	NAM	E			
BRUNO DA	NIEL					
	PARCI	EL I	D			
ALPS020	ALPS020.230					
AMOUNT						
DUE						
AMOUNT			0.0	n n		
PAID			0.	00		
Bal						
Due						











# TOWN OF READSBORO

#### PO BOX 187

#### READSBORO VT 05350 clerk@readsborovt.org (802) 423-5405

Turn over to the new owner if you have sold this property.

BILL DATE | TAX YEAR PARCEL ID T27X300. 07/18/2023 2023-2024

TAXES UNPAID AFTER THE DUE DATE ARE DELINQUENT. MAXIMUM INTEREST AS ALLOWED BY LAW WILL BE CHARGED IN ADDITION TO A COLLECTORS FEE OF 8%. YOUR COOPERATION IS GREATLY APPRECIATED.

Description: LAND & DWELLING Location: 1543 POTTER HILL RD

TAX BILL

BUDROW ETHAN A. BLEAU LINDSAY M. 1543 POTTER HILL RD READSBORO VT 05350

HOUSESITE TAX INFORMATION SPAN # 513-161-10434 SCL CODE: 161 TOTAL PARCEL ACRES 21.64 HOUSESITE VALUE 269,500 HOUSESITE EDUCATION TAX 3,567.37 HOUSESITE MUNICIPAL TAX 2,773.69 HOUSESITE TOTAL TAX 6,341.06

FOR INCOME TAX PURPOSES

[	ASSESSED VA	LUE		HOMES	TEAD				
REAL		293,700		293,700	)				
TOTAL TAXABLE	VALUE	293,700		293,700					
GRAND LIST V	ALUES	2,937.00		2,937.00	)				
	MUNICIPAL T	AXES				EDU	CATION	TAXES	
TAX RATE NAME	TAX RATE	x GRAND LIST =	TAXES	TAX RATE NAM	ME	TAX F	RATE :	x GRAND LIST =	TAXES
Municipal Local Agreement	1.0189 0.0103	x2,937.00= x2,937.00=	2,992.48 30.25	HOMESTEAD EDUC	CATION	1	.3237	x2,937.00=	3,887.71
					reverse si ate calcul				
				Payments	<del>-</del>	TOTAL	EDUCA	TION TAX	3,887.71
				1 09/10/2	2023   0			PAYMENT TAX DUE	
				2 12/10/2	2023	Mui		X SUMMARY al + Educati	on
	TOTAL MUNI	CTDAT MAY	3,022.73	3 03/10/2	2024		TOTAL		6,910.44
мп	NICIPAL STAT		3,022.73	_	тот	AL STA	TE PAY	MENT	
	MUNICIPAL NE			4 05/10/2		OTAL NI	ET TAX	DUE	
	-DE	TACH THE STUBS	BELOW AND	DETTION WITH	VOLID B	A VMFNT			

TOWN OF READSBORO **TAX YEAR** 023-2024

15T	PAYM	ENT	DUE	
09/	10/20	23		
(	OWNER	NAM	Œ	
BUDROW	ETHAN	Α.		
PARCEL ID				
T27X300.				
INUOMA				
DUE				
TUUOMA			0.00	
PAID			0.00	
Bal				
Due			,	

TOWN OF READSBORO **TAX YEAR** 023-2024

2NE	PAYMENT DUE			
12/	10/2023			
	OWNER NAME			
BUDROW	ETHAN A.			
	PARCEL ID			
T27X300.				
AMOUNT				
DUE				
TRUOMA	0.00			
PAID	<b>0.00</b>			
Bal				
Due				

TOWN OF READSBORO **TAX YEAR**023-2024

3RI	PAYMENT DUE		
03.	/10/2024		
	OWNER NAME		
BUDROW	ETHAN A.		
	PARCEL ID		
T27X300.			
AMOUNT			
DUE			
AMOUNT	0.00		
PAID	0.00		
Bal			
Due			

<b>4</b> TH	PAYME	NT DUE			
05,	05/10/2024				
C	WNER N	AME			
BUDROW	ETHAN A.				
	PARCEL	ID			
T27X300.					
TUUOMA					
DUE					
TUUOMA		0.00			
PAID		0.00			
Bal					
Due					











### TOWN OF READSBORO

#### PO BOX 187

### READSBORO VT 05350 clerk@readsborovt.org (802) 423-5405

Turn over to the new owner if you have sold this property.

PARCEL ID BILL DATE TAX YEAR T01X976. 07/18/2023 2023-2024

TAXES UNPAID AFTER THE DUE DATE ARE DELINQUENT. MAXIMUM INTEREST AS ALLOWED BY LAW WILL BE CHARGED IN ADDITION TO A COLLECTORS FEE OF 8%. YOUR COOPERATION IS GREATLY APPRECIATED.

Description: LAND

Location: READSBORO/STAMFORD LINE

TAX BILL

BUGBEE DAVID 1720 EAST ROAD STAMFORD VT 05352

SCL CODE: 161 SPAN # 513-161-10579 TOTAL PARCEL ACRES 14.00

FOR INCOME TAX PURPOSES

ASSESSED VA	LUE	NONHOMESTEAD
REAL	21,400	21,400
TOTAL TAXABLE VALUE	21,400	21,400
GRAND LIST VALUES	214.00	214.00

Municipal 1.0189 x214.00= 218.03 Local Agreement 0.0103 x214.00= 2.20 NONHOMESTEAD EDUCATION 1.4391 x214.00= 307.9    See reverse side for education tax rate calculation information.	( GRAND LIST	VALUES	214.00			211.00	
Municipal 1.0189 x214.00= 218.03 Local Agreement 0.0103 x214.00= 2.20 NONHOMESTEAD EDUCATION 1.4391 x214.00= 307.9  See reverse side for education tax rate calculation information.  Payments 1 09/10/2023 EDUCATION STATE PAYMENT EDUCATION NET TAX DUE  2 12/10/2023 TAX SUMMARY Municipal + Education TOTAL TAX DUE  TOTAL MUNICIPAL TAX MUNICIPAL TAX MUNICIPAL STATE PAYMENT  TOTAL STATE PAYMENT  1 05/10/2024 TOTAL STATE PAYMENT  TOTAL STATE PAYMENT		MUNICIPAL T	AXES			EDUCATION TAXES	
Local Agreement 0.0103 x214.00= 2.20 NONHOMESTEAD EDUCATION 1.4391 x214.00= 307.9  See reverse side for education tax rate calculation information.  Payments TOTAL EDUCATION TAX 307.9  1 09/10/2023 EDUCATION STATE PAYMENT EDUCATION NET TAX DUE  2 12/10/2023 TAX SUMMARY Municipal + Education  TOTAL MUNICIPAL TAX 220.23  MUNICIPAL STATE PAYMENT  4 05/10/2024 TOTAL STATE PAYMENT  TOTAL STATE PAYMENT	TAX RATE NAME	TAX RATE	x GRAND LIST =	TAXES	TAX RATE NAME	TAX RATE x GRAND LIST =	TAXES
See reverse side for education tax rate calculation information.    Payments   TOTAL EDUCATION TAX   307.9	Municipal	1.0189	x214.00=	218.03			
Payments TOTAL EDUCATION TAX 307.9  1 09/10/2023 EDUCATION STATE PAYMENT EDUCATION NET TAX DUE  2 12/10/2023 TAX SUMMARY MUNICIPAL TAX 220.23 MUNICIPAL STATE PAYMENT 4 05/10/2024 TOTAL STATE PAYMENT TOTAL STATE PAYMENT  1 09/10/2023 EDUCATION NET TAX DUE  TOTAL TAX SUMMARY MUNICIPAL TAX 220.23 TOTAL STATE PAYMENT  528.2	Local Agreement	0.0103	x214.00=	2.20	NONHOMESTEAD EDUCA	TION 1.4391 x214.00=	307.97
1							
EDUCATION NET TAX DUE  2 12/10/2023 TAX SUMMARY  Municipal + Education  TOTAL MUNICIPAL TAX MUNICIPAL STATE PAYMENT  220.23 4 05/10/2024 TOTAL STATE PAYMENT  TOTAL STATE PAYMENT  528.2					Payments	TOTAL EDUCATION TAX	307.97
2   12/10/2023   TAX SUMMARY   Municipal + Education					1 09/10/2023	EDUCATION STATE PAYMENT	
TOTAL MUNICIPAL TAX MUNICIPAL TAX MUNICIPAL STATE PAYMENT  4 05/10/2024  MUNICIPAL STATE PAYMENT  MUNICIPAL STATE PAYMENT  TOTAL STATE PAYMENT						EDUCATION NET TAX DUE	
TOTAL MUNICIPAL TAX 220.23 4 TOTAL TAX 528.2 MUNICIPAL STATE PAYMENT 4 05/10/2024 TOTAL STATE PAYMENT					2 12/10/2023	TAX SUMMARY	
TOTAL MUNICIPAL TAX 220.23  MUNICIPAL STATE PAYMENT  4 05/10/2024  TOTAL TAX 528.2						Municipal + Educatio	n
MUNICIPAL STATE PAYMENT  4 05/10/2024  TOTAL STATE PAYMENT				200 00		TOTAL TAX	528.20
MUNICIPAL STATE PAIMENT 4 05/10/2024	_			220.23		TOTAL STATE PAYMENT	
MINICIPAL NET TAX DUE	1				4 05/10/2024		
		MUNICIPAL NE	ET TAX DUE			TOTAL NET TAX DUE	

#### DETACH THE STUBS BELOW AND RETURN WITH YOUR PAYMENT

#### TOWN OF READSBORO TAX YEAR 023-2024

1ST PAYMENT DUE 09/10/2023 OWNER NAME BUGBEE DAVID PARCEL ID T01X976. TUUOMA DUE THUUNA 0.00 PAID Bal Due

#### TOWN OF READSBORO **TAX YEAR** 023-2024

2ND PAYMENT DUE 12/10/2023 OWNER NAME

BUGBEE	DAVID	
	PARCEL	ID
T01X97	б.	
AMOUNT		
DUE		
TRUDOMA		0.00
PAID		0.00
Bal		

#### TOWN OF READSBORO **TAX YEAR**023-2024

3RD PAYMENT DUE 03/10/2024 OWNER NAME BUGBEE DAVID PARCEL ID T01X976. AMOUNT DUE AMOUNT 0.00 PAID Bal Due

#### TOWN OF READSBORO **TAX YEAR** 2023-2024

4TH	PAYMENT	DUE		
05.	/10/2024			
C	WNER NAM	E		
BUGBEE D	AVID			
	PARCEL II	D		
T01X976.	T01X976.			
AMOUNT				
DUE				
AMOUNT		0.00		
PAID		0.00		
Bal				
Due				





Due





### TOWN OF READSBORO

#### PO BOX 187

#### READSBORO VT 05350 clerk@readsborovt.org (802) 423-5405

Turn over to the new owner if you have sold this property.

PARCEL ID BILL DATE | TAX YEAR T01X630. 07/18/2023 2023-2024

TAXES UNPAID AFTER THE DUE DATE ARE DELINQUENT. MAXIMUM INTEREST AS ALLOWED BY LAW WILL BE CHARGED IN ADDITION TO A COLLECTORS FEE OF 8%. YOUR COOPERATION IS GREATLY APPRECIATED.

Description: LAND & DWELLING Location: 1721 VT ROUTE 100

TAX BILL

BUSA BRUCE PO BOX 108

READSBORO VT 05350

HOUSESITE TAX INFORMATION SPAN # 513-161-10118 SCL CODE: 161

22.40 TOTAL PARCEL ACRES HOUSESITE VALUE 188,400 HOUSESITE EDUCATION TAX 2,493.85 HOUSESITE MUNICIPAL TAX 1,939.01 HOUSESITE TOTAL TAX 4,432.86

FOR INCOME TAX PURPOSES

ASSESSED VALUE				HOMESTEA	AD .
REAL		217,600		217,600	
TOTAL TAXABLE	VALUE	217,600		217,600	
GRAND LIST V	ALUES	2,176.00		2,176.00	
TAX RATE NAME	MUNICIPAL TAX TAX RATE >	ES GRAND LIST =	TAXES	TAX RATE NAME	EDUCATION TAXES  TAX RATE * GRAND LIST = TAXES
Municipal Local Agreement	1.0189 0.0103	x2,176.00= x2,176.00=	2,217.10 22.41	See rever	rse side for education
				Payments 1 09/10/2023	TOTAL EDUCATION TAX 2,880.3 EDUCATION STATE PAYMENT EDUCATION NET TAX DUE
				2 12/10/2023	TAX SUMMARY Municipal + Education
	TOTAL MUNIC NICIPAL STATE MUNICIPAL NET	PAYMENT	2,239.51	3 03/10/2024 4 05/10/2024	TOTAL TAX 5,119.83  TOTAL STATE PAYMENT  TOTAL NET TAX DUE

#### TOWN OF READSBORO **TAX YEAR** 023-2024

1ST	PAYMENT	DUE
09/1	10/2023	
(	OWNER NAM	E
BUSA BRU	CE	
:	PARCEL II	)
T01X630.		
AMOUNT		
DUE		
TUOMA		0.00
PAID		0.00
Bal		
Due		

#### TOWN OF READSBORO TAX YEAR 023-2024

2NE	PAYMENT DUE					
12/	12/10/2023					
	OWNER NAME					
BUSA BI	RUCE					
	PARCEL ID					
T01X630	0.					
AMOUNT						
DUE						
TUUOMA	0.00					
PAID	0.00					
Bal						
Due	<i></i>					

#### TOWN OF READSBORO **TAX YEAR**023-2024

3RI	PAYMENT DUE
03,	/10/2024
	OWNER NAME
BUSA BR	UCE
	PARCEL ID
T01X63	0.
AMOUNT	
DUE	
AMOUNT	0.00
PAID	0.00
Bal	
Due	

<b>4</b> TH	PAYMENT	DUE
05,	/10/2024	
C	WNER NAM	E
BUSA BRU	CE	
	PARCEL II	)
T01X630.		
TRUOMA		
DUE		
TUUOMA		0.00
PAID		0.00
Bal		
Due		









### TOWN OF READSBORO

### PO BOX 187

#### READSBORO VT 05350 clerk@readsborovt.org (802) 423-5405

Turn over to the new owner if you have sold this property.

 PARCEL ID
 BILL DATE
 TAX YEAR

 VTNL061.
 07/18/2023
 2023-2024

TAXES UNPAID AFTER THE DUE DATE ARE DELINQUENT. MAXIMUM INTEREST AS ALLOWED BY LAW WILL BE CHARGED IN ADDITION TO A COLLECTORS FEE OF 8%. YOUR COOPERATION IS GREATLY APPRECIATED.

Description: LAND & DWELLING

TAX BILL

Location: 437 TUNNEL ST

BUSA BRUCE BUSA FRANCES PO BOX 108

READSBORO VT 05350

SPAN # 513-161-10259 SCL CODE: 161
TOTAL PARCEL ACRES 0.63

FOR INCOME TAX PURPOSES

ASSESSED V	ALUE	NONHOMESTEAD
REAL	125,500	125,500
TOTAL TAXABLE VALUE	125,500	125,500
GRAND LIST VALUES	1,255.00	1,255.00

	MUNICIPAL T	AXES							EDUCATI	ON 1	PAXES		
TAX RATE NAME	TAX RATE	x GRAND	LIST =	TAXES	TAX	RATE	NAME	T	AX RATE	x	GRAND LI	ST =	TAXES
Municipal Local Agreement	1.0189 0.0103		55.00= 55.00=	1,278.72 12.93		OMESTE	AD EDU	CATION	1.439	1	x1,255	.00=	1,806.07
						-		erse side f calculatio			n.		
						Payme	nts	TO	TAL EDU	CAT	ION TAX		1,806.07
					1		10/202				PAYMENT TAX DUE		
					2	12/	10/202	3			SUMMAR 1 + Edu		on
	TOTAL MUNI	CIPAL T	AX	1,291.65	3	03/	10/202		TOT	AL	TAX		3,097.72
M	UNICIPAL STAT MUNICIPAL NE				4	05/	10/202	4	STATE I L NET 1				

#### DETACH THE STUBS BELOW AND RETURN WITH YOUR PAYMENT

# TOWN OF READSBORO TAX YEAR 023-2024

$\overline{}$	
1ST_	PAYMENT DUE
09/1	10/2023
(	OWNER NAME
BUSA BRU	CE
	PARCEL ID
VTNL061.	
AMOUNT	
DUE	
TRUOMA	0.00
PAID	0.00
Bal	
Due	

# TOWN OF READSBORO TAX YEAR 023-2024

2NI	PAYMENT DUE
12/	10/2023
	OWNER NAME
BUSA BI	RUCE
	PARCEL ID
VTNL061	١.
AMOUNT	
DUE	
AMOUNT	0.00
PAID	0.00
Bal	
Due	

# TOWN OF READSBORO TAX YEAR023-2024

3RI	PAYMENT DUE
03,	/10/2024
	OWNER NAME
BUSA BR	UCE
	PARCEL ID
VTNL06	1.
AMOUNT	
DUE	
AMOUNT	0.00
PAID	0.00
Bal	
Due	

<b>4</b> TH	PAYMENT	DUE
05,	/10/2024	
C	WNER NAM	C
BUSA BRU	CE	
	PARCEL II	)
VTNL061.	•	
TRUOMA		
DUE		
TUUOMA		0.00
PAID		0.00
Bal		
Due		









### TOWN OF READSBORO

### PO BOX 187

#### READSBORO VT 05350 clerk@readsborovt.org (802) 423-5405

Turn over to the new owner if you have sold this property.

PARCEL ID BILL DATE TAX YEAR T18X150. 07/18/2023 2023-2024

TAXES UNPAID AFTER THE DUE DATE ARE DELINQUENT. MAXIMUM INTEREST AS ALLOWED BY LAW WILL BE CHARGED IN ADDITION TO A COLLECTORS FEE OF 8%. YOUR COOPERATION IS GREATLY APPRECIATED.

Description: LAND & DWELLING Location: 786 SMITH DRIVE

TAX BILL

BUTLER ROBERT M & GAIL E

22 WAYDALE RD

NANTUCKET MA 02554

SPAN # 513-161-10120 SCL CODE: 161 TOTAL PARCEL ACRES 56.03

FOR INCOME TAX PURPOSES

ASSESSED V	ALUE	NONHOMESTEAD
REAL	243,400	243,400
EXEMPTION		
LAND USE	29,200	29,200
TOTAL TAXABLE VALUE	214,200	214,200
GRAND LIST VALUES	2,142.00	2,142.00

	MUNICIPAL T.	AXES						EL	UCATIO	N TAXE:	S	
TAX RATE NAME	TAX RATE	x GRAND	LIST =	TAXES	TAX	RATE	NAME	TAX	RATE	x GRA	ND LIST =	TAXES
Municipal	1.0189	x2,1	42.00=	2,182.47								
Local Agreement	0.0103	x2,1	42.00=	22.06	NONH	OMESTE.	AD EDU	CATION	1.4391	х	2,142.00=	3,082.55
								erse side for calculation :				
						Payme	nts	TOTA	L EDUC	CATION	TAX	3,082.55
					1	09/	10/202	3 EDUCATIO	N STAT	E PAY	MENT	
								EDUCAT	ION NE	TAX	DUE	
					2	12/	10/202	3	11	AX SU	MMARY	
								М	unici	pal +	Educat	ion
				2,204.53	3	03/	10/202	4	TOTA	L TAX		5,287.08
14	TOTAL MUNI			2,204.33				TOTAL ST	ATE PA	YMENT		
М	UNICIPAL STA				4	05/	10/202	4				
	MUNICIPAL NE	TAX D	UE					TOTAL	NET TA	X DOE		

#### DETACH THE STUBS BELOW AND RETURN WITH YOUR PAYMENT

#### TOWN OF READSBORO **TAX YEAR** 023-2024

		$\overline{}$					
1ST	PAYMENT	DUE					
09/10/2023							
(	OWNER NAM	Œ					
BUTLER R	OBERT M &	GAIL E					
,	PARCEL I	D					
T18X150.							
AMOUNT							
DUE							
TUUOMA		0.00					
PAID		0.00					
Bal							
Due							

## TOWN OF READSBORO

**TAX YEAR** 023-2024

2NE	PAYMENT DUE						
12/10/2023							
	OWNER NAME						
BUTLER	ROBERT M & GAIL E						
	PARCEL ID						
T18X150	).						
AMOUNT							
DUE							
TRUOMA	0.00						
PAID	0.00						
Bal							
Due							

#### TOWN OF READSBORO **TAX YEAR**023-2024

3RI	PAYMENT	DUE					
03/10/2024							
	OWNER NAME						
BUTLER	ROBERT M &	GAIL E					
	PARCEL I	D					
T18X15	T18X150.						
AMOUNT							
DUE							
AMOUNT		0.00					
PAID		0.00					
Bal							
Due							

			_				
<b>4</b> TH	PAYMENT	DUE	_				
05/10/2024							
OWNER NAME							
BUTLER R	OBERT M &	GAIL E					
	PARCEL II	)					
T18X150							
AMOUNT							
DUE							
AMOUNT		0.00					
PAID		0.00					
Bal							
Due			J				







### TOWN OF READSBORO

#### PO BOX 187

### READSBORO VT 05350 clerk@readsborovt.org (802) 423-5405

Turn over to the new owner if you have sold this property.

2,930.11

 PARCEL ID
 BILL DATE
 TAX YEAR

 ALPS010.009
 07/18/2023
 2023-2024

TAXES UNPAID AFTER THE DUE DATE ARE DELINQUENT. MAXIMUM INTEREST AS ALLOWED BY LAW WILL BE CHARGED IN ADDITION TO A COLLECTORS FEE OF 8%. YOUR COOPERATION IS GREATLY APPRECIATED.

HOUSESITE MUNICIPAL TAX

Description: LAND & DWELLING Location: 200 LEBENSDORF LANE

TAX BILL

BYRNE THOMAS P BYRNE SERAH J

200 LEBENSDORF LANE

BOX A14

READSBORO VT 05350

SPAN # 513-161-10698 SCL CODE: 161
TOTAL PARCEL ACRES 2.00
HOUSESITE VALUE 284,700
HOUSESITE EDUCATION TAX 3,768.57

HOUSESITE TAX INFORMATION

HOUSESITE TOTAL TAX 6,698.68

FOR INCOME TAX PURPOSES

ASSESSED VALUE				HOMESTE	AD		Ì
REAL		284,700		284,700			
TOTAL TAXABLE	VALUE	284,700		284,700			
GRAND LIST	VALUES	2,847.00		2,847.00			
	MUNICIPAL T					ION TAXES	
TAX RATE NAME	TAX RATE	x GRAND LIST =	TAXES	TAX RATE NAME	TAX RAT	E x GRAND LIST =	TAXES
Municipal Local Agreement	1.0189 0.0103	x2,847.00= x2,847.00=	2,900.79 29.32			,	3,768.57
					rse side for educ calculation infor		
				Payments	TOTAL EI	UCATION TAX	3,768.57
				1 09/10/2023		TATE PAYMENT NET TAX DUE	
				2 12/10/2023		TAX SUMMARY	
					Muni	cipal + Educati	on
			2 020 11	3 03/10/2024	TO	TAL TAX	6,698.68
TOTAL MUNICIPAL TAX MUNICIPAL STATE PAYMENT			2,930.11		TOTAL STATE	PAYMENT	•
M				4 05/10/2024			
	MUNICIPAL N	ET TAX DUE		l	TOTAL NET	TAX DUE	

#### DETACH THE STUBS BELOW AND RETURN WITH YOUR PAYMENT

# TOWN OF READSBORO TAX YEAR 023-2024

$\overline{}$					
1ST	PAYMENT DUE				
09/	10/2023				
(	OWNER NAME				
BYRNE TH	OMAS P				
	PARCEL ID				
ALPS010.009					
AMOUNT					
DUE					
THUUMA	0.00				
PAID	0:00				
Bal					
Due					

# TOWN OF READSBORO TAX YEAR 023-2024

		$\overline{}$					
2ND	PAYMENT	DUE `					
12/10/2023							
	OWNER NAM	E					
BYRNE 7	THOMAS P						
PARCEL ID							
ALPS010.009							
AMOUNT							
DUE							
TRUOMA		0.00					
PAID		0.00					
Bal							

# TOWN OF READSBORO TAX YEAR023-2024

3RI	PAYMENT DUE					
03/10/2024						
	OWNER NAME					
BYRNE T	HOMAS P					
	PARCEL ID					
ALPS01	ALPS010.009					
AMOUNT						
DUE						
AMOUNT	0.00					
PAID	0.00					
Bal						
Due						

# **TOWN OF READSBORO TAX YEAR** 2023-2024

4TH	PAYMENT	DUE `
05	/10/2024	
	WNER NAM	E
BYRNE TH	OMAS P	
	PARCEL I	D
ALPS010	.009	
AMOUNT		
DUE		
AMOUNT		0.00
PAID		0.00
Bal		
Due		





Due





### TOWN OF READSBORO

#### PO BOX 187

### READSBORO VT 05350 clerk@readsborovt.org (802) 423-5405

Turn over to the new owner if you have sold this property.

BILL DATE	TAX YEAR
07/18/2023	2023-2024
	<b>BILL DATE</b> 07/18/2023

TAXES UNPAID AFTER THE DUE DATE ARE DELINQUENT. MAXIMUM INTEREST AS ALLOWED BY LAW WILL BE CHARGED IN ADDITION TO A COLLECTORS FEE OF 8%. YOUR COOPERATION IS GREATLY APPRECIATED.

Description: LAND & DWELLING

TAX BILL

Location: 336 HEARTWELLVILLE VIEW DR

BYRNE, KEITH, BYRNE FLORENCE WOODRUFF, MARTIN , WOODRUFF CHRISTINA 290 WEST 232ND ST APT 9B

BRONX NY 10463

SCL CODE: 161 SPAN # 513-161-10523 TOTAL PARCEL ACRES 1.00

FOR INCOME TAX PURPOSES

ASSESSED V	ALUE		NONHOMESTEAD
REAL	149,100		149,100
TOTAL TAXABLE VALUE	149,100		149,100
GRAND LIST VALUES	1,491.00		1,491.00
MUNICIPAL	TAXES	I I	DUCATION TAXES

(	MUNICIPAL T	AXES			EDUCATION TAXES						`	
TAX RATE NAME	TAX RATE	x GRAND	LIST =	TAXES	TAX	RATE	NAME	TAX	RATE	x GRAN	D LIST =	TAXES
Municipal	1.0189	x1,4	91.00=	1,519.18								
Local Agreement	0.0103	x1,4	91.00=	15.36	NONH	OMESTE	AD EDU	JCATION	1.4391	x1	,491.00=	2,145.70
						S	ee rev	erse side for	educati	.on		
						ta	x rate	calculation	informat	ion.		
						Payme	nts	TOTA	L EDUC	CATION	TAX	2,145.70
					1	09/	10/202	3 EDUCATIO	N STA	CE PAYN	ÆNT	
								EDUCAT	ION NE	TAX	DUE	
					2	12/	10/202	:3	Д	AX SUN	<b>IMARY</b>	
								M	lunici	pal +	Educat	ion
	MOMBT MINI	CTDAT M	7.V	1,534.54	3	03/	10/202	4	TOTA	L TAX		3,680.24
	TOTAL MUNI			1,004.04				TOTAL ST	ATE PA	AYMENT		
M	UNICIPAL STAT				4	05/	10/202	4				
	MUNICIPAL NE	TAX D	UE					TOTAL	NET T	XX DUE		

#### DETACH THE STUBS BELOW AND RETURN WITH YOUR PAYMENT

#### TOWN OF READSBORO **TAX YEAR** 023-2024

1ST PAYMENT DUE 09/10/2023 OWNER NAME BYRNE, KEITH, BYRNE PARCEL ID ALPS080.012 AMOUNT DUE THUUNA 0.00 PAID Bal Due

# TOWN OF READSBORO

**TAX YEAR** 023-2024

2NE	PAYM	ENT	DUE
12/	10/20	23	
	OWNER	NAM	Œ
BYRNE,	KEITH,	BYR	ΙE
	PARCE	LI	D
ALPS080	0.012		
AMOUNT			
DUE			
TRUOMA			0.00
PAID			<b>0.</b> 00
Bal			
Due			

#### TOWN OF READSBORO **TAX YEAR**023-2024

3RI	PAYMENT	DUE
03.	/10/2024	
	OWNER NA	ME
BYRNE,	KEITH, BYRN	1E
	PARCEL 1	D
ALPS08	0.012	
AMOUNT		
DUE		
AMOUNT		0.00
PAID		0.00
Bal		
Due		

4TH	PAYMENT DUE
05,	/10/2024
C	WNER NAME
BYRNE, K	EITH, BYRNE
	PARCEL ID
ALPS080.	.012
TRUOMA	
DUE	
TUUOMA	0.00
PAID	0.00
Bal	
Due	)









# TOWN OF READSBORO

#### PO BOX 187

#### READSBORO VT 05350 clerk@readsborovt.org (802) 423-5405

Turn over to the new owner if you have sold this property.

PARCEL ID	BILL DATE	TAX YEAR
T26X300.	07/18/2023	2023-2024

TAXES UNPAID AFTER THE DUE DATE ARE DELINQUENT. MAXIMUM INTEREST AS ALLOWED BY LAW WILL BE CHARGED IN ADDITION TO A COLLECTORS FEE OF 8%. YOUR COOPERATION IS GREATLY APPRECIATED.

Description: LAND & DWELLING Location: 470 FREEZING HOLE DR

TAX BILL

CAHILL DARYL 1341 BAILEY HILL ROAD READSBORO VT 05350

HOUSESITE TAX INFORMATION SPAN # 513-161-10206 SCL CODE: 161 7.60 TOTAL PARCEL ACRES HOUSESITE VALUE 198,100 HOUSESITE EDUCATION TAX 2,622.25 HOUSESITE MUNICIPAL TAX 2,038.85 HOUSESITE TOTAL TAX 4,661.10

FOR INCOME TAX PURPOSES

ASSESSEI	VALUE		HOMESTEA	D			
REAL	209,300		209,300				
TOTAL TAXABLE VALUE	209,300		209,300				
GRAND LIST VALUES	2,093.00		2,093.00				
MUNICIP TAX RATE NAME TAX R	AL TAXES ATE x GRAND LIST =	TAXES	TAX RATE NAME	EDUC TAX F	CATION :	FAXES GRAND LIST =	TAXES
-	0189 x2,093.00= 0103 x2,093.00=	2,132.54 21.56	HOMESTEAD EDUCATIO	N 1	.3237	x2,093.00=	2,770.50
				se side for ed alculation in:		n.	
			Payments 1 09/10/2023	TOTAL EDUCATION EDUCATION	STATE		2,770.50
			2 12/10/2023 3 03/10/2024	Mui	_	SUMMARY l + Educati	on
	MUNICIPAL TAX STATE PAYMENT	2,154.10	3 03/10/2024 4 05/10/2024	TOTAL STA		ENT	4,924.60
MUNICIPA	L NET TAX DUE			TOTAL NE	ET TAX	DUE	

#### TOWN OF READSBORO **TAX YEAR** 023-2024

1ST	PAYME	ENT D	UE
09/1	10/202	23	
(	OWNER	NAME	
CAHILL	DARYL		
	PARCE	L ID	
T26X300.			
AMOUNT			
DUE			
TUNOMA			0.00
PAID			0.00
Bal			
Due			

#### TOWN OF READSBORO **TAX YEAR** 023-2024

$\overline{}$	
2NE	PAYMENT DUE
12/	10/2023
	OWNER NAME
CAHILL	DARYL
	PARCEL ID
T26X300	).
AMOUNT	
DUE	
TRUOMA	0.00
PAID	0.00
Bal	
Due	

#### TOWN OF READSBORO **TAX YEAR**023-2024

3RI	PAYMENT DUE
03.	/10/2024
	OWNER NAME
CAHILL	DARYL
	PARCEL ID
T26X30	0.
AMOUNT	
DUE	
TUNOMA	0.00
PAID	0.00
Bal	
Due	

<b>4</b> TH	PAYME	NT	DUE				
05/10/2024							
C	WNER N	AM	E				
CAHILL	DARYL						
	PARCEL	II	)				
T26X300.							
TRUOMA							
DUE							
AMOUNT			0.00				
PAID			0.00				
Bal							
Due							











### TOWN OF READSBORO

#### PO BOX 187

#### READSBORO VT 05350 clerk@readsborovt.org (802) 423-5405

Turn over to the new owner if you have sold this property.

PARCEL ID	BILL DATE	TAX YEAR
T08X600.	07/18/2023	2023-2024

TAXES UNPAID AFTER THE DUE DATE ARE DELINQUENT. MAXIMUM INTEREST AS ALLOWED BY LAW WILL BE CHARGED IN ADDITION TO A COLLECTORS FEE OF 8%. YOUR COOPERATION IS GREATLY APPRECIATED.

Description: LAND & DWELLING Location: 1112 GOLD MINE RD

TAX BILL

SPAN # 513-161-10124 SCL CODE: 161
TOTAL PARCEL ACRES 4.46

CALDWELL JAYNE & PATRICA

BOGIE PATRICIA & CADWELL CHARLES

1708 RIDGE RD

NORTH HAVEN CT 06473

FOR INCOME TAX PURPOSES

	ASSESSED VAL	UE							NONHOMESTEAD	
REAL		160,500							160,500	)
TOTAL TAXABLE	VALUE	160,500							160,500	)
GRAND LIST	VALUES	1,605.00							1,605.00	)
TAX RATE NAME	MUNICIPAL TAX TAX RATE x	KES GRAND LIST =	TAXES	TAX	RATE NAME		EDUCA TAX RA		TAXES GRAND LIST =	TAXES
Municipal Local Agreement	1.0189 0.0103	x1,605.00= x1,605.00=	1,635.31 16.53		HOMESTEAD EDUC	ATION	1.4	1391	x1,605.00=	2,309.76
					See rever					
					Payments	_ T	OTAL E	DUCA	TION TAX	2,309.76
				1	09/10/2023				PAYMENT TAX DUE	
				2	12/10/2023		Varia		X SUMMARY	<del></del>
			1 (51 04	3	03/10/2024			OTAL	al + Education	<u>ਆ</u> 3,961.60
м	TOTAL MUNIC UNICIPAL STATE		1,651.84	4	05/10/2024	TOTAL	STATE	PAY	MENT	
	MUNICIPAL NET			-	03/10/2024	TOT	AL NET	TAX	DUE	

#### DETACH THE STUBS BELOW AND RETURN WITH YOUR PAYMENT

# TOWN OF READSBORO TAX YEAR 023-2024

1ST	PAYMENT DUE
09/1	10/2023
(	OWNER NAME
CALDWELL	JAYNE & PATRICA
1	PARCEL ID
T08X600.	
AMOUNT	
DUE	
TUNOMA	0.00
PAID	0.00
Bal	
Due	,

## TOWN OF READSBORO

**TAX YEAR** 023-2024

_			
2NE	PAYMENT DUE		
12/	10/2023		
	OWNER NAME		
CALDWEI	LL JAYNE & PATRICA		
	PARCEL ID		
T08X600.			
AMOUNT			
DUE			
TRUOMA	0.00		
PAID	0.00		
Bal			
Due			

# TOWN OF READSBORO TAX YEAR023-2024

O3/10/2024

OWNER NAME
CALDWELL JAYNE & PATRICA

PARCEL ID

T08X600.

AMOUNT
DUE

AMOUNT
PAID

Bal
Due

<b>4</b> TH	PAYMENT DUE					
05/10/2024						
OWNER NAME						
CALDWELL	JAYNE & PATRICA					
	PARCEL ID					
T08X600.						
AMOUNT						
DUE						
AMOUNT	0.00					
PAID	0.00					
Bal						
Due						









### TOWN OF READSBORO

#### PO BOX 187

#### READSBORO VT 05350 clerk@readsborovt.org (802) 423-5405

Turn over to the new owner if you have sold this property.

PARCEL ID BILL DATE TAX YEAR T26X420. 07/18/2023 2023-2024

TAXES UNPAID AFTER THE DUE DATE ARE DELINQUENT. MAXIMUM INTEREST AS ALLOWED BY LAW WILL BE CHARGED IN ADDITION TO A COLLECTORS FEE OF 8%. YOUR COOPERATION IS GREATLY APPRECIATED.

Description: LAND & DWELLING Location: 833 FREEZING HOLE DR

TAX BILL

CALNAN RICHARD M & DEBORAH A 833 FREEZING HOLE DR READSBORO VT 05350

HOUSESITE TAX INFORMATION SPAN # 513-161-10129 SCL CODE: 161 10.20 TOTAL PARCEL ACRES HOUSESITE VALUE 193,500 HOUSESITE EDUCATION TAX 2,561.36 HOUSESITE MUNICIPAL TAX 1,991.50 HOUSESITE TOTAL TAX 4,552.86

FOR INCOME TAX PURPOSES

					TON INCOME TAX TONIODED	
	ASSESSED V	ALUE		HOMESTEA	ND	
REAL		207,700		207,700		
TOTAL TAXABLE	E VALUE	207,700	-	207,700		
GRAND LIST	VALUES	2,077.00		2,077.00		
	MUNICIPAL :	TAXES			EDUCATION TAXES	$\overline{}$
TAX RATE NAME	TAX RATE	x GRAND LIST =	TAXES	TAX RATE NAME	TAX RATE x GRAND LIST =	TAXES
Municipal Local Agreement	1.0189 0.0103	•	2,116.25 21.39	HOMESTEAD EDUCATION	ON 1.3237 x2,077.00=	2,749.32
					se side for education calculation information.	
				Payments	TOTAL EDUCATION TAX	2,749.32
				1 09/10/2023	EDUCATION STATE PAYMENT	
				03,10,2020	EDUCATION NET TAX DUE	
				2 12/10/2023	TAX SUMMARY	
					Municipal + Education	ara
				3 03/10/2024	TOTAL TAX	4,886.96
	TOTAL MUN	ICIPAL TAX	2,137.64			4,000.90
ı	MUNICIPAL STA	TE PAYMENT		4 05/10/2024	TOTAL STATE PAYMENT	
	MUNICIPAL N	ET TAX DUE			TOTAL NET TAX DUE	
	DE	יייארא ייוד פייוודפ	BELOW AND	DETIDN WITH VA	IID DAVMENT	

#### TOWN OF READSBORO **TAX YEAR** 023-2024

$\overline{}$	
1ST_	PAYMENT DUE
09/2	10/2023
(	OWNER NAME
CALNAN R	ICHARD M &
:	PARCEL ID
r26X420.	
AMOUNT	
DUE	
TUUOMA	0.00
PAID	0.00
Bal	
Due	

#### TOWN OF READSBORO **TAX YEAR** 023-2024

2NE	PAYMENT	DUE		
12/	10/2023			
	OWNER NAM	Œ		
CALNAN	RICHARD M	&		
	PARCEL I	D		
T26X420.				
AMOUNT				
DUE				
TRUOMA		0.00		
PAID		0.00		
Bal				
Due				

#### TOWN OF READSBORO **TAX YEAR**023-2024

(3RI	PAYMENT DUE
03,	/10/2024
	OWNER NAME
CALNAN	RICHARD M &
	PARCEL ID
T26X42	0.
AMOUNT	
DUE	
AMOUNT	0.00
PAID	0.00
Bal	
Due	

4TH	PAYM	ΕN	T l	DUE `		
05,	05/10/2024					
C	OWNER NAME					
CALNAN R	ICHARD	М	&			
	PARCE	L	ID			
T26X420.						
AMOUNT						
DUE						
AMOUNT				0.00		
PAID				0.00		
Bal						
Due						









### TOWN OF READSBORO

#### PO BOX 187

#### READSBORO VT 05350 clerk@readsborovt.org (802) 423-5405

Turn over to the new owner if you have sold this property.

PARCEL ID BILL DATE TAX YEAR T23X430.5 07/18/2023 2023-2024

TAXES UNPAID AFTER THE DUE DATE ARE DELINQUENT. MAXIMUM INTEREST AS ALLOWED BY LAW WILL BE CHARGED IN ADDITION TO A COLLECTORS FEE OF 8%. YOUR COOPERATION IS GREATLY APPRECIATED.

Description: LAND & DWELLING Location: 940 KING HILL RD

TAX BILL

CAMPBELL JEFFREY 940 KING HILL RD READSBORO VT 05350

HOUSESITE TAX INFORMATION SPAN # 513-161-10131 SCL CODE: 161 TOTAL PARCEL ACRES 28.97 HOUSESITE VALUE 231,500 HOUSESITE EDUCATION TAX 3,064.37 HOUSESITE MUNICIPAL TAX 2,382.60 HOUSESITE TOTAL TAX 5,446.97

					FOR INCOME	TAX PURPOSES	
	ASSESSED V	ALUE		HOMESTEAD			
REAL		287,300		287,300			
EXEMPTION							
LAND USE		50,500		50,500			
TOTAL TAXABLE	VALUE	236,800		236,800			
GRAND LIST	VALUES	2,368.00		2,368.00			
	MUNICIPAL	TAXES			EDUCATIO	N TAXES	
TAX RATE NAME	TAX RATE	x GRAND LIST =	TAXES	TAX RATE NAME	TAX RATE	x GRAND LIST =	TAXES
Municipal Local Agreement	1.0189 0.0103	•	2,412.73 24.39	HOMESTEAD EDUCATION	1.3237	x2,368.00=	3,134.52

(	MUNICIPAL TAX	ES				EDUCATION TAXES
TAX RATE NAME	TAX RATE x	GRAND LIST =	TAXES	TAX	RATE NAME	TAX RATE x GRAND LIST = TAXES
Municipal Local Agreement	1.0189 0.0103	x2,368.00= x2,368.00=	2,412.73 24.39		STEAD EDUCATIO	N 1.3237 x2,368.00= 3,134.52
						se side for education alculation information.
					Payments	TOTAL EDUCATION TAX 3,134.52
				1	09/10/2023	EDUCATION STATE PAYMENT
						EDUCATION NET TAX DUE
				2	12/10/2023	TAX SUMMARY
						Municipal + Education
	MOMBI MINITO	TD3T M3V	2,437.12	3	03/10/2024	TOTAL TAX 5,571.64
M	TOTAL MUNIC UNICIPAL STATE		2,437.12	_		TOTAL STATE PAYMENT
M	MUNICIPAL STATE			4	05/10/2024	TOTAL NET TAX DUE
	MONICIPAL NEI	IAA DUE				101111 1121 202

#### DETACH THE STUBS BELOW AND RETURN WITH YOUR PAYMENT

#### TOWN OF READSBORO **TAX YEAR** 023-2024

1ST	PAYMENT	DUE
09/1	L0/2023	
(	OWNER NAM	Œ
CAMPBELL	JEFFREY	
1	PARCEL II	)
T23X430.	5	
AMOUNT		
DUE		
TUONA		0.00
PAID		0.00
Bal		
Due		

#### TOWN OF READSBORO TAX YEAR 023-2024

0375				
2NL	PAYMENT DUE			
12/10/2023				
	OWNER NAME			
CAMPBELL JEFFREY				
	PARCEL ID			
T23X430.5				
AMOUNT				
DUE				
TRUOMA	0.00			
PAID	0.00			
Bal				
Due				

#### TOWN OF READSBORO **TAX YEAR**023-2024

0
, 0

<b>4</b> TH	PAYMENT	DUE
05,	/10/2024	
C	WNER NAM	Œ
CAMPBELL	JEFFREY	
	PARCEL I	D
T23X430.	. 5	
AMOUNT		
DUE		
AMOUNT		0.00
PAID		0.00
Bal		
Due		









### TOWN OF READSBORO

#### PO BOX 187

#### READSBORO VT 05350 clerk@readsborovt.org (802) 423-5405

Turn over to the new owner if you have sold this property.

PARCEL ID	BILL DATE	TAX YEAR
T23X750.	07/18/2023	2023-2024

TAXES UNPAID AFTER THE DUE DATE ARE DELINQUENT. MAXIMUM INTEREST AS ALLOWED BY LAW WILL BE CHARGED IN ADDITION TO A COLLECTORS FEE OF 8%. YOUR COOPERATION IS GREATLY APPRECIATED.

Description: LAND & DWELLING Location: 1536 KING HILL RD

TAX BILL

 SPAN # 513-161-10132
 SCL CODE: 161

 TOTAL PARCEL ACRES
 3.50

CAMPBELL JOHN & DEIRDRE 64 OAKMAN ST TURNERS FALLS MA 01376

FOR INCOME TAX PURPOSES

ASSESSED V	ALUE	NONHOMESTEAD
REAL	110,800	110,800
TOTAL TAXABLE VALUE	110,800	110,800
GRAND LIST VALUES	1,108.00	1,108.00

=															
(	MUNICIPAL T	AXES							ED	UCATIO	N T	AXES			
TAX RATE NAME	TAX RATE	x GRAND	LIST =	TAXES	TAX	RATE	NAME		TAX	RATE	x	GRAND	LIST	=	TAXES
Municipal Local Agreement	1.0189 0.0103		08.00= 08.00=	1,128.91 11.41	NONH	OMESTE	AD EDUC	CATION		1.4391		x1,	108.00	=	1,594.5
								rse side calculat							
						Payme	ents	;	TOTA:	L EDU	CAT	ON 1	<b>TAX</b>		1,594.52
					1	09/	10/2023			N STA ION N					
					2	12/	10/2023		М				MARY Educa	tio	1
	TOTAL MUN	ICIPAL T	'AX	1,140.32	3	03/	10/2024	:		TOT	-				2,734.84
MU	NICIPAL STA	TE PAYME	NT		4	05/	10/2024	TOTA	L ST	ATE P	AYMI	ENT			
	MUNICIPAL NE	ET TAX D	UE			337	10,202		TAL 1	NET T	AX I	DUE			

#### DETACH THE STUBS BELOW AND RETURN WITH YOUR PAYMENT

# TOWN OF READSBORO TAX YEAR 023-2024

1ST PAYMENT DUE

09/10/2023

0WNER NAME

CAMPBELL JOHN & DEIRDRE

CAMPBELL JOHN

T23X750.	
AMOUNT	
DUE	
AMOUNT	0.00
PAID	0.00
Bal	
Due	

PARCEL ID

# TOWN OF READSBORO TAX YEAR 023-2024

2NE	PAYM	EΝ	T DUE					
12/10/2023								
	OWNER	N2	AME					
CAMPBE1	LL JOHN	. 3	DEIRDRE					
	PARCI	CL.	ID					
T23X750	).							
AMOUNT								
DUE								
AMOUNT			0.00					
PAID			0.00					
Bal			•	_				
Due				J				

# TOWN OF READSBORO TAX YEAR023-2024

( 3RI	PAYMENT DUE
03,	/10/2024
	OWNER NAME
CAMPBEL	L JOHN & DEIRDRE
	PARCEL ID
T23X75	0.
AMOUNT	
DUE	
AMOUNT	0.00
PAID	0.00
Bal	
Due	

# TOWN OF READSBORO TAX YEAR 2023-2024

<b>4</b> TH	PAYMENT DUE
05,	/10/2024
C	WNER NAME
CAMPBELL	JOHN & DEIRDRE
	PARCEL ID
T23X750.	,
AMOUNT	
DUE	
AMOUNT	0.00
PAID	0.00
Bal	
Due	









# TOWN OF READSBORO

#### PO BOX 187

#### READSBORO VT 05350 clerk@readsborovt.org (802) 423-5405

Turn over to the new owner if you have sold this property.

PARCEL ID	BILL DATE	TAX YEAR
ALPS070.051	07/18/2023	2023-2024

TAXES UNPAID AFTER THE DUE DATE ARE DELINQUENT. MAXIMUM INTEREST AS ALLOWED BY LAW WILL BE CHARGED IN ADDITION TO A COLLECTORS FEE OF 8%. YOUR COOPERATION IS GREATLY APPRECIATED.

Description: LAND

Location: VT ROUTE 100

TAX BILL

CAMPBELL MARY & JEFF

2 SWIM CLUB RD

STONEY POINT NY 10980

 SPAN # 513-161-10133
 SCL CODE: 161

 TOTAL PARCEL ACRES
 1.20

FOR INCOME TAX PURPOSES

ASSESSED V	/AT.ITE	NONHOMESTEAD
ASSESSED V	ALVE	
REAL	12,400	12,400
TOTAL TAXABLE VALUE	12,400	12,400
CDAND I TOM MATUEC	124.00	124.00
GRAND LIST VALUES		121.00

GRAND LIST	VALUES	124.00			124.00	
	MUNICIPAL T	AXES			EDUCATION TAXES	
TAX RATE NAME	TAX RATE	x GRAND LIST =	TAXES	TAX RATE NAME	TAX RATE x GRAND LIST =	TAXES
Municipal	1.0189	x124.00=	126.31			
Local Agreement	0.0103	x124.00 =	1.28	NONHOMESTEAD EDUCA	TION 1.4391 x124.00=	178.45
					se side for education alculation information.	
				Payments	TOTAL EDUCATION TAX	178.45
				1 09/10/2023	EDUCATION STATE PAYMENT EDUCATION NET TAX DUE	
				2 12/10/2023	TAX SUMMARY	
					Municipal + Education	
	TOTAL MIIN	ICIPAL TAX	127.59	3 03/10/2024	TOTAL TAX	306.04
м	UNICIPAL STA			4 05/10/2024	TOTAL STATE PAYMENT	
	MUNICIPAL NE			- 05/10/2024	TOTAL NET TAX DUE	

#### DETACH THE STUBS BELOW AND RETURN WITH YOUR PAYMENT

# TOWN OF READSBORO TAX YEAR 023-2024

1ST	PAYMENT DUE
09/1	10/2023
(	WNER NAME
CAMPBELL	MARY & JEFF
1	PARCEL ID
ALPS070.	051
AMOUNT	
DUE	
AMOUNT	0.00
PAID	<b>0.00</b>
Bal	
Due	

# TOWN OF READSBORO TAX YEAR 023-2024

2ND PAYMENT DUE
12/10/2023
OWNER NAME

	PARCEL	ID	
ALPS07	0.051		
AMOUNT DUE			
AMOUNT PAID			0.00
Bal			

CAMPBELL MARY & JEFF

# TOWN OF READSBORO TAX YEAR023-2024

3RI	PAYMENT DUE
03	/10/2024
	OWNER NAME
CAMPBEL	L MARY & JEFF
	PARCEL ID
ALPS07	0.051
AMOUNT	
DUE	
AMOUNT	0.00
PAID	0.00
Bal	
Due	_
-	

# TOWN OF READSBORO TAX YEAR 2023-2024

<b>4</b> TH	PAYMENT DUE
05	/10/2024
0	WNER NAME
CAMPBELL	MARY & JEFF
	PARCEL ID
ALPS070	.051
AMOUNT	
DUE	
AMOUNT	0.00
PAID	0.00
Bal	
Due	





Due





### TOWN OF READSBORO

### PO BOX 187

#### READSBORO VT 05350 clerk@readsborovt.org (802) 423-5405

Turn over to the new owner if you have sold this property.

PARCEL ID BILL DATE TAX YEAR ALPS010.062 07/18/2023 2023-2024

TAXES UNPAID AFTER THE DUE DATE ARE DELINQUENT. MAXIMUM INTEREST AS ALLOWED BY LAW WILL BE CHARGED IN ADDITION TO A COLLECTORS FEE OF 8%. YOUR COOPERATION IS GREATLY APPRECIATED.

Description: LAND

Location: ALPENDORF AVE

TAX BILL

CAMPBELL WILLIAM 815 COTUIT RD MASHPEE MA 02649 SPAN # 513-161-10134 SCL CODE: 161 TOTAL PARCEL ACRES 1.10

FOR INCOME TAX PURPOSES

ASSESSED VALUE NONHOMESTEAD	
REAL 9,800 9,800	
TOTAL TAXABLE VALUE 9,800 9,800	
GRAND LIST VALUES 98.00 98.00	
MUNICIPAL TAXES  TAX RATE NAME  TAX RATE × GRAND LIST = TAXES TAX RATE NAME  TAX RATE × GRAND LIST =	TAXES
Municipal 1.0189 x98.00= 99.84 Local Agreement 0.0103 x98.00= 1.01 NONHOMESTEAD EDUCATION 1.4391 x98.00= See reverse side for education	141.03
Payments  1 09/10/2023  TOTAL EDUCATION TAX EDUCATION STATE PAYMENT EDUCATION NET TAX DUE	141.03
2 12/10/2023 TAX SUMMARY  Municipal + Education	
TOTAL MUNICIPAL TAX 100.85  MUNICIPAL STATE PAYMENT  MUNICIPAL NET TAX DUE  3 03/10/2024  TOTAL TAX  TOTAL STATE PAYMENT  TOTAL NET TAX DUE	241.88

#### DETACH THE STUBS BELOW AND RETURN WITH YOUR PAYMENT

#### TOWN OF READSBORO **TAX YEAR** 023-2024

MUNICIPAL NET TAX DUE

$\overline{}$		$\overline{}$
1ST_	PAYMENT	DUE
09/1	10/2023	
(	OWNER NAM	Œ
CAMPBELL	WILLIAM	
1	PARCEL II	)
ALPS010.	062	
AMOUNT		
DUE		
TRUOMA		0.00
PAID		0.00
Bal		
Due		

## TOWN OF READSBORO

**TAX YEAR** 023-2024

2ND	PAYMENT	DUE
12/	10/2023	
	OWNER NAM	Œ
CAMPBEI	LL WILLIAM	
	PARCEL II	D
ALPS010	0.062	
AMOUNT		
DUE		
TRUOMA		0.00
PAID		
Bal		
Due		

#### TOWN OF READSBORO TAX YEAR023-2024

3RI	PAYMENT DUE
03,	/10/2024
	OWNER NAME
CAMPBEL	L WILLIAM
	PARCEL ID
ALPS01	0.062
AMOUNT	
DUE	
AMOUNT	0.00
PAID	0.00
Bal	
Due	

4TH	PAYMENT	DUE `				
05/10/2024						
	WNER NAM	E				
CAMPBELL	WILLIAM					
	PARCEL I	D				
ALPS010	.062					
TRUOMA						
DUE						
AMOUNT		0.00				
PAID		0.00				
Bal		•				
Due						











### TOWN OF READSBORO

#### PO BOX 187

#### READSBORO VT 05350 clerk@readsborovt.org (802) 423-5405

Turn over to the new owner if you have sold this property.

PARCEL ID BILL DATE TAX YEAR T01X790. 07/18/2023 2023-2024

TAXES UNPAID AFTER THE DUE DATE ARE DELINQUENT. MAXIMUM INTEREST AS ALLOWED BY LAW WILL BE CHARGED IN ADDITION TO A COLLECTORS FEE OF 8%. YOUR COOPERATION IS GREATLY APPRECIATED.

Description: LAND & DWELLING Location: 1955 VT ROUTE 100

TAX BILL

CANDILORO FRANK P 1955 VT RT 100 READSBORO VT 05350

HOUSESITE TAX INFORMATION SPAN # 513-161-10135 SCL CODE: 161 TOTAL PARCEL ACRES 0.50 HOUSESITE VALUE 151,100 HOUSESITE EDUCATION TAX 2,000.11 HOUSESITE MUNICIPAL TAX 1,555.12 HOUSESITE TOTAL TAX 3,555.23

FOR INCOME TAX PURPOSES

ASSESSED	VALUE	HOMESTEAD	
REAL	151,100	151,100	
EXEMPTION			
VETERANS	40,000	40,000	
TOTAL TAXABLE VALUE	111,100	111,100	
GRAND LIST VALUES	1,111.00	1,111.00	

MUNICIPAL TAXES								EDU	JCATIO	I TAXES	3	
TAX RATE NAME	TAX RATE	x GRAND	LIST =	TAXES	TAX	RATE	NAME	TAX	RATE	x GRAI	ND LIST =	TAXES
Municipal Local Agreement	1.0189 0.0103		11.00= 11.00=	1,131.97 11.44		STEAD	EDUCAT	CION	1.3237	x	1,111.00=	1,470.63
								erse side for e calculation in				
					-	Payme	nts	TOTAL	EDUC	ATION	TAX	1,470.63
					1		10/202	EDUCATION EDUCATI				
					2	12/	10/202				MMARY Educati	on
	TOTAL MUNI	CIPAL T	AX	1,143.41	3	03/	10/202			L TAX	Huucacı	2,614.04
м	UNICIPAL STA	TE PAYME	NT		4	05/	10/202	TOTAL STA	ATE PA	YMENT		
	MUNICIPAL NE	TAX D	UE			, , ,	.,	TOTAL N	ET TA	X DUE		

#### DETACH THE STUBS BELOW AND RETURN WITH YOUR PAYMENT

#### TOWN OF READSBORO **TAX YEAR** 023-2024

1ST	PAYMEN	Т	DUE
09/1	10/2023		
	OWNER N	ΆM	E
CANDILOR	O FRANK	Р	
	PARCEL	II	)
T01X790.			
AMOUNT			
DUE			
THUOMA			0.00
PAID			0.00
Bal			
Due			

#### TOWN OF READSBORO **TAX YEAR** 023-2024

PAYMENT DUE
10/2023
OWNER NAME
DRO FRANK P
PARCEL ID
).
0.00
0.00

#### TOWN OF READSBORO **TAX YEAR**023-2024

3RI	D PAYMENT DUI	<u> </u>
03,	/10/2024	
	OWNER NAME	
CANDILO	RO FRANK P	
	PARCEL ID	
T01X79	0.	
AMOUNT		
DUE		
AMOUNT	0	0.0
PAID	0.	00
Bal		
Due		

<b>4</b> TH	PAYME	NT DUE						
05.	05/10/2024							
C	OWNER N	AME						
CANDILOR	O FRANK	P						
	PARCEL	ID						
T01X790.								
AMOUNT								
DUE								
AMOUNT		0.00						
PAID		0.00						
Bal								
Due								











### TOWN OF READSBORO

### PO BOX 187

#### READSBORO VT 05350 clerk@readsborovt.org (802) 423-5405

Turn over to the new owner if you have sold this property.

PARCEL ID	BILL DATE	TAX YEAR
T29X500.	07/18/2023	2023-2024

TAXES UNPAID AFTER THE DUE DATE ARE DELINQUENT. MAXIMUM INTEREST AS ALLOWED BY LAW WILL BE CHARGED IN ADDITION TO A COLLECTORS FEE OF 8%. YOUR COOPERATION IS GREATLY APPRECIATED.

Description: LAND

Location: 1276 BAILEY HILL RD

TAX BILL

CANDILORO, FRANK P. 1955 VT, RTE. 100 READSBORO VT 05350 

 SPAN # 513-161-10103
 SCL CODE: 161

 TOTAL PARCEL ACRES
 21.87

FOR INCOME TAX PURPOSES

ASSESSED V	ALUE	NONHOMESTEAD
REAL	155,300	155,300
TOTAL TAXABLE VALUE	155,300	155,300
GRAND LIST VALUES	1,553.00	1,553.00
MIINTCTPAT.	TAXES	EDUCATION TAXES

	MUNICIPAL T	AVEC						চা	UCATIO	NT TO VE	3	
TAX RATE NAME	TAX RATE	x GRAND	LIST =	TAXES	TAX	RATE	NAME		RATE		ND LIST	= TAXES
Municipal Local Agreement	1.0189 0.0103		53.00= 53.00=	1,582.32 16.00		OMESTE	AD EDU	JCATION	1.4391	x1	1,553.00=	2,234.92
								erse side for calculation				
						Payme	nts	TOTA	L EDUC	CATION	TAX	2,234.92
					1	09/	10/202	EDUCATION EDUCAT				
					2	12/	10/202	23	Т	AX SU	MMARY	
					_				unici	pal +	Educa	tion
	TOTAL MUNI	CIPAL T	AX	1,598.32	3	03/	10/202	2.4	TOTA	L TAX		3,833.24
м	UNICIPAL STAT				4	05/	10/202	TOTAL ST	TATE PA	AYMENT		
	MUNICIPAL NE	TAX D	UE					TOTAL	NET T	X DUE		

#### DETACH THE STUBS BELOW AND RETURN WITH YOUR PAYMENT

# TOWN OF READSBORO TAX YEAR 023-2024

1ST	PAYMENT DUE				
09/	10/2023				
(	OWNER NAME				
CANDILOR	O, FRANK P.				
	PARCEL ID				
T29X500.	T29X500.				
AMOUNT					
DUE					
TUNOMA	0.00				
PAID	0.00				
Bal					
Due	)				

# TOWN OF READSBORO TAX YEAR 023-2024

2NE	PAYMENT DUE
12/	10/2023
	OWNER NAME
CANDILO	DRO, FRANK P.
	PARCEL ID
T29X500	).
AMOUNT	
DUE	
AMOUNT	0.00
PAID	0.00
Bal	_
Due	

# TOWN OF READSBORO TAX YEAR023-2024

217	) P.	AYMI	EN	Т	Dţ	JE	
03,	/10	/202	24				
	OW	NER	N	AM.	E		
CANDILO	RO,	FRAN	ΙK	Ρ.			
	PA	RCE	L	II	D		
T29X50	0.						
AMOUNT							
DUE							
TRUOMA					Λ	. 0	$\cap$
PAID					0	• 0	0
Bal							
Due							

# TOWN OF READSBORO TAX YEAR 2023-2024

<b>4</b> TH	E	PAYN	ÆN	T	DUE
05,	/1	0/2	02	4	
C	W	NER	NZ	M	<u>.</u>
CANDILOR	Ο,	FRA	NK	Р.	
	P <i>I</i>	ARCE	EL	II	)
T29X500.					
TRUOMA					
DUE					
AMOUNT					0.00
PAID					0.00
Bal					
Due					









### TOWN OF READSBORO

### PO BOX 187

### READSBORO VT 05350 clerk@readsborovt.org (802) 423-5405

Turn over to the new owner if you have sold this property.

PARCEL ID	BILL DATE	TAX YEAR
ALPS020.224	07/18/2023	2023-2024

TAXES UNPAID AFTER THE DUE DATE ARE DELINQUENT. MAXIMUM INTEREST AS ALLOWED BY LAW WILL BE CHARGED IN ADDITION TO A COLLECTORS FEE OF 8%. YOUR COOPERATION IS GREATLY APPRECIATED.

Description: LAND & DWELLING Location: 470 ALPENWALD LANE

TAX BILL

CARBONARO DAVID
CARBONARO JENNIFER
57 OAKWOOD DRIVE
OXFORD VT 06478

 SPAN # 513-161-10163
 SCL CODE: 161

 TOTAL PARCEL ACRES
 2.80

FOR INCOME TAX PURPOSES

ASSESSED V	/ALUE	NONHOMESTEAD
REAL	121,600	121,600
TOTAL TAXABLE VALUE	121,600	121,600
GRAND LIST VALUES	1,216.00	1,216.00

	MUNICIPAL T	AXES						EDUCATION TAXES
TAX RATE NAME	TAX RATE	x GRAND	LIST =	TAXES	TAX	RATE	NAME	TAX RATE $\times$ GRAND LIST = TAXES
Municipal	1.0189	x1,2	16.00=	1,238.97				
Local Agreement	0.0103	x1,2	16.00=	12.52	NONH	OMESTE.	AD EDU	UCATION 1.4391 x1,216.00= 1,749.95
								verse side for education e calculation information.
						Payme	nts	TOTAL EDUCATION TAX 1,749.95
					1	09/	10/202	EDUCATION STATE PAYMENT
								EDUCATION NET TAX DUE
					2	12/	10/202	TAX SUMMARY
								Municipal + Education
	MOMBIT MINI	CIDAL E	13.0	1,251.49	3	03/	10/202	TOTAL TAX 3,001.44
	TOTAL MUNI			1,231.49				TOTAL STATE PAYMENT
М	UNICIPAL STAT				4	05/	10/202	24
	MUNICIPAL NE	T TAX D	UE					TOTAL NET TAX DUE

#### DETACH THE STUBS BELOW AND RETURN WITH YOUR PAYMENT

# TOWN OF READSBORO TAX YEAR 023-2024

1ST PAYMENT DUE

09/10/2023

OWNER NAME

CARBONARO DAVID

PARCEL ID

ALPS020.224

AMOUNT
DUE

AMOUNT
PAID

Bal
Due

# TOWN OF READSBORO TAX YEAR 023-2024

2NE	PAYMENT	DUE		
12/	10/2023			
	OWNER NAM	Œ		
CARBONA	ARO DAVID			
	PARCEL II	D		
ALPS020	ALPS020.224			
AMOUNT				
DUE				
TRUOMA		0.00		
PAID				
Bal				
Due				

# TOWN OF READSBORO TAX YEAR023-2024

(3RI	PAYMENT DUE
03.	/10/2024
	OWNER NAME
CARBONA	RO DAVID
	PARCEL ID
ALPS02	0.224
AMOUNT	
DUE	
AMOUNT	0.00
PAID	0.00
Bal	
Due	

<b>4</b> TH	PAYMENT	DUE
05,	/10/2024	
C	WNER NAM	Æ
CARBONAR	O DAVID	
	PARCEL 1	D
ALPS020.	.224	
AMOUNT		
DUE		
AMOUNT		0.00
PAID		0.00
Bal		
Due		









### TOWN OF READSBORO

#### PO BOX 187

#### READSBORO VT 05350 clerk@readsborovt.org (802) 423-5405

Turn over to the new owner if you have sold this property.

BILL DATE | TAX YEAR PARCEL ID ALPS010.072 07/18/2023 2023-2024

TAXES UNPAID AFTER THE DUE DATE ARE DELINQUENT. MAXIMUM INTEREST AS ALLOWED BY LAW WILL BE CHARGED IN ADDITION TO A COLLECTORS FEE OF 8%. YOUR COOPERATION IS GREATLY APPRECIATED.

Description: LAND & DWELLING Location: 134 BERGWELT LANE

TAX BILL

CARDINAL, PETER CARDINAL TERRY 134 BERGWELT LANE READSBORO VT 05350

HOUSESITE TAX INFORMATION SPAN # 513-161-10474 SCL CODE: 161 5.10 TOTAL PARCEL ACRES HOUSESITE VALUE 121,400 HOUSESITE EDUCATION TAX 1,606.97 HOUSESITE MUNICIPAL TAX 1,249.45 HOUSESITE TOTAL TAX 2,856.42

FOR INCOME TAX PURPOSES

	ASSESSED VA	LUE		HOMESTEA	D			
REAL		128,400		128,400				
TOTAL TAXABLE	VALUE	128,400		128,400				
GRAND LIST	VALUES	1,284.00		1,284.00				
TAX RATE NAME	MUNICIPAL TAX RATE	XXES x GRAND LIST =	TAXES	TAX RATE NAME	EDU TAX	CATION RATE 2	TAXES  K GRAND LIST =	TAXES
Municipal Local Agreement	1.0189 0.0103	x1,284.00= x1,284.00=	1,308.26 13.23	HOMESTEAD EDUCATION	DN 1	.3237	x1,284.00=	1,699.63
					se side for e alculation in			
				Payments	TOTAL	EDUCA	TION TAX	1,699.63
				1 09/10/2023	EDUCATION EDUCATI		PAYMENT TAX DUE	
				2 12/10/2023	Mu		X SUMMARY al + Educati	on
	TOTAL MUNI	CIDAI MAY	1,321.49	3 03/10/2024		TOTAL		3,021.12
м	JNICIPAL STAT		1,321.43	4 05/10/2024	TOTAL STA	TE PAY	MENT	
	MUNICIPAL NE			03/10/2024	TOTAL N	ET TAX	DUE	
	DE	יארט שטי פייוופכ ו	BELOW AND	PETTION WITH VO	ID DAVMENT			

TOWN OF READSBORO **TAX YEAR** 023-2024

1ST	PAYMENT I	OUE
09/1	10/2023	
(	OWNER NAME	2
CARDINAL	, PETER	
	PARCEL ID	
ALPS010.	072	
AMOUNT		
DUE		
AMOUNT		0.00
PAID		0.00
Bal		
Due		

TOWN OF READSBORO **TAX YEAR** 023-2024

2ND PAYMENT DUE 12/10/2023 OWNER NAME CARDINAL, PETER PARCEL ID ALPS010.072 AMOUNT DUE TRUOMA 0.00 PAID Bal Due

TOWN OF READSBORO **TAX YEAR**023-2024

3RD PAYMENT DUE 03/10/2024 OWNER NAME CARDINAL, PETER PARCEL ID ALPS010.072 AMOUNT DUE AMOUNT 0.00 PAID Bal Due

4TH	I	PAYME	NT	DUE	
05	/1	10/202	24		
C	ΟW	NER N	AM	E	
CARDINAL	٠,	PETER			
	P	ARCEL	II	)	
ALPS010	.0	72			
AMOUNT					
DUE					
AMOUNT				0.00	١
PAID				0.00	
Bal					
Due					









### TOWN OF READSBORO

#### PO BOX 187

#### READSBORO VT 05350 clerk@readsborovt.org (802) 423-5405

Turn over to the new owner if you have sold this property.

 PARCEL ID
 BILL DATE
 TAX YEAR

 T30X610.
 07/18/2023
 2023-2024

TAXES UNPAID AFTER THE DUE DATE ARE DELINQUENT. MAXIMUM INTEREST AS ALLOWED BY LAW WILL BE CHARGED IN ADDITION TO A COLLECTORS FEE OF 8%. YOUR COOPERATION IS GREATLY APPRECIATED.

Description: LAND & DWELLING Location: 1693 BRANCH HILL RD

TAX BILL

CAREW ANNELISE H. P.O.BOX 218

READSBORO VT 05350

HOUSESITE TAX INFORMATION
SPAN # 513-161-10397 SCL CODE: 161

TOTAL PARCEL ACRES 4.50
HOUSESITE VALUE 275,400
HOUSESITE EDUCATION TAX 3,645.47
HOUSESITE MUNICIPAL TAX 2,834.42
HOUSESITE TOTAL TAX 6,479.89

FOR INCOME TAX PURPOSES

	ASSESSED VAL	UE		HOMESTEA	D	
REAL		278,500		278,500		
TOTAL TAXABLE	VALUE	278,500		278,500		
GRAND LIST	VALUES	2,785.00		2,785.00		
TAX RATE NAME	MUNICIPAL TAX TAX RATE >	KES GRAND LIST =	TAXES	TAX RATE NAME	EDUCATION TAXES TAX RATE x GRAND LIST =	TAXES
Municipal 1.0189 Local Agreement 0.0103		x2,785.00= x2,785.00=	2,837.61 28.69	See rever	2N 1.3237 x2,785.00=  The set of	3,686.50
				Payments 1 09/10/2023 2 12/10/2023	TOTAL EDUCATION TAX EDUCATION STATE PAYMENT EDUCATION NET TAX DUE TAX SUMMARY	3,686.50
	TOTAL MUNIC	TPAI. TAY	2,866.30	3 03/10/2024	Municipal + Educati TOTAL TAX	on 6,552.80
М	UNICIPAL STATE MUNICIPAL NET	PAYMENT	2,000.00	4 05/10/2024	TOTAL STATE PAYMENT TOTAL NET TAX DUE	

#### DETACH THE STUBS BELOW AND RETURN WITH YOUR PAYMENT

TOWN OF READSBORO
TAX YEAR 023-2024

<b>1ST</b>	PAYMENT	DUE
09/	10/2023	
(	OWNER NAM	ME
CAREW A	NNELISE H.	
	PARCEL I	D
т30х610.		
AMOUNT		
DUE		
TUUOMA		1.00
PAID		
Bal		
Due		,

TOWN OF READSBORO
TAX YEAR 023-2024

2NE	PAYMENT	DUE
12/	10/2023	
	OWNER NA	ME
CAREW	ANNELISE H	Ι.
	PARCEL I	:D
T30X610	).	
AMOUNT		
DUE		
AMOUNT		0.00
PAID		
Bal		
Due		)

TOWN OF READSBORO
TAX YEAR023-2024

3RI	PAYMENT DUE
03,	/10/2024
	OWNER NAME
CAREW	ANNELISE H.
	PARCEL ID
T30X61	0.
AMOUNT	
DUE	
AMOUNT	0.00
PAID	0.00
Bal	
Due	
Due	

4TH	PAYMENT	DUE \
05	/10/2024	
	WNER NAM	C
CAREW A	NNELISE H.	
	PARCEL II	)
T30X610		
AMOUNT		
DUE		
AMOUNT		0.00
PAID		0.00
Bal		
Due		
	•	











### TOWN OF READSBORO

### PO BOX 187

#### READSBORO VT 05350 clerk@readsborovt.org (802) 423-5405

Turn over to the new owner if you have sold this property.

PARCEL ID	BILL DATE	TAX YEAR
ALPS010.056	07/18/2023	2023-2024

TAXES UNPAID AFTER THE DUE DATE ARE DELINQUENT. MAXIMUM INTEREST AS ALLOWED BY LAW WILL BE CHARGED IN ADDITION TO A COLLECTORS FEE OF 8%. YOUR COOPERATION IS GREATLY APPRECIATED.

Description: LAND

Location: ALPENDORF AVE

TAX BILL

CARLSON DANIEL & DAWN 114 SHORE FRONT MILFORD CT 06460 
 SPAN # 513-161-10137
 SCL CODE: 161

 TOTAL PARCEL ACRES
 1.10

FOR INCOME TAX PURPOSES

JE	NONHOMESTEAD
12,200	12,200
12,200	12,200
122.00	122.00
	12,200

$\geq$	VIIIVITCITO XI III	VEC							171	UCATIO	NAT MIX S	TR C		
(	MUNICIPAL T													
TAX RATE NAME	TAX RATE	x GRAND	LIST =	TAXES	TAX	RATE	NAME		TAX	RATE	x GI	RAND	LIST =	TAXES
Municipal	1.0189	x1	22.00=	124.29										
Local Agreement	0.0103	x1	22.00=	1.26	NONH	OMESTE	AD ED	UCATION		1.4391		x1	122.00=	175.57
								verse sid e calcula						
						Payme	ents	$\overline{}$	TOTA	L EDU	CATIO	N T	AX	175.57
					1	09/	10/202	EDUC	CATIO	N STA	TE PA	YME	NT	
									UCAT	ION N	ET TA	X D	UE	
					2	12/	10/202	23		1	'AX S	UMM	MARY	
									M	unici	pal	+ E	ducation	
				105.55	3	03/	10/202	24	_	TOT	AL TA	х		301.12
	TOTAL MUNI			125.55				mom?	AT CM	ATE P	A VME'N	TTT		
Μ	UNICIPAL STAT	E PAYME	NT		4	05/	10/202	24	<del>л</del>	MIT P	WINEL	A.T.		
	MUNICIPAL NE	TAX D	UE					TC	TAL	NET T	AX DU	JΕ		

#### DETACH THE STUBS BELOW AND RETURN WITH YOUR PAYMENT

# TOWN OF READSBORO TAX YEAR 023-2024

1ST	PAYMENT DUE			
09/	10/2023			
	OWNER NAME			
CARLSON	DANIEL & DAWN			
	PARCEL ID			
ALPS010.056				
AMOUNT				
DUE				
TUNOMA	0.00			
PAID	0.00			
Bal				
Due				

# TOWN OF READSBORO

TAX YEAR 023-2024

PAYMENT DUE					
PAIMENT DUE					
12/10/2023					
OWNER NAME					
DANIEL & DAWN					
PARCEL ID					
ALPS010.056					
0.00					
0.00					

# TOWN OF READSBORO TAX YEAR023-2024

3RI	PAYMENT DUE			
03/10/2024				
	OWNER NAME			
CARLSON	DANIEL & DAWN			
	PARCEL ID			
ALPS01	ALPS010.056			
AMOUNT				
DUE				
AMOUNT	0.00			
PAID	0.00			
Bal				
Due				

<b>4</b> TH	PAYMENT DUE			
05/10/2024				
OWNER NAME				
CARLSON	DANIEL & DAWN			
	PARCEL ID			
ALPS010.	.056			
THUUMA				
DUE				
TUUOMA	0.00			
PAID	0.00			
Bal				
Due				









#### TOWN OF READSBORO

#### PO BOX 187

#### READSBORO VT 05350 clerk@readsborovt.org (802) 423-5405

Turn over to the new owner if you have sold this property.

PARCEL ID BILL DATE TAX YEAR T29X590. 07/18/2023 2023-2024

TAXES UNPAID AFTER THE DUE DATE ARE DELINQUENT. MAXIMUM INTEREST AS ALLOWED BY LAW WILL BE CHARGED IN ADDITION TO A COLLECTORS FEE OF 8%. YOUR COOPERATION IS GREATLY APPRECIATED.

Description: LAND & DWELLING Location: 2326 KING HILL RD

TAX BILL

CARRIER DEVON S. CARRIER MEGHAN E. 2326 KING HILL ROAD READSBORO VT 05350

HOUSESITE TAX INFORMATION SPAN # 513-161-10274 SCL CODE: 161 TOTAL PARCEL ACRES 0.25 HOUSESITE VALUE 101,300 HOUSESITE EDUCATION TAX 1,340.91 HOUSESITE MUNICIPAL TAX 1,042.57 HOUSESITE TOTAL TAX 2,383.48

FOR INCOME TAX PURPOSES

ASSESSED VALUE				HOMESTEA	D	
REAL		101,300		101,300		
TOTAL TAXABLE	VALUE	101,300		101,300		
GRAND LIST V	ALUES	1,013.00		1,013.00		
TAX RATE NAME	MUNICIPAL TAX TAX RATE x	KES : GRAND LIST =	TAXES	TAX RATE NAME	EDUCATION TAXES TAX RATE x GRAND LIS	T = TAXES
Municipal Local Agreement	1.0189 0.0103	x1,013.00= x1,013.00=	1,032.14		N 1.3237 x1,013.0	1,340.91
				Payments 1 09/10/2023	TOTAL EDUCATION TAX EDUCATION STATE PAYMENT EDUCATION NET TAX DUE	1,340.91
				2 12/10/2023	TAX SUMMARY Municipal + Educ	
	TOTAL MUNIC NICIPAL STATE MUNICIPAL NET	PAYMENT	1,042.57	3 03/10/2024 4 05/10/2024	TOTAL TAX TOTAL STATE PAYMENT TOTAL NET TAX DUE	2,383.48

#### TOWN OF READSBORO **TAX YEAR** 023-2024

1ST	PAYMENT	DUE
09/	10/2023	
(	OWNER NAM	ΙE
CARRIER	DEVON S.	
	PARCEL II	<u> </u>
T29X590.		
AMOUNT		
DUE		
THUUMA		0.00
PAID		<b>0.</b> 00
Bal		
Due		

#### TOWN OF READSBORO **TAX YEAR** 023-2024

2NI	PAYMENT DUE
12/	10/2023
	OWNER NAME
CARRIE	R DEVON S.
	PARCEL ID
T29X590	).
AMOUNT	
DUE	
TRUOMA	0.00
PAID	0.00
Bal	
Due	

#### TOWN OF READSBORO **TAX YEAR**023-2024

3RI	PAYMENT DUE					
03.	03/10/2024					
	OWNER NAME					
CARRIER	DEVON S.					
	PARCEL ID					
T29X59	0.					
AMOUNT						
DUE						
AMOUNT	0.00					
PAID	0.00					
Bal						
Due						

<b>4</b> TH	PAYMENT	DUE				
05.	05/10/2024					
C	WNER NAM	E				
CARRIER	DEVON S.					
	PARCEL II	D				
T29X590.	,					
THUUMA						
DUE						
TUOMA		0.00				
PAID		0.00				
Bal						
Due						









### TOWN OF READSBORO

#### PO BOX 187

#### READSBORO VT 05350 clerk@readsborovt.org (802) 423-5405

Turn over to the new owner if you have sold this property.

PARCEL ID	BILL DATE	TAX YEAR
T26X325.	07/18/2023	2023-2024

TAXES UNPAID AFTER THE DUE DATE ARE DELINQUENT. MAXIMUM INTEREST AS ALLOWED BY LAW WILL BE CHARGED IN ADDITION TO A COLLECTORS FEE OF 8%. YOUR COOPERATION IS GREATLY APPRECIATED.

Description: LAND & DWELLING Location: 264 FREEZING HOLE DR

TAX BILL

CARRIER PARK CARRIER JR PARK, CARRIER DEVON PO BOX 252 READSBORO VT 05350

HOUSESITE TAX INFORMATION SPAN # 513-161-10141 SCL CODE: 161 TOTAL PARCEL ACRES 30.00 HOUSESITE VALUE 149,600 HOUSESITE EDUCATION TAX 1,980.26 HOUSESITE MUNICIPAL TAX 1,539.68 HOUSESITE TOTAL TAX 3,519.94

FOR INCOME TAX PURPOSES

ASSESSED VALUE		HOMESTEA	D		
REAL	193,600		193,600		
TOTAL TAXABLE VALUE	193,600		193,600		
GRAND LIST VALUES	1,936.00		1,936.00		
MUNICIPAL TAXE TAX RATE NAME TAX RATE x	S GRAND LIST =	TAXES	TAX RATE NAME	EDUCATION TAXES TAX RATE x GRAND LIST =	TAXES
Municipal 1.0189 Local Agreement 0.0103	x1,936.00= x1,936.00=	1,972.58 19.94		,	2,562.68
				se side for education alculation information.	
			Payments	TOTAL EDUCATION TAX	2,562.68
			1 09/10/2023	EDUCATION STATE PAYMENT EDUCATION NET TAX DUE	
			2 12/10/2023	TAX SUMMARY Municipal + Education	on
TOTAL MUNICI		1,992.52	3 03/10/2024	TOTAL TAX	4,555.20
MUNICIPAL STATE MUNICIPAL NET			4 05/10/2024	TOTAL STATE PAYMENT TOTAL NET TAX DUE	

#### DETACH THE STUBS BELOW AND RETURN WITH YOUR PAYMENT

TOWN OF READSBORO **TAX YEAR** 023-2024

1ST	PAYMENT	DUE
09/2	10/2023	
(	OWNER NAM	Œ
CARRIER	PARK	
	PARCEL II	)
T26X325.		
AMOUNT		
DUE		
AMOUNT		0.00
PAID		0.00
Bal		
Due		

TOWN OF READSBORO **TAX YEAR** 023-2024

2NIC	PAYMENT DUE
12/	10/2023
	OWNER NAME
CARRIE	R PARK
	PARCEL ID
T26X325	5.
AMOUNT	
DUE	
TRUOMA	0.00
PAID	0.00
Bal	_
Due	

TOWN OF READSBORO **TAX YEAR**023-2024

3RI	PAYMENT DUE	_
03.	/10/2024	
	OWNER NAME	
CARRIER	PARK	
	PARCEL ID	
T26X32	5.	
AMOUNT		
DUE		
AMOUNT	0.00	
PAID	0.00	
Bal		
Due		J

<b>4</b> TH	PAYN	ÆNT	DUE	
05	/10/2	024		
C	WNER	NAM	E	
CARRIER	PARK			
	PARCE	EL I	D	
T26X325				
AMOUNT				
DUE				
AMOUNT			0.0	Λ
PAID			0.0	0
Bal				
Due				









#### TOWN OF READSBORO

#### PO BOX 187

#### READSBORO VT 05350 clerk@readsborovt.org (802) 423-5405

Turn over to the new owner if you have sold this property.

PARCEL ID BILL DATE TAX YEAR ALPS020.157 07/18/2023 2023-2024

TAXES UNPAID AFTER THE DUE DATE ARE DELINQUENT. MAXIMUM INTEREST AS ALLOWED BY LAW WILL BE CHARGED IN ADDITION TO A COLLECTORS FEE OF 8%. YOUR COOPERATION IS GREATLY APPRECIATED.

Description: LAND & DWELLING Location: 446 OBERDORF RD

TAX BILL

CARRINGTON JOHN E 446 OBERDORF ROAD READSBORO VT 05350

HOUSESITE TAX INFORMATION SPAN # 513-161-10350 SCL CODE: 161 TOTAL PARCEL ACRES 7.20 HOUSESITE VALUE 141,100 HOUSESITE EDUCATION TAX 1,867.74 HOUSESITE MUNICIPAL TAX 1,452.20 HOUSESITE TOTAL TAX 3,319.94

FOR INCOME TAX PURPOSES

ASSESSED VALUE				HOMESTEA	D			
REAL		151,500		151,500				
TOTAL TAXABLE VA	LUE	151,500		151,500				
GRAND LIST VAL	UES	1,515.00		1,515.00				
TAX RATE NAME	UNICIPAL T TAX RATE	AXES x GRAND LIST =	TAXES	TAX RATE NAME	EDU TAX	CATION RATE :	TAXES x GRAND LIST =	TAXES
Municipal Local Agreement	1.0189 0.0103	x1,515.00= x1,515.00=	1,543.63 15.60	HOMESTEAD EDUCATION	N 1	.3237	x1,515.00=	2,005.41
					se side for e alculation in			
				Payments 1 09/10/2023	EDUCATION	STATE	TION TAX PAYMENT TAX DUE	2,005.41
				2 12/10/2023 3 03/10/2024	Mu		X SUMMARY al + Educati	on
MUNIC	CIPAL STAT	CIPAL TAX TE PAYMENT	1,559.23		TOTAL STA		MENT	3,564.64
MUN		T TAX DUE			TOTAL N	ET TAX	DUE	

TOWN OF READSBORO **TAX YEAR** 023-2024

1ST PAYMENT DUE					
09/10/2023					
(	OWNER NAME				
CARRINGT	ON JOHN E				
	PARCEL ID				
ALPS020.157					
AMOUNT					
DUE					
TUNOMA	0.00				
PAID	0.00				
Bal					
Due					

TOWN OF READSBORO **TAX YEAR** 023-2024

2NE	PAYMENT DUE				
12/	12/10/2023				
OWNER NAME					
CARRING	GTON JOHN E				
	PARCEL ID				
ALPS020	ALPS020.157				
AMOUNT					
DUE					
AMOUNT	0.00				
PAID	0.00				
Bal					
Due					

TOWN OF READSBORO **TAX YEAR**023-2024

3RI	PAYMENT	DUE
03.	/10/2024	
	OWNER NAM	Æ
CARRING	TON JOHN E	
	PARCEL I	D
ALPS02	0.157	
AMOUNT		
DUE		
AMOUNT		0.00
PAID		0.00
Bal		
Due		

4TH	PAYMENT	DUE			
05.	05/10/2024				
C	WNER NAM	<u>c</u>			
CARRINGT	ON JOHN E				
	PARCEL II	)			
ALPS020.	.157				
AMOUNT					
DUE					
AMOUNT		0.00			
PAID		0.00			
Bal					
Due					











#### TOWN OF READSBORO

#### PO BOX 187

#### READSBORO VT 05350 clerk@readsborovt.org (802) 423-5405

Turn over to the new owner if you have sold this property.

PARCEL ID BILL DATE TAX YEAR VGLN608. 07/18/2023 2023-2024

TAXES UNPAID AFTER THE DUE DATE ARE DELINQUENT. MAXIMUM INTEREST AS ALLOWED BY LAW WILL BE CHARGED IN ADDITION TO A COLLECTORS FEE OF 8%. YOUR COOPERATION IS GREATLY APPRECIATED.

Description: LAND & DWELLING

TAX BILL

Location: 176 GLEN AVE

CARUSO ANTHONY J JR CARUSO ANNETTE B PO BOX 102 READSBORO VT 05350 SPAN # 513-161-10245 SCL CODE: 161 TOTAL PARCEL ACRES 1.90

FOR INCOME TAX PURPOSES

TON THOOME THE TONGOODS
NONHOMESTEAD
00 71,400
71,400
714.00

	MUNICIPAL TA	VEC			_			TO!	UCATION	mave	<u>-</u>	$-\!\!-\!\!-\!\!\!-$
, 												
TAX RATE NAME	TAX RATE	x GRAND	LIST =	TAXES	TAX	RATE	NAME	TAX	RATE	x GRA	ND LIST :	= TAXES
Municipal	1.0189	x73	14.00=	727.49								
Local Agreement	0.0103	x71	14.00=	7.35	NONH	OMESTE	AD EDU	JCATION	1.4391		x714.00=	1,027.52
								verse side for e calculation :				
						Payme	nts	TOTA	L EDUC	ATION	TAX	1,027.52
					1		10/202	EDUCATIO	N STAT	E PAY	MENT	
					-	037	10,202		ION NE	T TAX	DUE	
					2	12/	10/202	:3	11/2	X SU	MMARY	
											Educat	ion
					3	03/	10/202	2.4	TOTA	L TAX		1,762.36
	TOTAL MUNI	CIPAL T	AX	734.84				TOTAL OF				_,
M	UNICIPAL STAT	E PAYME	NT		4	05/	10/202	TOTAL ST	ATE PA	IMENT	•	
	MUNICIPAL NE	T TAX D	UE					TOTAL	NET TA	X DUE		

#### DETACH THE STUBS BELOW AND RETURN WITH YOUR PAYMENT

#### TOWN OF READSBORO **TAX YEAR** 023-2024

$\overline{}$				
1ST	PAYMENT DUE			
09/1	10/2023			
(	OWNER NAME			
CARUSO A	NTHONY J JR			
	PARCEL ID			
VGLN608.				
AMOUNT				
DUE				
AMOUNT	0.00			
PAID	0.00			
Bal				
Due				

#### TOWN OF READSBORO **TAX YEAR** 023-2024

2NE	PAYMENT DUE				
12/	12/10/2023				
	OWNER NAME				
CARUSO ANTHONY J JR					
	PARCEL ID				
VGLN608.					
AMOUNT					
DUE					
TRUOMA	0.00				
PAID	0.00				
Bal					
Due					

#### TOWN OF READSBORO **TAX YEAR**023-2024

3RI	PAYMENT DUE				
03,	03/10/2024				
	OWNER NAME				
CARUSO	ANTHONY J JR				
	PARCEL ID				
VGLN60	8.				
AMOUNT					
DUE					
AMOUNT	0.00				
PAID	0.00				
Bal					
Due					

<b>4</b> TH	PAYMENT	DUE			
05,	05/10/2024				
C	WNER NAM	Œ			
CARUSO A	NTHONY J J	R			
	PARCEL I	D			
VGLN608.					
AMOUNT					
DUE					
AMOUNT		0.00			
PAID		0.00			
Bal		•			
Due					









#### TOWN OF READSBORO

#### PO BOX 187

#### READSBORO VT 05350 clerk@readsborovt.org (802) 423-5405

Turn over to the new owner if you have sold this property.

PARCEL ID	BILL DATE	TAX YEAR
VEMN501.	07/18/2023	2023-2024

TAXES UNPAID AFTER THE DUE DATE ARE DELINQUENT. MAXIMUM INTEREST AS ALLOWED BY LAW WILL BE CHARGED IN ADDITION TO A COLLECTORS FEE OF 8%. YOUR COOPERATION IS GREATLY APPRECIATED.

Description: LAND & DWELLING Location: 45 EAST MAIN ST

TAX BILL

CARUSO ANTHONY JR CARUSO ANNETTE ET AL

PO BOX 102

READSBORO VT 05350

SPAN # 513-161-10143 SCL CODE: 161 TOTAL PARCEL ACRES 0.45

FOR INCOME TAX PURPOSES

ASSESSED	VALUE	NONHOMESTEAD
REAL	139,900	139,900
TOTAL TAXABLE VALUE	139,900	139,900
GRAND LIST VALUES	1,399.00	1,399.00

MUNICIPAL TAXES								ΕĎ	UCATIO	N TAXE:	S	
TAX RATE NAME	TAX RATE	x GRAND	LIST =	TAXES	TAX	RATE	NAME	TAX	RATE	x GRA	ND LIST =	TAXES
Municipal	1.0189	x1,3	99.00=	1,425.41								
Local Agreement	0.0103	x1,3	99.00=	14.41	NONHO	OMESTE	AD EDU	CATION	1.4391	х	1,399.00=	2,013.30
								erse side for calculation i				
						Payme	nts	TOTA	L EDUC	CATION	TAX	2,013.30
					1	09/1	10/202	3 EDUCATIO	N STAT	CE PAY	MENT	
								EDUCAT	ION NE	ET TAX	DUE	
					2	12/	10/202	3	Т	AX SU	MMARY	
								M	unici	pal +	Educati	on
	TOTAL MUNI	CTDAT TO	7 V	1,439.82	3	03/1	10/202	4	TOTA	L TAX		3,453.12
м	UNICIPAL STAT			1,433.02				TOTAL ST	ATE PA	AYMENT		
М	MUNICIPAL SIA				4	05/1	10/202	4 TOTAL	NET TZ	אוות א		
	MUNICIPAL NE	LI IAX D	OE.					TOTAL	MET IL	IN DUE		

#### DETACH THE STUBS BELOW AND RETURN WITH YOUR PAYMENT

#### TOWN OF READSBORO **TAX YEAR** 023-2024

1ST	PAYM	ENT	DUE
09/1	LO/202	23	
(	WNER	NAM	E
CARUSO A	NTHONY	JR	
1	PARCE	L II	)
VEMN501.			
AMOUNT			
DUE			
TRUOMA			0.00
PAID			0.00
Bal			
Due			

#### TOWN OF READSBORO **TAX YEAR** 023-2024

2NE	PAYMENT DUE
12/	10/2023
	OWNER NAME
CARUSO	ANTHONY JR
	PARCEL ID
VEMN501	1.
AMOUNT	
DUE	
AMOUNT	0.00
PAID	
Bal	
Due	)

#### TOWN OF READSBORO **TAX YEAR**023-2024

3RI	D PAYMENT DUE
03	/10/2024
	OWNER NAME
CARUSO	ANTHONY JR
	PARCEL ID
VEMN50	1.
AMOUNT	
DUE	
AMOUNT	0.00
PAID	0.00
Bal	
Due	

<b>4</b> TH	PAYMENT	DUE
05,	/10/2024	
C	WNER NAM	E
CARUSO A	NTHONY JR	
	PARCEL II	D
VEMN501.		
TRUOMA		
DUE		
AMOUNT		0.00
PAID		0.00
Bal		
Due		











#### TOWN OF READSBORO

#### PO BOX 187

#### READSBORO VT 05350 clerk@readsborovt.org (802) 423-5405

Turn over to the new owner if you have sold this property.

PARCEL ID	BILL DATE	TAX YEAR
T14X425.02	07/18/2023	2023-2024

TAXES UNPAID AFTER THE DUE DATE ARE DELINQUENT. MAXIMUM INTEREST AS ALLOWED BY LAW WILL BE CHARGED IN ADDITION TO A COLLECTORS FEE OF 8%. YOUR COOPERATION IS GREATLY APPRECIATED.

Description: LAND & DWELLING Location: 2960 WEST HILL DR

TAX BILL

CATALANO PAUL

33 SPELLMAN POINT RD EAST HAMPTON CT 06424-1547

SCL CODE: 161 SPAN # 513-161-10890 TOTAL PARCEL ACRES 15.93

FOR INCOME TAX PURPOSES

AS	SESSED VA	ALUE				NONHOMESTEAD	
REAL		312,000				312,000	
TOTAL TAXABLE V	ALUE	312,000				312,000	
GRAND LIST VA	LUES	3,120.00				3,120.00	
,	MUNICIPAL T	AXES			EDUCATIO	N TAXES	
TAX RATE NAME	TAX RATE	x GRAND LIST =	TAXES	TAX RATE NAME	TAX RATE	x GRAND LIST =	TAXES
Municipal	1.0189	x3.120.00=	3,178,95	·	·	·	

MUNICIPAL TAXES							EDUCATION TAXES								
TAX RATE NAME	TAX RATE	x GRANI	LIST =	TAXES	TAX	RATE	NAME		TAX	RATE	x	GRAN	D LIS	T =	TAXES
Municipal Local Agreement	1.0189 0.0103		120.00= 120.00=	3,178.95 32.14		OMESTE	AD EDU	CATION		1.4391		<b>x</b> 3	3,120.0	0=	4,489.99
								erse side calculat				n <b>.</b>			
						Payme	nts		OTA	L EDU	CAT	ION	TAX		4,489.99
					1	09/	10/202			N STA ION N					
					2	12/	10/202	3	Mi				MARY Educ		n
	TOTAL MUN	ICIPAL	TAX	3,211.09	3	03/	10/202			TOT	AL '	TAX			7,701.08
M	JNICIPAL STA	TE PAYM	ENT		4	05/	10/202	TOTAI	ST	ATE P	AYM	ENT			
	MUNICIPAL N	ET TAX	DUE					TOT	'AL I	NET T	AX	DUE			

#### DETACH THE STUBS BELOW AND RETURN WITH YOUR PAYMENT

#### TOWN OF READSBORO TAX YEAR 023-2024

1ST PAYMENT DUE 09/10/2023 OWNER NAME CATALANO PAUL PARCEL ID T14X425.02 **AMOUNT** DUE THUUMA 0.00 PAID Bal Due

#### TOWN OF READSBORO **TAX YEAR** 023-2024

2ND PAYMENT DUE 12/10/2023 OWNER NAME CATALANO PAUL PARCEL ID T14X425.02 AMOUNT DUE THUUMA 0.00 PAID Bal Due

#### TOWN OF READSBORO **TAX YEAR**023-2024

3RD PAYMENT DUE 03/10/2024 OWNER NAME CATALANO PAUL PARCEL ID T14X425.02 AMOUNT DUE AMOUNT 0.00 PAID Bal Due

4TH	PAYMENT	DUE `								
05	/10/2024									
OWNER NAME										
CATALANO	PAUL									
	PARCEL 1	מז								
T14X425										
111111111111111111111111111111111111111	. 02									
AMOUNT										
DUE										
AMOUNT		0.00								
PAID		0.00								
Bal										
Due										









#### TOWN OF READSBORO

#### PO BOX 187

#### READSBORO VT 05350 clerk@readsborovt.org (802) 423-5405

Turn over to the new owner if you have sold this property.

BILL DATE	TAX YEAR
07/18/2023	2023-2024

TAXES UNPAID AFTER THE DUE DATE ARE DELINQUENT. MAXIMUM INTEREST AS ALLOWED BY LAW WILL BE CHARGED IN ADDITION TO A COLLECTORS FEE OF 8%. YOUR COOPERATION IS GREATLY APPRECIATED.

Description: LAND Location: RUE MADELINE

TAX BILL

CERSOSIMO SKI COUNTRY

PO BOX 1800

BRATTLEBORO VT 05302

SPAN # 513-161-10162 SCL CODE: 161 TOTAL PARCEL ACRES 1.10

FOR INCOME TAX PURPOSES

ASSESSED VA	LUE		NONHOMESTEAD
REAL	12,200		12,200
TOTAL TAXABLE VALUE	12,200		12,200
GRAND LIST VALUES	122.00		122.00
MUNICIPAL T.	AXES	EI	OUCATION TAXES

$\succeq$	VIIVITATENT MI	VEO						757	TTO A DITO	T MASS	~	$\longrightarrow$	
MUNICIPAL TAXES							EDUCATION TAXES						
TAX RATE NAME	TAX RATE	x GRAND	LIST =	TAXES	TAX	RATE	NAME	TAX	RATE	x GRA	ND LIST =	TAXES	
Municipal	1.0189	x1:	22.00=	124.29									
Local Agreement	0.0103	x1:	22.00=	1.26	NONH	OMESTE	AD EDU	JCATION	1.4391		x122.00=	175.57	
								erse side for calculation					
						Payme	nts	TOTA	L EDUC	ATION	TAX	175.57	
					1	09/	10/202	3 EDUCATIO	N STAT	E PAY	MENT		
						,	,		ION NE	T TAX	DUE		
					2	12/	10/202	:3	Į.	AX SU	MMARY		
								M	unici	pal +	Education		
				105 55	3	03/	10/202	4	TOTA	L TAX		301.12	
	TOTAL MUNI			125.55				TOTAL ST	מם שידעי	VMENT	1		
M	UNICIPAL STAT	E PAYME	NT		4	05/	10/202	4					
	MUNICIPAL NE	TAX D	UE					TOTAL	NET TA	X DUE	1		

#### DETACH THE STUBS BELOW AND RETURN WITH YOUR PAYMENT

#### TOWN OF READSBORO **TAX YEAR** 023-2024

1ST	PAYMENT DUE
09/2	10/2023
(	OWNER NAME
CERSOSIM	O SKI COUNTRY
:	PARCEL ID
DH0X009.	
AMOUNT	
DUE	
TOUOMA	0.00
PAID	0.00
Bal	
Due	

#### TOWN OF READSBORO TAX YEAR 023-2024

2NE	PAYMENT DUE
12/	10/2023
	OWNER NAME
CERSOS	IMO SKI COUNTRY
	PARCEL ID
DH0X009	).
AMOUNT	
DUE	
TRUOMA	0.00
PAID	
Bal	
Due	

#### TOWN OF READSBORO **TAX YEAR**023-2024

( 3RI	PAYMENT DUE
03.	/10/2024
	OWNER NAME
CERSOSI	MO SKI COUNTRY
	PARCEL ID
DH0X00	9.
AMOUNT	
DUE	
AMOUNT	0.00
PAID	0.00
Bal	
Due	

<b>4</b> TH	PAYMENT DUE
05,	/10/2024
O	WNER NAME
CERSOSIM	O SKI COUNTRY
	PARCEL ID
DH0X009.	,
AMOUNT	
DUE	
AMOUNT	0.00
PAID	0.00
Bal	
Due	









#### TOWN OF READSBORO

#### PO BOX 187

#### READSBORO VT 05350 clerk@readsborovt.org (802) 423-5405

Turn over to the new owner if you have sold this property.

 PARCEL ID
 BILL DATE
 TAX YEAR

 ALPS080.079
 07/18/2023
 2023-2024

TAXES UNPAID AFTER THE DUE DATE ARE DELINQUENT. MAXIMUM INTEREST AS ALLOWED BY LAW WILL BE CHARGED IN ADDITION TO A COLLECTORS FEE OF 8%. YOUR COOPERATION IS GREATLY APPRECIATED.

Description: LAND

Location: HEARTWELLVILLE VIEW DR

TAX BILL

CHADHA DAMAN 8 VICTORIA ROAD ARLINGTON MA 02474 
 SPAN # 513-161-10708
 SCL CODE: 161

 TOTAL PARCEL ACRES
 2.10

FOR INCOME TAX PURPOSES

ASSESSED VA	ALUE	NONHOMESTEAD
REAL	12,700	12,700
TOTAL TAXABLE VALUE	12,700	12,700
GRAND LIST VALUES	127.00	127.00
VANITATEST B		MANAGEMENT AND MANUFACTURES

$\succeq$	MUNICIPAL TAX	VE 0		-			ED	UCATION	mave		$\longrightarrow$
, 											
TAX RATE NAME	TAX RATE x	GRAND LIST =	TAXES	TAX R	ATE NA	ME	TAX	RATE	x GRA	ND LIST =	TAXES
Municipal	1.0189	x127.00=	129.40								
Local Agreement	0.0103	x127.00=	1.31	NONHOM	MESTEAD	EDUC	ATION	1.4391		x127.00=	182.77
							rse side for calculation i				
				P	ayment	s	TOTA	L EDUC	ATION	TAX	182.77
				1	09/10/		EDUCATIO	N STAT	E PAY	MENT	
				_	03/10/	2023	EDUCAT	ION NE	T TAX	DUE	
				2	12/10/	2023		11/2	X SU	MMARY	
							Mt	unicip	al +	Education	
				3	03/10/	2024		TOTA	LTAX		313.48
	TOTAL MUNIC		130.71				TOTAL CT	7 mg D7	VMENIT		
M	UNICIPAL STATE	E PAYMENT		4	05/10/	2024	TIOTAL ST	MIE PA	IMENT		
	MUNICIPAL NET	TAX DUE					TOTAL 1	NET TA	X DUE		
М	UNICIPAL STATE	E PAYMENT		4	05/10/	2024	TOTAL ST				

#### DETACH THE STUBS BELOW AND RETURN WITH YOUR PAYMENT

### TOWN OF READSBORO TAX YEAR 023-2024

1ST PAYMENT DUE

09/10/2023

OWNER NAME
CHADHA DAMAN

PARCEL ID

ALPS080.079

AMOUNT
DUE

AMOUNT
PAID

Bal
Due

### TOWN OF READSBORO TAX YEAR 023-2024

2ND PAYMENT DUE

12/10/2023

OWNER NAME

CHADHA DAMAN

PARCEL ID

ALPS080.079

AMOUNT
DUE

AMOUNT
PAID

Bal
Due

#### TOWN OF READSBORO

TAX YEAR023-2024

3RI	PAYMENT DUE
03	/10/2024
	OWNER NAME
CHADHA	DAMAN
	PARCEL ID
ALPS08	0.079
AMOUNT	
DUE	
AMOUNT	0.00
PAID	0.00
Bal	
Due	

#### TOWN OF READSBORO

**TAX YEAR** 2023-2024

PAYMEN	1T	DUE	)
/10/202	4		
WNER N	IMA	C	
AMAN			
PARCEL	II	)	
.079			
		0 00	
		0.00	
			,
	/10/202 DWNER NA AMAN PARCEL	/10/2024 DWNER NAME AMAN PARCEL II	OWNER NAME AMAN PARCEL ID









123002413

#### TOWN OF READSBORO

#### PO BOX 187

#### READSBORO VT 05350 clerk@readsborovt.org (802) 423-5405

Turn over to the new owner if you have sold this property.

PARCEL ID BILL DATE TAX YEAR T01X870. 07/18/2023 2023-2024

TAXES UNPAID AFTER THE DUE DATE ARE DELINQUENT. MAXIMUM INTEREST AS ALLOWED BY LAW WILL BE CHARGED IN ADDITION TO A COLLECTORS FEE OF 8%. YOUR COOPERATION IS GREATLY APPRECIATED.

Description: LAND & DWELLING Location: 1541 VT ROUTE 100

TAX BILL

CHAMPAGNE TAMMY L 1541 ROUTE 100 READSBORO VT 05350 SPAN # 513-161-10652 SCL CODE: 161 TOTAL PARCEL ACRES 1.44

FOR INCOME TAX PURPOSES

ASSESSED	VALUE	NONHOMESTEAD
REAL	195,800	195,800
EXEMPTION		
VETERANS	40,000	40,000
TOTAL TAXABLE VALUE	155,800	155,800
GRAND LIST VALUES	1,558.00	1,558.00

$\succeq$	MUNICIPAL T	AVEC						का	TICATITO	N TAXES	3	
TAX RATE NAME	TAX RATE	x GRAND	T.TST =	TAXES	ТΑХ	RATE	NAME:		RATE		ND LIST	= TAXES
Municipal Local Agreement	1.0189	x1,55	58.00= 58.00=	1,587.43				JCATION	1.4391		1,558.00=	
								erse side for calculation				
						Payme	nts	TOTA	L EDUC	CATION	TAX	2,242.12
					1	09/	10/202	EDUCATION EDUCATION				
					2	12/	10/202			AX SU		
				1 500 10	3	03/	10/202			pal + L TAX	Educa	<b>tion</b> 3,845.60
M	TOTAL MUNI UNICIPAL STAT			1,603.48	1			TOTAL ST	ATE PA	AYMENT		,
	MUNICIPAL NE				4	05/	10/202	TOTAL	NET T	AX DUE		

#### DETACH THE STUBS BELOW AND RETURN WITH YOUR PAYMENT

#### TOWN OF READSBORO **TAX YEAR** 023-2024

$\overline{}$								_
1ST	P	AYM	EN	T	D	UE		
09/1	10,	/202	23					
	IWC	NER	N.	ΑM	Œ			
CHAMPAGN:	E	TAM	MY	L				
1	PA	RCE	L	II	<u> </u>			
T01X870.								
AMOUNT								
DUE								
TRUOMA						Λ	0.0	
PAID						٠.	00	'
Bal								
Due								,

#### TOWN OF READSBORO TAX YEAR 023-2024

2NE	PAYMENT DUE
12/	10/2023
	OWNER NAME
CHAMPA	GNE TAMMY L
	PARCEL ID
T01X870	).
AMOUNT	
DUE	
AMOUNT	0.00
PAID	0.00
Bal	_
Due	

#### TOWN OF READSBORO **TAX YEAR**023-2024

3RI	P	AYME	NT	Dī	JΕ		
03,	03/10/2024						
	OW	NER I	IAN	ME			
CHAMPAG	CHAMPAGNE TAMMY L						
	P	ARCEL	. I	D			
T01X87	0.						
AMOUNT							
DUE							
AMOUNT				0	0.00	n	
PAID					. 01	<i>J</i>	
Bal							
Due							

<b>4</b> TH	P	AYMI	ENT	' E	UE		`
05	/10	)/20	24				
0	NWC	ER I	NAM	Œ			
CHAMPAGN	E	TAMM	ΥL				
	PA	RCEI	LI	D			
T01X870							
AMOUNT							
DUE							
THUOMA					0.0	٦n	
PAID					0.0	<i>-</i>	
Bal							
Due							J







#### TOWN OF READSBORO

#### PO BOX 187

#### READSBORO VT 05350 clerk@readsborovt.org (802) 423-5405

Turn over to the new owner if you have sold this property.

3.10

PARCEL ID BILL DATE | TAX YEAR ALPS080.059 07/18/2023 2023-2024

TAXES UNPAID AFTER THE DUE DATE ARE DELINQUENT. MAXIMUM INTEREST AS ALLOWED BY LAW WILL BE CHARGED IN ADDITION TO A COLLECTORS FEE OF 8%. YOUR COOPERATION IS GREATLY APPRECIATED.

Description: LAND

Location: HEARTWELLVILLE VIEW DR

TAX BILL

CHAMPNEY JOSEPH CHILSON KRISTA 495 WEST ROAD

CLARKSBURG MASS 01247

SPAN # 513-161-10491 SCL CODE: 161 TOTAL PARCEL ACRES

FOR INCOME TAX PURPOSES

	101(1	NCOIN IIM I OIL ODDO
ASSESSED VALUE		NONHOMESTEAD
REAL	15,100	15,100
TOTAL TAXABLE VALUE	15,100	15,100
GRAND LIST VALUES	151.00	151.00

MUNICIPAL TAXES									EDUCA'	'ION	TAXES	S	
TAX RATE NAME	TAX RATE	x GRAND	LIST =	TAXES	TAX	RATE	NAME	T	AX RAI	E 2	GRAI	ND LIST =	TAXES
Municipal	1.0189		51.00=	153.82									
Local Agreement	0.0103	x1	51.00=	1.56	NONHO	MESTE	AD EDU	CATION	1.43	391		x151.00=	217.30
								erse side fo calculation					
						Payme	nts	TO	TAL EI	OUCA	TION	TAX	217.30
					1	09/	10/202	3 EDUCAT:	ION S	<b>PATE</b>	PAY	MENT	
								EDUC	ATION	NET	TAX	DUE	
					2	12/	10/202	3		ΠΆ	K SU	MMARY	
									Muni	cipa	al +	Education	
	TOTAL MUNI	CTDAT TO	λV	155.38	3	03/	10/202	4	TO	TAL	TAX		372.68
м	UNICIPAL STA			133.30	4	/		TOTAL S	STATE	PAY	MENT		
M	MUNICIPAL NE				7	05/	10/202		LNET	TAX	DUE		
	MONTOTERE NE	II IAN D	<b>0</b> 2										

#### DETACH THE STUBS BELOW AND RETURN WITH YOUR PAYMENT

#### TOWN OF READSBORO **TAX YEAR** 023-2024

1ST	PAYMENT	DUE					
09/1	0/2023						
OWNER NAME							
CHAMPNEY	JOSEPH						
1	PARCEL II	)					
ALPS080.059							
AMOUNT							
DUE							
TRUOMA		0.00					
PAID		0.00					
Bal							
Due		)					

#### TOWN OF READSBORO **TAX YEAR** 023-2024

_							
2NE	PAYMENT DUE						
12/	12/10/2023						
	OWNER NAME						
CHAMPNE	CHAMPNEY JOSEPH						
	PARCEL ID						
ALPS080	0.059						
AMOUNT							
DUE							
TRUOMA	0.00						
PAID	0.00						
Bal							
Due							

#### TOWN OF READSBORO **TAX YEAR**023-2024

3RI	PAYMENT DUE
03,	/10/2024
	OWNER NAME
CHAMPNE	Y JOSEPH
	PARCEL ID
ALPS08	0.059
AMOUNT	
DUE	
AMOUNT	0.00
PAID	0.00
Bal	
Due	

4TH	PAYMENT	DUE `
05	/10/2024	
C	WNER NA	ME
CHAMPNEY	JOSEPH	
	PARCEL 1	ID
ALPS080	.059	
AMOUNT		
DUE		
AMOUNT		0.00
PAID		0.00
Bal		
Due		









#### TOWN OF READSBORO

#### PO BOX 187

#### READSBORO VT 05350 clerk@readsborovt.org (802) 423-5405

Turn over to the new owner if you have sold this property.

PARCEL ID	BILL DATE	TAX YEAR
DH0X019.	07/18/2023	2023-2024

TAXES UNPAID AFTER THE DUE DATE ARE DELINQUENT. MAXIMUM INTEREST AS ALLOWED BY LAW WILL BE CHARGED IN ADDITION TO A COLLECTORS FEE OF 8%. YOUR COOPERATION IS GREATLY APPRECIATED.

Description: LAND & DWELLING Location: 629 RUE MADELINE

TAX BILL

CHASE JOHN
CHASE CHRISTY
40 CHANTIL CIRCLE
CHESHIRE CT 06410

 SPAN # 513-161-10572
 SCL CODE: 161

 TOTAL PARCEL ACRES
 1.01

FOR INCOME TAX PURPOSES

ASSESSED V	ALUE	NONHOMESTEAD					
REAL	147,600	147,600					
mama. mawanin waiwi	147.600	1.17					
TOTAL TAXABLE VALUE	147,600	147,600					
GRAND LIST VALUES	1,476.00	1,476.00					
MUNTCTPAL	TAXES	EDUCATION TAXES					

	MUNICIPAL TZ	AVEC						ED.	TICATITO	T TO TO		
<b>,</b>						EDUCATION TAXES						
TAX RATE NAME	TAX RATE	x GRAND	LIST =	TAXES	TAX	RATE	NAME	TAX	RATE	x GRA	ND LIST	= TAXES
Municipal	1.0189	x1,4	76.00=	1,503.89								
Local Agreement	0.0103	x1,4	76.00=	15.20	NONHO	OMESTE	AD EDU	JCATION	1.4391	х	1,476.00=	2,124.11
								erse side for				
						ta	x rate	calculation i	informat	ion.		
						Payme	nts	TOTA	L EDUC	ATION	TAX	2,124.11
					1	ng/	10/202	EDUCATIO	N STAT	E PAY	MENT	
					_	037	10/202	EDUCAT	ION NE	TAX	DUE	
					2	12/	10/202	23	11)	AX SU	MMARY	
								M	unici	pal +	Educa	tion
				1 510 00	3	03/2	10/202	2.4	TOTA	L TAX		3,643.20
	TOTAL MUNI	CIPAL T	AX	1,519.09				попат сп	3 M M D 3	3234553755		
MU	JNICIPAL STAT	TE PAYME	NT		4	05/1	10/202	TOTAL ST	ATE PA	TIMENT		
	MUNICIPAL NE	TAX D	UE					TOTAL	NET TA	X DUE		
			~-					30000	<b></b> -			_

#### DETACH THE STUBS BELOW AND RETURN WITH YOUR PAYMENT

### TOWN OF READSBORO TAX YEAR 023-2024

1ST	PAYMENT DUE				
09/1	10/2023				
(	OWNER NAME				
CHASE JOHN					
	PARCEL ID				
DH0X019.					
AMOUNT					
DUE					
TOUOMA	0.00				
PAID	0.00				
Bal					
Due	,				

### TOWN OF READSBORO TAX YEAR 023-2024

2NI	PAYMENT DUE				
12/	10/2023				
	OWNER NAME				
CHASE	JOHN				
	PARCEL ID				
DH0X01	DH0X019.				
AMOUNT					
DUE					
TRUOMA	0.00				
PAID	0.00				
Bal					
Due	<i></i>				

### TOWN OF READSBORO TAX YEAR023-2024

PAYMENT DUE
/10/2024
OWNER NAME
OHN
PARCEL ID
9.
0.00
0.00

<b>4</b> TH	PAYMENT DUE				
05,	05/10/2024				
C	WNER NAME				
CHASE JO	HN				
	PARCEL ID				
DH0X019.					
TRUOMA					
DUE					
AMOUNT	0.00				
PAID	0.00				
Bal					
Due					









#### TOWN OF READSBORO

#### PO BOX 187

#### READSBORO VT 05350 clerk@readsborovt.org (802) 423-5405

Turn over to the new owner if you have sold this property.

 PARCEL ID
 BILL DATE
 TAX YEAR

 VBRA730.
 07/18/2023
 2023-2024

TAXES UNPAID AFTER THE DUE DATE ARE DELINQUENT. MAXIMUM INTEREST AS ALLOWED BY LAW WILL BE CHARGED IN ADDITION TO A COLLECTORS FEE OF 8%. YOUR COOPERATION IS GREATLY APPRECIATED.

Description: LAND & DWELLING

TAX BILL

Location: 86 CANAL DR

CHASTANT PATRICK 86 CANAL DR READSBORO VT 05350 
 SPAN # 513-161-10088
 SCL CODE: 161

 TOTAL PARCEL ACRES
 0.13

FOR INCOME TAX PURPOSES

ASSESSED VALUE		NONHOMESTEAD
REAL	63,800	63,800
TOTAL TAXABLE VALUE	63,800	63,800
GRAND LIST VALUES	638.00	638.00

$\succeq$	MUNICIPAL TA	AXES							EDUCAT	TON	TAXES	3		$\longrightarrow$
TAX RATE NAME	TAX RATE	x GRAND	LIST =	TAXES	TAX	RATE	NAME		AX RAT			ND LIS	ST =	TAXES
Municipal Local Agreement	1.0189 0.0103		38.00= 38.00=	650.04 6.57		OMESTE	AD EDU	CATION	1.43	91		x638.	0 0=	918.15
								erse side fo calculation						
						Payme	nts	TO	AL ED	UCA'	TION	TAX		918.15
					1	09/	10/202		ON ST					
					2	12/	10/202	3		T/AX	K SU	MMAR	Y	
					2	02/	10/202	4	Muni	cipa	al +	Edu	catio	n
	TOTAL MUNI	CIPAL T	AX	656.61	3	03/	10/202				TAX			1,574.76
M	UNICIPAL STAT				4	05/	10/202							
	MUNICIPAL NE	T TAX D	UE					TOTAL	NET	TAX	DUE			,

#### DETACH THE STUBS BELOW AND RETURN WITH YOUR PAYMENT

### TOWN OF READSBORO TAX YEAR 023-2024

1ST PAYMENT DUE

09/10/2023

OWNER NAME

CHASTANT PATRICK

PARCEL ID

VBRA730.

AMOUNT
DUE

AMOUNT
PAID

Bal

### TOWN OF READSBORO

**TAX YEAR** 023-2024

2NE	PAYMENT DUE
12/	10/2023
	OWNER NAME
CHASTA	NT PATRICK
	PARCEL ID
VBRA730	).
AMOUNT	
DUE	
AMOUNT	0.00
PAID	0.00
Bal	
Due	

### TOWN OF READSBORO TAX YEAR023-2024

3RD PAYMENT DUE

03/10/2024

OWNER NAME

CHASTANT PATRICK

PARCEL ID

VBRA730.

AMOUNT
DUE

AMOUNT
PAID

Bal
Due

### TOWN OF READSBORO TAX YEAR 2023-2024

<b>4</b> TH	PAYMENT	DUE				
05,	05/10/2024					
C	WNER NAM	E				
CHASTANT	PATRICK					
	PARCEL I	D				
VBRA730.	,					
AMOUNT						
DUE						
TRUOMA		0.00				
PAID		0.00				
Bal		•				
Due						



Due







#### TOWN OF READSBORO

#### PO BOX 187

#### READSBORO VT 05350 clerk@readsborovt.org (802) 423-5405

Turn over to the new owner if you have sold this property.

 PARCEL ID
 BILL DATE
 TAX YEAR

 T01X900.
 07/18/2023
 2023-2024

TAXES UNPAID AFTER THE DUE DATE ARE DELINQUENT. MAXIMUM INTEREST AS ALLOWED BY LAW WILL BE CHARGED IN ADDITION TO A COLLECTORS FEE OF 8%. YOUR COOPERATION IS GREATLY APPRECIATED.

Description: LAND & DWELLING Location: 1783 VT ROUTE 100

TAX BILL

CHOQUETTE MICHAEL 1783 ROUTE 100 READSBORO VT 05350 HOUSESITE TAX INFORMATION
SPAN # 513-161-10097 SCL CODE: 161
TOTAL PARCEL ACRES 1.00
HOUSESITE VALUE 99,900
HOUSESITE EDUCATION TAX 1,322.38
HOUSESITE MUNICIPAL TAX 1,028.17
HOUSESITE TOTAL TAX 2,350.55

FOR INCOME TAX PURPOSES

ASSESSED VALUE			HOMESTEA	D	NONHOMESTEAD			
REAL		129,400		99,900			29,500	)
TOTAL TAXABLE	E VALUE	129,400		99,900			29,500	
GRAND LIST	VALUES	1,294.00		999.00			295.00	)
TAX RATE NAME	MUNICIPAL T TAX RATE	AXES x GRAND LIST =	TAXES	TAX RATE NAME	EDUC TAX F	CATION TAXES	ND LIST =	TAXES
Municipal Local Agreement	1.0189 0.0103	x1,294.00= x1,294.00=					x999.00= x295.00=	1,322.38 424.53
				Payments 1 09/10/2023	TOTAL EDUCATION	EDUCATION STATE PAYI	MENT	1,746.91
				2 12/10/2023 3 03/10/2024	Mui	TAX SU		
ı	TOTAL MUNI MUNICIPAL STA MUNICIPAL NE		1,331.77	4 05/10/2024		TOTAL TAX IE PAYMENT ET TAX DUE		3,078.68

#### DETACH THE STUBS BELOW AND RETURN WITH YOUR PAYMENT

### TOWN OF READSBORO TAX YEAR 023-2024

1ST_	PAYMENT D	UE
09/1	10/2023	
(	OWNER NAME	
CHOQUETT	E MICHAEL	
1	PARCEL ID	
T01X900.		
AMOUNT		
DUE		
AMOUNT		0.00
PAID		0.00
Bal		
Due		

### TOWN OF READSBORO TAX YEAR 023-2024

2NE	PAYMENT DUE
12/	10/2023
	OWNER NAME
CHOQUET	TTE MICHAEL
	PARCEL ID
T01X900	).
AMOUNT	
DUE	
AMOUNT	0.00
PAID	
Bal	
Due	

### TOWN OF READSBORO TAX YEAR023-2024

3RD PAYMENT DUE

03/10/2024

OWNER NAME
CHOQUETTE MICHAEL

PARCEL ID

T01X900.

AMOUNT
DUE

AMOUNT
PAID

Bal
Due

<b>4</b> TH	PAYMENT	DUE '
05,	/10/2024	
C	WNER NAME	E
CHOQUETT	E MICHAEL	
	PARCEL II	)
T01X900.	,	
TRUOMA		
DUE		
AMOUNT		0.00
PAID		0.00
Bal		
Due		









#### TOWN OF READSBORO

#### PO BOX 187

#### READSBORO VT 05350 clerk@readsborovt.org (802) 423-5405

Turn over to the new owner if you have sold this property.

PARCEL ID BILL DATE | TAX YEAR T27X100. 07/18/2023 2023-2024

TAXES UNPAID AFTER THE DUE DATE ARE DELINQUENT. MAXIMUM INTEREST AS ALLOWED BY LAW WILL BE CHARGED IN ADDITION TO A COLLECTORS FEE OF 8%. YOUR COOPERATION IS GREATLY APPRECIATED.

Description: LAND & DWELLING Location: 231 FREEZING HOLE DR

TAX BILL

SPAN # 513-161-10178 TOTAL PARCEL ACRES

SCL CODE: 161 12.50

CHRISTIAN MARTIN D. CHRISTIAN SUSAN В.

7 JUNIPER DRIVE GRANBY CT 06038

FOR INCOME TAX PURPOSES

ASSESSED V	ALUE	NONHOMESTEAD
REAL	218,700	218,700
TOTAL TAXABLE VALUE	218,700	218,700
GRAND LIST VALUES	2,187.00	2,187.00

MUNICIPAL TAXES					EDUCATION TAXES					$\overline{}$		
TAX RATE NAME	TAX RATE	x GRAND	LIST =	TAXES	TAX	RATE	NAME	TAX	RATE	x GRA	ND LIST =	TAXES
Municipal Local Agreement	1.0189 0.0103	•	87.00= 87.00=	2,228.32 22.53		OMESTE	AD EDU	CATION	1.4391	х	2,187.00=	3,147.31
								erse side for calculation :				
						Payme	nts	TOTA	L EDUC	CATION	TAX	3,147.31
					1	09/	10/202	3 EDUCATIO EDUCAT				
					2	12/2	10/202				MMARY	
								M	unici	pal +	Educat	ion
	TOTAL MUNI	СТРАТ. Т	'AX	2,250.85	3	03/3	10/202	4	TOTA	L TAX		5,398.16
м	UNICIPAL STAT			,	4	05/	10/202	TOTAL ST	ATE PA	YMENT	ı	
	MUNICIPAL NE	TAX D	UE			03/.	10/202	TOTAL	NET T	X DUE		

#### DETACH THE STUBS BELOW AND RETURN WITH YOUR PAYMENT

#### TOWN OF READSBORO **TAX YEAR** 023-2024

1ST	P	AYMENT	DUE
09/1	L O	/2023	
(	)W	NER NAM	Æ
CHRISTIA	N	MARTIN	D.
1	P <i>I</i>	ARCEL II	
T27X100.			
AMOUNT			
DUE			
TUNOMA			0.00
PAID			<b>0.00</b>
Bal		•	
Due			,

#### TOWN OF READSBORO **TAX YEAR** 023-2024

2NE	P	AYMENT	DUE		
12/	10,	/2023			
	OWN	IER NAM	Œ		
CHRIST	IAN	MARTIN	D.		
	PA	RCEL I	D		
T27X100.					
AMOUNT					
DUE					
TRUOMA			0.00		
PAID					
Bal					
Due					

#### TOWN OF READSBORO **TAX YEAR**023-2024

3RI	P	AYMENT	DUE				
03,	/10	)/2024					
	OWNER NAME						
CHRISTI	AN	MARTIN	D.				
	P	ARCEL I	D				
T27X10	0.						
AMOUNT							
DUE							
AMOUNT			0.00				
PAID			0.00				
Bal							
Due							

ر









#### TOWN OF READSBORO

#### PO BOX 187

#### READSBORO VT 05350 clerk@readsborovt.org (802) 423-5405

Turn over to the new owner if you have sold this property.

PARCEL ID BILL DATE | TAX YEAR ALPS020.235 07/18/2023 2023-2024

TAXES UNPAID AFTER THE DUE DATE ARE DELINQUENT. MAXIMUM INTEREST AS ALLOWED BY LAW WILL BE CHARGED IN ADDITION TO A COLLECTORS FEE OF 8%. YOUR COOPERATION IS GREATLY APPRECIATED.

Description: LAND

Location: ALPENWALD LANE

TAX BILL

CHRISTIE KEITH JR & LINDA 71 GREAT HILL RD

PORTLAND CT 06480

SPAN # 513-161-10165 SCL CODE: 161 TOTAL PARCEL ACRES 1.70

FOR INCOME TAX PURPOSES

ASSESSED	VALUE		NONHOMESTEAD
REAL	10,700		10,700
TOTAL TAXABLE VALUE	10,700		10,700
GRAND LIST VALUES	107.00		107.00
MUNICIPA	L TAXES		EDUCATION TAXES
תא איד איז איד איז	ידי ע בים אור ז. דכיי −	TAYES TAY DATE MAME	TAY DATE - CDAND LICT - TAYED

MUNICIPAL TAXES									CUCS	ATTON	TAXE	S		$\overline{}$
TAX RATE NAME		K GRAND I	LIST =	TAXES	TAX	RATE	NAME		AX R		x GRA		ST =	TAXES
Municipal Local Agreement	1.0189 0.0103		7.00= 7.00=	109.00 1.10	NONHO	OMESTE	AD EDU	JCATION	1.	. 4391		x107.	.00=	153.98
								rerse side fo						
					1	<b>Payme</b>	nts 10/202		ION	STAT		MENT		153.98
					2	12/	10/202			17.	X SU	MMAR	Y cation	
м	TOTAL MUNIC			110.10	3		10/202	TOTAL :			L TAX			264.08
M	MUNICIPAL NET				4	05/	10/202	TOTA	L NE	T TA	X DUE	:		

#### DETACH THE STUBS BELOW AND RETURN WITH YOUR PAYMENT

#### TOWN OF READSBORO **TAX YEAR** 023-2024

1ST	PAYMENT DUE				
09/1	10/2023				
	WNER NAME				
CHRISTIE	KEITH JR & LINDA				
PARCEL ID					
ALPS020.235					
AMOUNT					
DUE					
TUONA	0.00				
PAID					
Bal	_				

### TOWN OF READSBORO

**TAX YEAR** 023-2024

PAYMENT DUE
10/2023
OWNER NAME
IE KEITH JR & LINDA
PARCEL ID
0.235
0.00
0.00

#### TOWN OF READSBORO

TAX YEAR023-2024

3RI	PAYMENT DUE						
03/10/2024							
	OWNER NAME						
CHRISTI	E KEITH JR & LINDA						
	PARCEL ID						
ALPS02	0.235						
AMOUNT							
DUE							
AMOUNT	0.00						
PAID	0.00						
Bal							
Due							

#### TOWN OF READSBORO **TAX YEAR** 2023-2024

<b>4</b> TH	PAYMENT DUE
05	/10/2024
C	WNER NAME
CHRISTIE	KEITH JR & LINDA
	PARCEL ID
ALPS020	.235
AMOUNT	
DUE	
AMOUNT	0.00
PAID	0.00
Bal	
Due	



Due







### TOWN OF READSBORO

#### PO BOX 187

#### READSBORO VT 05350 clerk@readsborovt.org (802) 423-5405

Turn over to the new owner if you have sold this property.

SCL CODE: 161

11.00

PARCEL ID	BILL DATE	TAX YEAR
T14X450.06	07/18/2023	2023-2024
(		

TAXES UNPAID AFTER THE DUE DATE ARE DELINQUENT. MAXIMUM INTEREST AS ALLOWED BY LAW WILL BE CHARGED IN ADDITION TO A COLLECTORS FEE OF 8%. YOUR COOPERATION IS GREATLY APPRECIATED.

Description: LAND

Location: WEST HILL DR

TAX BILL

SPAN # 513-161-10167 TOTAL PARCEL ACRES

CHUSID JUDITH F. BARRY CHUSID

BARRI CHUSID

60 WEST 13TH STREET, SUITE A

NEW YORK CITY NY 10011

VALUES	388.00							388.00	
MUNICIPAL TA	AXES				E	UCATION	TAXE	S	
TAX RATE	x GRAND LIST =	TAXES	TAX RATE	NAME	TAX	RATE	x GRA	ND LIST =	TAXES
1.0189	x388.00=	395.31							
0.0103	x388.00=	4.00	NONHOMEST	EAD EDUCA	TION	1.4391		x388.00=	558.37
			Paym	ents	TOTA	L EDUC	ATION	TAX	558.37
			1 09	/10/2023					
					EDUCAT	ION NE	г тах	DUE	
			2 12.	/10/2023		ΤΆ	X SU	MMARY	
					M	unicip	al +	Education	
		200 21		/10/2024		TOTAL	TAX		957.68
		399.31			TOTAL ST	יאיי די די	VMENT.		
UNICIPAL STAT	E PAYMENT		4 05	/10/2024					
MUNICIPAL NE	T TAX DUE				TOTAL	NET TAX	K DUE		
	MUNICIPAL TAX RATE  1.0189 0.0103  TOTAL MUNI	MUNICIPAL TAXES TAX RATE x GRAND LIST =  1.0189 x388.00=	MUNICIPAL TAXES	MUNICIPAL TAXES	MUNICIPAL TAXES   TAX RATE   X GRAND LIST = TAXES   TAX RATE   NAME	MUNICIPAL TAXES	MUNICIPAL TAXES	MUNICIPAL TAXES TAX RATE x GRAND LIST = TAXES  1.0189	MUNICIPAL TAXES TAX RATE x GRAND LIST = TAXES  1.0189 x388.00= 395.31 0.0103 x388.00= 4.00 NONHOMESTEAD EDUCATION 1.4391 x388.00=  See reverse side for education tax rate calculation information.  Payments 1 09/10/2023 EDUCATION STATE PAYMENT EDUCATION NET TAX DUE 2 12/10/2023 TAX SUMMARY Municipal + Education TOTAL MUNICIPAL TAX JNICIPAL STATE PAYMENT  4 05/10/2024 TOTAL STATE PAYMENT

#### DETACH THE STUBS BELOW AND RETURN WITH YOUR PAYMENT

### TOWN OF READSBORO TAX YEAR 023-2024

1ST	PAYM	ENT :	DUE
09/2	L0/202	23	
(	WNER	NAM	E
CHUSID	JUDITH	F.	
	PARCE	L ID	
T14X450.	06		
AMOUNT			
DUE			
TUNOMA			0.00
PAID			0.00
Bal			
Due			

### TOWN OF READSBORO TAX YEAR 023-2024

	7 1EMX 023-2024
2NE	PAYMENT DUE
12/	10/2023
	OWNER NAME
CHUSID	JUDITH F.
	PARCEL ID
T14X450	0.06
AMOUNT	
DUE	
TUUOMA	0.00
PAID	0.00
Bal	
Due	<i></i>

### TOWN OF READSBORO TAX YEAR023-2024

3RI	PAYMEN	T DUE
03,	/10/2024	1
	OWNER N	AME
CHUSID	JUDITH	F.
	PARCEL	ID
T14X45	0.06	
AMOUNT		
DUE		
AMOUNT		0.00
PAID		0.00
Bal		
Due		

4TH	PAYME	NT	DUE							
05/10/2024										
OWNER NAME										
CHUSID	JUDITH	F.								
	PARCEL	II	)							
T14X450	.06									
AMOUNT										
DUE										
THUOMA			0.00							
PAID			0.00							
Bal										
Due										









123005293

#### TOWN OF READSBORO

#### PO BOX 187

#### READSBORO VT 05350 clerk@readsborovt.org (802) 423-5405

Turn over to the new owner if you have sold this property.

PARCEL ID	BILL DATE	TAX YEAR
T26X550.	07/18/2023	2023-2024

TAXES UNPAID AFTER THE DUE DATE ARE DELINQUENT. MAXIMUM INTEREST AS ALLOWED BY LAW WILL BE CHARGED IN ADDITION TO A COLLECTORS FEE OF 8%. YOUR COOPERATION IS GREATLY APPRECIATED.

Description: LAND & DWELLING Location: 1111 FREEZING HOLE DR

TAX BILL

CIVITELLO ANDREW M. JR. CIVITELLO VALERIE A. 155 COUNTY ROAD GUILFORD CT 06437 

 SPAN # 513-161-10128
 SCL CODE: 161

 TOTAL PARCEL ACRES
 12.13

FOR INCOME TAX PURPOSES

ASSESSED VA	LUE	NONHOMESTEAD
REAL	351,000	351,000
TOTAL TAXABLE VALUE	351,000	351,000
GRAND LIST VALUES	3,510.00	3,510.00
MUNICIPAL T	AXES	EDUCATION TAXES

$\succeq$	MUNICIPAL TA	XES						E	DUCATIO	TAXE:	S	
TAX RATE NAME		x GRAND	LIST =	TAXES	TAX	RATE	NAME		K RATE		ND LIST	= TAXES
Municipal Local Agreement	1.0189 0.0103		10.00= 10.00=	3,576.33 36.15		OMESTE.	AD EDU	JCATION	1.4391	х	3,510.00=	= 5,051.24
					See reverse side for education tax rate calculation information.							
						Payme	nts	TOTA	L EDUC	ATION	TAX	5,051.24
					1		10/202		ON STAT			
					2	12/	10/202	_			MMARY Educa	tion
	TOTAL MUNI	CIPAL T	'AX	3,612.48	3	03/	10/202	2.4	TOTA	L TAX	Educa	8,663.72
м	UNICIPAL STAT MUNICIPAL NE				4	05/	10/202		TATE PA NET TA			

#### DETACH THE STUBS BELOW AND RETURN WITH YOUR PAYMENT

### TOWN OF READSBORO TAX YEAR 023-2024

O9/10/2023

OWNER NAME
CIVITELLO ANDREW M. JR.

PARCEL ID

T26X550.

AMOUNT
DUE

AMOUNT
PAID

Bal
Due

## TOWN OF READSBORO TAX YEAR 023-2024

2ND PAYMENT DUE

12/10/2023

OWNER NAME

PARCEL ID
T26X550.

AMOUNT
DUE

CIVITELLO ANDREW M. JR.

# AMOUNT DUE AMOUNT PAID Bal Due

### TOWN OF READSBORO TAX YEAR023-2024

3RI	) ]	PAYMI	EΝ	T I	OUE	
03,	/1	0/20	24			
	O	WNER	N.	AMI	C	
CIVITEL	LO	ANDRI	ΕW	Μ.	JR.	
	P	ARCE	L	ID		
T26X55	0.					
AMOUNT						
DUE						
AMOUNT					0.00	١
PAID					0.00	,
Bal						
Due						ر

<b>4</b> TH	PAYMENT DUE
05,	/10/2024
C	WNER NAME
CIVITELL	O ANDREW M. JR.
	PARCEL ID
T26X550.	,
AMOUNT	
DUE	
AMOUNT	0.00
PAID	0.00
Bal	
Due	









123007163

#### TOWN OF READSBORO

#### PO BOX 187

#### READSBORO VT 05350 clerk@readsborovt.org (802) 423-5405

Turn over to the new owner if you have sold this property.

 PARCEL ID
 BILL DATE
 TAX YEAR

 ALPS070.046
 07/18/2023
 2023-2024

TAXES UNPAID AFTER THE DUE DATE ARE DELINQUENT. MAXIMUM INTEREST AS ALLOWED BY LAW WILL BE CHARGED IN ADDITION TO A COLLECTORS FEE OF 8%. YOUR COOPERATION IS GREATLY APPRECIATED.

Description: LAND

Location: VT ROUTE 100

TAX BILL

CLARK 111 ARCHIBALD

PO BOX 283

NEWFANE VT 05345

 SPAN # 513-161-10600
 SCL CODE: 161

 TOTAL PARCEL ACRES
 5.30

FOR INCOME TAX PURPOSES

ASSESSED VA	LUE	NONHOMESTEAD
REAL	13,800	13,800
	12.000	10.000
TOTAL TAXABLE VALUE	13,800	13,800
GRAND LIST VALUES	138.00	138.00
MUNICIPAL T	AXES	EDUCATION TAXES

MUNICIPAL TAXES									ED	UCATIO	ON T	AXES	3		
TAX RATE NAME	TAX RATE	x GRAND	LIST =	TAXES	TAX	RATE	NAME		TAX	RATE	x (	GRAN	D LIST	=	TAXES
Municipal Local Agreement	1.0189 0.0103		38.00= 38.00=	140.58 1.42		OMESTE	AD EDU	CATION		1.4391			x138.00	=	198.60
					See reverse side for education tax rate calculation information.										
						Payme	nts	<del>-</del> -	TOTA	L EDU	CATI	ION	TAX		198.60
					1	09/	10/202	J		N STA ION N					
					2	12/	10/202	3	M				MMARY Educa	tion	
	TOTAL MUNI	CIPAL T	AX	142.00	3	03/	10/202	4	, Çı	TOT	_		Educa	CLOII	340.60
M	UNICIPAL STAT	E PAYME	NT		4	05/	10/202	TOTA:	L ST	ATE P	AYMI	ENT			
	MUNICIPAL NE	TAX D	UE			30,			TAL 1	NET T	AX I	OUE			

#### DETACH THE STUBS BELOW AND RETURN WITH YOUR PAYMENT

### TOWN OF READSBORO TAX YEAR 023-2024

1ST PAYMENT DUE

09/10/2023

OWNER NAME

CLARK 111 ARCHIBALD

PARCEL ID

ALPS070.046

AMOUNT
DUE

AMOUNT
PAID

Bal

### TOWN OF READSBORO TAX YEAR 023-2024

2NE	PA	MEN'	ľ	DUE
12/	10/2	2023		
	OWNE	R NA	/W	Œ
CLARK 1	111	ARCHI	ΒZ	ALD
	PAR	CEL	I	D
ALPS070	0.046			
AMOUNT				
DUE				
AMOUNT				0.00
PAID				
Bal				
Due				

### TOWN OF READSBORO TAX YEAR023-2024

3RI	P	AYMEN	T	DUE
03	/10	)/2024		
	OW	NER N	ΑN	Æ
CLARK 1	11	ARCHI	BA	LD
	P	ARCEL	I	D
ALPS07	0.0	46		
AMOUNT				
DUE				
AMOUNT				0.00
PAID				0.00
Bal				
Due				

# TOWN OF READSBORO TAX YEAR 2023-2024

4TH	I	PAY	MEN	ΙΤ	DUE	:	
05	/1	0/2	202	4			
C	(WC	NER	N/	ME	ī.		
CLARK 11	1	AR	CHIE	BAL	D		
	P#	ARC	EL	ID	)		
ALPS070	.04	16					
AMOUNT							
DUE							
AMOUNT					Λ	0.0	
PAID					0.	00	
Bal							
Due							J



Due







#### TOWN OF READSBORO

#### PO BOX 187

#### READSBORO VT 05350 clerk@readsborovt.org (802) 423-5405

Turn over to the new owner if you have sold this property.

PARCEL ID BILL DATE TAX YEAR ALPS080.081 07/18/2023 2023-2024

TAXES UNPAID AFTER THE DUE DATE ARE DELINQUENT. MAXIMUM INTEREST AS ALLOWED BY LAW WILL BE CHARGED IN ADDITION TO A COLLECTORS FEE OF 8%. YOUR COOPERATION IS GREATLY APPRECIATED.

Description: LAND

Location: VT ROUTE 100

TAX BILL

CLARK 111 ARCHIBALD

PO BOX 283

NEWFANE VT 05345

SPAN # 513-161-10464 SCL CODE: 161 TOTAL PARCEL ACRES 2.00

FOR INCOME TAX PURPOSES

ASSESSED V	ALUE	NONHOMESTEAD
REAL	14,000	14,000
TOTAL TAXABLE VALUE	14,000	14,000
GRAND LIST VALUES	140.00	140.00

	MUNICIPAL T	AXES						Ei	UCATIO	N TAXE	S	
TAX RATE NAME	TAX RATE	x GRAND	LIST =	TAXES	TAX	RATE	NAME	TAX	RATE	x GRA	AND LIST =	TAXES
Municipal	1.0189	x1	40.00=	142.65								
Local Agreement	0.0103	x1	40.00=	1.44	NONH	OMESTE	AD EDU	CATION	1.4391		x140.00 =	201.47
						_		erse side for calculation :				
						Payme	nts	TOTA	L EDUC	CATION	TAX	201.47
					1	09/	10/202	3 EDUCATIO	N STA	re Pay	MENT	
								EDUCAT	ION NI	ET TA	K DUE	
					2	12/	10/202	3	11	AX SU	JMMARY	
								M	unici	pal +	- Education	
	TOTAL MUNI	CTDAT TO	אי	144.09	3	03/	10/202	4	TOTA	L TAX	•	345.56
м	UNICIPAL STAT			111.09	4	0.5.7	10/000	TOTAL ST	ATE P	AYMENT	r	
24	MUNICIPAL NE				-1	05/	10/202	TOTAL	NET TA	AX DUE	2	
			<u> </u>									

#### DETACH THE STUBS BELOW AND RETURN WITH YOUR PAYMENT

#### TOWN OF READSBORO TAX YEAR 023-2024

1ST	PAYMENT DUE
09/	10/2023
(	OWNER NAME
CLARK 11	1 ARCHIBALD
	PARCEL ID
ALPS080.	081
AMOUNT	
DUE	
TUNOMA	0.00
PAID	0.00
Bal	

### TOWN OF READSBORO

**TAX YEAR** 023-2024

2NE	PAYMENT DUE
12/	10/2023
	OWNER NAME
CLARK 1	111 ARCHIBALD
	PARCEL ID
ALPS080	0.081
AMOUNT	
DUE	
AMOUNT	0.00
PAID	0.00
Bal	
Due	,

#### TOWN OF READSBORO **TAX YEAR**023-2024

3RI	PAYMENT DUE
03.	/10/2024
	OWNER NAME
CLARK 1	11 ARCHIBALD
	PARCEL ID
ALPS08	0.081
AMOUNT	
DUE	
AMOUNT	0.00
PAID	0.00
Bal	
Due	
Due	

#### TOWN OF READSBORO **TAX YEAR** 2023-2024

4TH	PAYMENT	DUE \
05	/10/2024	
0	WNER NAME	1
CLARK 11	1 ARCHIBALD	
	PARCEL ID	)
ALPS080	.081	
AMOUNT		
DUE		
AMOUNT		0.00
PAID		0.00
Bal		·
Due		



Due







#### TOWN OF READSBORO

PO BOX 187

#### READSBORO VT 05350 clerk@readsborovt.org (802) 423-5405

Turn over to the new owner if you have sold this property.

PARCEL ID BILL DATE TAX YEAR VJRV100. 07/18/2023 2023-2024

TAXES UNPAID AFTER THE DUE DATE ARE DELINQUENT. MAXIMUM INTEREST AS ALLOWED BY LAW WILL BE CHARGED IN ADDITION TO A COLLECTORS FEE OF 8%. YOUR COOPERATION IS GREATLY APPRECIATED.

Description: LAND & DWELLING Location: 27 GRINKA FARM DR

TAX BILL

CLARK CHRISTOPHER CLARK CHARLOTTE 27 GRINKA FARM DRIVE READSBORO VT 05350

HOUSESITE TAX INFORMATION SPAN # 513-161-10168 SCL CODE: 161 TOTAL PARCEL ACRES 1.30 HOUSESITE VALUE 102,500 HOUSESITE EDUCATION TAX 1,356.79 HOUSESITE MUNICIPAL TAX 1,054.93 HOUSESITE TOTAL TAX 2,411.72

FOR INCOME TAX PURPOSES

	ASSESSED VA	LUE		HOMESTEA	D			
REAL		102,500		102,500				
TOTAL TAXABLE	VALUE	102,500		102,500				
GRAND LIST	VALUES	1,025.00		1,025.00				
TAX RATE NAME	MUNICIPAL T TAX RATE	AXES x GRAND LIST =	TAXES	TAX RATE NAME	EDU TAX 1	CATION RATE 2	TAXES  K GRAND LIST =	TAXES
Municipal Local Agreement	1.0189 0.0103	x1,025.00= x1,025.00=	1,044.37 10.56	HOMESTEAD EDUCATIO	N 1	.3237	x1,025.00=	1,356.79
					se side for e alculation in			
				Payments	TOTAL	EDUCA	TION TAX	1,356.79
				1 09/10/2023	EDUCATION EDUCATION		PAYMENT TAX DUE	
				2 12/10/2023	Mu		X SUMMARY al + Educati	on
		CTD17 M14	1,054.93	3 03/10/2024		TOTAL		2,411.72
MI	TOTAL MUNI UNICIPAL STA		1,004.93	4 05/10/2024	TOTAL STA	TE PAY	MENT	
	MUNICIPAL NE			4 05/10/2024	TOTAL N	ET TAX	DUE	
	DE	PACH THE STIES	BELOW AND	DETILON WITH VO	ID DAVMENT			

#### TOWN OF READSBORO **TAX YEAR** 023-2024

1ST	PAYMENT DUE				
09/10/2023					
	OWNER NAME				
CLARK CH	RISTOPHER				
PARCEL ID					
VJRV100.					
AMOUNT					
DUE					
TUUOMA	0.00				
PAID	0.00				
Bal					
Due					

#### TOWN OF READSBORO **TAX YEAR** 023-2024

2NI	PAYMENT DUE
ZIIL	PAIMENI DOE
12/	10/2023
	OWNER NAME
CLARK (	CHRISTOPHER
	PARCEL ID
VJRV100	).
AMOUNT	
DUE	
TRUOMA	0.00
PAID	
Bal	_
Due	

#### TOWN OF READSBORO **TAX YEAR**023-2024

PAYMENT DUE
/10/2024
OWNER NAME
HRISTOPHER
PARCEL ID
0.
0.00
0.00

<b>4</b> TH	PAYMENT DUE
05,	/10/2024
C	WNER NAME
CLARK CH	RISTOPHER
	PARCEL ID
VJRV100.	•
AMOUNT	
DUE	
AMOUNT	0.00
PAID	0.00
Bal	
Due	











#### TOWN OF READSBORO

#### PO BOX 187

#### READSBORO VT 05350 clerk@readsborovt.org (802) 423-5405

Turn over to the new owner if you have sold this property.

PARCEL ID	BILL DATE	TAX YEAR
ALPS020.116	07/18/2023	2023-2024

TAXES UNPAID AFTER THE DUE DATE ARE DELINQUENT. MAXIMUM INTEREST AS ALLOWED BY LAW WILL BE CHARGED IN ADDITION TO A COLLECTORS FEE OF 8%. YOUR COOPERATION IS GREATLY APPRECIATED.

Description: LAND

Location: BERGRUCKEN LANE

TAX BILL

CLARK FORREST & MARGARET

C/O CONSERVATOR P.O.BOX 1381 HEBRON CT 06248 

 SPAN # 513-161-10169
 SCL CODE: 161

 TOTAL PARCEL ACRES
 1.10

FOR INCOME TAX PURPOSES

ASSESSED	VALUE	NONHOMESTEAD
REAL	11,000	11,000
TOTAL TAXABLE VALUE	11,000	11,000
GRAND LIST VALUES	110.00	110.00

MUNICIPAL TAXES								I	DUCAT:	ON 1	'AXES		
TAX RATE NAME	TAX RATE	x GRAND	LIST =	TAXES	TAX	RATE	NAME	TA	X RATE	×	GRAN	D LIST =	TAXES
Municipal	1.0189	x1	10.00=	112.05									
Local Agreement	0.0103	x1	10.00=	1.13	NONHO	MESTE	AD EDU	CATION	1.439	1		x110.00=	158.30
						-		erse side fo calculation			ì.		
					1	Payme	nts	TOT	AL ED	JCAT	ION	TAX	158.30
					1	09/	10/202	EDUCATI	ON ST	ATE	PAYM	ENT	
								EDUCA	TION	NET	TAX	DUE	
					2	12/	10/202	3		TAX	SUM	MARY	
									Munic	ipa	1 +	Education	
	TOTAL MUNI	CTDAT TO	אַע	113.18	3	03/	10/202	4	TO	'AL	TAX		271.48
м	UNICIPAL STA			113.10	4			TOTAL S	TATE	PAYM	ENT		
M	MUNICIPAL NE				-1	05/	10/202		NET '	TAX	TUE		
	MONICIPAL NE	I IAA D	OE.					IOIAL	1421		208		

#### DETACH THE STUBS BELOW AND RETURN WITH YOUR PAYMENT

### TOWN OF READSBORO TAX YEAR 023-2024

1ST	PAYMENT DUE					
09/	09/10/2023					
(	OWNER NAME					
CLARK FO	RREST & MARGARET					
	PARCEL ID					
ALPS020.116						
AMOUNT						
DUE						
TUNOMA	0.00					
PAID	0.00					
Bal						
Due						

### TOWN OF READSBORO TAX YEAR 023-2024

$\overline{}$	
2NE	PAYMENT DUE
12/	10/2023
	OWNER NAME
CLARK I	FORREST & MARGARET
	PARCEL ID
ALPS020	0.116
AMOUNT	
DUE	
TUUOMA	0.00
PAID	0.00
Bal	
Due	

### TOWN OF READSBORO TAX YEAR023-2024

3RI	PAYMENT DUE
03,	/10/2024
	OWNER NAME
CLARK F	ORREST & MARGARET
	PARCEL ID
ALPS02	0.116
AMOUNT	
DUE	
AMOUNT	0.00
PAID	0.00
Bal	
Due	

<b>4</b> TH	PAYMENT DUE
05	/10/2024
	WNER NAME
CLARK FO	RREST & MARGARET
	PARCEL ID
ALPS020	.116
AMOUNT	
DUE	
AMOUNT	0.00
PAID	0.00
Bal	
Due	









### TOWN OF READSBORO

#### PO BOX 187

#### READSBORO VT 05350 clerk@readsborovt.org (802) 423-5405

Turn over to the new owner if you have sold this property.

PARCEL ID BILL DATE TAX YEAR T23X430.01 07/18/2023 2023-2024

TAXES UNPAID AFTER THE DUE DATE ARE DELINQUENT. MAXIMUM INTEREST AS ALLOWED BY LAW WILL BE CHARGED IN ADDITION TO A COLLECTORS FEE OF 8%. YOUR COOPERATION IS GREATLY APPRECIATED.

Description: LAND & DWELLING Location: 1084 KING HILL RD

TAX BILL

CLARKE JR RUSSELL B 1084 KING HILL RD READSBORO VT 05350

HOUSESITE TAX INFORMATION SPAN # 513-161-10727 SCL CODE: 161

TOTAL PARCEL ACRES 41.13 HOUSESITE VALUE 310,200 HOUSESITE EDUCATION TAX 4,106.12 HOUSESITE MUNICIPAL TAX 3,192.58 HOUSESITE TOTAL TAX 7,298.70

FOR INCOME TAX PURPOSES

	ASSESSED VAI	.UE		HOMESTEA	AD
REAL		389,900		389,900	
TOTAL TAXABLE	: VALUE	389,900		389,900	
GRAND LIST	VALUES	3,899.00		3,899.00	
	MUNICIPAL TA				EDUCATION TAXES
TAX RATE NAME  Municipal  Local Agreement	1.0189 0.0103	x3,899.00= x3,899.00=	3,972.69 40.16	See rever	TAX RATE x GRAND LIST = TAXE  ON 1.3237 x3,899.00= 5,161.  rse side for education calculation information.
				Payments	TOTAL EDUCATION TAX 5,161.3
				1 09/10/2023	EDUCATION STATE PAYMENT EDUCATION NET TAX DUE
				2 12/10/2023	TAX SUMMARY Municipal + Education
M	TOTAL MUNICUNICIPAL STATE	E PAYMENT	4,012.85	3 03/10/2024 4 05/10/2024	TOTAL TAX 9,173.9

#### TOWN OF READSBORO **TAX YEAR** 023-2024

$\overline{}$	
1ST	PAYMENT DUE
09/	10/2023
(	OWNER NAME
CLARKE J	R RUSSELL B
	PARCEL ID
T23X430.	01
AMOUNT	
DUE	
TOUOMA	0.00
PAID	
Bal	
Due	

#### TOWN OF READSBORO **TAX YEAR** 023-2024

2NI	PAYMENT DUE					
12/	12/10/2023					
	OWNER NAME					
CLARKE	JR RUSSELL B					
	PARCEL ID					
T23X430	0.01					
AMOUNT						
DUE						
TUUOMA	0.00					
PAID	0.00					
Bal						
Due						

#### TOWN OF READSBORO **TAX YEAR**023-2024

E
.00
• • •

<b>4</b> TH	PAYMENT DUE
05,	/10/2024
C	WNER NAME
CLARKE J	R RUSSELL B
	PARCEL ID
T23X430.	.01
AMOUNT	
DUE	
AMOUNT	0.00
PAID	0.00
Bal	
Due	











#### TOWN OF READSBORO

#### PO BOX 187

#### READSBORO VT 05350 clerk@readsborovt.org (802) 423-5405

Turn over to the new owner if you have sold this property.

PARCEL ID	BILL DATE	TAX YEAR
VTNL069.	07/18/2023	2023-2024

TAXES UNPAID AFTER THE DUE DATE ARE DELINQUENT. MAXIMUM INTEREST AS ALLOWED BY LAW WILL BE CHARGED IN ADDITION TO A COLLECTORS FEE OF 8%. YOUR COOPERATION IS GREATLY APPRECIATED.

Description: LAND & DWELLING

TAX BILL

Location: 513 TUNNEL ST

CLARKE JR RUSSELL B 1084 KING HILL ROAD READSBORO VT 05350 
 SPAN # 513-161-10284
 SCL CODE: 161

 TOTAL PARCEL ACRES
 0.32

FOR INCOME TAX PURPOSES

ASSESSED	VALUE	NONHOMESTEAD
REAL	135,800	135,800
TOTAL TAXABLE VALUE	135,800	135,800
GRAND LIST VALUES	1,358.00	1,358.00

MUNICIPAL TAXES								ΕĎ	UCATIO	N TAXES	S	
TAX RATE NAME	TAX RATE	x GRAND	LIST =	TAXES	TAX	RATE	NAME	TAX	RATE	x GRAI	ND LIST =	TAXES
Municipal	1.0189	x1,35	58.00=	1,383.63								
Local Agreement	0.0103	x1,35	58.00=	13.99	NONHO	OMESTE	AD EDU	CATION	1.4391	x.	1,358.00=	1,954.30
						-		erse side for calculation i				
						Payme	nts	TOTA	L EDUC	CATION	TAX	1,954.30
					1	09/	10/202	3 EDUCATIO	N STAT	CE PAY	MENT	
								EDUCAT	ION NE	ET TAX	DUE	
					2	12/	10/202	3	11	AX SU	MMARY	
								M	unici	pal +	Educat	ion
	momar white	CIDAL M	3.7	1,397.62	3	03/	10/202	4	TOTA	L TAX		3,351.92
v	TOTAL MUNI UNICIPAL STA			1,397.02				TOTAL ST	ATE PA	AYMENT		
M					4	05/	10/202	TOTAL	NET T7	ישוזת ע		
	MUNICIPAL NE	T TAX D	UE					TOTAL	NET TA	TV DOE		

#### DETACH THE STUBS BELOW AND RETURN WITH YOUR PAYMENT

### TOWN OF READSBORO TAX YEAR 023-2024

$\overline{}$			
1ST	PAYMENT DUE		
09/2	10/2023		
(	OWNER NAME		
CLARKE J	R RUSSELL B		
	PARCEL ID		
VTNL069.			
AMOUNT			
DUE			
TUNOMA	0.00		
PAID	0.00		
Bal			
Due			

### TOWN OF READSBORO TAX YEAR 023-2024

2NE	PAYMENT DUE	_			
12/	10/2023				
	OWNER NAME				
CLARKE	JR RUSSELL B				
	PARCEL ID				
VTNL069	VTNL069.				
AMOUNT					
DUE					
AMOUNT	0.00				
PAID	0:00				
Bal					
Due		ر			

### TOWN OF READSBORO TAX YEAR023-2024

3RI	PAYMENT DUE
03,	/10/2024
	OWNER NAME
CLARKE	JR RUSSELL B
	PARCEL ID
VTNL06	9.
AMOUNT	
DUE	
AMOUNT	0.00
PAID	0.00
Bal	
Due	

<b>4</b> TH	4TH PAYMENT DUE				
05,	05/10/2024				
C	WNER NAME				
CLARKE J	R RUSSELL B				
	PARCEL ID				
VTNL069.	•				
AMOUNT					
DUE					
AMOUNT	0.00				
PAID	0.00				
Bal					
Due					









3009523

### TOWN OF READSBORO

#### PO BOX 187

#### READSBORO VT 05350 clerk@readsborovt.org (802) 423-5405

Turn over to the new owner if you have sold this property.

PARCEL ID	BILL DATE	TAX YEAR
VMAN124.	07/18/2023	2023-2024

TAXES UNPAID AFTER THE DUE DATE ARE DELINQUENT. MAXIMUM INTEREST AS ALLOWED BY LAW WILL BE CHARGED IN ADDITION TO A COLLECTORS FEE OF 8%. YOUR COOPERATION IS GREATLY APPRECIATED.

Description: LAND & DWELLING

TAX BILL

Location: 6998 MAIN ST

CODOGNI RICHARD P. REVOCABLE TRUST

CODOGNI CAROLYN J.

P O BOX 296

READSBORO VT 05350

HOUSESITE TAX INFORMATION

SPAN # 513-161-10837 SCL CODE: 161

TOTAL PARCEL ACRES 0.11

HOUSESITE VALUE 273,000

HOUSESITE EDUCATION TAX 3,613.70 HOUSESITE MUNICIPAL TAX 2,809.70

HOUSESITE TOTAL TAX 6,423.40

FOR INCOME TAX PURPOSES

	ASSESSED VA	LUE		HOMESTEA	AD.	
REAL		273,000		273,000		
TOTAL TAXABLE	: VALUE	273,000		273,000		
GRAND LIST	VALUES	2,730.00		2,730.00		
TAX RATE NAME	MUNICIPAL TA TAX RATE	XES x GRAND LIST =	TAXES	TAX RATE NAME	EDUCATION TAXES  TAX RATE x GRAND LIST =	TAXES
Municipal Local Agreement	1.0189 0.0103	x2,730.00= x2,730.00=	2,781.58 28.12	HOMESTEAD EDUCATION	DN 1.3237 x2,730.00=	3,613.70
					se side for education calculation information.	
				Payments	TOTAL EDUCATION TAX	3,613.70
				1 09/10/2023	EDUCATION STATE PAYMENT EDUCATION NET TAX DUE	
				2 12/10/2023	TAX SUMMARY Municipal + Educati	on
	TOTAL MUNI	CIPAL TAX	2,809.70	3 03/10/2024	TOTAL TAX	6,423.40
M	MUNICIPAL STAT MUNICIPAL NE			4 05/10/2024	TOTAL STATE PAYMENT TOTAL NET TAX DUE	

#### DETACH THE STUBS BELOW AND RETURN WITH YOUR PAYMENT

#### TOWN OF READSBORO **TAX YEAR** 023-2024

1ST	PAYMENT	DUE
09/1	10/2023	
(	OWNER NAM	Æ
CODOGNI	RICHARD P	
1	PARCEL I	D
VMAN124.		
AMOUNT		
DUE		
TUONA		0.00
PAID		0.00
Bal		
Due		

#### TOWN OF READSBORO

**TAX YEAR** 023-2024

2ND	PAYMENT DUE				
12/	12/10/2023				
	OWNER NAME				
CODOGNI	RICHARD P.				
	PARCEL ID				
VMAN124	1.				
TRUOMA					
DUE					
TRUOMA	0.00				
PAID					
Bal					
Due					

#### TOWN OF READSBORO **TAX YEAR**023-2024

3RI	PAYMENT DUE
03,	/10/2024
	OWNER NAME
CODOGNI	RICHARD P.
	PARCEL ID
VMAN12	4.
AMOUNT	
DUE	
AMOUNT	0.00
PAID	0.00
Bal	
Due	
_	

4TH	PAYMEN	T	DUE	
05	/10/202	4		
	WNER N	AMI	C	
CODOGNI	RICHARD	P.		
	PARCEL	II	)	
VMAN124				
AMOUNT				
DUE				
AMOUNT			0.00	
PAID			0.00	
Bal				
Due				









#### TOWN OF READSBORO

#### PO BOX 187

#### READSBORO VT 05350 clerk@readsborovt.org (802) 423-5405

Turn over to the new owner if you have sold this property.

PARCEL ID	BILL DATE	TAX YEAR
T14X710.	07/18/2023	2023-2024

TAXES UNPAID AFTER THE DUE DATE ARE DELINQUENT. MAXIMUM INTEREST AS ALLOWED BY LAW WILL BE CHARGED IN ADDITION TO A COLLECTORS FEE OF 8%. YOUR COOPERATION IS GREATLY APPRECIATED.

Description: LAND & CAMP Location: 383 TURNER RD

TAX BILL

SPAN # 513-161-10173 SCL CODE: 161 TOTAL PARCEL ACRES 10.90

CODOGNI RICHARD P. REVOCABLE TRUST

CODOGNI CAROLYN J.

PO BOX 296

READSBORO VT 05350

TOTAL MUNICIPAL TAX

MUNICIPAL STATE PAYMENT

MUNICIPAL NET TAX DUE

FOR INCOME TAX PURPOSES

A	SSESSED VA	LUE						NONHOMESTEAD	
REAL		109,000						109,00	0
TOTAL TAXABLE	VALUE	109,000						109,00	
GRAND LIST V	ALUES	1,090.00						1,090.0	)
	MUNICIPAL TA						EDUCATIO		
TAX RATE NAME	TAX RATE	x GRAND LIST =	TAXES	TAX RA	ATE NAME		TAX RATE	x GRAND LIST =	TAXES
Municipal Local Agreement	1.0189 0.0103	x1,090.00= x1,090.00=	1,110.59 11.23		ESTEAD EDUCA	TION	1.4391	x1,090.00=	1,568.62
							e for educati ion informat		
				Pa	yments	т :	TOTAL EDUC	CATION TAX	1,568.62
					09/10/2023	EDUC	ATION STAT	TE PAYMENT	
						ED	UCATION NE	ET TAX DUE	
				2	12/10/2023		Ι	AX SUMMARY	

#### DETACH THE STUBS BELOW AND RETURN WITH YOUR PAYMENT

1,121.82

#### TOWN OF READSBORO **TAX YEAR** 023-2024

$\overline{}$	
1ST	PAYMENT DUE
09/	10/2023
(	OWNER NAME
CODOGNI	RICHARD P.
	PARCEL ID
T14X710.	
INUOMA	
DUE	
TUUOMA	0.00
PAID	0.00
Bal	
Due	]

### TOWN OF READSBORO

**TAX YEAR** 023-2024 2ND PAYMENT DIE

2NL	PAYMENT DUE
12/	10/2023
	OWNER NAME
CODOGN	I RICHARD P.
	PARCEL ID
T14X710	).
AMOUNT	
DUE	
AMOUNT	0.00
PAID	0.00
Bal	
Due	

#### TOWN OF READSBORO **TAX YEAR**023-2024

03/10/2024

05/10/2024

3RI	PAYMENT DUE
03,	/10/2024
	OWNER NAME
CODOGNI	RICHARD P.
	PARCEL ID
T14X71	0.
AMOUNT	
DUE	
AMOUNT	0.00
PAID	0.00
Bal	
Due	

#### TOWN OF READSBORO **TAX YEAR** 2023-2024

2,690.44

Municipal + Education

TOTAL TAX

TOTAL STATE PAYMENT

TOTAL NET TAX DUE

4TH	PAYMENT	DUE
05,	/10/2024	
C	WNER NAM	E
CODOGNI	RICHARD P.	
	PARCEL I	D
T14X710.		
AMOUNT		
DUE		
AMOUNT		0.00
PAID		0.00
Bal		
Due		











#### TOWN OF READSBORO

#### PO BOX 187

#### READSBORO VT 05350 clerk@readsborovt.org (802) 423-5405

Turn over to the new owner if you have sold this property.

PARCEL ID	BILL DATE	TAX YEAR
VEMN510.	07/18/2023	2023-2024

TAXES UNPAID AFTER THE DUE DATE ARE DELINQUENT. MAXIMUM INTEREST AS ALLOWED BY LAW WILL BE CHARGED IN ADDITION TO A COLLECTORS FEE OF 8%. YOUR COOPERATION IS GREATLY APPRECIATED.

Description: LAND & DWELLING Location: 116 EAST MAIN ST

TAX BILL

SPAN # 513-161-10119 SCL CODE: 161 TOTAL PARCEL ACRES 0.91

CODOGNI RICHARD REVOCABLE TRUST

CODOGNI CAROLYN

PO BOX 296

READSBORO VT 05350

MUNICIPAL NET TAX DUE

ASSESSED VALUE

FOR INCOME TAX PURPOSES

NONHOMESTEAD

REAL		209,000				209 <b>,</b> 00	0
TOTAL TAXABLE	-	209,000				209,00	
GRAND LIST	VALUES MUNICIPAL T			<del> </del>	EDUCATIO		$\stackrel{\circ}{-\!-\!-\!-}$
TAX RATE NAME	TAX RATE	x GRAND LIST =	TAXES	TAX RATE NAME	TAX RATE	x GRAND LIST =	TAXES
Municipal Local Agreement	1.0189 0.0103	x2,090.00= x2,090.00=	2,129.47 21.53	NONHOMESTEAD EDUC	ATION 1.4391	x2,090.00=	3,007.72
					rse side for educat calculation informa		
				Payments	TOTAL EDU	CATION TAX	3,007.72
				1 09/10/2023	EDUCATION STA EDUCATION N		
				2 12/10/2023		AX SUMMARY pal + Educati	on
	TOTAL MUN	ICIPAL TAX	2,151.00	3 03/10/2024	TOT	AL TAX	5,158.72
MU	JNICIPAL STA	TE PAYMENT		4 05/10/2024	TOTAL STATE P	AIMENT	

#### DETACH THE STUBS BELOW AND RETURN WITH YOUR PAYMENT

#### TOWN OF READSBORO **TAX YEAR** 023-2024

1ST	PAYMENT DUE			
09/	10/2023			
(	OWNER NAME			
CODOGNI	RICHARD REVOCABLE			
	PARCEL ID			
VEMN510.				
AMOUNT				
DUE				
TUUOMA	0.00			
PAID	0.00			
Bal				
I				

#### TOWN OF READSBORO

**TAX YEAR** 023-2024

2ND	PAYMENT DUE					
12/10/2023						
	OWNER NAME					
CODOGNI	RICHARD REVOCABLE					
	PARCEL ID					
VEMN510	).					
AMOUNT						
DUE						
TRUOMA	0.00					
PAID	<b>0.00</b>					
Bal						
Due						

#### TOWN OF READSBORO TAX YEAR023-2024

TOTAL NET TAX DUE

05/10/2024

3RD PAYMENT DUE 03/10/2024 OWNER NAME CODOGNI RICHARD REVOCABLE PARCEL ID VEMN510. AMOUNT

DUE	
MOUNT	0.00
PAID	0.00
Bal	

Αl В Due

4TH	PAYMENT DUE
05	/10/2024
0	WNER NAME
CODOGNI	RICHARD REVOCABLE
	PARCEL ID
VEMN510	•
AMOUNT	
DUE	
AMOUNT	0.00
PAID	0.00
Bal	
Due	









#### TOWN OF READSBORO

#### PO BOX 187

#### READSBORO VT 05350 clerk@readsborovt.org (802) 423-5405

Turn over to the new owner if you have sold this property.

PARCEL ID BILL DATE | TAX YEAR T07X200. 07/18/2023 2023-2024

TAXES UNPAID AFTER THE DUE DATE ARE DELINQUENT. MAXIMUM INTEREST AS ALLOWED BY LAW WILL BE CHARGED IN ADDITION TO A COLLECTORS FEE OF 8%. YOUR COOPERATION IS GREATLY APPRECIATED.

Description: LAND & DWELLING Location: 829 HOWE POND RD

TAX BILL

COLE MATTHEW COLE TRACY

829 HOWE POND ROAD READSBORO VT 05350

HOUSESITE TAX INFORMATION SPAN # 513-161-10199 SCL CODE: 161 TOTAL PARCEL ACRES 17.00 HOUSESITE VALUE 106,400 HOUSESITE EDUCATION TAX 1,408.42 HOUSESITE MUNICIPAL TAX 1,095.07 HOUSESITE TOTAL TAX 2,503.49

FOR INCOME TAX PURPOSES

ASSESSED VA	LUE		HOMESTEA	D		
REAL	129,000		129,000			
TOTAL TAXABLE VALUE	129,000		129,000			
GRAND LIST VALUES	1,290.00		1,290.00			
MUNICIPAL T TAX RATE NAME TAX RATE	AXES x GRAND LIST =	TAXES	TAX RATE NAME	EDUC TAX R	ATION TAXES ATE x GRAND LIST :	= TAXES
Municipal 1.0189 Local Agreement 0.0103	x1,290.00= x1,290.00=	1,314.38 13.29	HOMESTEAD EDUCATIO	N 1.	.3237 x1,290.00=	1,707.57
				se side for ed alculation inf		
			Payments 1 09/10/2023	EDUCATION	EDUCATION TAX STATE PAYMENT	1,707.57
			2 12/10/2023		TAX SUMMARY  icipal + Educat	·i on
	ICIPAL TAX	1,327.67	3 03/10/2024		TOTAL TAX	3,035.24
MUNICIPAL STA MUNICIPAL N			4 05/10/2024		T TAX DUE	

#### TOWN OF READSBORO **TAX YEAR** 023-2024

1ST	PAYMENT	DUE			
09/10/2023					
	OWNER NAM	Œ			
COLE MAT	THEW				
	PARCEL II	)			
T07X200.					
AMOUNT					
DUE					
TOUNA		0.00			
PAID					
Bal					
Due					

#### TOWN OF READSBORO **TAX YEAR** 023-2024

2NE	PAYMENT DUE					
12/10/2023						
	OWNER NAME					
COLE MA	ATTHEW					
	PARCEL ID					
T07X200.						
AMOUNT						
DUE						
TRUOMA	0.00					
PAID	0.00					
Bal						
Due						

#### TOWN OF READSBORO **TAX YEAR**023-2024

( 3RI	PAYMENT DUE					
03.	03/10/2024					
	OWNER NAME					
COLE MA	TTHEW					
	PARCEL ID					
T07X20	T07X200.					
AMOUNT						
DUE						
AMOUNT	0.00					
PAID	0.00					
Bal						
Due						

4TH	PAYME	NT	DUE '
05	/10/20	24	
	WNER 1	MAI	E
COLE MAT	THEW		
	PARCEI	. II	D
T07X200			
AMOUNT			
DUE			
AMOUNT			0.00
PAID			0.00
Bal	·		
Due			











#### TOWN OF READSBORO

#### PO BOX 187

#### READSBORO VT 05350 clerk@readsborovt.org (802) 423-5405

Turn over to the new owner if you have sold this property.

PARCEL ID	BILL DATE	TAX YEAR
T14X525.	07/18/2023	2023-2024

TAXES UNPAID AFTER THE DUE DATE ARE DELINQUENT. MAXIMUM INTEREST AS ALLOWED BY LAW WILL BE CHARGED IN ADDITION TO A COLLECTORS FEE OF 8%. YOUR COOPERATION IS GREATLY APPRECIATED.

Description: LAND

Location: 2176 WEST HILL DR

TAX BILL

COLLIGAN MICHAEL COLLIGAN SHAUN LORANGER NICOLE

PO BOX 8

PLYMOUTH CT 06782

SPAN # 513-161-10833 SCL CODE: 161 TOTAL PARCEL ACRES 12.80

FOR INCOME TAX PURPOSES

		101( 11(00111 1111 1 0112 0010
ASSESSED VALUE	£	NONHOMESTEAD
REAL	49,600	49,600
TOTAL TAXABLE VALUE	49,600	49,600
GRAND LIST VALUES	496.00	496.00

MUNICIPAL TAXES								E	UCATIO	N TAXE	S	
TAX RATE NAME	TAX RATE	x GRAND	LIST =	TAXES	TAX	RATE	NAME	TAX	K RATE	x GRA	AND LIST =	TAXES
Municipal	1.0189		96.00=	505.34								
Local Agreement	0.0103	x4	96.00=	5.11	NONH	OMESTE	AD EDU	CATION	1.4391		x496.00=	713.79
								erse side for calculation				
						Payme	nts	TOTA	L EDUC	CATION	TAX	713.79
					1	09/	10/202	3 EDUCATIO	N STAT	CE PA	MENT	
								EDUCAT	ION NE	ET TAX	K DUE	
					2	12/	10/202	3	11	AX SU	JMMARY	
									lunici	pal +	Educati	ion
	TOTAL MUNI	ГСТВАТ. Т	ΔY	510.45	3	03/	10/202	4	TOTA	L TAX	3	1,224.24
м	UNICIPAL STAT			010.10	4	05/	10/000	TOTAL ST	ATE PA	AYMEN'I	ŗ	
	MUNICIPAL NE				-1	05/	10/202	TOTAL	NET TA	X DUE	2	

#### DETACH THE STUBS BELOW AND RETURN WITH YOUR PAYMENT

#### TOWN OF READSBORO **TAX YEAR** 023-2024

1ST	PAYMENT	DUE
09/1	10/2023	
(	WNER NAM	Œ
COLLIGAN	MICHAEL	
1	PARCEL II	)
T14X525.		
AMOUNT		
DUE		
TRUOMA		0.00
PAID		0.00
Bal		
Due		

#### TOWN OF READSBORO TAX YEAR 023-2024

2NE	PAYMENT DUE			
12/	10/2023			
	OWNER NAME			
COLLIGA	AN MICHAEL			
	PARCEL ID			
T14X525	T14X525.			
AMOUNT				
DUE				
AMOUNT	0.00			
PAID	0.00			
Bal				
Due	<i></i>			

#### TOWN OF READSBORO TAX YEAR023-2024

(3RI	PAYMENT DUE
03.	/10/2024
	OWNER NAME
COLLIGA	N MICHAEL
	PARCEL ID
T14X52	5.
AMOUNT	
DUE	
AMOUNT	0.00
PAID	0.00
Bal	
Due	

<b>4</b> TH	PAYMEN	ΙΤ	DUE	
05.	/10/202	4		
C	WNER NA	MI	C	
COLLIGAN	MICHAEL			
	PARCEL	II	)	
T14X525.				
TRUOMA				
DUE				
AMOUNT			0.00	)
PAID			0.00	,
Bal				
Due				









#### TOWN OF READSBORO

PO BOX 187

READSBORO VT 05350 clerk@readsborovt.org (802) 423-5405

Turn over to the new owner if you have sold this property.

BILL DATE | TAX YEAR PARCEL ID VTNL010. 07/18/2023 2023-2024

TAXES UNPAID AFTER THE DUE DATE ARE DELINQUENT. MAXIMUM INTEREST AS ALLOWED BY LAW WILL BE CHARGED IN ADDITION TO A COLLECTORS FEE OF 8%. YOUR COOPERATION IS GREATLY APPRECIATED.

HOUSESITE MUNICIPAL TAX

Description: LAND & DWELLING

TAX BILL

Location: 22 TUNNEL ST

COLO RICHARD C/O DEBRA NEMETZ 1313 WASHINGTON ST BOSTON MA 02118

HOUSESITE TAX INFORMATION SPAN # 513-161-10186 SCL CODE: 161

0.16 TOTAL PARCEL ACRES HOUSESITE VALUE 133,600 HOUSESITE EDUCATION TAX 1,768.46

1,374.98 HOUSESITE TOTAL TAX 3,143.44

FOR INCOME TAX PURPOSES

	ASSESSED VAL	UE		HOMESTEA	AD	
REAL		133,600		133,600		
TOTAL TAXABLE	VALUE	133,600		133,600		
GRAND LIST	VALUES	1,336.00		1,336.00		
TAX RATE NAME	MUNICIPAL TAX TAX RATE 2	KES GRAND LIST =	TAXES	TAX RATE NAME	EDUCATION TAXES TAX RATE x GRAND LIST = TAXE	is_
Municipal Local Agreement	1.0189 0.0103	x1,336.00= x1,336.00=	1,361.22 13.76	HOMESTEAD EDUCATIO	ON 1.3237 x1,336.00= 1,768.	46
					rse side for education calculation information.	
				Payments	TOTAL EDUCATION TAX 1,768.	46
				1 09/10/2023	EDUCATION STATE PAYMENT EDUCATION NET TAX DUE	
				2 12/10/2023	TAX SUMMARY Municipal + Education	
	TOTAL MUNIC	CIPAL TAX	1,374.98	3 03/10/2024	TOTAL TAX 3,143.4	44
м	JNICIPAL STATE MUNICIPAL NET			4 05/10/2024	TOTAL STATE PAYMENT TOTAL NET TAX DUE	
				DEMILIDA MENU VOI		_

TOWN OF READSBORO TAX YEAR 023-2024

1ST	PAYMENT	DUE				
09/1	09/10/2023					
(	OWNER NAM	Æ				
COLO RIC	HARD					
1	PARCEL II	)				
VTNL010.						
AMOUNT						
DUE						
TUNOMA		0.00				
PAID		0.00				
Bal						
Due						

TOWN OF READSBORO **TAX YEAR** 023-2024

2ND PAYMENT DUE 12/10/2023 OWNER NAME COLO RICHARD PARCEL ID VTNL010. AMOUNT DUE THUUMA 0.00 PAID Bal Due

TOWN OF READSBORO **TAX YEAR**023-2024

PAYMENT DUE
/10/2024
OWNER NAME
CHARD
PARCEL ID
0.
0.00
0.00

<b>4</b> TH	PAYM	ENT	DUE `		
05,	05/10/2024				
	WNER	NAMI	C		
COLO RIC	HARD				
	PARCE	L II	)		
VTNL010.					
TRUOMA					
DUE					
AMOUNT			0.00		
PAID			0.00		
Bal		-	•		
Due					









#### TOWN OF READSBORO

#### PO BOX 187

#### READSBORO VT 05350 clerk@readsborovt.org (802) 423-5405

Turn over to the new owner if you have sold this property.

PARCEL ID BILL DATE TAX YEAR DH0X010. 07/18/2023 2023-2024

TAXES UNPAID AFTER THE DUE DATE ARE DELINQUENT. MAXIMUM INTEREST AS ALLOWED BY LAW WILL BE CHARGED IN ADDITION TO A COLLECTORS FEE OF 8%. YOUR COOPERATION IS GREATLY APPRECIATED.

Description: LAND Location: RUE MADELINE

TAX BILL

CONKLIN DAVID 136 CHARLEMONT ST NEWTON MA 02461-1910 SPAN # 513-161-10190 SCL CODE: 161 TOTAL PARCEL ACRES 1.30

FOR INCOME TAX PURPOSES

ASSESSED VAI	UE		NONHOMESTEAD
REAL	12,600		12,600
TOTAL TAXABLE VALUE	12,600		12,600
GRAND LIST VALUES	126.00		126.00
MUNICIPAL TA	XES	El	DUCATION TAXES

$\succeq$	MUNICIPAL TAX	ŒS					EDUCATION TAXES
TAX RATE NAME		GRAND LIST	T = TAXES	TAX F	RATE N	NAME	
Municipal Local Agreement	1.0189 0.0103	x126.00 x126.00		NONHON	MESTEA	D EDU	UCATION 1.4391 x126.00= 181.33
							verse side for education e calculation information.
				P	aymen	its	TOTAL EDUCATION TAX 181.33
				1	09/1	0/202	23 EDUCATION STATE PAYMENT EDUCATION NET TAX DUE
				2	12/1	0/202	TAX SUMMARY
				3	02/1/	0/202	Municipal + Education
	TOTAL MUNIC	IPAL TAX	129.67	5	03/10	0/202	TOTAL TAX 311.00
	NICIPAL STATE			4	05/1	0/202	
	MUNICIPAL NET	TAX DUE					TOTAL NET TAX DUE

#### DETACH THE STUBS BELOW AND RETURN WITH YOUR PAYMENT

#### TOWN OF READSBORO **TAX YEAR** 023-2024

1ST	PAYMENT DUE
09/	10/2023
(	OWNER NAME
CONKLIN	DAVID
	PARCEL ID
рнохо10.	
AMOUNT	
DUE	
TUNOMA	0.00
PAID	0.00
Bal	
Due	

### TOWN OF READSBORO

**TAX YEAR** 023-2024

2NE	PAYMENT DUE
12/	10/2023
	OWNER NAME
CONKLIN	N DAVID
	PARCEL ID
DH0X010	).
AMOUNT	
DUE	
AMOUNT	0.00
PAID	0.00
Bal	
Due	

#### TOWN OF READSBORO TAX YEAR023-2024

3RI	PAYMENT DUE
03,	/10/2024
	OWNER NAME
CONKLIN	DAVID
	PARCEL ID
DH0X01	0.
AMOUNT	
DUE	
AMOUNT	0.00
PAID	0.00
Bal	
Due	

PAYMENT	DUE
/10/2024	
WNER NAM	E
DAVID	
PARCEL II	)
,	
	0.00
	0.00
	V10/2024 DWNER NAM DAVID PARCEL II









#### TOWN OF READSBORO

#### PO BOX 187

#### READSBORO VT 05350 clerk@readsborovt.org (802) 423-5405

Turn over to the new owner if you have sold this property.

PARCEL ID	BILL DATE	TAX YEAR
VTNL071.	07/18/2023	2023-2024

TAXES UNPAID AFTER THE DUE DATE ARE DELINQUENT. MAXIMUM INTEREST AS ALLOWED BY LAW WILL BE CHARGED IN ADDITION TO A COLLECTORS FEE OF 8%. YOUR COOPERATION IS GREATLY APPRECIATED.

Description: BUILDING Location: 535 TUNNEL ST

TAX BILL

SPAN # 513-161-10560 SCL CODE: 161 TOTAL PARCEL ACRES 0.50

CONSOLIDATED COMMUNICATIONS OF VERMONT

C/O TAX DEPT

2116 SOUTH 17TH ST MATTOON IL 61938

FOR INCOME TAX PURPOSES

ASSESSED V	ALUE	NONHOMESTEAD
REAL	109,900	109,900
TOTAL TAXABLE VALUE	109,900	109,900
GRAND LIST VALUES	1,099.00	1,099.00

GRAND LIST	VALUES	1,099.00				1,099.00	J
	MUNICIPAL T	AXES			EDUCATION	TAXES	
TAX RATE NAME	TAX RATE	x GRAND LIST =	TAXES	TAX RATE NAME	TAX RATE	x GRAND LIST =	TAXES
Municipal Local Agreement	1.0189 0.0103	x1,099.00= x1,099.00=	1,119.75 11.32	NONHOMESTEAD EDUCA	ATION 1.4391	x1,099.00=	1,581.57
					se side for educatio alculation informati		
				Payments	TOTAL EDUCA	TION TAX	1,581.57
				1 09/10/2023	EDUCATION STATE EDUCATION NET		
				2 12/10/2023		X SUMMARY	
	MOMAT MINI	TOTAL MAY	1,131.07	3 03/10/2024	TOTAL	al + Educati TAX	ون 2,712.64
h	TOTAL MUN. MUNICIPAL STA	ICIPAL TAX TE PAYMENT	1,131.07	4 05/10/2024	TOTAL STATE PAY	MENT	
_	MUNICIPAL N			03/10/2024	TOTAL NET TAX	N DUE	

#### DETACH THE STUBS BELOW AND RETURN WITH YOUR PAYMENT

#### TOWN OF READSBORO **TAX YEAR** 023-2024

1ST	PAYMENT	DUE
09/2	10/2023	
(	OWNER NAM	Œ
CONSOLID	ATED	
	PARCEL II	)
VTNL071.		
AMOUNT		
DUE		
TUUOMA		0.00
PAID		0.00
Bal		
Due		

#### TOWN OF READSBORO TAX YEAR 023-2024

				2024
2NE	PA	YMEN	T I	OUE
12/	10/	2023		
	OWN	ER N	AME	2
CONSOL	DATE	D.		
	PAR	CEL	ID	
VTNL07				
AMOUNT				
DUE				
TRUOMA				0.00
PAID				0.00
Bal				
Due				

#### TOWN OF READSBORO **TAX YEAR**023-2024

3RI	PAYMENT DUE
03.	/10/2024
	OWNER NAME
CONSOLI	DATED
	PARCEL ID
VTNL07	1.
AMOUNT	
DUE	
AMOUNT	0.00
PAID	0.00
Bal	
Due	

<b>4</b> TH	PAYMENT DUE
05,	/10/2024
C	WNER NAME
CONSOLID	ATED
	PARCEL ID
VTNL071.	,
AMOUNT	
DUE	
AMOUNT	0.00
PAID	0.00
Bal	
Due	









#### TOWN OF READSBORO

#### PO BOX 187

#### READSBORO VT 05350 clerk@readsborovt.org (802) 423-5405

Turn over to the new owner if you have sold this property.

PARCEL ID BILL DATE TAX YEAR T31X400. 07/18/2023 2023-2024

TAXES UNPAID AFTER THE DUE DATE ARE DELINQUENT. MAXIMUM INTEREST AS ALLOWED BY LAW WILL BE CHARGED IN ADDITION TO A COLLECTORS FEE OF 8%. YOUR COOPERATION IS GREATLY APPRECIATED.

Description: LAND

Location: OLD COUNTY LANE

TAX BILL

CONTRERAS EDWARD JR 6241 NW 17 CT SUNRISE FL 33313

SPAN # 513-161-10370 SCL CODE: 161 TOTAL PARCEL ACRES 10.10

FOR INCOME TAX PURPOSES

ASSESSED VA	LUE	NONHOMESTEAD
REAL	37,600	37,600
TOTAL TAXABLE VALUE	37,600	37,600
GRAND LIST VALUES	376.00	376.00

$\succeq$	MUNICIPAL TA	XES							EDUCA	TTON	TAXE	5		$\longrightarrow$
TAX RATE NAME	TAX RATE	x GRAND	LIST =	TAXES	TAX	RATE	NAME		AX RA			ND LIST	=	TAXES
Municipal Local Agreement	1.0189 0.0103		76.00= 76.00=	383.11 3.87	NONH	OMESTE	AD EDU	JCATION	1.4	391		x376.00	=	541.10
								erse side fo						
						Payme	nts				TION			541.10
					1	09/	10/202	EDUCAT:						
					2	12/	10/202	:3				MMARY		
					3	03/	10/202	4			al + TAX	Educa	tion	928.08
	TOTAL MUNI			386.98				TOTAL S						920.00
M	UNICIPAL STAT MUNICIPAL NE				4	05/	10/202	TOTAL						

#### DETACH THE STUBS BELOW AND RETURN WITH YOUR PAYMENT

#### TOWN OF READSBORO **TAX YEAR** 023-2024

1ST	PAYMENT DUE
09/1	10/2023
(	OWNER NAME
CONTRERA	S EDWARD JR
:	PARCEL ID
Т31Х400.	
AMOUNT	
DUE	
TOUOMA	0.00
PAID	0.00
Bal	
Due	

#### TOWN OF READSBORO TAX YEAR 023-2024

$\overline{}$	
2NE	PAYMENT DUE
12/	10/2023
	OWNER NAME
CONTRE	RAS EDWARD JR
	PARCEL ID
T31X400	).
AMOUNT	
DUE	
AMOUNT	0.00
PAID	0.00
Bal	_
Due	

#### TOWN OF READSBORO **TAX YEAR**023-2024

3RI	PAYMENT DUE
03.	/10/2024
	OWNER NAME
CONTRER	AS EDWARD JR
	PARCEL ID
T31X40	0.
AMOUNT	
DUE	
AMOUNT	0.00
PAID	0.00
Bal	
Due	

<b>4</b> TH	I	PAYM	Εì	1T	DU	E	
05.	/:	10/2	02	4			
C	)W	NER	NZ	ΔMI	£		
CONTRERA	S	EDWA	RD	JR			
	P	ARCE	L	II	)		
T31X400.							
TRUOMA							
DUE							
AMOUNT					Λ	.00	
PAID					0	• 0 0	
Bal							
Due							ر









#### TOWN OF READSBORO

#### PO BOX 187

#### READSBORO VT 05350 clerk@readsborovt.org (802) 423-5405

Turn over to the new owner if you have sold this property.

PARCEL ID	BILL DATE	TAX YEAR
T04X609.	07/18/2023	2023-2024

TAXES UNPAID AFTER THE DUE DATE ARE DELINQUENT. MAXIMUM INTEREST AS ALLOWED BY LAW WILL BE CHARGED IN ADDITION TO A COLLECTORS FEE OF 8%. YOUR COOPERATION IS GREATLY APPRECIATED.

Description: LAND & DWELLING Location: 2235 HOWE POND RD

TAX BILL

SPAN # 513-161-10537 SCL CODE: 161 TOTAL PARCEL ACRES 35.45

CONTRERAS RADIN DANIEL I PROSA KIMBERLY A 2235 HOWE POND ROAD READSBORO VT 05350

FOR INCOME TAX PURPOSES

ASSESSED V	ALUE		NONHOMESTEAD
REAL	236,900		236,900
TOTAL TAXABLE VALUE	236,900		236,900
GRAND LIST VALUES	2,369.00		2,369.00
MUNICIPAL	TAXES	E	DUCATION TAXES

MUNICIPAL TAXES								EI	DUCATIO	N TAXI	≅S	
TAX RATE NAME	TAX RATE	x GRAND	LIST =	TAXES	TAX	RATE	NAME	TAX	RATE	x GR	AND LIST	= TAXES
Municipal Local Agreement	1.0189		369.00= 369.00=	2,413.77		OMESTE	AD EDII	CATION	1.4391		x2,369.00=	3,409.23
Hocar rigiteement	0.0103	AL,	303.00	21.10	14014114	0110010	IID DDO	CITTON	1.4391		AZ, 309.00-	3,409.23
						Se	ee rev	erse side for	educati	Lon		
						ta	x rate	calculation	informat	cion.		
						Payme	nts	TOTA	L EDUC	CATION	XAT N	3,409.23
					1	09/	10/202	3 EDUCATIO	N STA	re Pa	YMENT	
								EDUCAT	ION NE	ET TA	K DUE	
					2	12/	10/202	3	7.5	AX ST	JMMARY	
									unici	pal -	+ Educat	tion
				0 400 15	3	03/	10/202	4	TOTA	L TAX	ζ.	5,847.40
	TOTAL MUNI			2,438.17				TOTAL ST	יא יייי איי	N VME'NI'	т.	•
MU	NICIPAL STAT	re paym	ENT		4	05/	10/202	4 IOTAL ST	AIC PA	AIMEN.		
1	MUNICIPAL NE	TAX I	DUE					TOTAL	NET T	AX DUI	2	

#### DETACH THE STUBS BELOW AND RETURN WITH YOUR PAYMENT

#### TOWN OF READSBORO TAX YEAR 023-2024

TOWN OF READSBORO **TAX YEAR** 023-2024

	M 1EM 023-2024				
<b>1ST</b>	PAYMENT DUE				
09/	10/2023				
OWNER NAME					
CONTRERAS RADIN DANIEL I					
PARCEL ID					
T04X609.					
AMOUNT					
DUE					
THUUMA	0.00				
PAID					
Bal					

2NE	PAYMENT DUE					
12/10/2023						
	OWNER NAME					
CONTRE	RAS RADIN DANIEL I					
	PARCEL ID					
T04X609	9.					
AMOUNT						
DUE						
TRUOMA	0.00					
PAID	0.00					
Bal						
Due						

#### TOWN OF READSBORO **TAX YEAR**023-2024

PAYMENT DUE						
03/10/2024						
OWNER NAME						
CONTRERAS RADIN DANIEL I						
PARCEL ID						
T04X609.						
0.00						
0.00						

<b>4</b> TH	PAYMENT DUE
05.	/10/2024
C	WNER NAME
CONTRERA	S RADIN DANIEL I
	PARCEL ID
T04X609.	,
AMOUNT	
DUE	
AMOUNT	0.00
PAID	0.00
Bal	
Due	
`	











### TOWN OF READSBORO

#### PO BOX 187

#### READSBORO VT 05350 clerk@readsborovt.org (802) 423-5405

Turn over to the new owner if you have sold this property.

PARCEL ID BILL DATE TAX YEAR T07X350. 07/18/2023 2023-2024

TAXES UNPAID AFTER THE DUE DATE ARE DELINQUENT. MAXIMUM INTEREST AS ALLOWED BY LAW WILL BE CHARGED IN ADDITION TO A COLLECTORS FEE OF 8%. YOUR COOPERATION IS GREATLY APPRECIATED.

Description: LAND & DWELLING Location: 1723 GOLD MINE RD

TAX BILL

COOPER FLORENCE E. 1723 GOLDMINE ROAD READSBORO VT 05350

HOUSESITE TAX INFORMATION SPAN # 513-161-10340 SCL CODE: 161 TOTAL PARCEL ACRES 177.41 HOUSESITE VALUE 243,800 HOUSESITE EDUCATION TAX 3,227.18 HOUSESITE MUNICIPAL TAX 2,509.19 HOUSESITE TOTAL TAX 5,736.37

FOR INCOME TAX PURPOSES

					TOIC THOUSE	TIME FOREODED	
A	SSESSED V	ALUE		HOMESTEAD			
REAL		491,200		491,200			
EXEMPTION							
LAND USE	-	185 <b>,</b> 200		185,200			
TOTAL TAXABLE	VALUE	306,000		306,000			
GRAND LIST V	ALUES	3,060.00		3,060.00			
	MUNICIPAL 1	TAXES			EDUCATIO	N TAXES	
TAX RATE NAME	TAX RATE	x GRAND LIST =	TAXES	TAX RATE NAME	TAX RATE	x GRAND LIST =	TAXES
Municipal	1.0189	x3,060.00=	3,117.80	HOMESTEAD EDUCATION	1.3237	x3,060.00=	4,050.52

	MUNICIPAL TAXES							ΕĎ	UCATIO	N TAXE	S	
TAX RATE NAME	TAX RATE	x GRANI	LIST =	TAXES	TAX	RATE	NAME	TAX	RATE	x GRA	ND LIST =	TAXES
Municipal Local Agreement	1.0189 0.0103		060.00= 060.00=	3,117.80 31.52		STEAD E	EDUCAT	CION	1.3237	2	k3,060.00=	4,050.52
								erse side for calculation i				
					- 1	Payme	nts	TOTA	L EDUC	ATION	TAX	4,050.52
					1	09/1	0/202	EDUCATION EDUCAT				
					2	12/1	0/202				MMARY Educati	on
	TOTAL MUN	NICIPAL	TAX	3,149.32	3	03/1	0/202		•	L TAX		7,199.84
N	MUNICIPAL STA	ATE PAYM	ENT		4	05/1	0/202	TOTAL ST	ATE P	YMENT		
	MUNICIPAL N	ET TAX	DUE			, -	.,	TOTAL	NET TA	X DUE	:	

#### DETACH THE STUBS BELOW AND RETURN WITH YOUR PAYMENT

#### TOWN OF READSBORO **TAX YEAR** 023-2024

_						
1ST	PAYMENT DUE					
09/10/2023						
	OWNER NAME					
COOPER	FLORENCE E.					
	PARCEL ID					
T07X350.						
AMOUN	t c					
DUE						
AMOUNT	0.00					
PAID	0.00					
Bal						
Due						

#### TOWN OF READSBORO TAX YEAR 023-2024

2NE	PAYMENT DUE
12/	10/2023
	OWNER NAME
COOPER	FLORENCE E.
	PARCEL ID
T07X350	).
AMOUNT	
DUE	
AMOUNT	0.00
PAID	0:00
Bal	
Due	

#### TOWN OF READSBORO **TAX YEAR**023-2024

3RI	PAYMENT DUE
03,	/10/2024
	OWNER NAME
COOPER	FLORENCE E.
	PARCEL ID
T07X35	0.
AMOUNT	
DUE	
AMOUNT	0.00
PAID	0.00
Bal	
Due	

<b>4</b> TH	PAYME	T	DUE		
05/10/2024					
C	WNER N	AME	E		
COOPER	FLORENCE	Ε.			
	PARCEL	II	)		
T07X350.					
TRUOMA					
DUE					
AMOUNT			0.00		
PAID			0.00		
Bal					
Due					









#### TOWN OF READSBORO

#### PO BOX 187

#### READSBORO VT 05350 clerk@readsborovt.org (802) 423-5405

Turn over to the new owner if you have sold this property.

PARCEL ID BILL DATE TAX YEAR DH0X001. 07/18/2023 2023-2024

TAXES UNPAID AFTER THE DUE DATE ARE DELINQUENT. MAXIMUM INTEREST AS ALLOWED BY LAW WILL BE CHARGED IN ADDITION TO A COLLECTORS FEE OF 8%. YOUR COOPERATION IS GREATLY APPRECIATED.

Description: LAND & DWELLING Location: 247 RUE MADELINE

TAX BILL

COSTA MATTHEW & JENNIFER 557 HILLSTOWN ROAD MANCHESTER CT 06040

MUNICIPAL STATE PAYMENT

MUNICIPAL NET TAX DUE

SPAN # 513-161-10191 SCL CODE: 161 TOTAL PARCEL ACRES 1.00

FOR INCOME TAX PURPOSES

NONHOMESTEAD

	ASSESSED VAL	UE			NONHOMEST	<b>EAD</b>
REAL		125,800			125,	800
TOTAL TAXABLE	VALUE	125,800			125,	
GRAND LIST	VALUES	1,258.00			1,258	.00
TAX RATE NAME	MUNICIPAL TAX TAX RATE	XES k GRAND LIST =	TAXES	TAX RATE NAME	EDUCATION TAXES TAX RATE x GRAND LIST	= TAXES
Municipal Local Agreement	1.0189 0.0103	x1,258.00= x1,258.00=	1,281.77 12.96	NONHOMESTEAD EDUC	ATION 1.4391 x1,258.00	= 1,810.39
					rse side for education calculation information.	
				Payments	TOTAL EDUCATION TAX	1,810.39
				1 09/10/2023	EDUCATION STATE PAYMENT EDUCATION NET TAX DUE	
				2 12/10/2023	TAX SUMMARY Municipal + Educa	ation
	TOTAL MUNIC	CIPAL TAX	1,294.73	3 03/10/2024	TOTAL TAX	3,105.12
м	ПИТСТВАТ, СТАТТ	DAVMENT		1 / /	TOTAL STATE PAYMENT	

#### DETACH THE STUBS BELOW AND RETURN WITH YOUR PAYMENT

#### TOWN OF READSBORO **TAX YEAR** 023-2024

1ST	PAYMENT DUE
09/	10/2023
(	OWNER NAME
COSTA MA	TTHEW & JENNIFER
	PARCEL ID
DH0X001.	
AMOUNT	
DUE	
TUNOMA	0.00
PAID	0.00
Bal	
Due	,

#### TOWN OF READSBORO TAX YEAR 023-2024

2NE	PAYMENT DUE					
12/	12/10/2023					
	OWNER NAME					
COSTA N	MATTHEW & JENNIFER					
	PARCEL ID					
DH0X001	1.					
AMOUNT						
DUE						
TRUOMA	0.00					
PAID	0.00					
Bal						
Due						

#### TOWN OF READSBORO **TAX YEAR**023-2024

TOTAL NET TAX DUE

05/10/2024

3RI	PAYMENT DUE
03,	/10/2024
	OWNER NAME
COSTA M	ATTHEW & JENNIFER
	PARCEL ID
DH0X00	1.
AMOUNT	
DUE	
AMOUNT	0.00
PAID	0.00
Bal	_
Due	

<b>4</b> TH	PAYMENT DUE					
05	05/10/2024					
	WNER NAME					
COSTA MA	TTHEW & JENNIFER					
	PARCEL ID					
DH0X001	,					
TRUOMA						
DUE						
TRUOMA	0.00					
PAID	0.00					
Bal						
Due						









#### TOWN OF READSBORO

#### PO BOX 187

#### READSBORO VT 05350 clerk@readsborovt.org (802) 423-5405

Turn over to the new owner if you have sold this property.

PARCEL ID BILL DATE TAX YEAR VMAN105. 07/18/2023 2023-2024

TAXES UNPAID AFTER THE DUE DATE ARE DELINQUENT. MAXIMUM INTEREST AS ALLOWED BY LAW WILL BE CHARGED IN ADDITION TO A COLLECTORS FEE OF 8%. YOUR COOPERATION IS GREATLY APPRECIATED.

Description: LAND & GENERAL STORE

Location: 6828 MAIN ST

TAX BILL

COUNTRY STORE READSBORO LLC

6828 VT ROUTE 100 READSBORO VT 05350 SPAN # 513-161-10632 SCL CODE: 161 TOTAL PARCEL ACRES 0.69

FOR INCOME TAX PURPOSES

ASSESSED V	ALUE	NONHOMESTEAD
REAL	235,900	235,900
TOTAL TAXABLE VALUE	235,900	235,900
GRAND LIST VALUES	2,359.00	2,359.00
MUNICIPAL	TAXES	EDUCATION TAXES

$\succeq$	MUNICIPAL TA	VFC						ות	UCATIO	א ייאער	<u> </u>		= <
TAX RATE NAME	TAX RATE	x GRAND	T.TST =	TAXES	тΔΥ	RATE	NAME:		RATE		ND LIST	' = та	XES
Municipal Local Agreement	1.0189	x2,35	59.00= 59.00=	2,403.58				JCATION	1.4391		2,359.00		94.84
								erse side for calculation					
					1	Payme	nts 10/202	EDUCATIO		E PAY	MENT	3,394	4.84
					2	12/	10/202		II)	AX SU	MMARY Educa	ation	
	TOTAL MUNI			2,427.88	3	03/	10/202		TOTA	L TAX		5,822	2.72
M	UNICIPAL STAT MUNICIPAL NE				4	05/	10/202	TOTAL					

#### DETACH THE STUBS BELOW AND RETURN WITH YOUR PAYMENT

#### TOWN OF READSBORO **TAX YEAR** 023-2024

1ST	PAYMENT DUE
09/	10/2023
	OWNER NAME
COUNTRY	STORE READSBORO
	PARCEL ID
VMAN105.	
	1
INUOMA	
DUE	
TRUOMA	0.00
PAID	0.00
Bal	
Due	

### TOWN OF READSBORO

**TAX YEAR** 023-2024

2ND	PAYMENT DUE
12/	10/2023
ı	OWNER NAME
COUNTRY	STORE READSBORO
	PARCEL ID
VMAN105	j.
AMOUNT	
DUE	
TUOMA	0.00
PAID	<b>0.00</b>
Bal	
Due	
2 4 5	

#### TOWN OF READSBORO **TAX YEAR**023-2024

3RI	PAYMENT DUE	
03/10/2024		
OWNER NAME		
COUNTRY	STORE READSBORO	
PARCEL ID		
VMAN105.		
AMOUNT		
DUE		
AMOUNT	0.00	
PAID	0.00	
Bal		
Due		

<b>4</b> TH	PAYMENT DUE	
05/10/2024		
OWNER NAME		
COUNTRY	STORE READSBORO	
PARCEL ID		
VMAN105.	•	
AMOUNT		
DUE		
AMOUNT	0.00	
PAID	0.00	
Bal		
Due		
_		











#### TOWN OF READSBORO

#### PO BOX 187

#### READSBORO VT 05350 clerk@readsborovt.org (802) 423-5405

Turn over to the new owner if you have sold this property.

PARCEL ID	BILL DATE	TAX YEAR
T14X850.	07/18/2023	2023-2024

TAXES UNPAID AFTER THE DUE DATE ARE DELINQUENT. MAXIMUM INTEREST AS ALLOWED BY LAW WILL BE CHARGED IN ADDITION TO A COLLECTORS FEE OF 8%. YOUR COOPERATION IS GREATLY APPRECIATED.

Description: LAND Location: TURNER RD

TAX BILL

CRAIG GEORGE H 29 GREEN HILL ROAD KILLINGWORTH CT 06419

TOTAL MUNICIPAL TAX

MUNICIPAL STATE PAYMENT

MUNICIPAL NET TAX DUE

ASSESSED VALUE

SPAN # 513-161-10194 SCL CODE: 161 TOTAL PARCEL ACRES 10.30

FOR INCOME TAX PURPOSES

NONHOMESTEAD

REAL		40,400			40,40	0
TOTAL TAXABLE	VALUE _	40,400			40,40	0
GRAND LIST	VALUES	404.00			404.0	0
TAX RATE NAME	MUNICIPAL TAXI TAX RATE x	ES GRAND LIST =	TAXES	TAX RATE NAME	EDUCATION TAXES TAX RATE x GRAND LIST =	TAXES
Municipal Local Agreement	1.0189 0.0103	x404.00= x404.00=	411.64 4.16	NONHOMESTEAD EDUCA	ATION 1.4391 x404.00=	581.40
					rse side for education calculation information.	
				Payments	TOTAL EDUCATION TAX	581.40
				1 09/10/2023	EDUCATION STATE PAYMENT EDUCATION NET TAX DUE	
				2 12/10/2023	TAX SUMMARY	
			415.00	3 03/10/2024	Municipal + Educati TOTAL TAX	on 997.20

#### DETACH THE STUBS BELOW AND RETURN WITH YOUR PAYMENT

415.80

#### TOWN OF READSBORO **TAX YEAR** 023-2024

_			
<b>1ST</b>	PAYMENT I	UE	
09/1	10/2023		
(	OWNER NAME		
CRAIG GE	ORGE H		
	PARCEL ID		
T14X850.			
AMOUNT			
DUE			
TOUOMA		0.00	
PAID		<b>0.</b> 00	
Bal			
Due			

#### TOWN OF READSBORO TAX YEAR 023-2024

2NE	PAYMENT DUE			
12/	10/2023			
	OWNER NAME			
CRAIG (	GEORGE H			
	PARCEL ID			
T14X850	T14X850.			
AMOUNT				
DUE				
TRUOMA	0.00			
PAID	0.00			
Bal				
Due				

#### TOWN OF READSBORO **TAX YEAR**023-2024

05/10/2024

TOTAL STATE PAYMENT

TOTAL NET TAX DUE

(3RI	PAYMENT DUE				
03.	03/10/2024				
	OWNER NAME				
CRAIG G	EORGE H				
	PARCEL ID				
T14X85	0.				
AMOUNT					
DUE					
AMOUNT	0.00				
PAID	0.00				
Bal					
Due					

<b>4</b> TH	PAYMENT	DUE			
05,	05/10/2024				
C	WNER NAM	<u>c</u>			
CRAIG GE	ORGE H				
	PARCEL II	)			
T14X850.	,				
TRUOMA					
DUE					
AMOUNT		0.00			
PAID		0.00			
Bal					
Due					











#### TOWN OF READSBORO

#### PO BOX 187

#### READSBORO VT 05350 clerk@readsborovt.org (802) 423-5405

Turn over to the new owner if you have sold this property.

PARCEL ID BILL DATE | TAX YEAR T25X090. 07/18/2023 2023-2024

TAXES UNPAID AFTER THE DUE DATE ARE DELINQUENT. MAXIMUM INTEREST AS ALLOWED BY LAW WILL BE CHARGED IN ADDITION TO A COLLECTORS FEE OF 8%. YOUR COOPERATION IS GREATLY APPRECIATED.

Description: LAND & DWELLING Location: 11 POTTER HILL RD

TAX BILL

CRAWFORD BURDYS 11 POTTER HILL ROAD READSBORO VT 05350

HOUSESITE TAX INFORMATION SPAN # 513-161-10307 SCL CODE: 161 3.80 TOTAL PARCEL ACRES HOUSESITE VALUE 142,700 HOUSESITE EDUCATION TAX 1,888.92 HOUSESITE MUNICIPAL TAX 1,468.67 HOUSESITE TOTAL TAX 3,357.59

FOR INCOME TAX PURPOSES

1	ASSESSED VA	LUE		HOMESTEA	D			
REAL		147,200		147,200				
TOTAL TAXABLE	VALUE	147,200		147,200				
GRAND LIST V	/ALUES	1,472.00		1,472.00				
TAX RATE NAME	MUNICIPAL TAX RATE	AXES x GRAND LIST =	TAXES	TAX RATE NAME	EDU TAX	CATION RATE :	TAXES  K GRAND LIST =	TAXES
Municipal Local Agreement	1.0189 0.0103	x1,472.00= x1,472.00=	1,499.79 15.16	HOMESTEAD EDUCATIO	)N 1	1.3237	x1,472.00=	1,948.49
					se side for e alculation in			
				Payments 1 09/10/2023	EDUCATION	STATE	TION TAX PAYMENT TAX DUE	1,948.49
				2 12/10/2023	Mu		X SUMMARY al + Educati	on
	TOTAL MUNI UNICIPAL STAT MUNICIPAL NE	E PAYMENT	1,514.95	3 03/10/2024 4 05/10/2024	TOTAL STA		MENT	3,463.44
		ACH THE STIES I	DELON AND	DEMITON WINE YOU				

#### TOWN OF READSBORO **TAX YEAR** 023-2024

1ST	PAYMENT	DUE
09/1	.0/2023	
C	WNER NAM	E
CRAWFORD	BURDYS	
1	PARCEL II	)
T25X090.		
AMOUNT		
DUE		
TUOMA		0.00
PAID		<b>0.</b> 00
Bal		
Due		

## TOWN OF READSBORO

**TAX YEAR** 023-2024

2ND	PAYMENT	DUE
12/	10/2023	
	OWNER NA	ME
CRAWFOR	RD BURDYS	
	PARCEL I	.D
T25X090	).	
AMOUNT		
DUE		
TRUOMA		0.00
PAID		
Bal		
Due		

#### TOWN OF READSBORO **TAX YEAR**023-2024

3RI	PAYMENT DUE
03,	/10/2024
	OWNER NAME
CRAWFOR	D BURDYS
	PARCEL ID
T25X09	0.
AMOUNT	
DUE	
AMOUNT	0.00
PAID	0.00
Bal	
Due	

<b>4</b> TH	PAYMENT	DUE `
05,	/10/2024	
0	WNER NAM	ΜE
CRAWFORD	BURDYS	
	PARCEL 1	ID
T25X090.		
TRUOMA		
DUE		
AMOUNT		0.00
PAID		0.00
Bal		
Due		









#### TOWN OF READSBORO

#### PO BOX 187

#### READSBORO VT 05350 clerk@readsborovt.org (802) 423-5405

Turn over to the new owner if you have sold this property.

PARCEL ID BILL DATE TAX YEAR DH0X007. 07/18/2023 2023-2024

TAXES UNPAID AFTER THE DUE DATE ARE DELINQUENT. MAXIMUM INTEREST AS ALLOWED BY LAW WILL BE CHARGED IN ADDITION TO A COLLECTORS FEE OF 8%. YOUR COOPERATION IS GREATLY APPRECIATED.

Description: LAND & DWELLING Location: 359 RUE MADELINE

TAX BILL

CRIDDLE RICHARD C COOMBS DEBORA A 359 RUE MADELINE READSBORO VT 05350 SPAN # 513-161-10196 SCL CODE: 161 TOTAL PARCEL ACRES 1.00

FOR INCOME TAX PURPOSES

ASSESSED V	ALUE	NONHOMESTEAD
REAL	146,400	146,400
TOTAL TAXABLE VALUE	146,400	146,400
GRAND LIST VALUES	1,464.00	1,464.00
MUNICIPAL	TAXES	EDUCATION TAXES

MUNICIPAL TAXES									EDUCA	TION	TAX	ES		
TAX RATE NAME	TAX RATE	x GRAND	LIST =	TAXES	TAX	RATE	NAME	T2	X RA	TE	x GRA	AND LIS	r =	TAXES
Municipal Local Agreement	1.0189 0.0103	•	64.00= 64.00=	1,491.64 15.08		OMESTE	AD EDU	JCATION	1.4	4391	2	x1,464.0	0=	2,106.84
								erse side fo calculation						
						Payme	nts	TOI	AL E	EDUC	ATION	VAT V		2,106.84
					1	09/1	10/202	EDUCATI EDUCA						
					2	12/1	10/202		Muss			JMMARY F Educ		
	TOTAL MUNI	CIPAL T	AX	1,506.72	3	03/1	10/202				L TAX			 3,613.56
π	UNICIPAL STAT	TE PAYME	NT		4	05/1	10/202	TOTAL S	TATE	E PA	YMEN	r		
	MUNICIPAL NE	TAX D	UE			33/1	20,202	TOTAL	NE?	TA	X DUE	Z		

#### DETACH THE STUBS BELOW AND RETURN WITH YOUR PAYMENT

#### TOWN OF READSBORO **TAX YEAR** 023-2024

1ST	PAYMENT	DUE				
09/1	10/2023					
(	OWNER NAM	Æ				
CRIDDLE	RICHARD C					
PARCEL ID						
DH0X007.						
AMOUNT						
DUE						
TOUOMA		0.00				
PAID		0.00				
Bal						
Due						

#### TOWN OF READSBORO **TAX YEAR** 023-2024

2NE	PAYMENT DUE					
12/10/2023						
	OWNER NAME					
CRIDDLE RICHARD C						
PARCEL ID						
DH0X007.						
AMOUNT						
DUE						
AMOUNT	0.00					
PAID	0.00					
Bal						
Due						

#### TOWN OF READSBORO **TAX YEAR**023-2024

PAYMENT DUE					
PAIMENI DUE					
10/2024					
OWNER NAME					
RICHARD C					
PARCEL ID					
DH0X007.					
0.00					
0.00					

<b>4</b> TH	PAYMENT	DUE
05	/10/2024	
C	WNER NAM	Œ
CRIDDLE	RICHARD C	
	PARCEL II	)
DH0X007	5	
AMOUNT		
DUE		
AMOUNT		0.00
PAID		0.00
Bal		
Due		









#### TOWN OF READSBORO

#### PO BOX 187

#### READSBORO VT 05350 clerk@readsborovt.org (802) 423-5405

Turn over to the new owner if you have sold this property.

PARCEL ID BILL DATE TAX YEAR VSCL203. 07/18/2023 2023-2024

TAXES UNPAID AFTER THE DUE DATE ARE DELINQUENT. MAXIMUM INTEREST AS ALLOWED BY LAW WILL BE CHARGED IN ADDITION TO A COLLECTORS FEE OF 8%. YOUR COOPERATION IS GREATLY APPRECIATED.

Description: LAND & DWELLING

TAX BILL

Location: 107 SCHOOL ST

CRISTOFOLINI ALDO R MARGIE A CRISTOFOLINI

P.O.BOX 11

READSBORO VT 05350

HOUSESITE TAX INFORMATION

SPAN # 513-161-10197 SCL CODE: 161

0.09 TOTAL PARCEL ACRES

HOUSESITE VALUE 103,400

HOUSESITE EDUCATION TAX 1,368.71 HOUSESITE MUNICIPAL TAX

1,064.17 HOUSESITE TOTAL TAX 2,432.88

FOR INCOME TAX PURPOSES

	ASSESSED VA	LUE		HOMESTEA	D			
REAL		103,400		103,400				
TOTAL TAXABLE	VALUE	103,400		103,400				
GRAND LIST	VALUES	1,034.00		1,034.00				
TAX RATE NAME	MUNICIPAL TAX RATE	AXES x GRAND LIST =	TAXES	TAX RATE NAME	EDU TAX I	CATION RATE 2	TAXES  K GRAND LIST =	TAXES
Municipal Local Agreement	1.0189 0.0103	x1,034.00= x1,034.00=	1,053.52 10.65	HOMESTEAD EDUCATIO	N 1	.3237	x1,034.00=	1,368.71
					se side for e alculation in			
				Payments	TOTAL	EDUCA	TION TAX	1,368.71
				1 09/10/2023	EDUCATION EDUCATION		PAYMENT TAX DUE	
				2 12/10/2023	Mu		X SUMMARY al + Educati	on
	TOTAL MUNI	CTDAT MAY	1,064.17	3 03/10/2024		TOTAL		2,432.88
м	JNICIPAL STAT		1,004.17	4 05/10/2024	TOTAL STA	TE PAY	MENT	
	MUNICIPAL NE	T TAX DUE		00,10,2024	TOTAL N	ET TAX	DUE	
	DE	י ארם ישוד פייוופכ	RELOW AND	DETIIDN WITH VO	ID DAVMENT			

TOWN OF READSBORO TAX YEAR 023-2024

1ST PAYMENT DUE 09/10/2023 OWNER NAME CRISTOFOLINI ALDO R PARCEL ID VSCL203. TUUOMA DUE TUUOMA 0.00 PAID Bal

TOWN OF READSBORO

**TAX YEAR** 023-2024

2ND PAYMENT DUE 12/10/2023 OWNER NAME CRISTOFOLINI ALDO R PARCEL ID VSCL203. AMOUNT DUE THUUMA 0.00 PAID Bal

TOWN OF READSBORO **TAX YEAR**023-2024

3RD PAYMENT DUE 03/10/2024 OWNER NAME CRISTOFOLINI ALDO R PARCEL ID VSCL203. AMOUNT DUE AMOUNT 0.00 PAID Bal Due

TOWN OF READSBORO **TAX YEAR** 2023-2024

4TH	PAYM	1ENT	DUE	
05.	/10/2	024		
C	WNER	NAME	E	
CRISTOFO	LINI	ALDO	R	
	PARCE	L ID	)	
VSCL203.				
AMOUNT				
DUE				
AMOUNT			0.00	
PAID			0.00	
Bal				
Due				,



Due



Due





#### TOWN OF READSBORO

#### PO BOX 187

#### READSBORO VT 05350 clerk@readsborovt.org (802) 423-5405

Turn over to the new owner if you have sold this property.

PARCEL ID	BILL DATE	TAX YEAR
VMAN127.	07/18/2023	2023-2024

TAXES UNPAID AFTER THE DUE DATE ARE DELINQUENT. MAXIMUM INTEREST AS ALLOWED BY LAW WILL BE CHARGED IN ADDITION TO A COLLECTORS FEE OF 8%. YOUR COOPERATION IS GREATLY APPRECIATED.

Description: LAND & DWELLING

TAX BILL

Location: 6967 MAIN ST

CRISTOFOLINI SHARILYNN

PO BOX 34

READSBORO VT 05350

HOUSESITE TAX INFORMATION

SPAN # 513-161-10311 SCL CODE: 161

TOTAL PARCEL ACRES 0.09

HOUSESITE VALUE 112,900

HOUSESITE EDUCATION TAX 1,494.46

HOUSESITE MUNICIPAL TAX 1,161.94
HOUSESITE TOTAL TAX 2,656.40

TE TOTAL TAX 2,656.40
FOR INCOME TAX PURPOSES

			1011 111001111 11111 1 0111 00210
ASSESSED V	ALUE	HOMESTEAD	
REAL	112,900	112,900	
		110.00	
TOTAL TAXABLE VALUE	112,900	112,900	
GRAND LIST VALUES	1,129.00	1,129.00	
MUNICIPAL	TAXES		EDUCATION TAXES
<b>## ## ## ## ## ##</b>	W CDAND TICH -	TAVEC TAV DATE NAME	יייע איייע איייע איייע איייע איייע אייע

MUNICIPAL TAXES								ED	UCATIO	TAXE	S	$\overline{}$
TAX RATE NAME	TAX RATE	x GRAND	LIST =	TAXES	TAX	RATE	NAME		RATE		ND LIST	= TAXES
Municipal Local Agreement	1.0189 0.0103		29.00= 29.00=	1,150.31 11.63		STEAD	EDUCAT	TION	1.3237	х	1,129.00=	1,494.46
								verse side for e calculation i				
						Payme	nts	TOTA	L EDUC	ATION	TAX	1,494.46
					1	09/	10/202	EDUCATION EDUCAT				
					2	12/	10/202	13	11/2	AX SU	MMARY	
								M	unici	pal +	Educat	cion
	TOTAL MUNI	CTDAT TO	ΛΥ	1,161.94	3	03/	10/202	2.4	TOTA	L TAX		2,656.40
M	UNICIPAL STAT			1,101.31	Δ	05 /	10/000	TOTAL ST	ATE PA	YMENT		
	MUNICIPAL NE				4	05/	10/202	TOTAL	NET TA	X DUE		

#### DETACH THE STUBS BELOW AND RETURN WITH YOUR PAYMENT

# TOWN OF READSBORO TAX YEAR 023-2024

O9/10/2023
OWNER NAME
CRISTOFOLINI SHARILYNN
PARCEL ID
VMAN127.

AMOUNT
DUE

# PARCEL ID VMAN127. AMOUNT DUE AMOUNT PAID Bal Due

#### TOWN OF READSBORO

**TAX YEAR** 023-2024

2NE	PAYMENT DUE					
12/10/2023						
OWNER NAME						
CRISTOFOLINI SHARILYNN						
PARCEL ID						
VMAN127.						
AMOUNT						
DUE						
AMOUNT	0.00					
PAID	0.00					
Bal						
Due						

#### TOWN OF READSBORO

TAX YEAR023-2024

3RI	PAYMENT DUE					
03/10/2024						
OWNER NAME						
CRISTOFOLINI SHARILYNN						
	PARCEL ID					
VMAN12	7.					
AMOUNT						
DUE						
AMOUNT	0.00					
PAID	0.00					
Bal						
Due						

#### TOWN OF READSBORO

TAX YEAR 2023-2024

<b>4</b> TH	PAYMENT DUE
05,	/10/2024
C	WNER NAME
CRISTOFO	LINI SHARILYNN
	PARCEL ID
VMAN127.	,
TRUOMA	
DUE	
TRUOMA	0.00
PAID	0.00
Bal	
Due	







23008803



#### TOWN OF READSBORO

#### PO BOX 187

#### READSBORO VT 05350 clerk@readsborovt.org (802) 423-5405

Turn over to the new owner if you have sold this property.

PARCEL ID BILL DATE TAX YEAR T01X090. 07/18/2023 2023-2024

TAXES UNPAID AFTER THE DUE DATE ARE DELINQUENT. MAXIMUM INTEREST AS ALLOWED BY LAW WILL BE CHARGED IN ADDITION TO A COLLECTORS FEE OF 8%. YOUR COOPERATION IS GREATLY APPRECIATED.

Description: LAND & DWELLING Location: 4677 VT ROUTE 100

TAX BILL

CROSS, LYNNE S.

CROSS RYAN D , MAZZA MEGAN P.

PO BOX 186

READSBORO VT 05350

HOUSESITE TAX INFORMATION SPAN # 513-161-10545 SCL CODE: 161

1.70 TOTAL PARCEL ACRES HOUSESITE VALUE 111,800

HOUSESITE EDUCATION TAX 1,479.90 HOUSESITE MUNICIPAL TAX 1,150.62

HOUSESITE TOTAL TAX 2,630.52

					FOR I	NCOME	TAX PU	JRPOSES	
	ASSESSED VA	LUE		HOMESTEAD					
REAL		111,800		111,800					
TOTAL TAXABLE	VALUE	111,800		111,800					
GRAND LIST V	VALUES	1,118.00		1,118.00					
TAX RATE NAME	MUNICIPAL TAX RATE	AXES x GRAND LIST =	TAXES	TAX RATE NAME		UCATIO RATE	N TAXES x GRAND	LIST =	TAXES
Municipal Local Agreement	1.0189 0.0103	x1,118.00= x1,118.00=	1,139.10 11.52	HOMESTEAD EDUCATION		1.3237	x1,	118.00=	1,479.90

TAX RATE NAME	TAX RATE	x GRAND LIST =	TAXES	TAX R	ATE NAME	TAX	RATE	x GRAND LIST	= TAXES
Municipal Local Agreement	1.0189 0.0103	x1,118.00= x1,118.00=	1,139.10 11.52		EAD EDUCATIO	N	1.3237	x1,118.00=	1,479.90
						se side for alculation i			
				Pa	ayments	TOTAL	L EDUC	ATION TAX	1,479.90
				1	09/10/2023	EDUCATION	N STAT	E PAYMENT	
						EDUCAT	ION NE	T TAX DUE	
				2	12/10/2023		Į.	AX SUMMARY	
						Mt	unici	pal + Educa	tion
				3	03/10/2024		TOTA	L TAX	2,630.52
	TOTAL MUNI		1,150.62			TOTAL ST			,
M	UNICIPAL STAT	E PAYMENT		4	05/10/2024	TIOIAL SI	MIE PA	THENT	
	MUNICIPAL NE	T TAX DUE				TOTAL 1	NET TA	X DUE	J

#### DETACH THE STUBS BELOW AND RETURN WITH YOUR PAYMENT

#### TOWN OF READSBORO **TAX YEAR** 023-2024

1ST PAYMENT DUE 09/10/2023 OWNER NAME CROSS, LYNNE S. PARCEL ID T01X090. TUUOMA DUE THUUMA 0.00 PAID Bal Due

## TOWN OF READSBORO

TAX YEAR 023-2024

2NE	PAYMENT DUE
12/	10/2023
	OWNER NAME
CROSS, I	LYNNE S.
	PARCEL ID
T01X090	).
AMOUNT	
DUE	
AMOUNT	0.00
PAID	
Bal	
Due	

#### TOWN OF READSBORO **TAX YEAR**023-2024

3RD PAYMENT DUE 03/10/2024 OWNER NAME CROSS, LYNNE S. PARCEL ID T01X090. AMOUNT DUE AMOUNT 0.00 PAID Bal Due

<b>4</b> TH	PAYMENT	DUE
05,	/10/2024	
C	WNER NAM	C
CROSS, LY	NNE S.	
	PARCEL II	)
T01X090.		
AMOUNT		
DUE		
AMOUNT		0.00
PAID		0.00
Bal		
Due		









#### TOWN OF READSBORO

#### PO BOX 187

#### READSBORO VT 05350 clerk@readsborovt.org (802) 423-5405

Turn over to the new owner if you have sold this property.

PARCEL ID	BILL DATE	TAX YEAR
T01X910.	07/18/2023	2023-2024
(		)

TAXES UNPAID AFTER THE DUE DATE ARE DELINQUENT. MAXIMUM INTEREST AS ALLOWED BY LAW WILL BE CHARGED IN ADDITION TO A COLLECTORS FEE OF 8%. YOUR COOPERATION IS GREATLY APPRECIATED.

Description: LAND & CAMP Location: 1349 VT ROUTE 100

TAX BILL

SPAN # 513-161-10865

SCL CODE: 161

TOTAL PARCEL ACRES

11.10

CROTEAU PAUL WILLIAM 9 BLUEBIRD DR NAUGATUCK CT 06770-5104

FOR INCOME TAX PURPOSES

ASSESSED VA	LUE		NONHOMESTEAD
REAL	69,000		69,000
TOTAL TAXABLE VALUE	69,000		69,000
GRAND LIST VALUES	690.00		690.00
MUNICIPAL T	AXES		EDUCATION TAXES
ТАУ ВАТЕ МАМЕ ТАУ ВАТЕ	Y CRAND LIST =	ТАУЕС ТАУ ВАТЕ МАМЕ	TAY DATE V CDAND LIST = TAYES

	MUNICIPAL TA	XES							EDUC	'ATTON	TAXE	S		$\overline{}$
TAX RATE NAME		x GRAND	LIST =	TAXES	TAX	RATE	NAME	T	AX R		x GRA		ST =	TAXES
Municipal Local Agreement	1.0189 0.0103		00.00= 00.00=	703.03 7.11		OMESTE	AD EDU	JCATION	1.	.4391		x690.	00=	992.98
								rerse side f e calculatio						
					1	Payme	nts	TO	TAL	EDUC	ATION	TAX		992.98
					1	09/	10/202				E PAY I TAX			
					2	12/	10/202	:3		11/2	X SU	MMAR	Y	
					3	03/	10/202	4					catio	
	TOTAL MUNI	CIPAL T	AX	710.14	Ü	007	10,202				TAX			1,703.12
MT	UNICIPAL STAT MUNICIPAL NE'				4	05/	10/202				X DUE			

#### DETACH THE STUBS BELOW AND RETURN WITH YOUR PAYMENT

#### TOWN OF READSBORO **TAX YEAR** 023-2024

<b>1ST</b>	PAYMENT I	DUE
09/2	10/2023	
(	OWNER NAMI	2
CROTEAU	PAUL WILLIA	M
	PARCEL ID	
T01X910.		
AMOUNT		
DUE		
THUOMA		0.00
PAID		0.00
Bal		
Due		

#### TOWN OF READSBORO TAX YEAR 023-2024

2NE	PAYMENT DUE
12/	10/2023
	OWNER NAME
CROTEAU	J PAUL WILLIAM
	PARCEL ID
T01X910	).
AMOUNT	
DUE	
AMOUNT	0.00
PAID	
Bal	
Due	

#### TOWN OF READSBORO **TAX YEAR**023-2024

( 3RI	PAYMENT DUE
03,	/10/2024
	OWNER NAME
CROTEAU	PAUL WILLIAM
	PARCEL ID
T01X91	0.
AMOUNT	
DUE	
AMOUNT	0.00
PAID	0.00
Bal	
Due	

<b>4</b> TH	PAYMENT DUE
05,	/10/2024
C	WNER NAME
CROTEAU	PAUL WILLIAM
	PARCEL ID
T01X910.	,
TRUOMA	
DUE	
TUOMA	0.00
PAID	0.00
Bal	
Due	









#### TOWN OF READSBORO

#### PO BOX 187

#### READSBORO VT 05350 clerk@readsborovt.org (802) 423-5405

Turn over to the new owner if you have sold this property.

PARCEL ID BILL DATE TAX YEAR ALPS010.057 07/18/2023 2023-2024

TAXES UNPAID AFTER THE DUE DATE ARE DELINQUENT. MAXIMUM INTEREST AS ALLOWED BY LAW WILL BE CHARGED IN ADDITION TO A COLLECTORS FEE OF 8%. YOUR COOPERATION IS GREATLY APPRECIATED.

Description: LAND

Location: ALPENDORF AVE

TAX BILL

CRUZ MIGUEL 243 ROANOAK AVE WILLIMANTIC CT 062226

SPAN # 513-161-10818 SCL CODE: 161 TOTAL PARCEL ACRES 1.10

FOR INCOME TAX PURPOSES

ASSESSED VA	LUE	NONHOMESTEAD
REAL	12,200	12,200
TOTAL TAXABLE VALUE	12,200	12,200
GRAND LIST VALUES	122.00	122.00

	MUNICIPAL T	AXES		•		,			EDUCAT	ION	TAXES	3	
TAX RATE NAME	TAX RATE	x GRAND	LIST =	TAXES	TAX	RATE	NAME	T?	X RAT	E x	GRAN	ND LIST =	TAXES
Municipal Local Agreement	1.0189 0.0103		22.00= 22.00=	124.29 1.26		MESTE.	AD EDU	CATION	1.43	91		x122.00=	175.57
								erse side fo calculation					
						Payme	nts	TOT	AL ED	UCA'	TION	TAX	175.57
					1		10/2023	EDUCATI EDUCA					
					2	12/	10/2023					MMARY	
				105 55	3	03/	10/2024				al + TAX	Education	301.12
v	TOTAL MUNI			125.55	_			TOTAL S	TATE	PAY	MENT		
м	UNICIPAL STAT MUNICIPAL NE				4	05/	10/2024	TOTAL					

#### DETACH THE STUBS BELOW AND RETURN WITH YOUR PAYMENT

#### TOWN OF READSBORO **TAX YEAR** 023-2024

1ST PAYMENT DUE 09/10/2023 OWNER NAME CRUZ MIGUEL PARCEL ID ALPS010.057 **AMOUNT** DUE THUUMA 0.00 PAID Bal

## TOWN OF READSBORO

**TAX YEAR** 023-2024

		$\overline{}$						
2NE	PAYMENT	DUE `						
12/10/2023								
	OWNER NAM	Œ						
CRUZ MI	IGUEL							
	PARCEL I	D						
ALPS010	0.057							
AMOUNT								
DUE								
TRUOMA		0.00						
PAID		0.00						
Bal								
Due								

#### TOWN OF READSBORO

TAX YEAR023-2024

3RI	PAYMENT DUE
03	/10/2024
	OWNER NAME
CRUZ MI	GUEL
	PARCEL ID
ALPS01	0.057
AMOUNT	
DUE	
AMOUNT	0.00
PAID	0.00
Bal	
Due	

#### TOWN OF READSBORO **TAX YEAR** 2023-2024

4TH PAYMENT DUE 05/10/2024 OWNER NAME CRUZ MIGUEL PARCEL ID ALPS010.057 AMOUNT DUE AMOUNT 0.00 PAID Bal Due



Due







#### TOWN OF READSBORO

#### PO BOX 187

#### READSBORO VT 05350 clerk@readsborovt.org (802) 423-5405

Turn over to the new owner if you have sold this property.

PARCEL ID	BILL DATE	TAX YEAR
ALPS080.011	07/18/2023	2023-2024

TAXES UNPAID AFTER THE DUE DATE ARE DELINQUENT. MAXIMUM INTEREST AS ALLOWED BY LAW WILL BE CHARGED IN ADDITION TO A COLLECTORS FEE OF 8%. YOUR COOPERATION IS GREATLY APPRECIATED.

Description: LAND

Location: HEARTWELLVILLE VIEW DR

TAX BILL

CRUZ MIGUEL 243 ROANOAK AVE WILLIMANTIC CT 06226 SPAN # 513-161-10688 SCL CODE: 161 TOTAL PARCEL ACRES 1.10

FOR INCOME TAX PURPOSES

		_	
ASSESSED VA	LUE		NONHOMESTEAD
REAL	9,800		9,800
TOTAL TAXABLE VALUE	9,800		9,800
GRAND LIST VALUES	98.00		98.00
MUNICIPAL T	AXES		EDUCATION TAXES
TAX RATE NAME TAX RATE	x GRAND LIST =	TAXES TAX RATE NAME	TAX RATE x GRAND LIST = TAXES
M	00 00	00.04	

	MUNICIPAL TAX	ES				E	DUCATIO	ON TAXE:	S	
TAX RATE NAME	TAX RATE x	GRAND LIST =	TAXES	TAX RAT	E NAME	TA	X RATE	x GRA	ND LIST =	TAXES
Municipal	1.0189	x98.00=	99.84							
Local Agreement	0.0103	x98.00=	1.01	NONHOMES	read edu	CATION	1.4391		x98.00=	141.03
						erse side for calculation				
				Pay	nents	TOT	AL EDU	CATION	TAX	141.03
				1 0	9/10/202	3 EDUCATI	ON STA	TE PAY	MENT	
							TION N	ET TAX	DUE	
				2 1	2/10/202	3	Į	AX SU	MMARY	
							Munici	pal +	Education	
			100.85		3/10/202	4	TOT	AL TAX		241.88
_	TOTAL MUNICI		100.65			TOTAL S	ጥልጥፎ ው	ΔΥΜΕΝΤ		
l N	MUNICIPAL STATE	PAYMENT		4 0.	5/10/202	4				
	MUNICIPAL NET	TAX DUE				TOTAL	NET T	AX DUE		

#### DETACH THE STUBS BELOW AND RETURN WITH YOUR PAYMENT

#### TOWN OF READSBORO **TAX YEAR** 023-2024

1ST	PAYMENT	DUE						
09/1	10/2023							
(	OWNER NAME							
CRUZ MIG	UEL							
:	PARCEL II	)						
ALPS080.011								
AMOUNT								
DUE								
TOUOMA		0.00						
PAID		0.00						
Bal								
Due								

#### TOWN OF READSBORO **TAX YEAR** 023-2024

2NE	PAYMENT DUE							
12/	12/10/2023							
	OWNER NAME							
CRUZ M	IGUEL							
	PARCEL ID							
ALPS080	0.011							
AMOUNT								
DUE								
AMOUNT	0.00							
PAID	0.00							
Bal								
Due								

#### TOWN OF READSBORO **TAX YEAR**023-2024

0
U

4TH	PAYME	NT	DUE '
05	/10/202	24	
0	WNER N	AΜ	E
CRUZ MIG	UEL		
	PARCEL	II	D
ALPS080	.011		
TRUOMA			
DUE			
AMOUNT			0.00
PAID			0.00
Bal	·		•
Due			











#### TOWN OF READSBORO

#### PO BOX 187

#### READSBORO VT 05350 clerk@readsborovt.org (802) 423-5405

Turn over to the new owner if you have sold this property.

PARCEL ID	BILL DATE	TAX YEAR
T36X250.	07/18/2023	2023-2024

TAXES UNPAID AFTER THE DUE DATE ARE DELINQUENT. MAXIMUM INTEREST AS ALLOWED BY LAW WILL BE CHARGED IN ADDITION TO A COLLECTORS FEE OF 8%. YOUR COOPERATION IS GREATLY APPRECIATED.

Description: LAND & CAMP Location: VT ROUTE 100

TAX BILL

CSCW, LLC

C/O MARGARET LORD 30-BOKUM ROAD #104 ESSEX CT 06426 
 SPAN # 513-161-10467
 SCL CODE: 161

 TOTAL PARCEL ACRES
 50.00

FOR INCOME TAX PURPOSES

ASSESSED V	ALUE	NONHOMESTEAD
REAL	116,600	116,600
EXEMPTION		
LAND USE	63,300	63,300
TOTAL TAXABLE VALUE	53,300	53,300
GRAND LIST VALUES	533.00	533.00

Municipal 1.0189 x533.00= 543.07 Local Agreement 0.0103 x533.00= 5.49 NONHOMESTEAD EDUCATION 1.4391 x533.00= 767.0  See reverse side for education tax rate calculation information.  Payments TOTAL EDUCATION TAX 767.0  1 09/10/2023 EDUCATION STATE PAYMENT EDUCATION NET TAX DUE  2 12/10/2023 TAX SUMMARY  Municipal + Education	( GRAND LIST	VALUES	333.00			395.	00
Municipal   1.0189   x533.00		MUNICIPAL T	AXES			EDUCATION TAXES	
Local Agreement 0.0103 x533.00= 5.49 NONHOMESTEAD EDUCATION 1.4391 x533.00= 767.00  See reverse side for education tax rate calculation information.    Payments	TAX RATE NAME	TAX RATE	x GRAND LIST =	TAXES	TAX RATE NAME	TAX RATE x GRAND LIST =	TAXES
See reverse side for education tax rate calculation information.    Payments	Municipal	1.0189	x533.00=	543.07			
TOTAL MUNICIPAL TAX MUNICIPAL STATE PAYMENT  TOTAL MUNICIPAL STATE PAYMENT  MUNICIPAL STATE PAYMENT  TOTAL COLUMN TAX 767.00  Payments  1 09/10/2023 EDUCATION STATE PAYMENT EDUCATION NET TAX DUE  2 12/10/2023 TAX SUMMARY Municipal + Education  TOTAL TAX 1,315.66  4 05/10/2024 TOTAL STATE PAYMENT	Local Agreement	0.0103	x533.00=	5.49	NONHOMESTEAD EDUCA	TION 1.4391 x533.00=	767.04
1							
EDUCATION NET TAX DUE  2 12/10/2023 TAX SUMMARY  Municipal + Education  TOTAL MUNICIPAL TAX MUNICIPAL STATE PAYMENT  548.56 4 05/10/2024 TOTAL STATE PAYMENT  TOTAL STATE PAYMENT					Payments	TOTAL EDUCATION TAX	767.04
2 12/10/2023  TAX SUMMARY  Municipal + Education  TOTAL MUNICIPAL TAX MUNICIPAL STATE PAYMENT  548.56  4 05/10/2024  TOTAL STATE PAYMENT  TOTAL STATE PAYMENT					1 09/10/2023	EDUCATION STATE PAYMENT	
TOTAL MUNICIPAL TAX 548.56 MUNICIPAL STATE PAYMENT  TOTAL STATE PAYMENT  MUNICIPAL STATE PAYMENT  MUNICIPAL STATE PAYMENT  TOTAL STATE PAYMENT						EDUCATION NET TAX DUE	
TOTAL MUNICIPAL TAX 548.56 MUNICIPAL STATE PAYMENT  4 05/10/2024 TOTAL TAX 1,315.6					2 12/10/2023	TAX SUMMARY	
TOTAL MUNICIPAL TAX 548.56  MUNICIPAL STATE PAYMENT  4 05/10/2024  TOTAL TAX 1,315.6						Municipal + Educat	ion
MUNICIPAL STATE PAYMENT  4 05/10/2024  TOTAL STATE PAYMENT				F40 F6		TOTAL TAX	1,315.60
MUNICIPAL STATE PAIMENT 4 05/10/2024				348.36	-	TOTAL STATE PAYMENT	
MUNICIPAL NET TAX DUE	1				4 05/10/2024		
		MUNICIPAL NE	ET TAX DUE			TOTAL NET TAX DUE	

#### DETACH THE STUBS BELOW AND RETURN WITH YOUR PAYMENT

# TOWN OF READSBORO TAX YEAR 023-2024

1ST	PAYMENT	DUE		
09/10/2023				
(	OWNER NAM	Œ		
CSCW, LL	С			
:	PARCEL II	)		
T36X250.				
AMOUNT				
DUE				
TUNOMA		0.00		
PAID		0.00		
Bal				
Due				

## TOWN OF READSBORO

**TAX YEAR** 023-2024

2NE	PAYMENT DUE				
12/	12/10/2023				
	OWNER NAME				
CSCW, I	LLC				
	PARCEL ID				
T36X250	).				
AMOUNT					
DUE					
TRUOMA	0.00				
PAID	0.00				
Bal					
Due					

# TOWN OF READSBORO TAX YEAR023-2024

3RD PAYMENT DUE

03/10/2024

OWNER NAME

CSCW, LLC

PARCEL ID

T36X250.

AMOUNT
DUE

AMOUNT
PAID

Bal
Due

<b>4</b> TH	PAYMENT	DUE				
05.	05/10/2024					
C	WNER NAM	<u>c</u>				
CSCW, LL	С					
	PARCEL II	)				
T36X250.	,					
TRUOMA						
DUE						
TUOMA		0.00				
PAID		0.00				
Bal						
Due						









123007903

#### TOWN OF READSBORO

#### PO BOX 187

#### READSBORO VT 05350 clerk@readsborovt.org (802) 423-5405

Turn over to the new owner if you have sold this property.

PARCEL ID	BILL DATE	TAX YEAR
ALPS010.079	07/18/2023	2023-2024

TAXES UNPAID AFTER THE DUE DATE ARE DELINQUENT. MAXIMUM INTEREST AS ALLOWED BY LAW WILL BE CHARGED IN ADDITION TO A COLLECTORS FEE OF 8%. YOUR COOPERATION IS GREATLY APPRECIATED.

Description: LAND

Location: ALPENDORF AVE

TAX BILL

D'ANDRIA JORDAN 2448 PINE ST EUREKA CA 95501 SPAN # 513-161-10445 SCL CODE: 161 TOTAL PARCEL ACRES 1.30

FOR INCOME TAX PURPOSES

	1011 111001111 11111 1 01111 00110
	NONHOMESTEAD
12,600	12,600
12 600	10.600
12,600	12,600
126.00	126.00
	EDUCATION TAXES
	12,600

$\succeq$	MUNICIPAL TAX	ŒS					EDUCATION TAXES
TAX RATE NAME		GRAND LIST	T = TAXES	TAX F	RATE N	NAME	
Municipal Local Agreement	1.0189 0.0103	x126.00 x126.00		NONHON	MESTEA	D EDU	UCATION 1.4391 x126.00= 181.33
							verse side for education e calculation information.
				P	aymen	its	TOTAL EDUCATION TAX 181.33
				1	09/1	0/202	23 EDUCATION STATE PAYMENT EDUCATION NET TAX DUE
				2	12/1	0/202	TAX SUMMARY
				3	02/1/	0/202	Municipal + Education
	TOTAL MUNIC	IPAL TAX	129.67	5	03/10	0/202	TOTAL TAX 311.00
	NICIPAL STATE			4	05/1	0/202	
	MUNICIPAL NET	TAX DUE					TOTAL NET TAX DUE

#### DETACH THE STUBS BELOW AND RETURN WITH YOUR PAYMENT

#### TOWN OF READSBORO **TAX YEAR** 023-2024

1ST	PAYMENT	DUE			
09/10/2023					
(	OWNER NAM	Æ			
D'ANDRIA	JORDAN				
	PARCEL II	)			
ALPS010.	079				
AMOUNT					
DUE					
TUNOMA		0.00			
PAID		0.00			
Bal					
Due					

## TOWN OF READSBORO

**TAX YEAR** 023-2024

2NE	PAYMENT DUE					
12/	12/10/2023					
	OWNER NAME					
D'ANDR	IA JORDAN					
	PARCEL ID					
ALPS010	0.079					
AMOUNT						
DUE						
TRUOMA	0.00					
PAID						
Bal						
Due						

#### TOWN OF READSBORO

**TAX YEAR**023-2024


3RI	PAYMENT DUE					
03.	03/10/2024					
	OWNER NAME					
D'ANDRI	A JORDAN					
	PARCEL ID					
ALPS01	0.079					
AMOUNT						
DUE						
AMOUNT	0.00					
PAID	0.00					
Bal						
Due						

#### TOWN OF READSBORO **TAX YEAR** 2023-2024

4TH PAYMENT DUE 05/10/2024 OWNER NAME D'ANDRIA JORDAN PARCEL ID ALPS010.079 AMOUNT DUE AMOUNT 0.00 PAID Bal Due









#### TOWN OF READSBORO

#### PO BOX 187

#### READSBORO VT 05350 clerk@readsborovt.org (802) 423-5405

Turn over to the new owner if you have sold this property.

PARCEL ID BILL DATE TAX YEAR T25X510. 07/18/2023 2023-2024

TAXES UNPAID AFTER THE DUE DATE ARE DELINQUENT. MAXIMUM INTEREST AS ALLOWED BY LAW WILL BE CHARGED IN ADDITION TO A COLLECTORS FEE OF 8%. YOUR COOPERATION IS GREATLY APPRECIATED.

Description: LAND & DWELLING Location: 1267 POTTER HILL RD

TAX BILL

DACOSTA JOSHUAH L DACOSTA CAROLINE M 132 PRINCETION ST NUTLEY NJ 07110

SPAN # 513-161-10179 SCL CODE: 161 TOTAL PARCEL ACRES 1.50

FOR INCOME TAX PURPOSES

ASSESSED V	ALUE	NONHOMESTEAD
REAL	143,300	143,300
TOTAL TAXABLE VALUE	143,300	143,300
GRAND LIST VALUES	1,433.00	1,433.00
MUNICIPAL	TAXES	EDUCATION TAXES

GKHND HIST	VALUES	-,									_,	,
	MUNICIPAL T	AXES						I	EDUCATIO	N TAXE	ES	
TAX RATE NAME	TAX RATE	x GRAND	LIST =	TAXES	TAX	RATE	NAME	TA	X RATE	x GRA	AND LIST =	TAXES
Municipal	1.0189	x1,4	33.00=	1,460.05								
Local Agreement	0.0103	x1,4	33.00=	14.76	NONHO	OMESTE	AD EDUC	ATION	1.4391	2	k1,433.00=	2,062.23
								rse side fo calculation				
						Payme	nts	TOT	AL EDU	CATION	TAX	2,062.23
					1	09/1	10/2023	EDUCATI EDUCA	ON STA			
					2	12/1	10/2023		Į.	'AX SU	JMMARY	
									Munici	pal +	Educat	ion
				1,474.81	3	03/1	10/2024		TOTA	AL TAX		3,537.04
_	TOTAL MUN			1,4/4.01				TOTAL S	ייייעייי. ס	ΔΥΜΕΝΊ	p.	
I.	MUNICIPAL STA	TE PAYME	INT		4	05/1	10/2024					
	MUNICIPAL N	ET TAX D	UE					TOTAL	NET T	AX DUE	E	
					1			1				,

#### DETACH THE STUBS BELOW AND RETURN WITH YOUR PAYMENT

#### TOWN OF READSBORO **TAX YEAR** 023-2024

_					
1ST	PAYMENT DUE				
09/1	09/10/2023				
	OWNER NAME				
DACOSTA JOSHUAH L					
	PARCEL ID				
T25X510.					
AMOUNT					
DUE					
TUNOMA	0.00				
PAID	0.00				
Bal					
Due					

#### TOWN OF READSBORO **TAX YEAR** 023-2024

2ND	PAYMENT DUE					
12/10/2023						
	OWNER NAME					
DACOSTA	DACOSTA JOSHUAH L					
PARCEL ID						
T25X510.						
TRUDOMA						
DUE						
TRUDOMA	0.00					
PAID						
Bal						
Due						

#### TOWN OF READSBORO TAX YEAR023-2024

3RI	PAYMENT DUE				
03/10/2024					
	OWNER NAME				
DACOSTA	JOSHUAH L				
	PARCEL ID				
T25X51	T25X510.				
AMOUNT					
DUE					
AMOUNT	0.00				
PAID	0.00				
Bal					
Due					
	·				

<b>4</b> TH	PAYMENT	DUE \				
05,	/10/2024					
C	OWNER NAME					
DACOSTA	JOSHUAH L					
	PARCEL II	)				
T25X510.						
AMOUNT						
DUE						
AMOUNT		0.00				
PAID		0.00				
Bal		•				
Due						











#### TOWN OF READSBORO

#### PO BOX 187

#### READSBORO VT 05350 clerk@readsborovt.org (802) 423-5405

Turn over to the new owner if you have sold this property.

PARCEL ID BILL DATE TAX YEAR T14X700. 07/18/2023 2023-2024

TAXES UNPAID AFTER THE DUE DATE ARE DELINQUENT. MAXIMUM INTEREST AS ALLOWED BY LAW WILL BE CHARGED IN ADDITION TO A COLLECTORS FEE OF 8%. YOUR COOPERATION IS GREATLY APPRECIATED.

Description: LAND & CAMP Location: 285 TURNER RD

TAX BILL

DAGON THOMAS & DIANE C

21 BROWN DR

ANDOVER CT 06232

ASSESSED VALUE

SPAN # 513-161-10210 SCL CODE: 161 TOTAL PARCEL ACRES 5.60

FOR INCOME TAX PURPOSES

NONHOMESTEAD

REAL		71,800					71,800	)
TOTAL TAXABLE VALUE		71,800					71,800	
GRAND LIST								, ———
TAX RATE NAME	MUNICIPAL 1 TAX RATE	raxes x Grand List =	TAXES	TAX RATE NAME	EDU TAX 1	CATION TA	XES RAND LIST =	TAXES
Municipal Local Agreement	1.0189 0.0103	x718.00= x718.00=	731.57 7.40	NONHOMESTEAD EDUCA	ATION 1	1.4391	x718.00=	1,033.27
					rse side for e calculation in			
				Payments	TOTAL	EDUCATI	ON TAX	1,033.27
				1 09/10/2023	EDUCATION EDUCATI	STATE PON NET T		
				2 12/10/2023			SUMMARY	
	TOTAL MUN	ICIPAL TAX	738.97	3 03/10/2024	Mu	nicipal TOTAL T	+ Education	on 1,772.24
	MUNICIPAL STA	TE PAYMENT		4 05/10/2024	TOTAL STA	TE PAYME ET TAX D		

#### DETACH THE STUBS BELOW AND RETURN WITH YOUR PAYMENT

#### TOWN OF READSBORO **TAX YEAR** 023-2024

$\overline{}$				
1ST	PAYMENT DUE			
09/	10/2023			
OWNER NAME				
DAGON THOMAS & DIANE C				
	PARCEL ID			
Г14X700.				
AMOUNT				
DUE				
THUUMA	0.00			
PAID	0.00			
Bal				
Due				

#### TOWN OF READSBORO **TAX YEAR** 023-2024

2NE	PAYMENT DUE				
12/	12/10/2023				
	OWNER NAME				
DAGON 7	DAGON THOMAS & DIANE C				
PARCEL ID					
T14X700.					
AMOUNT					
DUE					
TRUOMA	0.00				
PAID					
Bal					
Due					

#### TOWN OF READSBORO **TAX YEAR**023-2024

3RI	D PAYMENT DUE					
03/10/2024						
	OWNER NAME					
DAGON T	HOMAS & DIANE C					
	PARCEL ID					
T14X70	T14X700.					
AMOUNT						
DUE						
AMOUNT	0.00					
PAID	0.00					
Bal						
Due						

<b>4TH</b>	PAYMENT DUE				
05/10/2024					
	WNER NAME				
DAGON TH	OMAS & DIANE C				
	PARCEL ID				
T14X700	•				
AMOUNT					
DUE					
AMOUNT	0.00				
PAID	0.00				
Bal					
Due	_				









#### TOWN OF READSBORO

#### PO BOX 187

#### READSBORO VT 05350 clerk@readsborovt.org (802) 423-5405

Turn over to the new owner if you have sold this property.

BILL DATE	TAX YEAR
07/18/2023	2023-2024
	07/18/2023

TAXES UNPAID AFTER THE DUE DATE ARE DELINQUENT. MAXIMUM INTEREST AS ALLOWED BY LAW WILL BE CHARGED IN ADDITION TO A COLLECTORS FEE OF 8%. YOUR COOPERATION IS GREATLY APPRECIATED.

Description: LAND

Location: KING HILL RD

TAX BILL

DAHLMEYER FREDERICK D

P.O.BOX 694 DURHAM CT 06422 

 SPAN # 513-161-10684
 SCL CODE: 161

 TOTAL PARCEL ACRES
 10.70

FOR INCOME TAX PURPOSES

ASSESSED VA	LUE	NONHOMESTEAD
REAL	41,000	41,000
TOTAL TAXABLE VALUE	41,000	41,000
	,	11,000
GRAND LIST VALUES	410.00	410.00
MUNICIPAL T	AXES	EDUCATION TAXES

	MUNICIPAL T	AXES						F	DUCATIO	N TAXE	S		$\overline{}$
TAX RATE NAME	TAX RATE	x GRAND	LIST =	TAXES	TAX	RATE	NAME		X RATE		ND LIST	=	TAXES
Municipal Local Agreement	1.0189 0.0103		10.00= 10.00=	417.75 4.22		OMESTE	AD EDU	JCATION	1.4391		x410.00	=	590.03
								rerse side for calculation					
						Payme	nts	TOT	AL EDU	CATION	TAX		590.03
					1	09/	10/202	3 EDUCATI	ON STA	re pay	MENT		
								EDUCA	TION N	ET TAX	DUE		
					2	12/	10/202	:3	Д	AX SU	JMMARY		
									Munici	pal +	- Educa	ation	
			<b></b>	421.97	3	03/	10/202	4	TOTA	L TAX		1	,012.00
М	TOTAL MUNI UNICIPAL STA			421.97	_			TOTAL S	TATE P	AYMENT			
M	MUNICIPAL STATE				4	05/	10/202		NET T	אוות א			
	MONICIPAL NE	I IAA D	OF					TOTAL	1451 17	AA DUE	4		

#### DETACH THE STUBS BELOW AND RETURN WITH YOUR PAYMENT

# TOWN OF READSBORO TAX YEAR 023-2024

1ST PAYMENT DUE							
09/1	10/2023						
(	OWNER NAME						
DAHLMEYE	R FREDERICK D						
	PARCEL ID						
T23X580.							
AMOUNT							
DUE							
TUNOMA	0.00						
PAID	0.00						
Bal							
Due							

# TOWN OF READSBORO TAX YEAR 023-2024

2NE	PAYMENT DUE						
12/	12/10/2023						
	OWNER NAME						
DAHLMEY	YER FREDERICK D						
	PARCEL ID						
T23X580.							
AMOUNT							
DUE							
TRUOMA	0.00						
PAID							
Bal							
Due							

# TOWN OF READSBORO TAX YEAR023-2024

(3RI	PAYMENT DUE					
03/10/2024						
	OWNER NAME					
DAHLMEY	ER FREDERICK D					
	PARCEL ID					
T23X58	T23X580.					
AMOUNT						
DUE						
AMOUNT	0 00					
PAID	0.00					
Bal						
Due						
<b>PAID</b> Bal	0.00					

<b>4</b> TH	I	PAYM	ENT	DUE	
05,	/1	10/2	024		
C	)W	NER	NAM	C	
DAHLMEYE	R	FRED	ERICK	D	
	P	ARCE	LII	)	
T23X580.					
TRUOMA					
DUE					
AMOUNT				0.	<b>n</b> n
PAID				0.	00
Bal					
Due					









#### TOWN OF READSBORO

#### PO BOX 187

#### READSBORO VT 05350 clerk@readsborovt.org (802) 423-5405

Turn over to the new owner if you have sold this property.

 PARCEL ID
 BILL DATE
 TAX YEAR

 123X250.
 07/18/2023
 2023-2024

TAXES UNPAID AFTER THE DUE DATE ARE DELINQUENT. MAXIMUM INTEREST AS ALLOWED BY LAW WILL BE CHARGED IN ADDITION TO A COLLECTORS FEE OF 8%. YOUR COOPERATION IS GREATLY APPRECIATED.

Description: LAND & DWELLING Location: 770 POTTER HILL RD

TAX BILL

DAHLMEYER FREDERICK D JR PO BOX 694 67 R ROUTE 17

DURHAM CT 06422

ASSESSED VALUE

 SPAN # 513-161-10211
 SCL CODE: 161

 TOTAL PARCEL ACRES
 35.00

FOR INCOME TAX PURPOSES

NONHOMESTEAD

REAL		218,200					218,200	)
TOTAL TAXABLE		218,200					218,200	
GRAND LIST	VALUES MUNICIPAL T	<u> </u>		<del> </del>	E DI	JCATION	•	, ———
TAX RATE NAME	TAX RATE	x GRAND LIST =	TAXES	TAX RATE NAME			GRAND LIST =	TAXES
Municipal Local Agreement	1.0189 0.0103	x2,182.00= x2,182.00=	2,223.21 22.47	NONHOMESTEAD EDUC	ATION	1.4391	x2,182.00=	3,140.12
					rse side for e calculation in			
				Payments	TOTAL	EDUCA	TION TAX	3,140.12
				1 09/10/2023	EDUCATION EDUCATI		PAYMENT TAX DUE	
				2 12/10/2023	Mu		K SUMMARY al + Educatio	on
м	TOTAL MUNIUNICIPAL STA	ICIPAL TAX TE PAYMENT	2,245.68	3 03/10/2024 4 05/10/2024	TOTAL STA	TOTAL	TAX	5,385.80
	MUNICIPAL N	TAX DUE			TOTAL N	ET TAX	DUE	

#### DETACH THE STUBS BELOW AND RETURN WITH YOUR PAYMENT

# TOWN OF READSBORO TAX YEAR 023-2024

$\overline{}$							
1ST PAYMENT DUE							
09/	10/2023						
(	OWNER NAME						
DAHLMEYE	R FREDERICK D JR						
	PARCEL ID						
T23X250.							
AMOUNT							
DUE							
TUOMA	0.00						
PAID	0.00						
Bal							
Due							

## TOWN OF READSBORO

TAX YEAR 023-2024

2ND	PAYMENT DUE						
12/	12/10/2023						
	OWNER NAME						
DAHLME	YER FREDERICK D JR						
	PARCEL ID						
T23X250	).						
AMOUNT							
DUE							
TRUOMA	0.00						
PAID	0.00						
Bal							
Due							

# TOWN OF READSBORO TAX YEAR023-2024

3RI	PAYMENT DUE	١						
03/10/2024								
OWNER NAME								
DAHLMEY	DAHLMEYER FREDERICK D JR							
	PARCEL ID							
T23X25	T23X250.							
AMOUNT		-						
DUE								
AMOUNT	0.00	_						
PAID	0.00							
Bal		_						
Due		Ì						

<b>4</b> TH	PAYMENT DUE					
05,	05/10/2024					
C	WNER NAME					
DAHLMEYE	R FREDERICK D JR					
	PARCEL ID					
T23X250.	T23X250.					
TRUOMA						
DUE						
AMOUNT	0.00					
PAID	0.00					
Bal						
Due						
Due						











#### TOWN OF READSBORO

#### PO BOX 187

#### READSBORO VT 05350 clerk@readsborovt.org (802) 423-5405

Turn over to the new owner if you have sold this property.

PARCEL ID	BILL DATE	TAX YEAR
T01X810.	07/18/2023	2023-2024

TAXES UNPAID AFTER THE DUE DATE ARE DELINQUENT. MAXIMUM INTEREST AS ALLOWED BY LAW WILL BE CHARGED IN ADDITION TO A COLLECTORS FEE OF 8%. YOUR COOPERATION IS GREATLY APPRECIATED.

Description: LAND & DWELLING Location: 1994 VT ROUTE 100

TAX BILL

 SPAN # 513-161-10212
 SCL CODE: 161

 TOTAL PARCEL ACRES
 3.70

DALLY CHRISTOPHER LIVING TRUST

ET AL

2308 SE 18TH CIRCLE OCALA FL 34471

FOR INCOME TAX PURPOSES

ASSESSED V	ALUE	NONHOMESTEAD
REAL	168,500	168,500
TOTAL TAXABLE VALUE	168,500	168,500
GRAND LIST VALUES	1,685.00	1,685.00

MUNICIPAL TAXES			EDUCATION TAXES									
TAX RATE NAME	TAX RATE	x GRAND	LIST =	TAXES	TAX	RATE	NAME	TAX	RATE	x GRA	ND LIST =	TAXES
Municipal Local Agreement	1.0189 0.0103		85.00= 85.00=	1,716.84 17.36		OMESTE	AD EDU	CATION	1.4391	х	x1,685.00=	2,424.88
								erse side for calculation :				
						Payme	nts	TOTA	L EDUC	CATION	TAX	2,424.88
					1	09/	10/202	EDUCATION EDUCAT				
					2	12/	10/202	3	71,	AX SU	MMARY	
								N	unici	pal +	Educati	ion
	TOTAL MUNI	CTDAT M	7 V	1,734.20	3	03/	10/202	4	TOTA	L TAX		4,159.08
м	IOTAL MONI JNICIPAL STA			1,734.20	4	05/	10/202	TOTAL ST	ATE PA	YMENT	•	
	MUNICIPAL NE				1	05/.	10/202	TOTAL	NET T	X DUE	ł	

#### DETACH THE STUBS BELOW AND RETURN WITH YOUR PAYMENT

# TOWN OF READSBORO TAX YEAR 023-2024

1ST	PAYMENT DUE			
09/2	10/2023			
(	OWNER NAME			
DALLY CH	DALLY CHRISTOPHER LIVING			
:	PARCEL ID			
r01x810.				
AMOUNT				
DUE				
TUUOMA	0.00			
PAID	0.00			
Bal				
Due	,			

# TOWN OF READSBORO TAX YEAR 023-2024

2ND	PAYMENT DUE				
12/	12/10/2023				
	OWNER NAME				
DALLY (	CHRISTOPHER LIVING				
	PARCEL ID				
T01X810	).				
AMOUNT					
DUE					
TRUOMA	0.00				
PAID	<b>0.00</b>				
Bal	_				
Due					

# TOWN OF READSBORO TAX YEAR023-2024

3RI	PAYMENT DUE			
03,	03/10/2024			
	OWNER NAME			
DALLY C	HRISTOPHER LIVING			
	PARCEL ID			
T01X81	T01X810.			
AMOUNT				
DUE				
AMOUNT	0.00			
PAID	0.00			
Bal				
Due				

# TOWN OF READSBORO TAX YEAR 2023-2024

<b>4</b> TH	PAYMENT DUE
05.	/10/2024
C	WNER NAME
DALLY CH	RISTOPHER LIVING
	PARCEL ID
T01X810.	•
AMOUNT	
DUE	
AMOUNT	0.00
PAID	0.00
Bal	
Due	









## TOWN OF READSBORO

#### PO BOX 187

#### READSBORO VT 05350 clerk@readsborovt.org (802) 423-5405

Turn over to the new owner if you have sold this property.

12.07

PARCEL ID	BILL DATE	TAX YEAR
T01X300.	07/18/2023	2023-2024
	07/10/2023	2023-202

TAXES UNPAID AFTER THE DUE DATE ARE DELINQUENT. MAXIMUM INTEREST AS ALLOWED BY LAW WILL BE CHARGED IN ADDITION TO A COLLECTORS FEE OF 8%. YOUR COOPERATION IS GREATLY APPRECIATED.

Description: LAND & DWELLING Location: 4222 VT ROUTE 100

TAX BILL

SPAN # 513-161-10213 SCL CODE: 161 TOTAL PARCEL ACRES

DAMATO JAMES PO BOX 233

READSBORO VT 05350

ASSESSED VALUE

FOR INCOME TAX PURPOSES

NONHOMESTEAD

REAL		168,400				168,40	00
TOTAL TAXAB		168,400				168,40	
GIGHNO 1115	MUNICIPAL TA	,		i	EDUC	ATION TAXES	
TAX RATE NAME	TAX RATE	x GRAND LIST =	TAXES	TAX RATE NAME	TAX RA		TAXES
Municipal Local Agreement	1.0189 0.0103	x1,684.00= x1,684.00=	1,715.81 17.35	NONHOMESTEAD EDUCA		4391 x1,684.00=	2,423.44
					rse side for edu calculation info		
				Payments	TOTAL I	EDUCATION TAX	2,423.44
				1 09/10/2023		STATE PAYMENT N NET TAX DUE	
				2 12/10/2023	Mun	TAX SUMMARY	ion
			1 500 16	3 03/10/2024		OTAL TAX	4,156.60
	TOTAL MUNI		1,733.16		TOTAL STAT		,
	MUNICIPAL STAT			4 05/10/2024		T TAX DUE	

#### DETACH THE STUBS BELOW AND RETURN WITH YOUR PAYMENT

#### TOWN OF READSBORO **TAX YEAR** 023-2024

<b>1ST</b>	PAYMENT	DUE
09/2	10/2023	
(	OWNER NAM	Æ
DAMATO J	AMES	
:	PARCEL I	D
T01X300.		
AMOUNT		
DUE		
TUNOMA		0.00
PAID		
Bal		
Due		

#### TOWN OF READSBORO TAX YEAR 023-2024

2NE	PAYMENT DUE
12/	10/2023
	OWNER NAME
DAMATO	JAMES
	PARCEL ID
T01X300	).
AMOUNT	
DUE	
AMOUNT	0.00
PAID	
Bal	
Due	

#### TOWN OF READSBORO **TAX YEAR**023-2024

$\overline{}$				$\overline{}$
3RI	PAYME	CNT	DUE	)
03	/10/202	24		
	OWNER	NAM	Œ	
DAMATO	JAMES			
	PARCE	LI	D	
T01X30	0.			
AMOUNT				
DUE				
AMOUNT			0 00	
PAID			0.00	
Bal				
Due				J
				_

4TH	PAYMENT DUE
05,	/10/2024
C	WNER NAME
DAMATO J	AMES
	PARCEL ID
T01X300.	•
AMOUNT	
DUE	
AMOUNT	0.00
PAID	0.00
Bal	
Due	









#### TOWN OF READSBORO

#### PO BOX 187

#### READSBORO VT 05350 clerk@readsborovt.org (802) 423-5405

Turn over to the new owner if you have sold this property.

PARCEL ID	BILL DATE	TAX YEAR
T18X100.	07/18/2023	2023-2024

TAXES UNPAID AFTER THE DUE DATE ARE DELINQUENT. MAXIMUM INTEREST AS ALLOWED BY LAW WILL BE CHARGED IN ADDITION TO A COLLECTORS FEE OF 8%. YOUR COOPERATION IS GREATLY APPRECIATED.

Description: LAND & DWELLING Location: 369 SMITH DRIVE

TAX BILL

DANIELE PAMELA JOAN
DANIELE CHRISTOPHER
2 BRIGHTWOOD AVENUE
HOLYOKE MA 01040

 SPAN # 513-161-10320
 SCL CODE: 161

 TOTAL PARCEL ACRES
 8.70

FOR INCOME TAX PURPOSES

ASSESSED V	ALUE	NONHOMESTEAD
REAL	152,500	152,500
TOTAL TAXABLE VALUE	152,500	152,500
GRAND LIST VALUES	1,525.00	1,525.00

MUNICIPAL TAXES			EDUCATION TAXES				$\overline{}$					
TAX RATE NAME	TAX RATE	x GRAND	LIST =	TAXES	TAX	RATE	NAME	TAX	RATE	x GRAI	ND LIST =	TAXES
Municipal Local Agreement	1.0189 0.0103		525.00= 525.00=	1,553.82 15.71		OMESTE	AD EDU	JCATION	1.4391	x	1,525.00=	2,194.63
								erse side for e calculation in				
						Payme	nts	TOTAL	EDUC	ATION	TAX	2,194.63
					1		10/202	3 EDUCATION EDUCATI				
					2	12/	10/202	3	Į.	AX SU	MMARY	
								Mu	ınici	pal +	Educati	.on
	TOTAL MUNI	CTDAT T	77.7	1,569.53	3	03/	10/202	4	TOTA	L TAX		3,764.16
м	UNICIPAL STAT			1,303.33	4	05/	10/000	TOTAL STA	ATE PA	YMENT		
	MUNICIPAL NE				-	05/	10/202	TOTAL N	ET TA	X DUE		

#### DETACH THE STUBS BELOW AND RETURN WITH YOUR PAYMENT

# TOWN OF READSBORO TAX YEAR 023-2024

1ST	PAYMENT DUE			
09/1	10/2023			
(	OWNER NAME			
DANIELE	PAMELA JOAN			
PARCEL ID				
T18X100.				
AMOUNT				
DUE				
TOUOMA	0.00			
PAID	<b>0.</b> 00			
Bal				
Due	,			

# TOWN OF READSBORO TAX YEAR 023-2024

2NE	PAYMENT DUE
12/	10/2023
	OWNER NAME
DANIELE	E PAMELA JOAN
	PARCEL ID
T18X100	).
AMOUNT	
DUE	
TRUOMA	0.00
PAID	0.00
Bal	
Due	

# TOWN OF READSBORO TAX YEAR023-2024

PAYMENT DUE
/10/2024
OWNER NAME
PAMELA JOAN
PARCEL ID
0.
0.00
0.00

# TOWN OF READSBORO TAX YEAR 2023-2024

<b>4</b> TH	PAYMENT DUE					
05.	/10/2024					
C	OWNER NAME					
DANIELE	PAMELA JOAN					
	PARCEL ID					
T18X100.	•					
AMOUNT						
DUE						
AMOUNT	0.00					
PAID	0.00					
Bal						
Due	,					









#### TOWN OF READSBORO

#### PO BOX 187

#### READSBORO VT 05350 clerk@readsborovt.org (802) 423-5405

Turn over to the new owner if you have sold this property.

PARCEL ID BILL DATE TAX YEAR T08X200. 07/18/2023 2023-2024

TAXES UNPAID AFTER THE DUE DATE ARE DELINQUENT. MAXIMUM INTEREST AS ALLOWED BY LAW WILL BE CHARGED IN ADDITION TO A COLLECTORS FEE OF 8%. YOUR COOPERATION IS GREATLY APPRECIATED.

Description: LAND & DWELLING

TAX BILL

Location: 245 ROSS RD

DARTER TIMOTHY KRAMER STEPHEN T PO BOX 248

READSBORO VT 05350

HOUSESITE TAX INFORMATION

SPAN # 513-161-10007 SCL CODE: 161

50.32 TOTAL PARCEL ACRES HOUSESITE VALUE 135,600

HOUSESITE EDUCATION TAX 1,794.94

HOUSESITE MUNICIPAL TAX 1,395.60

HOUSESITE TOTAL TAX 3,190.54 FOR INCOME TAX PURPOSES

	ASSESSED V	ALUE		HOMESTEA	AD	
REAL EXEMPTION		208,000		208,000		
LAND USE TOTAL TAXAB	LE VALUE	36,100 171,900		36,100 171,900		
GRAND LIS	T VALUES	1,719.00		1,719.00	EDUCATION TAXES	
TAX RATE NAME	TAX RATE	x GRAND LIST =	TAXES	TAX RATE NAME	TAX RATE x GRAND LIST :	= TAXES
Municipal Local Agreement	1.0189 0.0103	x1,719.00= x1,719.00=	1,751.45 17.71	HOMESTEAD EDUCATIO		2,275.44
					rse side for education calculation information.	
				Payments	TOTAL EDUCATION TAX	2,275.44
				1 09/10/2023	EDUCATION STATE PAYMENT EDUCATION NET TAX DUE	
				2 12/10/2023	TAX SUMMARY Municipal + Educat	ion
		ICIPAL TAX	1,769.16	3 03/10/2024	TOTAL TAX TOTAL STATE PAYMENT	4,044.60
	MUNICIPAL STA			4 05/10/2024	TOTAL STATE PAIMENT	

#### DETACH THE STUBS BELOW AND RETURN WITH YOUR PAYMENT

TOWN OF READSBORO TAX YEAR 023-2024

1ST PAYMENT DUE 09/10/2023 OWNER NAME DARTER TIMOTHY PARCEL ID T08X200. TUUOMA DUE TUUOMA 0.00 PAID Bal Due

TOWN OF READSBORO

**TAX YEAR** 023-2024

2ND PAYMENT DUE 12/10/2023 OWNER NAME DARTER TIMOTHY PARCEL ID T08X200. AMOUNT DUE THUUMA 0.00 PAID

TOWN OF READSBORO **TAX YEAR**023-2024

3RD PAYMENT DUE 03/10/2024 OWNER NAME DARTER TIMOTHY PARCEL ID T08X200. AMOUNT DUE AMOUNT 0.00 PAID Bal Due

TOWN OF READSBORO **TAX YEAR** 2023-2024

4TH PAYMENT DIE

410	PAIMENI DUE	
05.	/10/2024	
C	OWNER NAME	
DARTER T	CIMOTHY	
	PARCEL ID	
T08X200.		
AMOUNT		
DUE		
AMOUNT	0.00	
PAID	0.00	
Bal		
Due		





Bal

Due





#### TOWN OF READSBORO

#### PO BOX 187

#### READSBORO VT 05350 clerk@readsborovt.org (802) 423-5405

Turn over to the new owner if you have sold this property.

PARCEL ID	BILL DATE	TAX YEAR
VBRA722.	07/18/2023	2023-2024

TAXES UNPAID AFTER THE DUE DATE ARE DELINQUENT. MAXIMUM INTEREST AS ALLOWED BY LAW WILL BE CHARGED IN ADDITION TO A COLLECTORS FEE OF 8%. YOUR COOPERATION IS GREATLY APPRECIATED.

TOTAL PARCEL ACRES

HOUSESITE EDUCATION TAX

HOUSESITE MUNICIPAL TAX

HOUSESITE VALUE

HOUSESITE TAX INFORMATION

SPAN # 513-161-10216 SCL CODE: 161

Description: LAND & DWELLING

TAX BILL

Location: 74 CANAL DR

DASSATTI JAMES C/O DASSATTI ARTHUR AND ELIDE 74 CANAL DRIVE

TOTAL MUNICIPAL TAX

MUNICIPAL STATE PAYMENT

2,814.04

119,600

0.17

1,583.15

1,230.89

READSBORO VT 05350 HOUSESITE TOTAL TAX 2,
FOR INCOME TAX PURPOSES

A	SSESSED VA	LUE		HOMESTEAL	D			
REAL		119,600		119,600				
TOTAL TAXABLE V	/ALUE	119,600		119,600				
GRAND LIST V	ALUES	1,196.00		1,196.00				
	MUNICIPAL T	AXES			ED	UCATIO	N TAXES	
TAX RATE NAME	TAX RATE	x GRAND LIST =	TAXES	TAX RATE NAME	TAX	RATE	x GRAND LIST =	TAXES
Municipal Local Agreement	1.0189 0.0103	x1,196.00= x1,196.00=	1,218.57 12.32	HOMESTEAD EDUCATION	N	1.3237	x1,196.00=	1,583.15
					se side for alculation i			
				Payments	TOTA	L EDUC	ATION TAX	1,583.15
				1 09/10/2023	EDUCATIO	N STAT	E PAYMENT	

EDUCATION NET TAX DUE

2 12/10/2023 TAX SUMMARY

Municipal + Education

3 03/10/2024 TAY

TOTAL TAX

TOTAL STATE PAYMENT

TOTAL NET TAX DUE

MUNICIPAL NET TAX DUE TOTAL N

DETACH THE STUBS BELOW AND RETURN WITH YOUR PAYMENT

1,230.89

TOWN OF READSBORO
TAX YEAR 023-2024

1ST	PAYMENT	DUE
09/1	0/2023	
C	WNER NAM	Œ
DASSATTI	JAMES	
]	PARCEL II	)
VBRA722.		
AMOUNT		
DUE		
THUOMA		0.00
PAID		0.00
Bal		
Due		

TOWN OF READSBORO
TAX YEAR 023-2024

2NE	PAYMENT DUE
12/	10/2023
	OWNER NAME
DASSATI	II JAMES
	PARCEL ID
VBRA722	2.
AMOUNT	
DUE	
AMOUNT	0.00
PAID	
Bal	
Due	

TOWN OF READSBORO
TAX YEAR023-2024

3RI	PAYMENT DUE
03.	/10/2024
	OWNER NAME
DASSATT	I JAMES
	PARCEL ID
VBRA72	2.
AMOUNT	
DUE	
AMOUNT	0.00
PAID	0.00
Bal	
Due	

TOWN OF READSBORO
TAX YEAR 2023-2024

2,814.04

<b>4</b> TH	PAYMENT	DUE					
05,	05/10/2024						
C	WNER NAM	Æ					
DASSATTI	JAMES						
	PARCEL I	:D					
VBRA722.							
AMOUNT							
DUE							
AMOUNT		0.00					
PAID		0.00					
Bal							
Due							









#### TOWN OF READSBORO

#### PO BOX 187

#### READSBORO VT 05350 clerk@readsborovt.org (802) 423-5405

Turn over to the new owner if you have sold this property.

PARCEL ID	BILL DATE	TAX YEAR
T32X500.	07/18/2023	2023-2024

TAXES UNPAID AFTER THE DUE DATE ARE DELINQUENT. MAXIMUM INTEREST AS ALLOWED BY LAW WILL BE CHARGED IN ADDITION TO A COLLECTORS FEE OF 8%. YOUR COOPERATION IS GREATLY APPRECIATED.

Description: LAND & CAMP Location: 1128 DAUBNEY DR

TAX BILL

SPAN # 513-161-10218

SCL CODE: 161

TOTAL PARCEL ACRES

89.34

DAUBNEY STEPHAN D.

DAUBNEY KIRSTEN , MORRISON PAMELA J.

116 E. 4TH STREET

LANSDALE PA 19446-2604

TOTAL MUNICIPAL TAX

MUNICIPAL STATE PAYMENT

MUNICIPAL NET TAX DUE

FOR INCOME TAX PURPOSES

NONHOMESTEAD

(	ASSESSED VA	LUE					NONHOMESTEAD	
REAL		194,900					194,900	
TOTAL TAXABLE	VALUE	194,900					194,900	
GRAND LIST V	<b>VALUES</b>	1,949.00					1,949.00	
	MUNICIPAL T	AXES			EI	UCATIO	N TAXES	$\overline{}$
TAX RATE NAME	TAX RATE	x GRAND LIST =	TAXES	TAX RATE NAME	TAX	RATE	x GRAND LIST =	TAXES
Municipal	1.0189	x1,949.00=	1,985.84					
Local Agreement	0.0103	x1,949.00=	20.07	NONHOMESTEAD EDUCATION		1.4391	x1,949.00=	2,804.81
				See reverse side tax rate calculat				
				Payments	TOTA	L EDUC	ATION TAX	2,804.81

EDUCATION STATE PAYMENT 09/10/2023 EDUCATION NET TAX DUE

TAX SUMMARY

Municipal + Education TOTAL TAX 4,810.72

03/10/2024 2,005.91 TOTAL STATE PAYMENT 05/10/2024

12/10/2023

TOTAL NET TAX DUE

DETACH THE STUBS BELOW AND RETURN WITH YOUR PAYMENT

TOWN OF READSBORO **TAX YEAR** 023-2024

TOWN	OF	READSBORO
TAX	YE	<b>EAR</b> 023-2024

15T	PAYMENT	DUE
09/	10/2023	
(	OWNER NAM	Œ
DAUBNEY	STEPHAN D.	
	PARCEL II	)
T32X500.		
INUOMA		
DUE		
TUUOMA		0.00
PAID		0.00
Bal		
Due		,

2ND	PAYMENT DUE
12/	10/2023
	OWNER NAME
DAUBNEY	STEPHAN D.
	PARCEL ID
T32X500	).
AMOUNT	
DUE	
AMOUNT	0.00
PAID	0.00
Bal	
Due	

#### TOWN OF READSBORO TAX YEAR023-2024

3RI	PAYMENT DUE
03,	/10/2024
	OWNER NAME
DAUBNEY	STEPHAN D.
	PARCEL ID
T32X50	0.
AMOUNT	
DUE	
AMOUNT	0.00
PAID	0.00
Bal	
Due	

<b>4</b> TH	PAYMENT	DUE
05.	/10/2024	
C	WNER NAM	<u>c</u>
DAUBNEY	STEPHAN D.	
	PARCEL II	)
T32X500.		
AMOUNT		
DUE		
AMOUNT		0.00
PAID		0.00
Bal		
Due		
_		









#### TOWN OF READSBORO

#### PO BOX 187

#### READSBORO VT 05350 clerk@readsborovt.org (802) 423-5405

Turn over to the new owner if you have sold this property.

 PARCEL ID
 BILL DATE
 TAX YEAR

 ALPS010.054
 07/18/2023
 2023-2024

TAXES UNPAID AFTER THE DUE DATE ARE DELINQUENT. MAXIMUM INTEREST AS ALLOWED BY LAW WILL BE CHARGED IN ADDITION TO A COLLECTORS FEE OF 8%. YOUR COOPERATION IS GREATLY APPRECIATED.

Description: LAND & DWELLING Location: 206 ALPENDORF AVE

TAX BILL

DAVIS ALEX J
DAVIS COURTNEY
10 STARLIGHT DR
NORWALK CT 06851

 SPAN # 513-161-10542
 SCL CODE: 161

 TOTAL PARCEL ACRES
 2.10

FOR INCOME TAX PURPOSES

ASSESSED V	ALUE		NONHOMESTEAD
REAL	150,600		150,600
TOTAL TAXABLE VALUE	150,600		150,600
GRAND LIST VALUES	1,506.00		1,506.00
MUNICIPAL	PAXES	E	DUCATION TAXES

$\succeq$	MUNICIPAL T	VEC			_			77.1	UCATIO	NT MAVE		$-\!\!-\!\!-\!\!\!-$
TAX RATE NAME	TAX RATE	x GRAND	T T C TT -	TAXES	ma v	RATE	NAME		RATE		S ND LIST =	TAXES
TAX RATE NAME	TAX KATE	X GRAND	T121 =	TAKES	TAX	KATE	NAME	TAZ	KAIL	X GRA	ND LIST -	TAXES
Municipal	1.0189	x1,5	06.00=	1,534.45								
Local Agreement	0.0103	x1,5	06.00=	15.51	NONH	OMESTE	AD EDU	JCATION	1.4391	х	1,506.00=	2,167.28
						S	ee rev	erse side for	educati	on		
						ta	x rate	calculation	informat	ion.		
						Payme	nts	TOTA	L EDUC	CATION	TAX	2,167.28
					1	09/	10/202	3 EDUCATIO	N STAT	CE PAY	MENT	
								EDUCAT	ION NE	TAX	DUE	
					2	12/	10/202	:3	71	AX SU	MMARY	
								- I			Educat	ion
					٦	03/	10/202				Educat	
	TOTAL MUNI	СТРАТ. Т	Δ¥	1,549.96	5	037	10/202		TOTA	L TAX		3,717.24
мт	UNICIPAL STAT			, , , , , , , ,	1	/		TOTAL ST	ATE PA	AYMENT		
M					4	05/	10/202		NT	V DITE		
	MUNICIPAL NE	TAX D	UE					TOTAL	NET TA	AX DOE		

#### DETACH THE STUBS BELOW AND RETURN WITH YOUR PAYMENT

# TOWN OF READSBORO TAX YEAR 023-2024

		$\overline{}$					
1ST	PAYMENT	DUE					
09/	09/10/2023						
(	OWNER NAM	Œ					
DAVIS AL	EX J						
	PARCEL II	)					
ALPS010.054							
AMOUNT							
DUE							
AMOUNT		0.00					
PAID		0.00					
Bal							
Due							

# TOWN OF READSBORO TAX YEAR 023-2024

2NE	PAYMENT DUE
12/	10/2023
	OWNER NAME
DAVIS A	ALEX J
	PARCEL ID
ALPS010	0.054
AMOUNT	
DUE	
AMOUNT	0.00
PAID	
Bal	
Due	

# TOWN OF READSBORO TAX YEAR023-2024

( 3RI	PAYMENT DUE						
03/10/2024							
	OWNER NAME						
DAVIS A	LEX J						
	PARCEL ID						
ALPS01	ALPS010.054						
AMOUNT							
DUE							
AMOUNT	0.00						
PAID	0.00						
Bal							
Due							

4TH	PAY	MENT	DUE	
05	/10/2	024		
C	WNER	NAM	E	
DAVIS AL	EX J			
	PARCI	EL I	D	
ALPS010	.054			
AMOUNT				
DUE				
AMOUNT			0.00	
PAID			0.00	
Bal				
Due				
				-









#### TOWN OF READSBORO

#### PO BOX 187

#### READSBORO VT 05350 clerk@readsborovt.org (802) 423-5405

Turn over to the new owner if you have sold this property.

PARCEL ID	BILL DATE	TAX YEAR
T04X210.	07/18/2023	2023-2024

TAXES UNPAID AFTER THE DUE DATE ARE DELINQUENT. MAXIMUM INTEREST AS ALLOWED BY LAW WILL BE CHARGED IN ADDITION TO A COLLECTORS FEE OF 8%. YOUR COOPERATION IS GREATLY APPRECIATED.

Description: LAND

Location: HOWE POND RD

TAX BILL

DAVIS KAREN L. 41 ORCHARD ST

BRATTLEBORO VT 05301-2678

 SPAN # 513-161-10221
 SCL CODE: 161

 TOTAL PARCEL ACRES
 30.17

FOR INCOME TAX PURPOSES

	ASSESSED VA	LUE				NONHOMESTEAD	
REAL		68,200				68,200	
TOTAL TAXABLE	VALUE	68,200				69.200	
TOTAL TAXABLE	VALUE	00,200				68 <b>,</b> 200	
GRAND LIST V	/ALUES	682.00				682.00	J
	MUNICIPAL T	AXES			EDUCATIO	N TAXES	$\overline{}$
TAX RATE NAME	TAX RATE	x GRAND LIST =	TAXES	TAX RATE NAME	TAX RATE	x GRAND LIST =	TAXES
Municipal	1.0189	x682.00=	694.87				
Local Agreement	0.0103	x682.00=	7.02	NONHOMESTEAD EDUCATION	1.4391	x682.00 =	981.47
				See reverse side tax rate calcula			

Municipal Local Agreement	1.0189 0.0103	x682.00= x682.00=	694.87 7.02		HOMESTEAD EDUCA	rion 1	.4391	x682.00=	981.47
						se side for e			
					Payments	TOTAL	EDUCATION	TAX	981.47
				1	09/10/2023	EDUCATION			
						EDUCATION	ON NET TAX	K DUE	
				2	12/10/2023		TAX S	JMMARY	
						Mu	nicipal ·	+ Educati	on
	TOTAL MUNICIP	<b>ΔΤ. ͲΔΥ</b>	701.89	3	03/10/2024		TOTAL TAX	<b>C</b>	1,683.36
MUN:	ICIPAL STATE P		, 01.03	4	05/10/2024	TOTAL STA	TE PAYMEN'	r	
М	UNICIPAL NET T	AX DUE		-	03/10/2024	TOTAL N	ET TAX DUI	C	

#### DETACH THE STUBS BELOW AND RETURN WITH YOUR PAYMENT

# TOWN OF READSBORO TAX YEAR 023-2024

1ST PAYMENT DUE
09/10/2023

OWNER NAME
DAVIS KAREN L.

PARCEL ID
T04X210.

AMOUNT
DUE
AMOUNT
PAID
Bal

# TOWN OF READSBORO TAX YEAR 023-2024

OWNER NAME

DAVIS KAREN L.

PARCEL ID

T04X210.

AMOUNT
DUE

AMOUNT
PAID

Bal
Due

# TOWN OF READSBORO TAX YEAR023-2024

OWNER NAME

DAVIS KAREN L.

PARCEL ID

T04X210.

AMOUNT
DUE

AMOUNT
PAID

Bal
Due

# **TOWN OF READSBORO TAX YEAR** 2023-2024

<b>4</b> TH	PAYMENT DUE						
05/10/2024							
C	WNER NAME						
DAVIS KA	REN L.						
	PARCEL ID						
T04X210.	,						
TRUOMA							
DUE							
AMOUNT	0.00						
PAID	0.00						
Bal							
Due							



Due







#### TOWN OF READSBORO

#### PO BOX 187

#### READSBORO VT 05350 clerk@readsborovt.org (802) 423-5405

Turn over to the new owner if you have sold this property.

PARCEL ID BILL DATE TAX YEAR VGLN607. 07/18/2023 2023-2024

TAX BILL

TAXES UNPAID AFTER THE DUE DATE ARE DELINQUENT. MAXIMUM INTEREST AS ALLOWED BY LAW WILL BE CHARGED IN ADDITION TO A COLLECTORS FEE OF 8%. YOUR COOPERATION IS GREATLY APPRECIATED.

Description: LAND Location: GLEN AVE

> DAVIS KAREN L. 41 ORCHARD ST

> > ASSESSED VALUE

BRATTLEBORO VT 05301-2678

MUNICIPAL NET TAX DUE

SPAN # 513-161-10222 SCL CODE: 161 TOTAL PARCEL ACRES 34.60

FOR INCOME TAX PURPOSES

NONHOMESTEAD

REAL		74,500							74,500	)			
TOTAL TAXABLE VALUE		74,500			TAXABLE VALUE 74,500							74,500	)
GRAND LIST	VALUES	745.00							745.00	)			
TAX RATE NAME	MUNICIPAL TAXE TAX RATE x	S GRAND LIST =	TAXES	TAX	RATE NAME		EDUCATION TAX RATE		D LIST =	TAXES			
Municipal Local Agreement	1.0189 0.0103	x745.00= x745.00=	759.08 7.67		OMESTEAD EDUC	ATION	1.4391		x745.00=	1,072.13			
							for educat on informa						
					Payments	_ <b>T</b>	OTAL EDU	CATION	TAX	1,072.13			
				1	09/10/2023		TION STATEMENT OF THE CATION N						
				2	12/10/2023			AX SUN	MARY Education	on.			
	TOTAL MUNICI	PAL TAX	766.75	3	03/10/2024	mom	TOTA	AL TAX		1,838.88			
M	UNICIPAL STATE	PAYMENT		4	05/10/2024	- TOTAL	STATE P	AYMENT					

#### DETACH THE STUBS BELOW AND RETURN WITH YOUR PAYMENT

#### TOWN OF READSBORO **TAX YEAR** 023-2024

1ST	PAYMENT DUE
09/	10/2023
(	OWNER NAME
DAVIS KA	REN L.
	PARCEL ID
VGLN607.	
AMOUNT	
DUE	
TRUOMA	0.00
PAID	0.00
Bal	
Due	,

#### TOWN OF READSBORO TAX YEAR 023-2024

PAYMENT DUE							
12/10/2023							
OWNER NAME							
KAREN L.							
PARCEL ID							
7.							
0.00							
0.00							

#### TOWN OF READSBORO **TAX YEAR**023-2024

TOTAL NET TAX DUE

05/10/2024

3 P.I	PAYMENT DUE							
JRI	FAIRENI DOE							
03/10/2024								
	OWNER NAME							
DAVIS K	AREN L.							
	PARCEL ID							
VGLN60	7.							
AMOUNT								
DUE								
AMOUNT	0.00							
PAID	0.00							
Bal								
Due								

<b>4</b> TH	PAYMENT	DUE					
05.	/10/2024						
OWNER NAME							
DAVIS KA	REN L.						
	PARCEL I	D					
VGLN607.							
AMOUNT							
DUE							
AMOUNT		0.00					
PAID		0.00					
Bal							
Due							









#### TOWN OF READSBORO

#### PO BOX 187

#### READSBORO VT 05350 clerk@readsborovt.org (802) 423-5405

Turn over to the new owner if you have sold this property.

PARCEL ID	BILL DATE	TAX YEAR
T27X600.	07/18/2023	2023-2024

TAXES UNPAID AFTER THE DUE DATE ARE DELINQUENT. MAXIMUM INTEREST AS ALLOWED BY LAW WILL BE CHARGED IN ADDITION TO A COLLECTORS FEE OF 8%. YOUR COOPERATION IS GREATLY APPRECIATED.

Description: LAND & DWELLING Location: 151 COLLINS DRIVE

TAX BILL

 SPAN # 513-161-10219
 SCL CODE: 161

 TOTAL PARCEL ACRES
 14.00

DAVIS KEVIN T & SHERRY L 128 EAST COURT POWNAL VT 05261

FOR INCOME TAX PURPOSES

ASSESSED	VALUE		NONHOMESTEAD
REAL	57,900		57,900
TOTAL TAXABLE VALUE	57,900		57,900
GRAND LIST VALUES	579.00		579.00
MUNICIPA	AL TAXES		EDUCATION TAXES
TAX RATE NAME TAX RA	TE x GRAND LIST =	TAXES TAX RATE NAME	TAX RATE x GRAND LIST = TAXES

MUNICIPAL TAXES									EDU	JCATIO	N TAXE	S	,	
TAX RATE NAME	TAX RATE	x GRAND	LIST =	TAXES	TAX	RATE	NAME		TAX	RATE	x GRA	AND LI	IST =	TAXES
Municipal Local Agreement	1.0189 0.0103		79.00= 79.00=	589.92 5.96		OMESTE	AD EDU	JCATION		1.4391		x579	.00=	833.24
								erse side calculat						
						Payme	nts	T	'OTAI	EDUC	ATION	TAX		833.24
					1	09/	10/202	.5		TATE NO.				
					2	12/	10/202	:3	Mi		AX St		RY ucatio	on
	TOTAL MUNI	CIPAL T	AX	595.88	3	03/	10/202			TOTA	L TAX	3		1,429.12
М	UNICIPAL STAT	E PAYME	NT		4	05/	10/202	TOTAI	STA	ATE PA	YMEN	ľ		
	MUNICIPAL NE	TAX D	UE					TOT	TAL N	ET TA	X DUE	C		

#### DETACH THE STUBS BELOW AND RETURN WITH YOUR PAYMENT

# TOWN OF READSBORO TAX YEAR 023-2024

15T	PAYMENT DUE				
09/10/2023					
(	OWNER NAME				
DAVIS KE	VIN T & SHERRY L				
1	PARCEL ID				
T27X600.					
AMOUNT					
DUE					
TRUOMA	0.00				
PAID	0.00				
Bal					
Due					

# TOWN OF READSBORO TAX YEAR 023-2024

2NE	PAYMENT DUE
12/	10/2023
	OWNER NAME
DAVIS E	KEVIN T & SHERRY L
	PARCEL ID
T27X600	).
AMOUNT	
DUE	
AMOUNT	0.00
PAID	0.00
Bal	
Due	

# TOWN OF READSBORO TAX YEAR023-2024

( 3RI	PAYMENT DUE
03,	/10/2024
	OWNER NAME
DAVIS K	EVIN T & SHERRY L
	PARCEL ID
T27X60	0.
AMOUNT	
DUE	
AMOUNT	0.00
PAID	0.00
Bal	
Due	

<b>4</b> TH	PAYMENT DUE					
05,	05/10/2024					
C	OWNER NAME					
DAVIS KE	DAVIS KEVIN T & SHERRY L					
	PARCEL ID					
T27X600.	T27X600.					
AMOUNT						
DUE						
AMOUNT	0.00					
PAID	0.00					
Bal						
Due						









#### TOWN OF READSBORO

#### PO BOX 187

#### READSBORO VT 05350 clerk@readsborovt.org (802) 423-5405

Turn over to the new owner if you have sold this property.

PARCEL ID	BILL DATE	TAX YEAR
T15X560.	07/18/2023	2023-2024

TAXES UNPAID AFTER THE DUE DATE ARE DELINQUENT. MAXIMUM INTEREST AS ALLOWED BY LAW WILL BE CHARGED IN ADDITION TO A COLLECTORS FEE OF 8%. YOUR COOPERATION IS GREATLY APPRECIATED.

Description: LAND & CAMP Location: 542 DAY LANE

TAX BILL

DAY PHILIP J ET AL C/O MARY PISCITELLI

4 RINDGE ST

MILLBURY MA 01527

 SPAN # 513-161-10224
 SCL CODE: 161

 TOTAL PARCEL ACRES
 84.00

FOR INCOME TAX PURPOSES

ASSESSED V	ALUE	NONHOMESTEAD
REAL	194,300	194,300
TOTAL TAXABLE VALUE	194,300	194,300
GRAND LIST VALUES	1,943.00	1,943.00
MUNICIPAL	TAXES	EDUCATION TAXES
	- CD 337D T T CH	

MUNICIPAL TAXES								יי	UCATIO	ለ ጥአዎው		
TAX RATE NAME	TAX RATE	x GRAND	LIST =	TAXES	TAX	RATE	NAME		RATE		, ND LIST	= TAXES
Municipal Local Agreement	1.0189 0.0103		43.00= 43.00=	1,979.70 20.01		OMESTE	AD EDU	JCATION	1.4391	x1	,943.00=	2,796.17
								erse side for calculation				
						Payme	nts	TOTA	L EDUC	ATION	TAX	2,796.17
					1	09/	10/202	EDUCATION EDUCAT				
					2	12/	10/202	3	13	AX SUI	MMARY	
									unici	pal +	Educa	tion
	TOTAL MUNI	CIPAL T	AX	1,999.71	3	03/	10/202	4	TOTA	L TAX		4,795.88
M	UNICIPAL STAT			•	4	05/	10/202	TOTAL ST	ATE P	YMENT		
	MUNICIPAL NE	TAX D	UE			007	,	TOTAL	NET TA	X DUE		

#### DETACH THE STUBS BELOW AND RETURN WITH YOUR PAYMENT

# TOWN OF READSBORO TAX YEAR 023-2024

1ST	PAYM	ENT	DUE
09/1	10/202	23	
(	OWNER	NAM	E
DAY PHIL	IP J	ET A	L
1	PARCE:	L ID	
T15X560.			
AMOUNT			
DUE			
TUONA			0.00
PAID			0.00
Bal			
\Due			

# TOWN OF READSBORO TAX YEAR 023-2024

2NE	PAYMENT DUE
12/	10/2023
	OWNER NAME
DAY PH	ILIP J ET AL
	PARCEL ID
T15X560	).
AMOUNT	
DUE	
AMOUNT	0.00
PAID	
Bal	
Due	

# TOWN OF READSBORO TAX YEAR023-2024

3RI	PAYMENT DUE					
03,	03/10/2024					
OWNER NAME						
DAY PHI	LIP J ET AL					
	PARCEL ID					
T15X56	T15X560.					
AMOUNT						
DUE						
AMOUNT	0.00					
PAID	0.00					
Bal						
Due						

<b>4</b> TH	P	AYN	ÆN'	r I	OUE		`
05/10/2024							
OWNER NAME							
DAY PHIL	ΙP	J	EΤ	ΑL			
	PA	RCE	EL I	ΙD			
T15X560							
AMOUNT							
DUE							
AMOUNT					0.0	۱0	
PAID					0.0	, 0	
Bal							
Due							,











#### TOWN OF READSBORO

#### PO BOX 187

#### READSBORO VT 05350 clerk@readsborovt.org (802) 423-5405

Turn over to the new owner if you have sold this property.

11.50

PARCEL ID	BILL DATE	TAX YEAR
T25X390.	07/18/2023	2023-2024

TAXES UNPAID AFTER THE DUE DATE ARE DELINQUENT. MAXIMUM INTEREST AS ALLOWED BY LAW WILL BE CHARGED IN ADDITION TO A COLLECTORS FEE OF 8%. YOUR COOPERATION IS GREATLY APPRECIATED.

Description: LAND & CAMP Location: 956 POTTER HILL RD

TAX BILL

SPAN # 513-161-10226 SCL CODE: 161 TOTAL PARCEL ACRES

DEAN, RICHARD A

TRUSTEE RICHARD T DEAN FAMILY TRUST

2 ALBERT ST. ADAMS MA 01220

FOR INCOME TAX PURPOSES

		101: 11:00111 1111 1 0112 0020
ASSESSED VALU	UE	NONHOMESTEAD
REAL	49,400	49,400
TOTAL TAXABLE VALUE	49,400	49,400
GRAND LIST VALUES	494.00	494.00

	MUNICIPAL TA	XES							EDI	JCATIO	א איד ע	<u>!S</u>		$\longrightarrow$
TAX RATE NAME		x GRAND	LIST =	TAXES	TAX	RATE	NAME			RATE		ND LI	ST =	TAXES
Municipal Local Agreement	1.0189 0.0103		94.00= 94.00=	503.31 5.09	NONH	OMESTE	AD EDU	JCATION		1.4391		x494	.00=	710.92
								erse side calculat						
						Payme	nts	7 2	TOTAI	EDUC	ATION	TAX		710.92
					1	09/	10/202	5		N STAT				
					2	12/	10/202	3		11	AX SU	JMMAF	₹Y	
					2	00.1	10/000	_	Mι	ınici	pal +	- Edu	catio	on
	TOTAL MUNI	CIPAL T	AX	508.40	3	03/	10/202	4		TOTA	L TAX	:		1,219.32
М	UNICIPAL STAT	E PAYME	NT		4	05/	10/202	4		ATE PA				
	MUNICIPAL NE	T TAX D	UE					TO	TAL N	ET TA	X DUE			

#### DETACH THE STUBS BELOW AND RETURN WITH YOUR PAYMENT

#### TOWN OF READSBORO **TAX YEAR** 023-2024

$\overline{}$					
1ST	PAYMENT	DUE			
09/	10/2023				
(	OWNER NAM	Œ			
DEAN, RI	CHARD A				
	PARCEL II	)			
T25X390.					
AMOUNT					
DUE					
AMOUNT		0.00			
PAID					
Bal					
Due		,			

#### TOWN OF READSBORO **TAX YEAR** 023-2024

2ND PAYMENT DUE 12/10/2023 OWNER NAME DEAN, RICHARD A PARCEL ID T25X390. AMOUNT DUE THUUMA

# 0.00 PAID Bal Due

#### TOWN OF READSBORO **TAX YEAR**023-2024

		_
3RI	D PAYMENT DUE	_
03.	/10/2024	
	OWNER NAME	
DEAN, R	RICHARD A	
	PARCEL ID	
T25X39	0.	
AMOUNT		
DUE		
AMOUNT	0.00	
PAID	0.00	
Bal		
Due		
	•	_

<b>4</b> TH	PAYMENT	DUE					
05,	05/10/2024						
C	WNER NAM	E					
DEAN, RI	CHARD A						
	PARCEL II	)					
T25X390.							
TRUOMA							
DUE							
AMOUNT		0.00					
PAID		0.00					
Bal		•					
Due							







#### TOWN OF READSBORO

#### PO BOX 187

#### READSBORO VT 05350 clerk@readsborovt.org (802) 423-5405

Turn over to the new owner if you have sold this property.

PARCEL ID BILL DATE TAX YEAR VRVR500. 07/18/2023 2023-2024

TAXES UNPAID AFTER THE DUE DATE ARE DELINQUENT. MAXIMUM INTEREST AS ALLOWED BY LAW WILL BE CHARGED IN ADDITION TO A COLLECTORS FEE OF 8%. YOUR COOPERATION IS GREATLY APPRECIATED.

Description: LAND & DWELLING Location: 211 PHELPS LANE

TAX BILL

DEBLOIS JONATHAN H. MCBURNEY MEGHAN M. 211 PHELPS LANE READSBORO VT 05350

HOUSESITE TAX INFORMATION SPAN # 513-161-10308 SCL CODE: 161 24.00 TOTAL PARCEL ACRES HOUSESITE VALUE 127,900 HOUSESITE EDUCATION TAX 1,693.01 HOUSESITE MUNICIPAL TAX 1,316.35 HOUSESITE TOTAL TAX 3,009.36

FOR INCOME TAX PURPOSES

	ASSESSED VAL	UE		HOMESTE	AD
REAL		159,000		159,000	
TOTAL TAXABLE	VALUE	159,000		159,000	
GRAND LIST	VALUES	1,590.00		1,590.00	
	MUNICIPAL TA				EDUCATION TAXES
-	x1,590.00= x1,590.00=	1,620.02 16.38		TAX RATE x GRAND LIST = TAXE ON 1.3237 x1,590.00= 2,104.  rse side for education calculation information.	
				Payments	TOTAL EDUCATION TAX 2,104.
				1 09/10/2023	EDUCATION STATE PAYMENT EDUCATION NET TAX DUE
				2 12/10/2023	TAX SUMMARY Municipal + Education
м	TOTAL MUNICUNICIPAL STATI	E PAYMENT	1,636.40	3 03/10/2024 4 05/10/2024	TOTAL TAX 3,741.

#### TOWN OF READSBORO **TAX YEAR** 023-2024

1ST	PAYMENT	DUE			
09/1	10/2023				
C	OWNER NAM	Œ			
DEBLOIS	JONATHAN I	н.			
1	PARCEL II	)			
VRVR500.					
AMOUNT					
DUE					
TUONA		0.00			
PAID		<b>0.00</b>			
Bal					
Due					

#### TOWN OF READSBORO **TAX YEAR** 023-2024

PAYMENT DUE						
12/10/2023						
OWNER NAME						
DEBLOIS JONATHAN H.						
PARCEL ID						
).						
0.00						
0.00						

#### TOWN OF READSBORO **TAX YEAR**023-2024

(3RI	PAYMENT DUE					
03.	03/10/2024					
	OWNER NAME					
DEBLOIS	JONATHAN H.					
	PARCEL ID					
VRVR50	VRVR500.					
AMOUNT						
DUE						
AMOUNT	0.00					
PAID	0.00					
Bal						
Due						

4TH	PAYMENT DUE
05,	/10/2024
C	WNER NAME
DEBLOIS	JONATHAN H.
	PARCEL ID
VRVR500.	
AMOUNT	
DUE	
AMOUNT	0.00
PAID	0.00
Bal	
Due	









#### TOWN OF READSBORO

#### PO BOX 187

#### READSBORO VT 05350 clerk@readsborovt.org (802) 423-5405

Turn over to the new owner if you have sold this property.

5,501.08

PARCEL ID BILL DATE | TAX YEAR VRVR550. 07/18/2023 2023-2024

TAXES UNPAID AFTER THE DUE DATE ARE DELINQUENT. MAXIMUM INTEREST AS ALLOWED BY LAW WILL BE CHARGED IN ADDITION TO A COLLECTORS FEE OF 8%. YOUR COOPERATION IS GREATLY APPRECIATED.

HOUSESITE TOTAL TAX

Description: LAND & DWELLING Location: 114 WHITNEY DRIVE

TAX BILL

DEBLOIS TOM DEBLOIS TAMI L SPAN # 513-161-10227 SCL CODE: 161 TOTAL PARCEL ACRES 3.70 HOUSESITE VALUE 233,800 HOUSESITE EDUCATION TAX 3,094.81 HOUSESITE MUNICIPAL TAX 2,406.27

HOUSESITE TAX INFORMATION

EOD INCOME TAY DIDDOC

PO BOX 146 READSBORO VT 05350

					FOR INCOME	TAX PURPOSES	
1	ASSESSED VA	ALUE		HOMESTEAD			
REAL		237,200		237,200			
TOTAL TAXABLE	VALUE	237,200		237,200			
GRAND LIST V	/ALUES	2,372.00		2,372.00			
	MUNICIPAL T	AXES			EDUCATIO	N TAXES	$\overline{}$
TAX RATE NAME	TAX RATE	x GRAND LIST =	TAXES	TAX RATE NAME	TAX RATE	x GRAND LIST =	TAXES
Municipal Local Agreement	1.0189 0.0103	x2,372.00= x2,372.00=	2,416.83 24.43	HOMESTEAD EDUCATION	1.3237	x2,372.00=	3,139.82
				See reverse si tax rate calcul	ide for educati lation informat		

Municipal Local Agreement	1.0189 0.0103	x2,372.00= x2,372.00=	2,416.83 24.43	HOMESTEAD	EDUCATION	N 1.3	237	x2,372.00=	3,139.82
						se side for educalculation info			
				Paym	ents	TOTAL E	DUCATIO	N TAX	3,139.82
				1 09	/10/2023	EDUCATION S			
						EDUCATION	NET TA	X DUE	
				2 12	/10/2023		TAX S	UMMARY	
						Muni	cipal	+ Educati	.on
	TOTAL MUNICI	מאד שאע	2,441.26		/10/2024	T	OTAL TA	x	5,581.08
мтп	NICIPAL STATE		2,111.20		/10/0004	TOTAL STATE	PAYMEN	T	
	MUNICIPAL NET			- 05	/10/2024	TOTAL NET	TAX DU	E	J

#### DETACH THE STUBS BELOW AND RETURN WITH YOUR PAYMENT

TOWN OF READSBORO **TAX YEAR** 023-2024

1ST	PAYMENT	DUE
09/2	10/2023	
(	OWNER NAM	Œ
DEBLOIS	TOM	
	PARCEL II	)
VRVR550.		
AMOUNT		
DUE		
TRUOMA		0.00
PAID		0.00
Bal		
Due		

TOWN OF READSBORO TAX YEAR 023-2024

2ND	PAYMENT DUE
12/	10/2023
	OWNER NAME
DEBLOIS	5 TOM
	PARCEL ID
VRVR550	).
AMOUNT	
DUE	
TRUDOMA	0.00
PAID	
Bal	
Due	

TOWN OF READSBORO TAX YEAR023-2024

$\overline{}$				
3RI	PAYMENT DUE			
03/10/2024				
	OWNER NAME			
DEBLOIS	MOT			
	PARCEL ID			
VRVR55	0.			
AMOUNT				
DUE				
AMOUNT	0.00			
PAID	0.00			
Bal				
Due				

<b>4TH</b>	I PAYMEN	T DUE		
05	05/10/2024			
	OWNER NA	ME		
DEBLOIS	TOM			
	PARCEL	ID		
VRVR550				
AMOUNT				
DUE				
AMOUNT		0.00		
PAID		0.00		
Bal				
Due				









#### TOWN OF READSBORO

#### PO BOX 187

#### READSBORO VT 05350 clerk@readsborovt.org (802) 423-5405

Turn over to the new owner if you have sold this property.

BILL DATE | TAX YEAR PARCEL ID OODHOXA. 07/18/2023 2023-2024

TAXES UNPAID AFTER THE DUE DATE ARE DELINQUENT. MAXIMUM INTEREST AS ALLOWED BY LAW WILL BE CHARGED IN ADDITION TO A COLLECTORS FEE OF 8%. YOUR COOPERATION IS GREATLY APPRECIATED.

Description: LAND & DWELLING Location: 1132 VT ROUTE 100

TAX BILL

DECKER THOMAS & PATRICIA DECKER JOHN & MICHAEL 1132 VT RT 100 READSBORO VT 05350

HOUSESITE TAX INFORMATION SPAN # 513-161-10893 SCL CODE: 161 TOTAL PARCEL ACRES 8.50 HOUSESITE VALUE 342,500 HOUSESITE EDUCATION TAX 4,533.67 HOUSESITE MUNICIPAL TAX 3,525.01 HOUSESITE TOTAL TAX 8,058.68

FOR INCOME TAX PURPOSES

AS	SESSED VAI	LUE		HOMESTEA	.D			
REAL		353,900		353,900				
TOTAL TAXABLE V	ALUE	353,900		353,900				
GRAND LIST VA	LUES	3,539.00		3,539.00				
TAX RATE NAME	MUNICIPAL TA TAX RATE	XES x GRAND LIST =	TAXES	TAX RATE NAME		CATION RATE	TAXES x GRAND LIST =	TAXES
Municipal Local Agreement	1.0189 0.0103	x3,539.00= x3,539.00=	3,605.86 36.45	HOMESTEAD EDUCATIO	ON :	1.3237	x3,539.00=	4,684.57
					TOTAL EDUCATION	nformati EDUCA STATE	on. ATION TAX	4,684.57
				2 12/10/2023 3 03/10/2024	Mu		X SUMMARY al + Educati	
	TOTAL MUNICIPAL STAT	E PAYMENT	3,642.31	3 03/10/2024 4 05/10/2024	TOTAL STA		MENT	8,326.88

#### TOWN OF READSBORO **TAX YEAR** 023-2024

$\overline{}$	
1ST	PAYMENT DUE
09/	10/2023
(	OWNER NAME
DECKER T	HOMAS & PATRICIA
	PARCEL ID
00DHOXA.	
AMOUNT	
DUE	
TUOMA	0.00
PAID	0.00
Bal	
Due	

#### TOWN OF READSBORO **TAX YEAR** 023-2024

2ND	PAYMENT DUE					
12/	12/10/2023					
	OWNER NAME					
DECKER	THOMAS & PATRICIA					
	PARCEL ID					
0 0 DHOX	Α.					
AMOUNT						
DUE						
TRUOMA	0.00					
PAID						
Bal						
Due						

#### TOWN OF READSBORO **TAX YEAR**023-2024

3RI	PAYMENT DUE
03,	/10/2024
	OWNER NAME
DECKER	THOMAS & PATRICIA
	PARCEL ID
00DHOX	Α.
AMOUNT	
DUE	
AMOUNT	0.00
PAID	0.00
Bal	
Due	

<b>4</b> TH	PAYMENT DUE		
05,	/10/2024		
C	WNER NAME		
DECKER T	HOMAS & PATRICIA		
	PARCEL ID		
OODHOXA.			
AMOUNT			
DUE			
AMOUNT	0.00		
PAID	0.00		
Bal			
Due			











#### TOWN OF READSBORO

#### PO BOX 187

#### READSBORO VT 05350 clerk@readsborovt.org (802) 423-5405

Turn over to the new owner if you have sold this property.

 PARCEL ID
 BILL DATE
 TAX YEAR

 T03X500.
 07/18/2023
 2023-2024

TAXES UNPAID AFTER THE DUE DATE ARE DELINQUENT. MAXIMUM INTEREST AS ALLOWED BY LAW WILL BE CHARGED IN ADDITION TO A COLLECTORS FEE OF 8%. YOUR COOPERATION IS GREATLY APPRECIATED.

Description: WINDMILLS Location: VT ROUTE 8

TAX BILL

SPAN # 513-161-11003 SCL CODE: 161

DEERFIELD WIND LLC
ATTN PROPERTY TAX DEPT
2701 NW VAUGHN ST

SUITE 300

PORTLAND OR 97210

FOR INCOME TAX PURPOSES

ASSESSED VALUE		NONHOMESTEAD
REAL	18,225,100	18,225,100
SPECIAL EXEMPTION		18,225,100
TOTAL TAXABLE VALUE	18,225,100	0
GRAND LIST VALUES	182,251.00	0.00

( GRAND LIST	VALUES	/-	.51.00									Ŭ	• 0 0	
	MUNICIPAL '	PAXES						I	DUCA	TION	TAXES			$\overline{}$
TAX RATE NAME	TAX RATE	x GRAND	LIST =	TAXES	TAX	RATE	NAME	TA	X RA	TE	x GRAND	LIST	=	TAXES
Municipal	1.0189	x182,2	51.00=	185,695.53										
Local Agreement	0.0103	x182,2	51.00=	1,877.19										
								rse side fo calculation						
						Payme	nts							
					1	09/1	10/2023	EDUCATI	ON S	TAT	E PAYME	NT		
					2	12/1	10/2023			n k	X SUM	47 DV		
						12/1	10/2023		Muni		al + 1		tion	
				107 570 70	3	03/1	10/2024				L TAX			572.72
_	TOTAL MUN			187,572.72				TOTAL S	ידייבידי	. PA	YMENT			
1	MUNICIPAL STA	TE PAYME	NT		4	05/1	10/2024							
	MUNICIPAL N	ET TAX D	UE					TOTAL	NET	' TA	X DUE			

#### DETACH THE STUBS BELOW AND RETURN WITH YOUR PAYMENT

# TOWN OF READSBORO TAX YEAR 023-2024

15T	PAYMENT DUE
09/2	10/2023
(	OWNER NAME
DEERFIEL	D WIND LLC
	PARCEL ID
T03X500.	
AMOUNT	
DUE	
TUUOMA	0.00
PAID	0.00
Bal	
Due	

# TOWN OF READSBORO TAX YEAR 023-2024

2ND	PAYMENT DUE
12/	10/2023
	OWNER NAME
DEERFIE	ELD WIND LLC
	PARCEL ID
T03X500	).
AMOUNT	
DUE	
TRUOMA	0.00
PAID	
Bal	
Due	

# TOWN OF READSBORO TAX YEAR023-2024

3RI	PAYMENT DUE
03,	/10/2024
	OWNER NAME
DEERFIE	LD WIND LLC
	PARCEL ID
T03X50	0.
AMOUNT	
DUE	
AMOUNT	0.00
PAID	0.00
Bal	
Due	

<b>4</b> TH	PAYMEN	T DUE
05,	/10/2024	1
C	WNER NA	ME
DEERFIEL	D WIND LL	C
	PARCEL	ID
T03X500.		
AMOUNT		
DUE		
AMOUNT		0.00
PAID		0.00
Bal		
Due		









1230040

#### TOWN OF READSBORO

#### PO BOX 187

#### READSBORO VT 05350 clerk@readsborovt.org (802) 423-5405

Turn over to the new owner if you have sold this property.

4,955.21

PARCEL ID BILL DATE TAX YEAR T01X930. 07/18/2023 2023-2024

TAXES UNPAID AFTER THE DUE DATE ARE DELINQUENT. MAXIMUM INTEREST AS ALLOWED BY LAW WILL BE CHARGED IN ADDITION TO A COLLECTORS FEE OF 8%. YOUR COOPERATION IS GREATLY APPRECIATED.

Description: LAND & DWELLING Location: 1209 VT ROUTE 100

TAX BILL

DEGRENIER MORGAN STEVENS KYLE

1209 VERMONT ROUTE 100 READSBORO VT 05350

HOUSESITE TAX INFORMATION SPAN # 513-161-10402 SCL CODE: 161 TOTAL PARCEL ACRES 24.00 HOUSESITE VALUE 210,600 HOUSESITE EDUCATION TAX 2,787.71 HOUSESITE MUNICIPAL TAX 2,167.50 HOUSESITE TOTAL TAX

FOR INCOME TAX PURPOSES

A	SSESSED VA	LUE		HOMESTEA	D.			
REAL		246,200		246,200				
TOTAL TAXABLE	VALUE	246,200		246,200				
GRAND LIST V	ALUES	2,462.00		2,462.00				
TAX RATE NAME	MUNICIPAL TA TAX RATE	XES x GRAND LIST =	TAXES	TAX RATE NAME	EDUC TAX F	CATION CATE 2	TAXES  K GRAND LIST =	TAXES
Municipal Local Agreement	1.0189 0.0103	x2,462.00= x2,462.00=	2,508.53 25.36	HOMESTEAD EDUCATION	ON 1	.3237	x2,462.00=	3,258.95
					sse side for ed calculation in			
				Payments	TOTAL	EDUCA	TION TAX	3,258.95
				1 09/10/2023	EDUCATION EDUCATION		PAYMENT TAX DUE	
				2 12/10/2023	Mur		X SUMMARY al + Educati	on
	TOTAL MUNI	CIPAL TAX	2,533.89	3 03/10/2024		TOTAL		5,792.84
	NICIPAL STAT	E PAYMENT		4 05/10/2024	TOTAL STAT			
1	MUNICIPAL NE	T TAX DUE			TOTAL NE	TAX	DUE	

#### TOWN OF READSBORO **TAX YEAR** 023-2024

1ST	PAYMENT DUE
09/1	10/2023
	OWNER NAME
DEGRENIE	R MORGAN
	PARCEL ID
т01Х930.	
AMOUNT	
DUE	
TUNOMA	0.00
PAID	0.00
Bal	
Due	_

#### TOWN OF READSBORO **TAX YEAR** 023-2024

2370	PAYMENT DUE			
ZNL	PAIMENT DUE			
12/	10/2023			
	OWNER NAME			
DEGREN	IER MORGAN			
	PARCEL ID			
T01X930.				
AMOUNT				
DUE				
TUUOMA	0.00			
PAID	0.00			
Bal	_			
Due				


#### TOWN OF READSBORO **TAX YEAR**023-2024

3RI	PAYMENT DUE						
03.	03/10/2024						
	OWNER NAME						
DEGRENI	ER MORGAN						
	PARCEL ID						
T01X93	0.						
AMOUNT							
DUE							
AMOUNT	0.00						
PAID	0.00						
Bal							
Due							

<b>4</b> TH	PAYMENT	DUE					
05,	05/10/2024						
C	WNER NAM	E					
DEGRENIE	R MORGAN						
	PARCEL I	D					
T01X930.							
AMOUNT							
DUE							
AMOUNT		0.00					
PAID		0.00					
Bal							
Due							











#### TOWN OF READSBORO

#### PO BOX 187

#### READSBORO VT 05350 clerk@readsborovt.org (802) 423-5405

Turn over to the new owner if you have sold this property.

PARCEL ID	BILL DATE	TAX YEAR
T10X251.	07/18/2023	2023-2024

TAXES UNPAID AFTER THE DUE DATE ARE DELINQUENT. MAXIMUM INTEREST AS ALLOWED BY LAW WILL BE CHARGED IN ADDITION TO A COLLECTORS FEE OF 8%. YOUR COOPERATION IS GREATLY APPRECIATED.

Description: LAND

Location: 397 JOHN BIRCH DR

TAX BILL

DELLAFEMINA PETER
2130 BOSLEY HILL ROAD
READSBORO VT 05350

 SPAN # 513-161-10935
 SCL CODE: 161

 TOTAL PARCEL ACRES
 53.60

FOR INCOME TAX PURPOSES

ASSESSED VA	LUE	NONHOMESTEAD
REAL	108,100	108,100
EXEMPTION		
LAND USE -	_ 52,000	52,000
TOTAL TAXABLE VALUE	56,100	56,100
GRAND LIST VALUES	561.00	561.00

$\succeq$	MUNICIPAL T	AVEC						1	DUCATIO	אַר דאַעב	•	
TAX RATE NAME	TAX RATE	x GRAND	LIST =	TAXES	TAX	RATE	NAME		X RATE		ND LIST	= TAXES
Municipal Local Agreement	1.0189 0.0103		61.00= 61.00=	571.60 5.78	NONH	OMESTE	AD EDU	JCATION	1.4391		x561.00=	= 807.3
								erse side for calculation				
						Payme	nts	TOT.	AL EDU	CATION	TAX	807.3
					1	09/	10/202		ON STA! TION NI			
					2	12/	10/202	:3	1	AX SU	MMARY	
					3	03/	10/202				- Educa	
	TOTAL MUNI	CIPAL T	AX	577.38	5	037	10/202			AL TAX		1,384.7
M	UNICIPAL STAT MUNICIPAL NE				4	05/	10/202		NET T			

#### DETACH THE STUBS BELOW AND RETURN WITH YOUR PAYMENT

# TOWN OF READSBORO TAX YEAR 023-2024

$\overline{}$		
1ST	PAYMENT	DUE
09/1	10/2023	
(	OWNER NAM	Œ
DELLAFEM	INA PETER	
	PARCEL II	<u> </u>
T10X251.		
AMOUNT		
DUE		
TUNOMA		0.00
PAID		0.00
Bal		
Due		

# TOWN OF READSBORO TAX YEAR 023-2024

$\overline{}$				
2NE	PAYMENT DUE			
12/	12/10/2023			
	OWNER NAME			
DELLAFI	EMINA PETER			
	PARCEL ID			
	PARCEL ID			
T10X251.				
AMOUNT				
DUE				
TUNOMA	0.00			
PAID	0.00			
Bal				
Due				

# TOWN OF READSBORO TAX YEAR023-2024

( 3RI	PAYMENT DUE		
03.	/10/2024		
	OWNER NAME		
DELLAFE	MINA PETER		
	PARCEL ID		
T10X25	T10X251.		
AMOUNT			
DUE			
AMOUNT	0.00		
PAID	0.00		
Bal			
Due			

# TOWN OF READSBORO TAX YEAR 2023-2024

4TH	PAYMENT	DUE
05.	/10/2024	
C	WNER NAM	<u>c</u>
DELLAFEM	INA PETER	
	PARCEL II	)
T10X251.	,	
AMOUNT		
DUE		
AMOUNT		0.00
PAID		0.00
Bal		
Due		









123004924

#### TOWN OF READSBORO

#### PO BOX 187

#### READSBORO VT 05350 clerk@readsborovt.org (802) 423-5405

Turn over to the new owner if you have sold this property.

 PARCEL ID
 BILL DATE
 TAX YEAR

 T14X110.
 07/18/2023
 2023-2024

TAXES UNPAID AFTER THE DUE DATE ARE DELINQUENT. MAXIMUM INTEREST AS ALLOWED BY LAW WILL BE CHARGED IN ADDITION TO A COLLECTORS FEE OF 8%. YOUR COOPERATION IS GREATLY APPRECIATED.

Description: LAND & DWELLING Location: 2130 BOSLEY HILL RD

TAX BILL

DELLAFEMINA PETER D PO BOX 232 READSBORO VT 05350 HOUSESITE TAX INFORMATION
SPAN # 513-161-10230 SCL CODE: 161
TOTAL PARCEL ACRES 10.00
HOUSESITE VALUE 130,000
HOUSESITE EDUCATION TAX 1,720.81
HOUSESITE MUNICIPAL TAX 1,337.96
HOUSESITE TOTAL TAX 3,058.77

FOR INCOME TAX PURPOSES

ASSESSED VALUE				HOMESTEA	D D
REAL		144,000		144,000	
TOTAL TAXABLE	VALUE	144,000		144,000	
GRAND LIST V	ALUES	1,440.00		1,440.00	
TAX RATE NAME	MUNICIPAL TAX TAX RATE	XES k GRAND LIST =	TAXES	TAX RATE NAME	EDUCATION TAXES  TAX RATE × GRAND LIST = TAXES
Municipal Local Agreement	1.0189 0.0103	x1,440.00= x1,440.00=	1,467.20 14.83	HOMESTEAD EDUCATION	ON 1.3237 x1,440.00= 1,906.13
					rse side for education calculation information.
				Payments	TOTAL EDUCATION TAX 1,906.13
				1 09/10/2023	EDUCATION STATE PAYMENT EDUCATION NET TAX DUE
				2 12/10/2023	TAX SUMMARY Municipal + Education
	TOTAL MUNIC	CIPAL TAX	1,482.03	3 03/10/2024	TOTAL TAX 3,388.16
_	NICIPAL STATI MUNICIPAL NET	E PAYMENT		4 05/10/2024	TOTAL STATE PAYMENT TOTAL NET TAX DUE

#### DETACH THE STUBS BELOW AND RETURN WITH YOUR PAYMENT

# TOWN OF READSBORO TAX YEAR 023-2024

1ST	PAYMENT DUE		
09/10/2023			
(	OWNER NAME		
DELLAFEM	INA PETER D		
	PARCEL ID		
T14X110.			
AMOUNT			
DUE			
AMOUNT	0.00		
PAID	0.00		
Bal			
Due	)		

# TOWN OF READSBORO TAX YEAR 023-2024

2NE	PAYMENT DUE	
12/	10/2023	
	OWNER NAME	
DELLAF	EMINA PETER D	
	PARCEL ID	
T14X110.		
AMOUNT		
DUE		
AMOUNT	0.00	
PAID	0.00	
Bal		
Due	)	

# TOWN OF READSBORO TAX YEAR023-2024

2
2
0.00
0.00

<b>4</b> TH	PAYMENT	DUE	
05,	/10/2024		
C	WNER NAM	3	
DELLAFEM	INA PETER D		
	PARCEL II	)	
T14X110.	T14X110.		
TRUOMA			
DUE			
AMOUNT		0.00	
PAID		0.00	
Bal			
Due			









123005123

#### TOWN OF READSBORO

#### PO BOX 187

#### READSBORO VT 05350 clerk@readsborovt.org (802) 423-5405

Turn over to the new owner if you have sold this property.

PARCEL ID BILL DATE TAX YEAR T25X550. 07/18/2023 2023-2024

TAXES UNPAID AFTER THE DUE DATE ARE DELINQUENT. MAXIMUM INTEREST AS ALLOWED BY LAW WILL BE CHARGED IN ADDITION TO A COLLECTORS FEE OF 8%. YOUR COOPERATION IS GREATLY APPRECIATED.

Description: LAND & DWELLING Location: 1182 POTTER HILL RD

TAX BILL

DELLARIPA DOMINICK DELLARIPA THERESA 568 BELDEN HILL RD NORWALK CT 06850

SPAN # 513-161-10289 SCL CODE: 161 TOTAL PARCEL ACRES 2.00

FOR INCOME TAX PURPOSES

ASSESSED VA	LUE	NONHOMESTEAD
REAL	250,900	250,900
TOTAL TAXABLE VALUE	250,900	250,900
GRAND LIST VALUES	2,509.00	2,509.00
MUNICIPAL T	AXES	EDUCATION TAXES

	MUNICIPAL TA	VFC						ET.	UCATIO	ለ ጥልሃር	•	
				ma v	RATE	NAME		RATE		ND LIST	! = TAXES	
TAX RATE NAME	TAX RATE	X GRAND	T121 =	TAXES	IAX	KATE	NAME	IAA	KATE	X GRA	MD LIST	= TAXES
Municipal	1.0189	x2,50	09.00=	2,556.42								
Local Agreement	0.0103	x2,50	09.00=	25.84	NONH	OMESTE	AD EDU	JCATION	1.4391	Х	2,509.00	3,610.7
						S	ee rev	erse side for	educati	on		
						ta	x rate	calculation	informat	ion.		
						Payme	nts	TOTA	L EDUC	ATION	TAX	3,610.7
					1	09/	10/202	EDUCATIO	N STAT	E PAY	MENT	
								EDUCAT	ION NE	TAX	DUE	
					2	12/	10/202	:3	11/	AX SU	MMARY	
								i <u>v</u>	unici	pal +	Educa	ation
					3	03/	10/202			L TAX		6,192.9
	TOTAL MUNI	CIPAL T	AX	2,582.26								0,192.9
MU	UNICIPAL STAT	E PAYME	NT		4	05/	10/202	TOTAL ST	ATE PA	YMENT	!	
	MUNICIPAL NE	ים צביי יי	IIE.			00/	10,202	TOTAL	NET TA	X DUE	:	
	MONICIPAL NE	I IAA D	-								-	

#### DETACH THE STUBS BELOW AND RETURN WITH YOUR PAYMENT

#### TOWN OF READSBORO **TAX YEAR** 023-2024

$\overline{}$						
1ST	PAYMENT DUE					
09/10/2023						
(	OWNER NAME					
DELLARIPA DOMINICK						
:	PARCEL ID					
T25X550.						
AMOUNT						
DUE						
TUUOMA	0.00					
PAID	<b>0.</b> 00					
Bal						
Due						

#### TOWN OF READSBORO **TAX YEAR** 023-2024

2NE	PAYMENT DUE					
12/10/2023						
OWNER NAME						
DELLARIPA DOMINICK						
	PARCEL ID					
T25X550.						
AMOUNT						
DUE						
TRUOMA	0.00					
PAID						
Bal						
Due	<i></i>					

#### TOWN OF READSBORO **TAX YEAR**023-2024

( 3RI	PAYMENT DUE						
03/10/2024							
OWNER NAME							
DELLARI	PA DOMINICK						
	PARCEL ID						
T25X550.							
AMOUNT							
DUE							
AMOUNT	0.00						
PAID	0.00						
Bal							
Due							

<b>4</b> TH	PAYMENT	DUE	`
05	/10/2024		
C	WNER NAM	E	
DELLARIP	A DOMINICK		
	PARCEL II	)	
T25X550			
TRUOMA			
DUE			
AMOUNT		0.00	
PAID		0.00	
Bal			
Due			J







#### TOWN OF READSBORO

#### PO BOX 187

#### READSBORO VT 05350 clerk@readsborovt.org (802) 423-5405

Turn over to the new owner if you have sold this property.

PARCEL ID BILL DATE | TAX YEAR T16X800. 07/18/2023 2023-2024

TAXES UNPAID AFTER THE DUE DATE ARE DELINQUENT. MAXIMUM INTEREST AS ALLOWED BY LAW WILL BE CHARGED IN ADDITION TO A COLLECTORS FEE OF 8%. YOUR COOPERATION IS GREATLY APPRECIATED.

Description: LAND & DWELLING Location: 1018 SHIPPEE HILL RD

TAX BILL

DEMARSICO CELESTE M 1018 SHIPPEE HILL ROAD READSBORO VT 05350

TOTAL MUNICIPAL TAX

MUNICIPAL STATE PAYMENT

MUNICIPAL NET TAX DUE

SPAN # 513-161-10286 SCL CODE: 161 TOTAL PARCEL ACRES 7.50

FOR INCOME TAX PURPOSES

NONHOMESTEAD

(	ASSESSED VA	LUE				NONHOMESTEAD	
REAL		159,200				159,200	)
TOTAL TAXABLE	VALUE	159,200				159,200	
GRAND LIST V	/ALUES	1,592.00				1,592.00	)
	MUNICIPAL T	AXES			EDUCATIO	N TAXES	
TAX RATE NAME	TAX RATE	x GRAND LIST =	TAXES	TAX RATE NAME	TAX RATE	x GRAND LIST =	TAXES
Municipal Local Agreement	1.0189 0.0103	x1,592.00= x1,592.00=	1,622.07 16.40	NONHOMESTEAD EDUC	ATION 1.4391	x1,592.00=	2,291.05
					rse side for educati calculation informat		
				Payments	TOTAL EDUC	ATION TAX	2,291.05
				1 09/10/2023	EDUCATION STATE		
				2 12/10/2023	T)	AX SUMMARY	

#### DETACH THE STUBS BELOW AND RETURN WITH YOUR PAYMENT

1,638.47

#### TOWN OF READSBORO **TAX YEAR** 023-2024

$\overline{}$						
1ST PAYMENT DUE						
09/10/2023						
(	OWNER NAME					
DEMARSIC	O CELESTE M					
:	PARCEL ID					
T16X800.						
AMOUNT						
DUE						
TUUOMA	0.00					
PAID	0.00					
Bal						
Due						

#### TOWN OF READSBORO **TAX YEAR** 023-2024

2NE	PAYMENT DUE						
12/10/2023							
OWNER NAME							
DEMARSICO CELESTE M							
	PARCEL ID						
T16X800.							
AMOUNT							
DUE							
TRUOMA	0.00						
PAID							
Bal							
Due							

#### TOWN OF READSBORO TAX YEAR023-2024

03/10/2024

05/10/2024

3RI	PAYMENT DUE						
03/10/2024							
	OWNER NAME						
DEMARSI	DEMARSICO CELESTE M						
	PARCEL ID						
T16X80	T16X800.						
AMOUNT							
DUE							
AMOUNT	0.00						
PAID	0.00						
Bal							
Due							

#### TOWN OF READSBORO **TAX YEAR** 2023-2024

3,929.52

Municipal + Education

TOTAL TAX

TOTAL STATE PAYMENT

TOTAL NET TAX DUE

<b>4</b> TH	PAYMENT	DUE				
05/10/2024						
C	WNER NAME	1				
DEMARSIC	O CELESTE M					
	PARCEL ID	)				
T16X800.						
AMOUNT						
DUE						
AMOUNT		0.00				
PAID		0.00				
Bal						
Due						









## TOWN OF READSBORO

## PO BOX 187

## READSBORO VT 05350 clerk@readsborovt.org (802) 423-5405

Turn over to the new owner if you have sold this property.

 PARCEL ID
 BILL DATE
 TAX YEAR

 T32X750.
 07/18/2023
 2023-2024

TAXES UNPAID AFTER THE DUE DATE ARE DELINQUENT. MAXIMUM INTEREST AS ALLOWED BY LAW WILL BE CHARGED IN ADDITION TO A COLLECTORS FEE OF 8%. YOUR COOPERATION IS GREATLY APPRECIATED.

Description: LAND Location: DAUBNEY DR

TAX BILL

DENTE MARGARET & DANIEL

P O BOX 8

VERNON VT 05354

ASSESSED VALUE

 SPAN # 513-161-10233
 SCL CODE: 161

 TOTAL PARCEL ACRES
 74.00

FOR INCOME TAX PURPOSES

NONHOMESTEAD

REAL		79,000					79 <b>,</b> 000	)
TOTAL TAXABL	E VALUE	79,000					79,000	
GRAND LIST		790.00					790.00	<u> </u>
TAX RATE NAME	MUNICIPAL T. TAX RATE	AXES x GRAND LIST =	TAXES	TAX RATE NAME		DUCATIO K RATE	N TAXES x GRAND LIST =	TAXES
Municipal Local Agreement	1.0189 0.0103	x790.00= x790.00=	804.93 8.14	NONHOMESTEAD EDUC. See rever	ATION rse side for calculation		x790.00=	1,136.89
				Payments	TOTA	AL EDUC	CATION TAX	1,136.89
				1 09/10/2023			TE PAYMENT ET TAX DUE	
				2 12/10/2023	1		AX SUMMARY pal + Education	on
	TOTAL MUNI		813.07	3 03/10/2024 4 05/10/2024	TOTAL S		L TAX AYMENT	1,949.96
	MUNICIPAL NE			03/10/2024	TOTAL	NET TA	XX DUE	

#### DETACH THE STUBS BELOW AND RETURN WITH YOUR PAYMENT

## TOWN OF READSBORO TAX YEAR 023-2024

$\overline{}$					
1ST PAYMENT DUE					
09/3	10/2023				
(	OWNER NAME				
DENTE MA	RGARET & DANIEL				
:	PARCEL ID				
Г32X750.					
AMOUNT					
DUE					
TUUOMA	0.00				
PAID	0.00				
Bal					
Due					

## TOWN OF READSBORO TAX YEAR 023-2024

2NI	PAYMENT DUE					
12/	10/2023					
	OWNER NAME					
DENTE N	MARGARET & DANIEL					
	PARCEL ID					
T32X750.						
AMOUNT						
DUE						
TUUOMA	0.00					
PAID	0.00					
Bal						
Due						

## TOWN OF READSBORO TAX YEAR023-2024

3RI	PAYMENT DUE					
03,	03/10/2024					
	OWNER NAME					
DENTE M	ARGARET & DANIEL					
	PARCEL ID					
T32X75	0.					
AMOUNT						
DUE						
AMOUNT	0.00					
PAID	0.00					
Bal						
Due						

<b>4</b> TH	PAYM	ΕN	ΙΤ	DUE `		
05,	05/10/2024					
C	WNER	NZ	ME	:		
DENTE MA	RGARET	&	DA	NIEL		
	PARCE	L	ID	)		
T32X750.						
AMOUNT						
DUE						
AMOUNT				0.00		
PAID				0.00		
Bal						
Due						









## TOWN OF READSBORO

#### PO BOX 187

### READSBORO VT 05350 clerk@readsborovt.org (802) 423-5405

Turn over to the new owner if you have sold this property.

 PARCEL ID
 BILL DATE
 TAX YEAR

 T25X210.
 07/18/2023
 2023-2024

TAXES UNPAID AFTER THE DUE DATE ARE DELINQUENT. MAXIMUM INTEREST AS ALLOWED BY LAW WILL BE CHARGED IN ADDITION TO A COLLECTORS FEE OF 8%. YOUR COOPERATION IS GREATLY APPRECIATED.

Description: LAND & DWELLING
Location: 265 POTTER HILL RD

TAX BILL

DENTE THOMAS
DENTE BRENDA
265 POTTER HILL RD
READSBORO VT 05350

HOUSESITE TAX INFORMATION
SPAN # 513-161-10234 SCL CODE: 161
TOTAL PARCEL ACRES 108.60
HOUSESITE VALUE 248,600
HOUSESITE EDUCATION TAX 3,290.72
HOUSESITE MUNICIPAL TAX 2,558.59
HOUSESITE TOTAL TAX 5,849.31

FOR INCOME TAX PURPOSES

				TOTAL TRANSPORTED TIME TOTAL COLUMN
ASSESSED	VALUE		HOMESTEAD	
REAL	355,	,800	355 <b>,</b> 800	
EXEMPTION				
LAND USE	78 <b>,</b>	,100	78,100	
TOTAL TAXABLE VALUE	277,	,700	277,700	
GRAND LIST VALUES	2,77	7.00	2,777.00	

MUNICIPAL TAXES					EDUCATION TAXES				
TAX RATE NAME	TAX RATE	x GRAND	LIST =	TAXES	TAX	RATE	NAME	TAX RATE x GRAND LIS	T = TAXES
Municipal Local Agreement	1.0189 0.0103		77.00= 77.00=	2,829.49 28.60	HOMES	STEAD	EDUCAT	ION 1.3237 x2,777.0	0= 3,675.91
								erse side for education calculation information.	
						Payme	nts	TOTAL EDUCATION TAX	3,675.91
					1		10/2023	EDUCATION STATE PAYMENT EDUCATION NET TAX DUE	
					2	12/	10/2023	TAX SUMMARY	
								Municipal + Educ	ation
	TOTAL MUNI	СТРАТ. Т	ΔΥ	2,858.09	3	03/	10/2024	TOTAL TAX	6,534.00
мт	JNICIPAL STAT			2,000.03	4	05/	10/000	TOTAL STATE PAYMENT	
	MUNICIPAL NE				7	05/	10/2024	TOTAL NET TAX DUE	

#### DETACH THE STUBS BELOW AND RETURN WITH YOUR PAYMENT

## TOWN OF READSBORO TAX YEAR 023-2024

1ST	PAYMENT	DUE			
09/1	10/2023				
(	OWNER NAM	Œ			
DENTE TH	OMAS				
:	PARCEL ID				
T25X210.					
AMOUNT					
DUE					
TOUOMA		0.00			
PAID					
Bal					
Due					

## TOWN OF READSBORO TAX YEAR 023-2024

2NI	PAYMENT DUE				
12/	/10/2023				
	OWNER NAME				
DENTE 3	THOMAS				
	PARCEL ID				
T25X21	T25X210.				
AMOUNT					
DUE					
TRUOMA	0.00				
PAID	0.00				
Bal					
Due	_				

## TOWN OF READSBORO TAX YEAR023-2024

3RI	PAYMENT DUE					
03,	03/10/2024					
	OWNER NAME					
DENTE T	HOMAS					
	PARCEL ID					
T25X21	0.					
AMOUNT						
DUE						
AMOUNT	0.00					
PAID	0.00					
Bal						
Due						

<b>4</b> TH	PAYMENT	DUE				
05.	05/10/2024					
C	WNER NAM	€				
DENTE TH	OMAS					
	PARCEL II	)				
T25X210.	T25X210.					
AMOUNT						
DUE						
TUUOMA		0.00				
PAID		0.00				
Bal						
Due						









## TOWN OF READSBORO

## PO BOX 187

## READSBORO VT 05350 clerk@readsborovt.org (802) 423-5405

Turn over to the new owner if you have sold this property.

PARCEL ID	BILL DATE	TAX YEAR
T01X015.	07/18/2023	2023-2024

TAXES UNPAID AFTER THE DUE DATE ARE DELINQUENT. MAXIMUM INTEREST AS ALLOWED BY LAW WILL BE CHARGED IN ADDITION TO A COLLECTORS FEE OF 8%. YOUR COOPERATION IS GREATLY APPRECIATED.

Description: LAND

Location: 6409 VT ROUTE 100

TAX BILL

DENTE THOMAS J. DENTE BRENDA L. 265 POTTER HILL RD READSBORO VT 05350 SPAN # 513-161-10235 SCL CODE: 161 TOTAL PARCEL ACRES 12.30

FOR INCOME TAX PURPOSES

ASSESSED	VALUE	NONHOMESTEAD
REAL	37,800	37,800
TOTAL TAXABLE VALUE	37,800	37,800
GRAND LIST VALUES	378.00	378.00

	MUNICIPAL T	AXES							EDUCAT	ION	TAXE	S	
TAX RATE NAME	TAX RATE	x GRAND	LIST =	TAXES	TAX	RATE	NAME	T#	X RAT	E 3	GRA	ND LIST =	TAXES
Municipal	1.0189	x3	78.00=	385.13									
Local Agreement	0.0103	хЗ	78.00=	3.89	NONHO	MESTE	AD EDU	CATION	1.43	91		x378.00=	543.98
						-		erse side fo calculation			-		
						Payme	nts	TOT	AL EI	UCA	TION	TAX	543.98
					1	09/	10/202	3 EDUCATI	ON ST	'ATE	PAY	MENT	
								EDUCA	TION	NET	TAX	DUE	
					2	12/	10/202	3		ΠΆ	X SU	MMARY	
									Muni	cipa	al +	Education	
	TOTAL MUNI	CTDAT M	אי	389.02	3	03/	10/202	4	TC	TAL	TAX		933.00
м	UNICIPAL STA			303.02	4	(		TOTAL S	TATE	PAY	MENT		
M	MUNICIPAL NE				7	05/	10/202	TOTAL	NET	TAX	DUE		
	MONICIPAL NE	II IAN D						101112					

#### DETACH THE STUBS BELOW AND RETURN WITH YOUR PAYMENT

#### TOWN OF READSBORO **TAX YEAR** 023-2024

1ST	PAYMENT	DUE		
09/10/2023				
(	OWNER NAM	Œ		
DENTE THOMAS J.				
:	PARCEL II	)		
T01X015.				
AMOUNT				
DUE				
TUNOMA		0.00		
PAID		0.00		
Bal				
Due				

#### TOWN OF READSBORO TAX YEAR 023-2024

2NE	PAYMENT DUE			
12/10/2023				
	OWNER NAME			
DENTE 7	THOMAS J.			
	PARCEL ID			
T01X015	5.			
AMOUNT				
DUE				
TRUOMA	0.00			
PAID	0.00			
Bal				
Due				

#### TOWN OF READSBORO TAX YEAR023-2024

( 3RI	PAYMENT DUE			
03.	03/10/2024			
	OWNER NAME			
DENTE T	HOMAS J.			
	PARCEL ID			
T01X01	5.			
AMOUNT				
DUE				
AMOUNT	0.00			
PAID	0.00			
Bal				
Due				

4TH	PAYMEN	T DUE				
05/10/2024						
C	OWNER NAME					
DENTE TH	OMAS J.					
	PARCEL	ID				
T01X015	,					
AMOUNT						
DUE						
AMOUNT		0.00				
PAID		0.00				
Bal	·	•				
Due						
	•	•	_			









## TOWN OF READSBORO

## PO BOX 187

READSBORO VT 05350 clerk@readsborovt.org (802) 423-5405 Turn over to the new owner if you have sold this property.

SCL CODE: 161

1.18

 PARCEL ID
 BILL DATE
 TAX YEAR

 T05X100.
 07/18/2023
 2023-2024

TAXES UNPAID AFTER THE DUE DATE ARE DELINQUENT. MAXIMUM INTEREST AS ALLOWED BY LAW WILL BE CHARGED IN ADDITION TO A COLLECTORS FEE OF 8%. YOUR COOPERATION IS GREATLY APPRECIATED.

SPAN # 513-161-10238

Description: LAND & CAMP

TAX BILL

Location: 34 TH 5

DEVRIES DOUGLAS C SHERWOOD LINDA PO BOX 116 READSBORO VT 05350

TOTAL PARCEL ACRES

FOR INCOME TAX PURPOSES

		TOTAL TIMOGRAPHIC TOTAL OBER
ASSESSED VALUE NONHOMESTEA		NONHOMESTEAD
REAL	41,200	41,200
TOTAL TAXABLE VALUE	41,200	41,200
GRAND LIST VALUES	412.00	412.00

GRAND LIST	VALUES	412.00			412.00	
	MUNICIPAL T	AXES			EDUCATION TAXES	
TAX RATE NAME	TAX RATE	x GRAND LIST =	TAXES	TAX RATE NAME	TAX RATE x GRAND LIST =	TAXES
Municipal	1.0189	x412.00=	419.77			
Local Agreement	0.0103	x412.00=	4.24	NONHOMESTEAD EDUCA	TION 1.4391 x412.00=	592.91
					se side for education alculation information.	
				Payments	TOTAL EDUCATION TAX	592.91
				1 09/10/2023	EDUCATION STATE PAYMENT	
					EDUCATION NET TAX DUE	
				2 12/10/2023	TAX SUMMARY	
					Municipal + Educatio	n
	MOMBIT MINI	ICIPAL TAX	424.01	3 03/10/2024	TOTAL TAX	
,	MUNICIPAL STA		424.UI		TOTAL STATE PAYMENT	
•	MUNICIPAL NE			4 05/10/2024	TOTAL NET TAX DUE	
						_

#### DETACH THE STUBS BELOW AND RETURN WITH YOUR PAYMENT

## TOWN OF READSBORO TAX YEAR 023-2024

1ST PAYMENT DUE				
09/10/2023				
(	OWNER NAME			
DEVRIES DOUGLAS C				
PARCEL ID				
T05X100.				
AMOUNT				
DUE				
TOUOMA	0.00			
PAID	0.00			
Bal				
Due				

## TOWN OF READSBORO TAX YEAR 023-2024

2NE	PAYMENT DUE				
12/10/2023					
	OWNER NAME				
DEVRIES	DOUGLAS C				
	PARCEL ID				
T05X100	).				
AMOUNT					
DUE					
AMOUNT	0.00				
PAID					
Bal	_				
Due					


## TOWN OF READSBORO TAX YEAR023-2024

(3RI	PAYMENT DUE			
03/10/2024				
	OWNER NAME			
DEVRIES	DOUGLAS C			
	PARCEL ID			
T05X10	T05X100.			
AMOUNT				
DUE				
AMOUNT	0.00			
PAID	0.00			
Bal				
Due				

4TH	PAYMENT DUE		
05/10/2024			
OWNER NAME			
DEVRIES	DOUGLAS C		
	PARCEL ID		
T05X100.	•		
AMOUNT			
DUE			
TUUOMA	0 00		
PAID	0.00		
Bal			
Due			
DUE AMOUNT PAID Bal	0.00		









## TOWN OF READSBORO

## PO BOX 187

READSBORO VT 05350 clerk@readsborovt.org (802) 423-5405

Turn over to the new owner if you have sold this property.

PARCEL ID BILL DATE TAX YEAR VSCL213. 07/18/2023 2023-2024

TAXES UNPAID AFTER THE DUE DATE ARE DELINQUENT. MAXIMUM INTEREST AS ALLOWED BY LAW WILL BE CHARGED IN ADDITION TO A COLLECTORS FEE OF 8%. YOUR COOPERATION IS GREATLY APPRECIATED.

Description: LAND & DWELLING

TAX BILL

Location: 79 SCHOOL ST

DEVRIES JR DOUGLAS HILL BERNICE PO BOX 114

READSBORO VT 05350

SPAN # 513-161-10267 SCL CODE: 161 TOTAL PARCEL ACRES 0.11

FOR INCOME TAX PURPOSES

		2011 21100112 21111 201120020
ASSESSED VALUE		NONHOMESTEAD
REAL	65,400	65,400
TOTAL TAXABLE VALUE	65,400	65,400
GRAND LIST VALUES	654.00	654.00
MUNICIPAL T	AXES	EDUCATION TAXES

/ALUES	054.00				034.00
MUNICIPAL T	AXES			EDUCATION TAXE	<del>s</del>
TAX RATE	x GRAND LIST =	TAXES	TAX RATE NAME	TAX RATE x GRA	ND LIST = TAXES
1.0189 0.0103	x654.00= x654.00=			TION 1.4391	x654.00= 941.17
			Payments	TOTAL EDUCATION	<b>TAX</b> 941.17
			1 09/10/2023	EDUCATION STATE PAY	MENT
				EDUCATION NET TAX	DUE
			2 12/10/2023	TAX SU	MMARY
				Municipal +	Education
			3 03/10/2024		
		673.07		TOTAL STATE DAVMENT	•
			4 05/10/2024		
MUNICIPAL NE	T TAX DUE			TOTAL NET TAX DUE	
	MUNICIPAL T. TAX RATE  1.0189 0.0103  TOTAL MUNICIPAL STATE	MUNICIPAL TAXES TAX RATE x GRAND LIST =  1.0189 x654.00=	MUNICIPAL TAXES  TAX RATE x GRAND LIST = TAXES  1.0189 x654.00= 666.33 0.0103 x654.00= 6.74  TOTAL MUNICIPAL TAX NICIPAL STATE PAYMENT	MUNICIPAL TAXES   TAX RATE   X GRAND LIST = TAXES   TAX RATE   NAME	MUNICIPAL TAXES TAX RATE x GRAND LIST = TAXES TAX RATE NAME TAX RATE x GRANT  1.0189 x654.00= 666.33 0.0103 x654.00= 6.74 NONHOMESTEAD EDUCATION 1.4391  See reverse side for education tax rate calculation information.  Payments 1 09/10/2023 EDUCATION STATE PAY EDUCATION NET TAX 2 12/10/2023 EDUCATION NET TAX 2 12/10/2023 EDUCATION NET TAX 3 03/10/2024 TOTAL TAX NICIPAL STATE PAYMENT  4 05/10/2024 TOTAL STATE PAYMENT

#### DETACH THE STUBS BELOW AND RETURN WITH YOUR PAYMENT

#### TOWN OF READSBORO **TAX YEAR** 023-2024

_		
1ST	PAYMENT DUE	
09/1	10/2023	
OWNER NAME		
DEVRIES JR DOUGLAS		
:	PARCEL ID	
VSCL213.		
AMOUNT		
DUE		
TOUOMA	0.00	
PAID	0.00	
Bal		
Due	l ,	

#### TOWN OF READSBORO TAX YEAR 023-2024


2ND	PAYMENT DUE
12/	10/2023
	OWNER NAME
DEVRIES	S JR DOUGLAS
	PARCEL ID
VSCL213	3.
AMOUNT	
DUE	
TRUOMA	0.00
PAID	
Bal	
Due	

#### TOWN OF READSBORO **TAX YEAR**023-2024

3RD PAYMENT DUE		
03.	/10/2024	
	OWNER NAME	
DEVRIES	JR DOUGLAS	
	PARCEL ID	
VSCL21	3.	
AMOUNT		
DUE		
AMOUNT	0.00	
PAID	0.00	
Bal		
Due		











## TOWN OF READSBORO

### PO BOX 187

## READSBORO VT 05350 clerk@readsborovt.org (802) 423-5405

Turn over to the new owner if you have sold this property.

PARCEL ID BILL DATE TAX YEAR VEMN502. 07/18/2023 2023-2024

TAXES UNPAID AFTER THE DUE DATE ARE DELINQUENT. MAXIMUM INTEREST AS ALLOWED BY LAW WILL BE CHARGED IN ADDITION TO A COLLECTORS FEE OF 8%. YOUR COOPERATION IS GREATLY APPRECIATED.

Description: LAND & DWELLING Location: 62 EAST MAIN ST

TAX BILL

DIAMONDSTONE SETH 62 EAST MAIN ST READSBORO VT 05350

HOUSESITE TAX INFORMATION SPAN # 513-161-10145 SCL CODE: 161 TOTAL PARCEL ACRES 0.12 HOUSESITE VALUE 90,200 HOUSESITE EDUCATION TAX 1,193.98 HOUSESITE MUNICIPAL TAX 928.34 HOUSESITE TOTAL TAX 2,122.32

FOR INCOME TAX PURPOSES

ASSESSED VALUE		HOMESTEA	D		
90,200		90,200			
90,200		90,200			
902.00		902.00			
TAXES E x GRAND LIST =	TAXES	TAX RATE NAME	EDUCATION TAX RATE	TAXES x GRAND LIST =	TAXES
9 x902.00= 3 x902.00=	919.05 9.29	HOMESTEAD EDUCATIO	N 1.3237	x902.00=	1,193.98
		Payments	TOTAL EDUC	ATION TAX	1,193.98
		1 09/10/2023			
		2 12/10/2023			on
	000 04	3 03/10/2024			2,122.32
	928.34	1 05 (10 (000)	TOTAL STATE PA	YMENT	
NET TAX DUE		□ U5/1U/2024	TOTAL NET TA	X DUE	
	90,200  902.00  902.00  TAXES 2 x GRAND LIST = 9 x902.00= 3 x902.00=	90,200  902.00  TAXES 2 x GRAND LIST = TAXES 9 x902.00= 919.05 3 x902.00= 9.29  NICIPAL TAX 928.34	90,200 90,200  90,200 902.00  TAXES  X GRAND LIST = TAXES TAX RATE NAME  9 x902.00= 919.05 HOMESTEAD EDUCATION 3 x902.00= 9.29  See rever tax rate of	90,200 90,200  90,200 90,200  TAXES  X GRAND LIST = TAXES  9	90,200 90,200 90,200 902.00 902.00  TAXES X GRAND LIST = TAXES TAX RATE NAME TAX RATE x GRAND LIST = 9 x902.00= 919.05 HOMESTEAD EDUCATION 1.3237 x902.00=  See reverse side for education tax rate calculation information.    Payments

#### TOWN OF READSBORO **TAX YEAR** 023-2024

1ST	PAYMENT	DUE	
09/1	09/10/2023		
•	OWNER NAM	Œ	
DIAMONDS	TONE SETH		
1	PARCEL II	)	
VEMN502.			
AMOUNT			
DUE			
TUONA		0.00	
PAID		0.00	
Bal			
Due			

#### TOWN OF READSBORO **TAX YEAR** 023-2024

$\overline{}$			
2NE	PAYMENT DUE		
12/	10/2023		
	OWNER NAME		
DIAMONI	STONE SETH		
	PARCEL ID		
VEMN502	VEMN502.		
AMOUNT			
DUE			
AMOUNT	0.00		
PAID			
Bal			
Due			

#### TOWN OF READSBORO **TAX YEAR**023-2024

PAYMENT DUE		
03/10/2024		
OWNER NAME		
STONE SETH		
PARCEL ID		
2.		
0.00		
0.00		

<b>4</b> TH	PAYMENT DUE		
05.	05/10/2024		
C	WNER NAME		
DIAMONDS	TONE SETH		
	PARCEL ID		
VEMN502.	•		
AMOUNT			
DUE			
AMOUNT	0.00		
PAID	0.00		
Bal			
Due			









## TOWN OF READSBORO

#### PO BOX 187

### READSBORO VT 05350 clerk@readsborovt.org (802) 423-5405

Turn over to the new owner if you have sold this property.

 PARCEL ID
 BILL DATE
 TAX YEAR

 T04X290.
 07/18/2023
 2023-2024

TAXES UNPAID AFTER THE DUE DATE ARE DELINQUENT. MAXIMUM INTEREST AS ALLOWED BY LAW WILL BE CHARGED IN ADDITION TO A COLLECTORS FEE OF 8%. YOUR COOPERATION IS GREATLY APPRECIATED.

Description: LAND & DWELLING

TAX BILL

Location: 116 CASE LANE

DICKINSON ROBERT H & SUSAN

23 WINTON RD

EAST WINDSOR CT 06088-9750

 SPAN # 513-161-10239
 SCL CODE: 161

 TOTAL PARCEL ACRES
 5.00

FOR INCOME TAX PURPOSES

ASSESSED V	/ALUE	NONHOMESTEAD
REAL	187,700	187,700
TOTAL TAXABLE VALUE	187,700	187,700
GRAND LIST VALUES	1,877.00	1,877.00
MUNICIPAL	TAXES	EDUCATION TAXES

	MUNICIPAL TZ	AYEC						רוש	UCATIO	ለ ጥኢኒዮ	c .	
MAY DAME MAKE					mav	D3.000	37334T					
TAX RATE NAME	TAX RATE	X GRAND	LIST =	TAXES	TAX	RATE	NAME	TAX	RATE	X GRA	ND LIST	' = TAXE
Municipal	1.0189	x1,8	77.00=	1,912.48								
Local Agreement	0.0103	x1,8	77.00=	19.33	NONHO	OMESTE	AD EDU	JCATION	1.4391	х	1,877.00	)= 2,701.
						c,	oo rou	verse side for	odugati	on		
								e calculation i				
						caz	x race	e carcuration i	LIIIOIMAC	1011.		
						<b>.</b>			L EDUC	יא חיד רווי אי	mav.	2,701.
						Payme						2,701.
					1	09/2	10/202	23 EDUCATIO	N STAT	E PAY	MENT	
								EDUCAT	ION NE	T TAX	DUE	
					2	12/	10/202	2.3	, ru	AY SII	MMARY	
						,	,					
									unici	pal +	Educ	ation
				1 001 01	3	03/1	10/202	2.4	TOTA	L TAX		4,633.
	TOTAL MUNI	CIPAL T	AX	1,931.81				moma				,
M	UNICIPAL STAT	TE PAYME	NT		4	05/2	10/202	TOTAL ST	ATE PA	XMENT		
	MUNICIPAL NE	TAX D	UE					TOTAL	NET TA	X DUE		
			~_									

#### DETACH THE STUBS BELOW AND RETURN WITH YOUR PAYMENT

## TOWN OF READSBORO TAX YEAR 023-2024

O9/10/2023

OWNER NAME
DICKINSON ROBERT H & SUSAN

PARCEL ID

T04X290.

AMOUNT
DUE
AMOUNT
PAID

Bal
Due

## TOWN OF READSBORO TAX YEAR 023-2024

		_
2NI	PAYMENT DUE	_
12/	/10/2023	
	OWNER NAME	
DICKIN	SON ROBERT H &	
	PARCEL ID	
T04X290	0.	
AMOUNT		
DUE		
TUNOMA	0.00	
PAID	0.00	_
Bal		
Due		

## TOWN OF READSBORO TAX YEAR023-2024

3RD PAYMENT DUE

03/10/2024

OWNER NAME

DICKINSON ROBERT H & SUSAN

PARCEL ID

T04X290.

AMOUNT
DUE

AMOUNT
PAID

Bal
Due

<b>4</b> TH	I	PAYM	Γ	ΙT	D	UE	_
05,	/1	10/2	02	4			
C	)W	NER	NZ	ΔM	E		
DICKINSO	N	ROBE	RT	Н	&	SUSAN	
	P	ARCE	L	I	D		
T04X290.							
TRUOMA							
DUE							
AMOUNT						0.00	
PAID						0.00	
Bal							
Due							J









## TOWN OF READSBORO

### PO BOX 187

### READSBORO VT 05350 clerk@readsborovt.org (802) 423-5405

Turn over to the new owner if you have sold this property.

BILL DATE | TAX YEAR PARCEL ID VTNL023. 07/18/2023 2023-2024

TAXES UNPAID AFTER THE DUE DATE ARE DELINQUENT. MAXIMUM INTEREST AS ALLOWED BY LAW WILL BE CHARGED IN ADDITION TO A COLLECTORS FEE OF 8%. YOUR COOPERATION IS GREATLY APPRECIATED.

Description: LAND & DWELLING

TAX BILL

Location: 163 TUNNEL ST

DIMEZZA ROBERT DIMEZZA KRISTY L PO BOX 184

READSBORO VT 05350

HOUSESITE TAX INFORMATION

SPAN # 513-161-10241 SCL CODE: 161

TOTAL PARCEL ACRES 0.22 HOUSESITE VALUE 101,900

HOUSESITE EDUCATION TAX 1,348.85

HOUSESITE MUNICIPAL TAX 1,048.75 HOUSESITE TOTAL TAX 2,397.60

FOR INCOME TAX PURPOSES

	ASSESSED VA	LUE		HOMESTE	AD	
REAL		101,900		101,900		
TOTAL TAXABLE	-	101,900		101,900		
GRAND LIST		1,019.00		1,019.00		
TAX RATE NAME	MUNICIPAL TAX RATE	XXES x GRAND LIST =	TAXES	TAX RATE NAME	EDUCATION TAXES TAX RATE x GRAND LIST =	TAXES
Municipal Local Agreement	1.0189 0.0103	x1,019.00= x1,019.00=	1,038.25 10.50	HOMESTEAD EDUCATION	ON 1.3237 x1,019.00= 1	,348.85
					rse side for education calculation information.	
				Payments	TOTAL EDUCATION TAX 1,	348.85
				1 09/10/2023	EDUCATION STATE PAYMENT EDUCATION NET TAX DUE	
				2 12/10/2023	TAX SUMMARY Municipal + Education	
	TOTAL MUNI	CIPAL TAX	1,048.75	3 03/10/2024	TOTAL TAX 2,:	397.60
М	UNICIPAL STAT MUNICIPAL NE			4 05/10/2024	TOTAL STATE PAYMENT TOTAL NET TAX DUE	

#### DETACH THE STUBS BELOW AND RETURN WITH YOUR PAYMENT

TOWN OF READSBORO **TAX YEAR** 023-2024

1ST	PAYMENT	DUE
09/	10/2023	
(	OWNER NAM	Œ
DIMEZZA	ROBERT	
	PARCEL II	)
VTNL023.		
AMOUNT		
DUE		
AMOUNT		0.00
PAID		0.00
Bal		
Due		

TOWN OF READSBORO

**TAX YEAR** 023-2024

2ND	PAYMENT DUE
12/	10/2023
	OWNER NAME
DIMEZZA	A ROBERT
	PARCEL ID
VTNL023	3.
AMOUNT	
DUE	
TRUOMA	0.00
PAID	
Bal	
Due	

TOWN OF READSBORO TAX YEAR023-2024

3RI	PAYMEN	T DUE
03.	/10/2024	
	OWNER N	AME
DIMEZZA	ROBERT	
	PARCEL	ID
VTNL02	3.	
AMOUNT		
DUE		
AMOUNT		0.00
PAID		0.00
Bal		
Due		
$\overline{}$		

4TH	PAYM	ENT	DUE	
05.	/10/20	24		
C	WNER	NAMI	C	
DIMEZZA	ROBERT			
	PARCE	L II	)	
VTNL023.				
AMOUNT				
DUE				
AMOUNT			0.00	
PAID			0.00	
Bal				
Due				ر
				-









## TOWN OF READSBORO

## PO BOX 187

### READSBORO VT 05350 clerk@readsborovt.org (802) 423-5405

Turn over to the new owner if you have sold this property.

PARCEL ID BILL DATE TAX YEAR ALPS010.058 07/18/2023 2023-2024

TAXES UNPAID AFTER THE DUE DATE ARE DELINQUENT. MAXIMUM INTEREST AS ALLOWED BY LAW WILL BE CHARGED IN ADDITION TO A COLLECTORS FEE OF 8%. YOUR COOPERATION IS GREATLY APPRECIATED.

Description: LAND

Location: ALPENDORF AVE

TAX BILL

DIMODICA JOANNE 40 GUARINO DR MIDDLETOWN CT 06457 SPAN # 513-161-10242 SCL CODE: 161 TOTAL PARCEL ACRES 1.20

FOR INCOME TAX PURPOSES

		2011 21100112 11111 2012 0020
ASSESSED VA	LUE	NONHOMESTEAD
REAL	12,400	12,400
TOTAL TAXABLE VALUE	12,400	12,400
GRAND LIST VALUES	124.00	124.00

( GRAND LIST	VALUES	124.00			121.00	
	MUNICIPAL TA	AXES			EDUCATION TAXES	
TAX RATE NAME	TAX RATE	x GRAND LIST =	TAXES	TAX RATE NAME	TAX RATE x GRAND LIST =	TAXES
Municipal	1.0189	x124.00=	126.31			
Local Agreement	0.0103	x124.00=	1.28	NONHOMESTEAD EDUCAT	TION 1.4391 x124.00=	178.45
					e side for education clculation information.	
				Payments	TOTAL EDUCATION TAX	178.45
				1 09/10/2023	EDUCATION STATE PAYMENT	
					EDUCATION NET TAX DUE	
				2 12/10/2023	TAX SUMMARY	
					Municipal + Education	
	TOTAL MUNI	CIDAL MAY	127.59	3 03/10/2024	TOTAL TAX	306.04
1.	TOTAL MONI MUNICIPAL STAT		127.55	1.4	TOTAL STATE PAYMENT	
Ι.	MUNICIPAL NE			4 05/10/2024	TOTAL NET TAX DUE	
	MONICIPAL NE	I IAN DOE			IOIRD REI IRA DUE	

#### DETACH THE STUBS BELOW AND RETURN WITH YOUR PAYMENT

#### TOWN OF READSBORO **TAX YEAR** 023-2024

		$\overline{}$		
1ST	PAYMENT	DUE		
09/1	10/2023			
(	OWNER NAM	Æ		
DIMODICA	JOANNE			
1	PARCEL II	)		
ALPS010.058				
AMOUNT				
DUE				
TRUOMA		0.00		
PAID		0.00		
Bal				
Due		,		

## TOWN OF READSBORO

TAX YEAR 023-2024

2NE	PAYMENT DUE			
12/10/2023				
	OWNER NAME			
DIMODIC	CA JOANNE			
	PARCEL ID			
ALPS010	0.058			
AMOUNT				
DUE				
TRUOMA	0.00			
PAID				
Bal				
Due				

#### TOWN OF READSBORO TAX YEAR023-2024

3RD PAYMENT DUE 03/10/2024 OWNER NAME DIMODICA JOANNE PARCEL ID ALPS010.058 AMOUNT DUE AMOUNT 0.00 PAID Bal Due

4TH	PAYMEN	IT DUE	
05	/10/202	4	
C	WNER NA	AME	
DIMODICA	JOANNE		
	PARCEL	ID	
ALPS010	.058		
AMOUNT			
DUE			
AMOUNT		0.00	
PAID		0.00	
Bal			
Due			
			_









## TOWN OF READSBORO

#### PO BOX 187

### READSBORO VT 05350 clerk@readsborovt.org (802) 423-5405

Turn over to the new owner if you have sold this property.

PARCEL ID BILL DATE TAX YEAR T03X410. 07/18/2023 2023-2024

TAXES UNPAID AFTER THE DUE DATE ARE DELINQUENT. MAXIMUM INTEREST AS ALLOWED BY LAW WILL BE CHARGED IN ADDITION TO A COLLECTORS FEE OF 8%. YOUR COOPERATION IS GREATLY APPRECIATED.

Description: LAND & DWELLING

TAX BILL

Location: 550 VT ROUTE 8

DION DEBORAH M.

PAVLOVIC, ANGELA R. ( ET AL)

P O BOX 63

READSBORO VT 05350

HOUSESITE TAX INFORMATION

SPAN # 513-161-10646 SCL CODE: 161

95.00 TOTAL PARCEL ACRES HOUSESITE VALUE

250,100 HOUSESITE EDUCATION TAX 3,310.57

HOUSESITE MUNICIPAL TAX 2,574.03

HOUSESITE TOTAL TAX 5,884.60 FOR INCOME TAX PURPOSES

ASSESSED	VALUE	HOMESTEAD	
REAL	363 <b>,</b> 500	363,500	
EXEMPTION			
LAND USE	91,800	- <u> </u>	
TOTAL TAXABLE VALUE	271,700	271,700	
GRAND LIST VALUES	2,717.00	2,717.00	
(80077878			TOUGHT ON MALITIC

	N TAXES	UCATION	EDU					ŒS	ľAX	IPAL I	MUNICI	· · · · · · · · · · · · · · · · · · ·
ST = TAXES	x GRAND LIST =	RATE	TAX 1	NAME	X RATE	TAXES	 LIST =	GRAND	x	RATE	TAX 1	TAX RATE NAME
00= 3,596.49	x2,717.00=	1.3237	N 1	EDUCATION	MESTEAD	2,768.32 27.99	17.00= 17.00=			1.0189 0.0103		Municipal Local Agreement
			e side for e clculation in									
3,596.49	CATION TAX	EDUC	TOTAL	ents	Payme	•						
	TE PAYMENT TT TAX DUE			10/2023	09/	•						
Y	AX SUMMARY	11/2		10/2023	12/	-						
cation	pal + Educat	ınicip	Mu									
6,392.80	L TAX	TOTA		10/2024	03/	2,796.31	 	IPAL T	ITC	T MITN	יייחייי	
	YMENT	ATE PA	TOTAL STA	110/0004	0.5.7	2,750.01					MUNICIPAL	
	X DUE	NET TA	TOTAL N	10/2024	05/						MUNICIP	

#### DETACH THE STUBS BELOW AND RETURN WITH YOUR PAYMENT

#### TOWN OF READSBORO TAX YEAR 023-2024

<b>1ST</b>	PAYMENT	DUE
09/1	10/2023	
(	OWNER NAM	Œ
DION DEB	ORAH M.	
	PARCEL II	)
T03X410.		
AMOUNT		
DUE		
AMOUNT	1	550.45
PAID	±,	550.45
Bal		
Due		

#### TOWN OF READSBORO **TAX YEAR** 023-2024

2ND PAYMENT DUE 12/10/2023 OWNER NAME DION DEBORAH M. PARCEL ID T03X410. AMOUNT DUE AMOUNT 1,550.45 PAID Bal

#### TOWN OF READSBORO **TAX YEAR**023-2024

3RD PAYMENT DUE 03/10/2024 OWNER NAME DION DEBORAH M. PARCEL ID T03X410. AMOUNT DUE AMOUNT 1,550.45 PAID Bal Due

### TOWN OF READSBORO **TAX YEAR** 2023-2024

<b>4</b> TH	I PAYMENT DUE
05,	/10/2024
C	WNER NAME
DION DEB	ORAH M.
	PARCEL ID
T03X410.	•
AMOUNT	
DUE	
AMOUNT	1,550.45
PAID	1,550.45
Bal	
Due	





Due





## TOWN OF READSBORO

#### PO BOX 187

### READSBORO VT 05350 clerk@readsborovt.org (802) 423-5405

Turn over to the new owner if you have sold this property.

BILL DATE | TAX YEAR PARCEL ID T07X100. 07/18/2023 2023-2024

TAXES UNPAID AFTER THE DUE DATE ARE DELINQUENT. MAXIMUM INTEREST AS ALLOWED BY LAW WILL BE CHARGED IN ADDITION TO A COLLECTORS FEE OF 8%. YOUR COOPERATION IS GREATLY APPRECIATED.

Description: LAND & DWELLING

TAX BILL

Location: 397 ROSS RD

DION ROBERT & DENISE

397 ROSS RD

READSBORO VT 05350

HOUSESITE TAX INFORMATION

SPAN # 513-161-10243 SCL CODE: 161

15.00 TOTAL PARCEL ACRES

HOUSESITE VALUE 159,200

HOUSESITE EDUCATION TAX 2,107.33 HOUSESITE MUNICIPAL TAX 1,638.49

HOUSESITE TOTAL TAX 3,745.82

FOR INCOME TAX PURPOSES

ASSESSED VALUE				HOMESTE	AD.		
REAL		179,300		179,300			
TOTAL TAXABLE	VALUE	179,300		179,300			
GRAND LIST	VALUES	1,793.00		1,793.00			
	MUNICIPAL TA		ma.:::::::			CATION TAXES	
TAX RATE NAME  Municipal  Local Agreement	1.0189 0.0103	x1,793.00= x1,793.00= x1,793.00=	1,826.86 18.47		TAX F	.3237 x1,793.00	
				Payments	TOTAL	EDUCATION TAX	2,373.39
				1 09/10/2023		STATE PAYMENT ON NET TAX DUE	
				2 12/10/2023	Mu	TAX SUMMARY	ation
M	TOTAL MUNICUNICIPAL STAT		1,845.33	3 03/10/2024 4 05/10/2024		TOTAL TAX FE PAYMENT	4,218.72
	MUNICIPAL NE	TAX DUE		03/10/2021		ET TAX DUE	

#### TOWN OF READSBORO **TAX YEAR** 023-2024

$\overline{}$					
1ST_	PAYMENT DUE				
09/2	10/2023				
(	OWNER NAME				
DION ROB	ERT & DENISE				
:	PARCEL ID				
r07x100.					
AMOUNT					
DUE					
TUUOMA	0.00				
PAID	0.00				
Bal					
Due					

## TOWN OF READSBORO

TAX YEAR 023-2024

2NE	PAYMENT DUE
12/	10/2023
	OWNER NAME
DION RO	DBERT & DENISE
	PARCEL ID
T07X100	).
AMOUNT	
DUE	
TRUOMA	0.00
PAID	
Bal	
Due	

#### TOWN OF READSBORO TAX YEAR023-2024

3RD PAYMENT DUE 03/10/2024 OWNER NAME DION ROBERT & DENISE PARCEL ID T07X100. AMOUNT DUE AMOUNT 0.00 PAID Bal

#### TOWN OF READSBORO **TAX YEAR** 2023-2024

4TH PAYMENT DUE

05/10/2024 OWNER NAME DION ROBERT & DENISE PARCEL ID T07X100. AMOUNT DUE AMOUNT 0.00 PAID Bal







Due



Due

## TOWN OF READSBORO

### PO BOX 187

### READSBORO VT 05350 clerk@readsborovt.org (802) 423-5405

Turn over to the new owner if you have sold this property.

PARCEL ID BILL DATE TAX YEAR T03X070. 07/18/2023 2023-2024

TAXES UNPAID AFTER THE DUE DATE ARE DELINQUENT. MAXIMUM INTEREST AS ALLOWED BY LAW WILL BE CHARGED IN ADDITION TO A COLLECTORS FEE OF 8%. YOUR COOPERATION IS GREATLY APPRECIATED.

Description: LAND & DWELLING Location: 110 VT ROUTE 8

TAX BILL

DIPASQUALI KIM MARIE PO BOX 304 READSBORO VT 05350-0304

MUNICIPAL STATE PAYMENT

MUNICIPAL NET TAX DUE

HOUSESITE TAX INFORMATION SCL CODE: 161 SPAN # 513-161-10244

0.61 TOTAL PARCEL ACRES HOUSESITE VALUE 93,500 HOUSESITE EDUCATION TAX 1,237.66 HOUSESITE MUNICIPAL TAX 962.30 HOUSESITE TOTAL TAX 2,199.96

FOR INCOME TAX PURPOSES

	ASSESSED VA	LUE		HOMESTEA	D N	ONHOMESTEAD	
REAL		108,800		93,500		15,300	
TOTAL TAXABLE	VALUE	108,800		93,500		15,300	
GRAND LIST V	ZAT.IIES	1,088.00		935.00		153.00	
TAX RATE NAME	MUNICIPAL TAX RATE	AXES x GRAND LIST =	TAXES	TAX RATE NAME	EDUCATION T TAX RATE ×	AXES GRAND LIST =	TAXES
Municipal Local Agreement	1.0189 0.0103	x1,088.00= x1,088.00=		HOMESTEAD EDUCATION NONHOMESTEAD EDUCA		x935.00= x153.00=	1,237.66
					se side for education alculation information		
				Payments	TOTAL EDUCAT	ION TAX	1,457.84
				1 09/10/2023	EDUCATION STATE EDUCATION NET		
				2 12/10/2023	TAX	SUMMARY	
			1 110 77	3 03/10/2024	Municipa. TOTAL	l + Educatio	on 2,577.60
1	TOTAL MUNI	CIPAL TAX	1,119.76				,

#### DETACH THE STUBS BELOW AND RETURN WITH YOUR PAYMENT

#### TOWN OF READSBORO **TAX YEAR** 023-2024

$\overline{}$				
1ST	PAYMENT DUE			
09/1	10/2023			
	OWNER NAME			
DIPASQUA	LI KIM MARIE			
	PARCEL ID			
T03X070.				
AMOUNT				
DUE				
TUOMA	0.00			
PAID	0.00			
Bal				
Due				

TOWN OF READSBORO TAX YEAR 023-2024

2NE	PAYMENT DUE
12/	10/2023
	OWNER NAME
DIPASQU	JALI KIM MARIE
	PARCEL ID
T03X070	).
AMOUNT	
DUE	
TRUOMA	0.00
PAID	
Bal	
Due	

TOWN OF READSBORO TAX YEAR023-2024

05/10/2024

TOTAL STATE PAYMENT

TOTAL NET TAX DUE

3RI	PAYMENT DUE
03,	/10/2024
	OWNER NAME
DIPASQU	ALI KIM MARIE
	PARCEL ID
T03X07	0.
AMOUNT	
DUE	
AMOUNT	0.00
PAID	0.00
Bal	
Due	

<b>4</b> TH	PAYMENT	DUE			
05/10/2024					
C	WNER NAM	€			
DIPASQUA	LI KIM MARI	E			
	PARCEL II	)			
T03X070.	•				
AMOUNT					
DUE					
TUUOMA		0.00			
PAID		0.00			
Bal					
Due					









## TOWN OF READSBORO

### PO BOX 187

### READSBORO VT 05350 clerk@readsborovt.org (802) 423-5405

Turn over to the new owner if you have sold this property.

629.86

 PARCEL ID
 BILL DATE
 TAX YEAR

 VLMR077.
 07/18/2023
 2023-2024

TAXES UNPAID AFTER THE DUE DATE ARE DELINQUENT. MAXIMUM INTEREST AS ALLOWED BY LAW WILL BE CHARGED IN ADDITION TO A COLLECTORS FEE OF 8%. YOUR COOPERATION IS GREATLY APPRECIATED.

HOUSESITE MUNICIPAL TAX

Description: LAND & DWELLING

TAX BILL

Location: 92 LEMAIRE DR

DIX LARRY PO BOX 466

JACKSONVILLE VT 05342

HOUSESITE TAX INFORMATION

SPAN # 513-161-10055 SCL CODE: 161

TOTAL PARCEL ACRES 0.23 HOUSESITE VALUE 61,200

HOUSESITE EDUCATION TAX 810.10

HOUSESITE TOTAL TAX 1,439.96

FOR INCOME TAX PURPOSES

ASSESSED VALUE					HOMESTEA	D			
REAL		61,200		(	61,200				
TOTAL TAXABLE	VALUE	61,200		(	61,200				
GRAND LIST	VALUES	612.00		(	612.00				
TAX RATE NAME	MUNICIPAL TAXE TAX RATE x	S GRAND LIST =	TAXES	TAX R	ATE NAME		EDUCATION TAX RATE	N TAXES x GRAND L	IST = TAXES
Municipal 1.0189 Local Agreement 0.0103	x612.00= x612.00=	623.56 6.30	HOMEST	EAD EDUCATIO	N	1.3237	x612	.00= 810.1	
					See rever tax rate c		for educat on informa		
				P	ayments	_ TC	TAL EDU	CATION TAX	810.1
				1	09/10/2023			TE PAYMENT ET TAX DUE	
				2	12/10/2023			AX SUMMAN	
	TOTAL MUNICI		629.86	3	03/10/2024	шоша т	TOT	AL TAX	1,439.9
М	UNICIPAL STATE MUNICIPAL NET			4	05/10/2024		STATE P		

#### DETACH THE STUBS BELOW AND RETURN WITH YOUR PAYMENT

## TOWN OF READSBORO TAX YEAR 023-2024

1ST	PAYMENT DUE			
09/10/2023				
(	OWNER NAME			
DIX LARR	Y			
	PARCEL ID			
VLMR077.				
AMOUNT				
DUE				
TUNOMA	0.00			
PAID	0.00			
Bal				
Due				

## TOWN OF READSBORO

TAX YEAR 023-2024

2ND	PAYMENT DUE		
12/	10/2023		
	OWNER NAME		
DIX LAF	RRY		
	PARCEL ID		
VLMR077.			
AMOUNT			
DUE			
TRUOMA	0.00		
PAID	0.00		
Bal			
Due			

## TOWN OF READSBORO TAX YEAR023-2024

3RI	PAYMENT DUE				
03/10/2024					
	OWNER NAME				
DIX LAR	RY				
	PARCEL ID				
VLMR07	VLMR077.				
AMOUNT					
DUE					
AMOUNT	0.00				
PAID	0.00				
Bal					
Due					

4TH	PAYMENT	DUE
05,	/10/2024	
C	WNER NAM	C
DIX LARR	Y	
	PARCEL II	)
VLMR077.	,	
AMOUNT		
DUE		
AMOUNT		0.00
PAID		0.00
Bal		
Due		









## TOWN OF READSBORO

### PO BOX 187

## READSBORO VT 05350 clerk@readsborovt.org (802) 423-5405

Turn over to the new owner if you have sold this property.

BILL DATE | TAX YEAR PARCEL ID T01X670. 07/18/2023 2023-2024

TAXES UNPAID AFTER THE DUE DATE ARE DELINQUENT. MAXIMUM INTEREST AS ALLOWED BY LAW WILL BE CHARGED IN ADDITION TO A COLLECTORS FEE OF 8%. YOUR COOPERATION IS GREATLY APPRECIATED.

Description: LAND & DWELLING Location: 4737 VT ROUTE 100

TAX BILL

DIX, RYAN ARNOLD, SAMANTHA 4737 VT. ROUTE 100 READSBORO VT 05350

HOUSESITE TAX INFORMATION SPAN # 513-161-10306 SCL CODE: 161 1.00 TOTAL PARCEL ACRES HOUSESITE VALUE 214,800 HOUSESITE EDUCATION TAX 2,843.31 HOUSESITE MUNICIPAL TAX 2,210.69 HOUSESITE TOTAL TAX 5,054.00

FOR INCOME TAX PURPOSES

ASSESSED VALUE				HOMESTEA	AD .	
REAL		214,800		214,800		
TOTAL TAXABLE	VALUE	214,800		214,800		
GRAND LIST V	ALUES	2,148.00		2,148.00		
TAX RATE NAME	MUNICIPAL TAX TAX RATE >	KES GRAND LIST =	TAXES	TAX RATE NAME	EDUCATION TAXES  TAX RATE ** GRAND LIST = T.	AXES
Municipal Local Agreement	1.0189 0.0103	x2,148.00= x2,148.00=	2,188.57 22.12	See rever	rse side for education	43.31
				Payments 1 09/10/2023	TOTAL EDUCATION TAX 2,84  EDUCATION STATE PAYMENT  EDUCATION NET TAX DUE	43.31
				2 12/10/2023	TAX SUMMARY Municipal + Education	
	TOTAL MUNIC NICIPAL STATE MUNICIPAL NET	PAYMENT	2,210.69	3 03/10/2024 4 05/10/2024	TOTAL TAX 5,05  TOTAL STATE PAYMENT  TOTAL NET TAX DUE	4.00

#### TOWN OF READSBORO TAX YEAR 023-2024

1ST PAYMENT DUE					
09/1	10/2023				
	OWNER NAME				
DIX, RYA	N				
	PARCEL ID				
T01X670.					
10111070					
AMOUNT					
DUE					
TOUNA	0.00				
PAID	0.00				
Bal					
Due					

#### TOWN OF READSBORO **TAX YEAR** 023-2024

2NE	PAYMENT DUE				
12/	12/10/2023				
	OWNER NAME				
DIX, R	YAN				
	PARCEL ID				
T01X670	).				
AMOUNT					
DUE					
TOUNT	0.00				
PAID	0.00				

#### TOWN OF READSBORO **TAX YEAR**023-2024

3RI	PAYMENT DUE				
03.	03/10/2024				
	OWNER NAME				
DIX, RY	AN				
	PARCEL ID				
T01X67	0.				
AMOUNT					
DUE					
AMOUNT	0.00				
PAID	0.00				
Bal					
Due					

### TOWN OF READSBORO **TAX YEAR** 2023-2024

<b>4</b> TH	PAYMENT DUE			
05/10/2024				
C	WNER NAME			
DIX, RYA	N			
	PARCEL ID			
T01X670.	T01X670.			
TRUOMA				
DUE				
TUUOMA	0.00			
PAID	0.00			
Bal				
Due				





Bal Due







## TOWN OF READSBORO

## PO BOX 187

## READSBORO VT 05350 clerk@readsborovt.org (802) 423-5405

Turn over to the new owner if you have sold this property.

PARCEL ID BILL DATE TAX YEAR VMAN111. 07/18/2023 2023-2024

TAXES UNPAID AFTER THE DUE DATE ARE DELINQUENT. MAXIMUM INTEREST AS ALLOWED BY LAW WILL BE CHARGED IN ADDITION TO A COLLECTORS FEE OF 8%. YOUR COOPERATION IS GREATLY APPRECIATED.

Description: LAND & GARAGE Location: 6749 MAIN ST

TAX BILL

DN MACK PO BOX 294

READSBORO VT 05350

SPAN # 513-161-10481 SCL CODE: 161 TOTAL PARCEL ACRES 2.50

FOR INCOME TAX PURPOSES

ASSESSED V	/ALUE	NONHOMESTEAD
REAL	151,500	151,500
TOTAL TAXABLE VALUE	151,500	151,500
GRAND LIST VALUES	1,515.00	1,515.00
MUNICIPAL	TAXES	EDUCATION TAXES

MUNICIPAL TAXES					EDUCATION TAXES							
TAX RATE NAME	TAX RATE	x GRAND	LIST =	TAXES	TAX	RATE	NAME		RATE		ND LIST	= TAXES
Municipal Local Agreement	1.0189 0.0103		15.00= 15.00=	1,543.64 15.60		OMESTE	AD EDU	JCATION	1.4391	х	1,515.00	= 2,180.2
								verse side for e calculation :				
						Payme	nts	TOTA	L EDUC	ATION	TAX	2,180.2
					1	09/	10/202	EDUCATION EDUCAT				
					2	12/	10/202	:3	ίζ	AX SU	MMARY	
					2	02/	10/000		unici	pal +	Educa	tion
	TOTAL MUNI	CIPAL T	AX	1,559.24	3	03/	10/202	:4	TOTA	L TAX		3,739.48
MU	NICIPAL STAT	E PAYME	NT		4	05/	10/202	TOTAL ST	ATE PA	YMENT	ı	
	MUNICIPAL NE	TAX D	UE				.,	TOTAL	NET TA	X DUE		

#### DETACH THE STUBS BELOW AND RETURN WITH YOUR PAYMENT

#### TOWN OF READSBORO **TAX YEAR** 023-2024

1ST	PAYMENT	DUE					
09/10/2023							
(	OWNER NAM	ΙE					
DN MACK							
:	PARCEL II	<u> </u>					
VMAN111.							
AMOUNT							
DUE							
AMOUNT		0.00					
PAID		0.00					
Bal							
Due							

#### TOWN OF READSBORO **TAX YEAR** 023-2024

2NE	PAYMENT DUE						
12/10/2023							
	OWNER NAME						
DN MACE	ζ						
	PARCEL ID						
VMAN11	VMAN111.						
AMOUNT							
DUE							
TRUOMA	0.00						
PAID							
Bal							
Due							

#### TOWN OF READSBORO TAX YEAR023-2024

PAYMENT DUE							
03/10/2024							
OWNER NAME							
PARCEL ID							
VMAN111.							
0.00							
0.00							

VMAN111.					
0					
U					









## TOWN OF READSBORO

## PO BOX 187

## READSBORO VT 05350 clerk@readsborovt.org (802) 423-5405

Turn over to the new owner if you have sold this property.

PARCEL ID	BILL DATE	TAX YEAR
ALPS020.219	07/18/2023	2023-2024

TAXES UNPAID AFTER THE DUE DATE ARE DELINQUENT. MAXIMUM INTEREST AS ALLOWED BY LAW WILL BE CHARGED IN ADDITION TO A COLLECTORS FEE OF 8%. YOUR COOPERATION IS GREATLY APPRECIATED.

Description: LAND

Location: BACHESRAND CIR

TAX BILL

DOBSON CHARLES JR 138 O'DONNELL RD NEW BRITAIN CT 06053 SPAN # 513-161-10246 SCL CODE: 161 TOTAL PARCEL ACRES 1.00

FOR INCOME TAX PURPOSES

		TON THEORIE THE TONGODED
ASSESSED '	VALUE	NONHOMESTEAD
REAL	12,000	12,000
TOTAL TAXABLE VALUE	12,000	12,000
GRAND LIST VALUES	120.00	120.00

	VIIIVITATE III	VEC						TEV	TICAMITO	T MAVE	5	$\longrightarrow$
MUNICIPAL TAXES						EDUCATION TAXES TAX RATE NAME TAX RATE × GRAND LIS				)		
TAX RATE NAME	TAX RATE	x GRAND	LIST =	TAXES	TAX	RATE	NAME	TAX	RATE	x GRA	ND LIST =	TAXES
Municipal	1.0189	x12	20.00=	122.23								
Local Agreement	0.0103	x1:	20.00=	1.24	NONHO	OMESTE	AD EDU	JCATION	1.4391		x120.00=	172.69
								verse side for e calculation :				
						Payme	nts	TOTA	L EDUC	ATION	TAX	172.69
					1	_	10/202	EDUCATIO	N STAT	E PAY	MENT	
					_	037	10,202	-	ION NE	T TAX	DUE	
					2	12/	10/202	:3	11.	AX SU	MMARY	
											· Education	
					3	03/	10/202	2.4	TOTA	L TAX		296.16
	TOTAL MUNI	CIPAL T	AX	123.47				TOTAL CE				
M	UNICIPAL STAT	E PAYME	NT		4	05/	10/202	TOTAL ST	ATE PA	IMENT		
	MUNICIPAL NE	T TAX D	UE					TOTAL	NET TA	X DUE	1	

#### DETACH THE STUBS BELOW AND RETURN WITH YOUR PAYMENT

#### TOWN OF READSBORO **TAX YEAR** 023-2024

100	PAYMENT	DITE						
131	PAIMENI	DOE						
09/10/2023								
(	OWNER NAM	Æ						
DOBSON C	HARLES JR							
PARCEL ID								
ALPS020.219								
AMOUNT								
DUE								
AMOUNT		0.00						
PAID		0.00						
Bal								
Due								

#### TOWN OF READSBORO TAX YEAR 023-2024

2NE	PAYMENT DUE							
12/	12/10/2023							
	OWNER NAME							
DOBSON	CHARLES JR							
	PARCEL ID							
ALPS020	ALPS020.219							
AMOUNT								
DUE								
AMOUNT	0.00							
PAID	0.00							
Bal								
Due								

#### TOWN OF READSBORO **TAX YEAR**023-2024

3RI	D PAYMENT DUE						
03/10/2024							
OWNER NAME							
DOBSON	CHARLES JR						
	PARCEL ID						
ALPS02	ALPS020.219						
AMOUNT							
DUE							
AMOUNT	0.00						
PAID	0.00						
Bal							
Due							

<b>4</b> TH	PAYMENT	DUE					
05/10/2024							
C	WNER NAM	2					
DOBSON C	HARLES JR						
	PARCEL II	)					
ALPS020.	.219						
AMOUNT							
DUE							
AMOUNT		0.00					
PAID		0.00					
Bal							
Due							









## TOWN OF READSBORO

### PO BOX 187

### READSBORO VT 05350 clerk@readsborovt.org (802) 423-5405

Turn over to the new owner if you have sold this property.

2,343.49

PARCEL ID BILL DATE TAX YEAR T23X070. 07/18/2023 2023-2024

TAXES UNPAID AFTER THE DUE DATE ARE DELINQUENT. MAXIMUM INTEREST AS ALLOWED BY LAW WILL BE CHARGED IN ADDITION TO A COLLECTORS FEE OF 8%. YOUR COOPERATION IS GREATLY APPRECIATED.

Description: LAND & DWELLING Location: 465 EAST MAIN ST

TAX BILL

DOHERTY SIMON 465 EAST MAIN ST READSBORO VT 05350

HOUSESITE TAX INFORMATION SPAN # 513-161-10253 SCL CODE: 161 TOTAL PARCEL ACRES 24.85 HOUSESITE VALUE 99,600 HOUSESITE EDUCATION TAX 1,318.41 HOUSESITE MUNICIPAL TAX 1,025.08 HOUSESITE TOTAL TAX

FOR INCOME TAX PURPOSES

	ASSESSED VAL	UE		HOMESTEA	D .	
REAL		131,800		131,800		
TOTAL TAXABLE	VALUE	131,800		131,800		
GRAND LIST	VALUES	1,318.00		1,318.00		
TAX RATE NAME	MUNICIPAL TAX TAX RATE 2	KES GRAND LIST =	TAXES	TAX RATE NAME	EDUCATION TAXES  TAX RATE x GRAND LIST =	TAXES
Municipal Local Agreement	1.0189 0.0103	x1,318.00= x1,318.00=	1,342.90 13.58	HOMESTEAD EDUCATIO	DN 1.3237 x1,318.00=	1,744.64
					se side for education calculation information.	
				Payments	TOTAL EDUCATION TAX	1,744.64
				1 09/10/2023	EDUCATION STATE PAYMENT EDUCATION NET TAX DUE	
				2 12/10/2023	TAX SUMMARY Municipal + Education	
	TOTAL MUNIC	CIPAL TAX	1,356.48	3 03/10/2024	TOTAL TAX	3,101.12
м	JNICIPAL STATE MUNICIPAL NET			4 05/10/2024	TOTAL STATE PAYMENT TOTAL NET TAX DUE	
	200	ACU MUR CMURC I	DELOIL AND	DEMILIPAL MEMIL VOI		

#### TOWN OF READSBORO **TAX YEAR** 023-2024

1ST	PAYMENT	DUE				
09/	10/2023					
OWNER NAME						
OOHERTY	SIMON					
	PARCEL II	)				
г23Х070.						
AMOUNT						
DUE						
THUOMA		0.00				
PAID		0.00				
Bal						
Due						

## TOWN OF READSBORO

**TAX YEAR** 023-2024

2ND	PAYMENT DUE					
12/10/2023						
OWNER NAME						
DOHERTY SIMON						
	PARCEL ID					
T23X070	).					
AMOUNT						
DUE						
TRUDOMA	0.00					
PAID						
Bal						
Due						

#### TOWN OF READSBORO **TAX YEAR**023-2024

3RI	PAYMENT DUE				
03/10/2024					
	OWNER NAME				
DOHERTY	SIMON				
	PARCEL ID				
T23X07	0.				
AMOUNT					
DUE					
AMOUNT	0.00				
PAID	0.00				
Bal					
Due					

<b>4</b> TH	I PAYMENT	DUE `				
05/10/2024						
C	WNER NAM	Œ				
DOHERTY	SIMON					
	PARCEL I	D				
T23X070	5					
TRUOMA						
DUE						
THUUMA		0.00				
PAID		0.00				
Bal						
Due						









## TOWN OF READSBORO

### PO BOX 187

### READSBORO VT 05350 clerk@readsborovt.org (802) 423-5405

Turn over to the new owner if you have sold this property.

 PARCEL ID
 BILL DATE
 TAX YEAR

 T11X625.
 07/18/2023
 2023-2024

TAXES UNPAID AFTER THE DUE DATE ARE DELINQUENT. MAXIMUM INTEREST AS ALLOWED BY LAW WILL BE CHARGED IN ADDITION TO A COLLECTORS FEE OF 8%. YOUR COOPERATION IS GREATLY APPRECIATED.

Description: LAND

Location: BOSLEY HILL RD

TAX BILL

DOOLITTLE GAIL V., TRUSTEE DOOLITTLE RUSSELL J., TRUSTEE

172 HODGES HILL ROAD TORRINGTON CT 06790

 SPAN # 513-161-10736
 SCL CODE: 161

 TOTAL PARCEL ACRES
 10.00

FOR INCOME TAX PURPOSES

ASSESSED VA	LUE	NONHOMESTEAD
REAL	40,000	40,000
TOTAL TAXABLE VALUE	40,000	40,000
GRAND LIST VALUES	400.00	400.00

<u> </u>	MUNICIPAL T	AXES							EDUC	TION	TAXE	S	
TAX RATE NAME	TAX RATE	x GRAND	LIST =	TAXES	TAX R	ATE N	AME	T	'AX RA	TE	x GRA	ND LIST =	TAXES
Municipal Local Agreement	1.0189 0.0103		00.00=	407.56 4.12	NONHOM	ESTEAD	EDUC <i>I</i>	ATION	1.4	1391		x400.00=	575.64
								se side f calculatio					
					Pa	yment	s	TO	TAL E	EDUC	ATION	TAX	575.64
					1	09/10		EDUCAT	ION S	STAT	E PAY	MENT	
								EDUC	ATION	NE'	TAX	DUE	
					2	12/10	/2023			ı v	X SU	JMMARY	
									Mun:	icip	al +	- Educatio	n
					3	03/10	/2024				L TAX		987.32
	TOTAL MUNI			411.68				TOTAL	статі	. PA	VMENT	,	
M	UNICIPAL STAT				4	05/10	/2024						
	MUNICIPAL NE	T TAX D	UE					TOTA	L NE	r TA	X DUE		

#### DETACH THE STUBS BELOW AND RETURN WITH YOUR PAYMENT

## TOWN OF READSBORO TAX YEAR 023-2024

1ST PAYMENT DUE						
09/10/2023						
(	WNER NA	ME				
DOOLITTL	E GAIL V	·,				
:	PARCEL I	D				
T11X625.						
AMOUNT						
DUE						
TUNOMA		0.00				
PAID						
Bal						
Due						

## TOWN OF READSBORO TAX YEAR 023-2024

2ND	PA	YME	1T	DUE			
12/	12/10/2023						
	OWN	ER N	IAM	Œ			
DOOLIT	LE	GAI	L	7 <b>.,</b>			
	PAI	RCEL	I	D			
T11X625.							
AMOUNT							
DUE							
AMOUNT				0.00			
PAID							
Bal							
Due							

## TOWN OF READSBORO TAX YEAR023-2024

3RI	PAYMENT DUE					
03/10/2024						
	OWNER NAME					
DOOLITT	DOOLITTLE GAIL V.,					
	PARCEL ID					
T11X62	5.					
AMOUNT						
DUE						
AMOUNT	0.00					
PAID	0.00					
Bal						
Due						

<b>4</b> TH	P	MYA	ENT	DÜ	JΕ	
05/10/2024						
C	NWC	ER :	NAM	E		
DOOLITTL	E	GAI	L V	٠,		
	PA	RCE:	LI	D		
T11X625						
AMOUNT						
DUE						
AMOUNT				0	.00	
PAID				0	.00	
Bal						
Due						











## TOWN OF READSBORO

### PO BOX 187

### READSBORO VT 05350 clerk@readsborovt.org (802) 423-5405

Turn over to the new owner if you have sold this property.

PARCEL ID BILL DATE TAX YEAR T16X725. 07/18/2023 2023-2024

TAXES UNPAID AFTER THE DUE DATE ARE DELINQUENT. MAXIMUM INTEREST AS ALLOWED BY LAW WILL BE CHARGED IN ADDITION TO A COLLECTORS FEE OF 8%. YOUR COOPERATION IS GREATLY APPRECIATED.

Description: LAND

Location: SHIPPEE HILL RD

TAX BILL

DORVAL NEIL A

531 DANIEL SHAYS HIGHWAY NEW SALEM MA 01355

SPAN # 513-161-10655 SCL CODE: 161 TOTAL PARCEL ACRES 8.51

FOR INCOME TAX PURPOSES

ASSESSED VA	LUE	NONHOMESTEAD
REAL	37,000	37,000
TOTAL TAXABLE VALUE	37,000	37,000
GRAND LIST VALUES	370.00	370.00
MINITOTRAT M	N V TC	EDITORATION TRAVES

$\succeq$	MUNICIPAL TZ	VEC						T	DUCATIO	NT TO VE	-	$\longrightarrow$
TAX RATE NAME	TAX RATE	x GRAND	LIST =	TAXES	TAX	RATE	NAME		X RATE		ND LIST =	TAXES
Municipal Local Agreement	1.0189 0.0103		70.00= 70.00=	376.96 3.81		OMESTE	AD EDU	JCATION	1.4391		x370.00=	532.47
								erse side for calculation				
						Payme	nts	TOTA	AL EDUC	CATION	TAX	532.47
					1	09/	10/202		ON STAT			
					2	12/	10/202	:3	11	AX SU	MMARY	
					3	03/	10/202			pal + L TAX	- Education	913.24
	TOTAL MUNI			380.77				TOTAL S				913.24
M	UNICIPAL STAT MUNICIPAL NE				4	05/	10/202	4	NET T			

#### DETACH THE STUBS BELOW AND RETURN WITH YOUR PAYMENT

#### TOWN OF READSBORO **TAX YEAR** 023-2024

1ST	PAYMENT	DUE		
09/1	10/2023			
(	OWNER NAM	Œ		
DORVAL NEIL A				
PARCEL ID				
T16X725.				
AMOUNT				
DUE				
TUNOMA		0.00		
PAID		0.00		
Bal		_		
Due				

#### TOWN OF READSBORO TAX YEAR 023-2024

2NE	PAYMENT DUE				
12/	12/10/2023				
	OWNER NAME				
DORVAL	NEIL A				
PARCEL ID					
T16X725.					
AMOUNT					
DUE					
AMOUNT	0.00				
PAID					
Bal					
Due					

#### TOWN OF READSBORO **TAX YEAR**023-2024

3RI	PAYMENT DUE			
03,	03/10/2024			
	OWNER NAME			
DORVAL	NEIL A			
	PARCEL ID			
T16X725.				
AMOUNT				
DUE				
AMOUNT	0.00			
PAID	0.00			
Bal				
Due				

<b>4</b> TH	PAYMENT	DUE `		
05,	05/10/2024			
C	WNER NAM	Œ		
DORVAL N	EIL A			
	PARCEL I	D		
T16X725.				
TRUOMA				
DUE				
AMOUNT		0.00		
PAID		0.00		
Bal		•		
Due				











## TOWN OF READSBORO

## PO BOX 187

### READSBORO VT 05350 clerk@readsborovt.org (802) 423-5405

Turn over to the new owner if you have sold this property.

PARCEL ID BILL DATE TAX YEAR VEMN500. 07/18/2023 2023-2024

TAXES UNPAID AFTER THE DUE DATE ARE DELINQUENT. MAXIMUM INTEREST AS ALLOWED BY LAW WILL BE CHARGED IN ADDITION TO A COLLECTORS FEE OF 8%. YOUR COOPERATION IS GREATLY APPRECIATED.

Description: LAND & DWELLING Location: 56 EAST MAIN ST

TAX BILL

DRAKE LEONARD DRAKE TINA PO BOX 292

READSBORO VT 05350

SPAN # 513-161-10705 SCL CODE: 161 TOTAL PARCEL ACRES 0.10

FOR INCOME TAX PURPOSES

ASSESSED VA	LUE		NONHOMESTEAD
REAL	48,200		48,200
TOTAL TAXABLE VALUE	48,200		48,200
GRAND LIST VALUES	482.00		482.00
MUNICIPAL TA	AXES	EDUCATION	TAXES

( GRAND LIST	VALUES	102.00				)
	MUNICIPAL TA	XES			EDUCATION TAXES	
TAX RATE NAME	TAX RATE	x GRAND LIST =	TAXES	TAX RATE NAME	TAX RATE x GRAND L1	ST = TAXES
Municipal	1.0189	x482.00=	491.11			
Local Agreement	0.0103	x482.00=	4.96	NONHOMESTEAD EDUCA	TION 1.4391 x482	.00= 693.65
					se side for education alculation information.	
				Payments	TOTAL EDUCATION TAX	693.65
				1 09/10/2023	EDUCATION STATE PAYMENT	
					EDUCATION NET TAX DUE	
				2 12/10/2023	TAX SUMMAR	XY
					Municipal + Edu	cation
				3 03/10/2024	TOTAL TAX	1,189.72
	TOTAL MUNIC		496.07		TOTAL STATE PAYMENT	,
M	MUNICIPAL STAT	E PAYMENT		4 05/10/2024	TOTAL STATE PAIMENT	
	MUNICIPAL NET	TAX DUE			TOTAL NET TAX DUE	
				ſ	1	,

#### DETACH THE STUBS BELOW AND RETURN WITH YOUR PAYMENT

#### TOWN OF READSBORO **TAX YEAR** 023-2024

1ST	PAYMENT	DUE			
09/1	10/2023				
	OWNER NAM	Œ			
DRAKE LE	DRAKE LEONARD				
PARCEL ID					
VEMN500.					
AMOUNT					
DUE					
TOUOMA		0.00			
PAID					
Bal					
Due		,			

### TOWN OF READSBORO **TAX YEAR** 023-2024

2NE	PAYMENT DUE		
12/	10/2023		
	OWNER NAME		
DRAKE 1	LEONARD		
PARCEL ID			
VEMN500.			
AMOUNT			
DUE			
AMOUNT	0.00		
PAID	0.00		
Bal			
Due			

#### TOWN OF READSBORO TAX YEAR023-2024

3KI	D PAYMENT DUE				
03/10/2024					
	OWNER NAME				
DRAKE L	EONARD				
	PARCEL ID				
VEMN50	VEMN500.				
AMOUNT					
DUE					
AMOUNT	0.00				
PAID	0.00				
Bal					
Due					

4TH	PAYMENT	DUE '			
05	05/10/2024				
	WNER NAM	E			
DRAKE LE	ONARD				
	PARCEL I	D			
VEMN500	VEMN500.				
AMOUNT					
DUE					
AMOUNT		0.00			
PAID		0.00			
Bal					
Due					











## TOWN OF READSBORO

### PO BOX 187

## READSBORO VT 05350 clerk@readsborovt.org (802) 423-5405

Turn over to the new owner if you have sold this property.

PARCEL ID	BILL DATE	TAX YEAR
T11X600.	07/18/2023	2023-2024

TAXES UNPAID AFTER THE DUE DATE ARE DELINQUENT. MAXIMUM INTEREST AS ALLOWED BY LAW WILL BE CHARGED IN ADDITION TO A COLLECTORS FEE OF 8%. YOUR COOPERATION IS GREATLY APPRECIATED.

Description: LAND

Location: 1608 BOSLEY HILL RD

TAX BILL

DUBREUIL ADRIEN 18 STEPHEN STREET DERBY CT 06418-2125

SCL CODE: 161 SPAN # 513-161-10273 TOTAL PARCEL ACRES 10.00

FOR INCOME TAX PURPOSES

ASSESSED VA	LUE		NONHOMESTEAD
REAL	64,400		64,400
TOTAL TAXABLE VALUE	64,400		64,400
TOTAL TAXABLE VALUE	04,400		04,400
GRAND LIST VALUES	644.00		644.00
MUNICIPAL T.	AXES		EDUCATION TAXES
TAX RATE NAME TAX RATE	x GRAND LIST =	TAXES TAX RATE NAME	TAX RATE x GRAND LIST = TAXES

MUNICIPAL TAXES								F	EDUCATION TAXES							
TAX RATE NAME		GRAND L	IST =	TAXES	TAX	RATE	NAME		X RATE		AND LIS	T =	TAXES			
Municipal Local Agreement	1.0189 0.0103	x644 x644		656.15 6.63	NONHO	MESTE	AD EDU	JCATION	1.4391		x644.0	0=	926.78			
								verse side for e calculation								
					,	Payme	nts	TOT	AL EDU	CATION	TAX		926.78			
					1	09/	10/202		ON STA' TION N							
					2	12/	10/202	23	11	'AX St	JMMARY					
					3	03/	10/202		Munici							
	TOTAL MUNIC	IPAL TAX	ĸ	662.78	5	037	10/202			L TAX		1	L,589.56			
MU	JNICIPAL STATE				4	05/	10/202		NET T							
	MUNICIPAL NET	TAX DUE	5					TOTAL	NET T	AV DOI	4					

#### DETACH THE STUBS BELOW AND RETURN WITH YOUR PAYMENT

#### TOWN OF READSBORO TAX YEAR 023-2024

1ST	PAYMENT	DUE
09/1	10/2023	
C	WNER NAM	Œ
DUBREUIL	ADRIEN	
]	PARCEL I	D
T11X600.		
AMOUNT		
DUE		
TUONA		0.00
PAID		
Bal		_
Due		

#### TOWN OF READSBORO **TAX YEAR** 023-2024

2ND PAYMENT DUE 12/10/2023 OWNER NAME DUBREUIL ADRIEN PARCEL ID T11X600. AMOUNT DUE

## THUUMA 0.00 PAID Bal Due

#### TOWN OF READSBORO TAX YEAR023-2024

3RD PAYMENT DUE 03/10/2024 OWNER NAME DUBREUIL ADRIEN PARCEL ID T11X600. AMOUNT DUE AMOUNT 0.00 PAID Bal Due

<b>4</b> TH	PAYMENT	DUE							
05	/10/2024								
OWNER NAME									
DUBREUIL	ADRIEN								
	PARCEL I	D							
T11X600									
AMOUNT									
DUE									
AMOUNT		0.00							
PAID		0.00							
Bal									
Due									







## TOWN OF READSBORO

## PO BOX 187

### READSBORO VT 05350 clerk@readsborovt.org (802) 423-5405

Turn over to the new owner if you have sold this property.

PARCEL ID BILL DATE TAX YEAR T30X350. 07/18/2023 2023-2024

TAXES UNPAID AFTER THE DUE DATE ARE DELINQUENT. MAXIMUM INTEREST AS ALLOWED BY LAW WILL BE CHARGED IN ADDITION TO A COLLECTORS FEE OF 8%. YOUR COOPERATION IS GREATLY APPRECIATED.

Description: LAND

Location: BRANCH HILL RD

TAX BILL

DUFFIELD JR VINCENT R 126 LAKE KITCHAWAN DRIVE SOUTH SALEM NY 10590

SPAN # 513-161-10852 SCL CODE: 161 10.40 TOTAL PARCEL ACRES

FOR INCOME TAX PURPOSES

ASSESSED VA	LUE	NONHOMESTEAD
REAL	25,400	25,400
		05.400
TOTAL TAXABLE VALUE	25,400	25,400
GRAND LIST VALUES	254.00	254.00
MUNICIPAL T	AXES	EDUCATION TAXES

MUNICIPAL TAXES									EDUCA	TION	TAXE	S	
TAX RATE NAME	TAX RATE	x GRAND	LIST =	TAXES	TAX	RATE	NAME		TAX RA	TE 2	k GRA	ND LIST =	TAXES
Municipal	1.0189	x2	54.00=	258.77									
Local Agreement	0.0103	x2	54.00=	2.62	NONHO	MESTE	AD EDU	CATION	1.4	391		x254.00=	365.53
						-		erse side calculati			-		
						Payme	nts	T(	OTAL E	DUCA	TION	TAX	365.53
					1	09/	10/202	3 EDUCA	TION S	TATE	PAY	MENT	
								EDU	CATION	NET	TAX	DUE	
					2	12/	10/202	3		ΠŻΑ	X SU	MMARY	
									Muni	cip	al +	Education	
	TOTAL MUNI	CTDAT M	AV.	261.39	3	03/	10/202	4	Т	OTAL	TAX		626.92
v	UNICIPAL STA			201.33				TOTAL	STATE	PAY	MENT		
М	MUNICIPAL NE				4	05/	10/202		AL NET	י ייים צ	ישוות		
	MUNICIPAL NE	I IAX D	OE					101	WT MET	IAA	DOE		

#### DETACH THE STUBS BELOW AND RETURN WITH YOUR PAYMENT

#### TOWN OF READSBORO **TAX YEAR** 023-2024

1ST	PAYMENT DUE							
09/1	0/2023							
OWNER NAME								
DUFFIELD	JR VINCENT R							
1	PARCEL ID							
T30X350.								
AMOUNT								
DUE								
TRUOMA	0.00							
PAID	0.00							
Bal								
Due								

#### TOWN OF READSBORO **TAX YEAR** 023-2024

PAYMENT DUE							
10/2023							
OWNER NAME							
LD JR VINCENT R							
PARCEL ID							
).							
0.00							
0.00							

#### TOWN OF READSBORO **TAX YEAR**023-2024

3RI	PAYMENT DUE								
03,	/10/2024								
OWNER NAME									
DUFFIEL	D JR VINCENT R								
	PARCEL ID								
T30X35	0.								
AMOUNT									
DUE									
AMOUNT	0.00								
PAID	0.00								
Bal									
Due									

<b>4TH</b>	PAYMENT	DUE						
05.	/10/2024							
OWNER NAME								
DUFFIELD	JR VINCENT	R						
	PARCEL II	)						
T30X350.	,							
AMOUNT								
DUE								
AMOUNT		0.00						
PAID		0.00						
Bal		·						
Due								









## TOWN OF READSBORO

## PO BOX 187

## READSBORO VT 05350 clerk@readsborovt.org (802) 423-5405

Turn over to the new owner if you have sold this property.

 PARCEL ID
 BILL DATE
 TAX YEAR

 T01X750.
 07/18/2023
 2023-2024

TAXES UNPAID AFTER THE DUE DATE ARE DELINQUENT. MAXIMUM INTEREST AS ALLOWED BY LAW WILL BE CHARGED IN ADDITION TO A COLLECTORS FEE OF 8%. YOUR COOPERATION IS GREATLY APPRECIATED.

Description: LAND

Location: VT ROUTE 100

TAX BILL

DUNN NELSON JR

PERKINSON JOHN ALOYSIUS

5033 MAIN ROAD STAMFORD VT 05352 

 SPAN # 513-161-10411
 SCL CODE: 161

 TOTAL PARCEL ACRES
 18.70

FOR INCOME TAX PURPOSES

		TON TWOOTH THE TONGOOD
ASSESSED VA	LUE	NONHOMESTEAD
REAL	31,000	31,000
TOTAL TAXABLE VALUE	31,000	31,000
GRAND LIST VALUES	310.00	310.00

MUNICIPAL TAXES									EDUCA	'ION	TAXE	S	
TAX RATE NAME	TAX RATE	x GRAND	LIST =	TAXES	TAX	RATE	NAME	TZ	X RAT	E >	k GRA	ND LIST =	TAXES
Municipal	1.0189	<b>x</b> 3	10.00=	315.85									
Local Agreement	0.0103	х3	10.00=	3.19	NONHO	OMESTE	AD EDU	CATION	1.43	91		x310.00=	446.12
						-		erse side fo calculation			-		
						Payme	nts	TOT	'AL EI	UCA	TION	TAX	446.12
					1	09/	10/202	3 EDUCAT	ON S	CATE	PAY	MENT	
								EDUCA	TION	NET	TAX	DUE	
					2	12/	10/202	3		ПА	X SU	MMARY	
									Muni	cipa	al +	Educati	on
	TOTAL MUNI	CTDAT M	13 V	319.04	3	03/	10/202	4	TC	TAL	TAX		765.16
M	UNICIPAL STA			313.01	1			TOTAL S	TATE	PAY	MENT		
M					4	05/	10/202	4 TOTAI	NET	ΠλV	שווח		
	MUNICIPAL NE	T TAX D	OE					IOIAI	1 1461	TWV	DOE		

#### DETACH THE STUBS BELOW AND RETURN WITH YOUR PAYMENT

## TOWN OF READSBORO TAX YEAR 023-2024

1ST	PAYMENT	DUE
09/2	10/2023	
(	OWNER NAM	Œ
DUNN NEL	SON JR	
	PARCEL II	)
г01Х750.		
AMOUNT		
DUE		
TOUOMA		0.00
PAID		0.00
Bal		_
Due		

## TOWN OF READSBORO

TAX YEAR 023-2024
2ND PAYMENT DUE
12/10/2023
OWNER NAME

DUNN	NELSON	JR		
	PAR	CEL	ID	
T01X7	50.			
AMOUN	T			
DUE				
AMOUN'	r			0.00
PAID				0.00
Bal			_	
Due				_

## TOWN OF READSBORO TAX YEAR023-2024

( 3RI	PAYMENT DUE
03.	/10/2024
	OWNER NAME
DUNN NE	LSON JR
	PARCEL ID
T01X75	0.
AMOUNT	
DUE	
AMOUNT	0.00
PAID	0.00
Bal	
Due	

<b>4</b> TH	PAYMENT	DUE
05,	/10/2024	
C	WNER NAM	E
DUNN NEL	SON JR	
	PARCEL II	)
T01X750.	•	
THUUMA		
DUE		
TUUOMA		0.00
PAID		0.00
Bal		·
Due		









## TOWN OF READSBORO

## PO BOX 187

## READSBORO VT 05350 clerk@readsborovt.org (802) 423-5405

Turn over to the new owner if you have sold this property.

PARCEL ID	BILL DATE	TAX YEAR
T15X750.	07/18/2023	2023-2024

TAXES UNPAID AFTER THE DUE DATE ARE DELINQUENT. MAXIMUM INTEREST AS ALLOWED BY LAW WILL BE CHARGED IN ADDITION TO A COLLECTORS FEE OF 8%. YOUR COOPERATION IS GREATLY APPRECIATED.

Description: LAND & DWELLING

TAX BILL

Location: BILL T DRIVE

DYER WILBUR 80 SIDERS POND ROAD FALMOUTH MA 02540 

 SPAN # 513-161-10252
 SCL CODE: 161

 TOTAL PARCEL ACRES
 250.00

FOR INCOME TAX PURPOSES

ASSESSED	VALUE	NONHOMESTEAD
REAL	475,000	475,000
EXEMPTION		
LAND USE	153,600	153 <b>,</b> 600
TOTAL TAXABLE VALUE	321,400	321,400
GRAND LIST VALUES	3,214.00	3,214.00

Municipal 1.0189 x3,214.00= 3,274.75 Local Agreement 0.0103 x3,214.00= 33.10    NonHomestead Education   1.4391 x3,214.00= 4,625.	( GRAND LIST	VALUES	٥, ـ	111.00									9	, 2 + 1 .	• 0 0	
Municipal   1.0189   x3,214.00=   3,274.75   NONHOMESTEAD EDUCATION   1.4391   x3,214.00=   4,625		MUNICIPAL '	PAXES							ED	UCATIO	ON TA	XES			
Local Agreement 0.0103 x3,214.00= 33.10 NONHOMESTEAD EDUCATION 1.4391 x3,214.00= 4,625.  See reverse side for education tax rate calculation information.  Payments 1 09/10/2023 EDUCATION TAX 4,625.  1 09/10/2023 EDUCATION NET TAX DUE  2 12/10/2023 TAX SUMMARY Municipal + Education TOTAL MUNICIPAL TAX 3,307.85 MUNICIPAL STATE PAYMENT  4 05/10/2024 TOTAL STATE PAYMENT  TOTAL STATE PAYMENT	TAX RATE NAME	TAX RATE	x GRAND	LIST =	TAXES	TAX	RATE	NAME		TAX	RATE	жG	RAND	LIST	=	TAXES
TOTAL MUNICIPAL TAX MUNICIPAL STATE PAYMENT  TOTAL STATE PAYMENT  3,307.85  MUNICIPAL STATE PAYMENT  4 05/10/2024  TAX SUMMARY  MUNICIPAL STATE PAYMENT  TOTAL STATE PAYMENT  4 05/10/2024  TOTAL STATE PAYMENT  TOTAL STATE PAYMENT  TOTAL STATE PAYMENT	•						OMESTE.	AD EDUC	CATION		1.4391		x3,2	214.00=		4,625.27
1																
EDUCATION NET TAX DUE  2 12/10/2023 TAX SUMMARY  Municipal + Education  3 03/10/2024 TOTAL MUNICIPAL TAX MUNICIPAL STATE PAYMENT  4 05/10/2024 TOTAL STATE PAYMENT  TOTAL STATE PAYMENT																4,625.27
TOTAL MUNICIPAL TAX 3,307.85 MUNICIPAL STATE PAYMENT  4 05/10/2024  MUNICIPAL STATE PAYMENT  MUNICIPAL STATE PAYMENT  TOTAL STATE PAYMENT						1	09/	10/2023								
TOTAL MUNICIPAL TAX 3,307.85 MUNICIPAL STATE PAYMENT 4 05/10/2024 TOTAL TAX 7,933.						2	12/	10/2023		-						
TOTAL MUNICIPAL TAX 3,307.85  MUNICIPAL STATE PAYMENT  4 05/10/2024  TOTAL TAX 7,933.						3	03/	10/2024		M	unici	pal	+ E	duca		
MUNICIPAL STATE PAYMENT  4 05/10/2024 TOTAL STATE PAYMENT	_	TOTAL MUN	ICIPAL T	'AX	3,307.85	]	03/.	10/2024			TOT	AL T	AX		7	,933.12
						4	05/	10/2024	TOTA	L ST	ATE P	AYME	NT			
MUNICIPAL NEI IAA DUE TOTAL NEI IAA DUE		MUNICIPAL N	ET TAX D	UE			037.	10/2024		TAL :	NET T	AX D	UE			

#### DETACH THE STUBS BELOW AND RETURN WITH YOUR PAYMENT

## TOWN OF READSBORO TAX YEAR 023-2024

1ST	PAYMENT	DUE
09/1	10/2023	
(	OWNER NAM	Œ
DYER WIL	BUR	
:	PARCEL II	<u> </u>
T15X750.		
AMOUNT		
DUE		
TUNOMA		0.00
PAID		0.00
Bal		
Due		

## TOWN OF READSBORO TAX YEAR 023-2024

2NE	PAYME	ENT	DUE \
12/	10/202	23	
	OWNER	NAM	E
DYER W	LBUR		
	PARCE	L II	
T15X750	).		
AMOUNT			
DUE			
AMOUNT			0.00
PAID			
Bal			
Due			


## TOWN OF READSBORO TAX YEAR023-2024

3RI	PAYMENT	DUE
03	/10/2024	
	OWNER NAI	ME
DYER WI	LBUR	
	PARCEL I	D
T15X75	0.	
AMOUNT		
DUE		
AMOUNT		0.00
PAID		0.00
Bal		
Due		
_		

<b>4</b> TH	PAYN	<b>ÆNT</b>	DUE	`
05,	/10/2	024		
C	WNER	NAME	<u>C</u>	
DYER WIL	BUR			
	PARCE	EL ID	)	
T15X750.				
AMOUNT				
DUE				
AMOUNT			0.00	
PAID			0.00	
Bal		•		
Due				











## TOWN OF READSBORO

## PO BOX 187

### READSBORO VT 05350 clerk@readsborovt.org (802) 423-5405

Turn over to the new owner if you have sold this property.

 PARCEL ID
 BILL DATE
 TAX YEAR

 T06X450.
 07/18/2023
 2023-2024

TAXES UNPAID AFTER THE DUE DATE ARE DELINQUENT. MAXIMUM INTEREST AS ALLOWED BY LAW WILL BE CHARGED IN ADDITION TO A COLLECTORS FEE OF 8%. YOUR COOPERATION IS GREATLY APPRECIATED.

Description: LAND & DWELLING

TAX BILL

Location: 427 CASE LANE

EAGEN MARILYN
LENZNER LYNNETTE
48 SEDGWICK RD RR 5
POUGHKEEPSIE NY 12603

 SPAN # 513-161-10148
 SCL CODE: 161

 TOTAL PARCEL ACRES
 6.90

FOR INCOME TAX PURPOSES

ASSESSED VA	LUE	NONHOMESTEAD
REAL	88,600	88,600
TOTAL TAXABLE VALUE	88,600	88,600
GRAND LIST VALUES	886.00	886.00
MUNICIPAL T	AXES	EDUCATION TAXES
שמע האשר שאינו שאינו	CDAND TICM - M	VEC MAY DAME NAME MAY DAME - CDAND ITCM - MAYER

	MUNICIPAL TAX	KES						El	UCATIO	I TAXE	S	
TAX RATE NAME		GRAND L	IST =	TAXES	TAX	RATE	NAME		RATE		ND LIST	= TAXES
Municipal Local Agreement	1.0189 0.0103		5.00= 5.00=	902.71 9.13	NONHO	OMESTE	AD EDU	UCATION	1.4391		x886.00=	1,275.04
								verse side for e calculation :				
						Payme	nts	TOTA		ATION		1,275.04
					1	09/	10/202	EDUCATION EDUCAT				
					2	12/	10/202				MMARY	
					3	03/	10/202			pal + L TAX	Educa	<b>tion</b> 2,186.88
	TOTAL MUNIC			911.84				TOTAL ST				2,100.00
M	UNICIPAL STATE MUNICIPAL NET				4	05/	10/202	TOTAL TOTAL				

#### DETACH THE STUBS BELOW AND RETURN WITH YOUR PAYMENT

## TOWN OF READSBORO TAX YEAR 023-2024

1ST	PAYMENT	DUE				
09/1	10/2023					
OWNER NAME						
EAGEN MA	RILYN					
	PARCEL II	)				
T06X450.						
AMOUNT						
DUE						
TOUOMA		0.00				
PAID						
Bal						
Due						

## TOWN OF READSBORO TAX YEAR 023-2024

2NI	PAYMENT	DUE
12/	10/2023	
	OWNER NAM	Œ
EAGEN 1	MARILYN	
	PARCEL I	D
T06X45	).	
AMOUNT		
DUE		
TUNOMA		0.00
PAID		
Bal		
Due		,

## TOWN OF READSBORO TAX YEAR023-2024

3RI	PAYMENT DUE					
03/10/2024						
	OWNER NAME					
EAGEN M	ARILYN					
	PARCEL ID					
T06X45	0.					
AMOUNT						
DUE						
AMOUNT	0.00					
PAID	0.00					
Bal						
Due						

## TOWN OF READSBORO TAX YEAR 2023-2024

<b>4</b> TH	PAYMENT	DUE `			
05/10/2024					
C	WNER NAM	Æ			
EAGEN MA	RILYN				
	PARCEL I	.D			
T06X450.					
THUUMA					
DUE					
TUUOMA		0.00			
PAID		0.00			
Bal		•			
Due					









## TOWN OF READSBORO

### PO BOX 187

### READSBORO VT 05350 clerk@readsborovt.org (802) 423-5405

Turn over to the new owner if you have sold this property.

PARCEL ID BILL DATE TAX YEAR DH0X00L. 07/18/2023 2023-2024

TAXES UNPAID AFTER THE DUE DATE ARE DELINQUENT. MAXIMUM INTEREST AS ALLOWED BY LAW WILL BE CHARGED IN ADDITION TO A COLLECTORS FEE OF 8%. YOUR COOPERATION IS GREATLY APPRECIATED.

Description: LAND & DWELLING Location: 741 RUE MADELINE

TAX BILL

EDGERTON SUSAN 741 RUE MADELINE READSBORO VT 05350

HOUSESITE TAX INFORMATION SPAN # 513-161-10080 SCL CODE: 161 TOTAL PARCEL ACRES 10.80 HOUSESITE VALUE 168,600 HOUSESITE EDUCATION TAX 2,231.76 HOUSESITE MUNICIPAL TAX 1,735.23 HOUSESITE TOTAL TAX 3,966.99

FOR INCOME TAX PURPOSES

	ASSESSED VA	LUE		HOMESTEA	D			
REAL		185,700		185,700				
TOTAL TAXABLE	VALUE	185,700		185,700				
GRAND LIST	VALUES	1,857.00		1,857.00				
TAX RATE NAME	MUNICIPAL TAX RATE	AXES x GRAND LIST =	TAXES	TAX RATE NAME	EDU TAX I	CATION RATE >	TAXES GRAND LIST =	TAXES
Municipal Local Agreement	1.0189 0.0103	x1,857.00= x1,857.00=	1,892.08 19.13	HOMESTEAD EDUCATION	DN 1	.3237	x1,857.00=	2,458.11
					se side for ealculation in			
				Payments	TOTAL	EDUCA	TION TAX	2,458.11
				1 09/10/2023	EDUCATION EDUCATION		PAYMENT TAX DUE	
				2 12/10/2023	Mu		X SUMMARY al + Educati	on
	momat amair	OTDAL MAY	1,911.21	3 03/10/2024		TOTAL		4,369.32
м	TOTAL MUNI UNICIPAL STAT		1,311.41	4 05/10/2024	TOTAL STA	TE PAY	MENT	
	MUNICIPAL NE			05/10/2024	TOTAL NI	ET TAX	DUE	
	DE	ACH THE STIES	BELOW AND	DETIIDN WITH VO	ID DAVMENT			

TOWN OF READSBORO **TAX YEAR** 023-2024

1ST	PAYMENT	DUE
09/1	0/2023	
C	WNER NA	ME
EDGERTON	SUSAN	
]	PARCEL I	D
DH0X00L.		
AMOUNT		
DUE		
TRUOMA		0.00
PAID		0.00
Bal		
Due		

TOWN OF READSBORO **TAX YEAR** 023-2024

$\overline{}$		
2NE	PAYMENT 1	DUE
12/	10/2023	
	OWNER NAME	C
EDGERT	ON SUSAN	
	PARCEL ID	ı
DH0X001		
AMOUNT		
DUE		
TUUOMA		0.00
PAID		
Bal		
Due		

TOWN OF READSBORO **TAX YEAR**023-2024

_	
3RI	PAYMENT DUE
03,	/10/2024
	OWNER NAME
EDGERTO	N SUSAN
	PARCEL ID
DH0X00	L.
AMOUNT	
DUE	
AMOUNT	0.00
PAID	0.00
Bal	
Due	

( 4TH	PAYM	ENT	DUE
05,	/10/20	24	
C	WNER	MAM	E
EDGERTON	SUSAN	I	
	PARCE	L II	)
DH0X00L.			
AMOUNT			
DUE			
AMOUNT			0.00
PAID			0.00
Bal			
Due			











## TOWN OF READSBORO

## PO BOX 187

## READSBORO VT 05350 clerk@readsborovt.org (802) 423-5405

Turn over to the new owner if you have sold this property.

PARCEL ID BILL DATE | TAX YEAR ALPS050.244 07/18/2023 2023-2024

TAXES UNPAID AFTER THE DUE DATE ARE DELINQUENT. MAXIMUM INTEREST AS ALLOWED BY LAW WILL BE CHARGED IN ADDITION TO A COLLECTORS FEE OF 8%. YOUR COOPERATION IS GREATLY APPRECIATED.

Description: LAND

Location: ALPENWALD LANE

TAX BILL

EIGEN MICHAEL J & CARLA S 3479 SOUTH 500 EAST SALT LAKE CITY UT 84106

SPAN # 513-161-10155 SCL CODE: 161 TOTAL PARCEL ACRES 1.10

FOR INCOME TAX PURPOSES

	ASSESSED VA	LUE				NONHOMESTEAD	
REAL		11,000				11,000	
		11 000					
TOTAL TAXABLE	VALUE	11,000				11,000	
GRAND LIST V	<b>/ALUES</b>	110.00				110.00	
	MUNICIPAL T	AXES			EDUCATIO	N TAXES	$\overline{}$
TAX RATE NAME	TAX RATE	x GRAND LIST =	TAXES	TAX RATE NAME	TAX RATE	x GRAND LIST =	TAXES
Municipal	1.0189	x110.00=	112.05				
Local Agreement	0.0103	x110.00=	1.13	NONHOMESTEAD EDUCATION	1.4391	x110.00=	158.30

100120221111111111111111111111111111111			about 1111110						
TAX RATE NAME	TAX RATE x GRA	ND LIST =	TAXES	TAX RATE N	NAME	TAX RA	TE x GR	AND LIST =	TAXES
Municipal Local Agreement	1.0189 0.0103	x110.00= x110.00=	112.05 1.13	NONHOMESTEA	D EDUCATIO	N 1.4	391	x110.00=	158.30
						side for edu ulation info	rmation.		
				Paymen	its	TOTAL E	DUCATIO	N TAX	158.30
				1 09/10	0/2023 <b>E</b> I	DUCATION S	TATE PA	YMENT	
						EDUCATION	NET TA	X DUE	
				2 12/10	0/2023		TAX S	UMMARY	
						Muni	cipal	+ Education	
			110.10	3 03/10	0/2024	Т	OTAL TAX	x	271.48
	TOTAL MUNICIPAL	. TAX	113.18						
M	UNICIPAL STATE PA	MENT		4 05/10	0/2024	OTAL STATE	PAIMEN	Т	
	MUNICIPAL NET TAX	DUE				TOTAL NET	TAX DU	E	

#### DETACH THE STUBS BELOW AND RETURN WITH YOUR PAYMENT

#### TOWN OF READSBORO **TAX YEAR** 023-2024

$\overline{}$				
1ST	PAYMENT DUE			
09/	10/2023			
(	OWNER NAME			
EIGEN MI	CHAEL J & CARLA S			
	PARCEL ID			
ALPS050.244				
AMOUNT				
DUE				
TUNOMA	0.00			
PAID	0.00			
Bal				
Due				

#### TOWN OF READSBORO **TAX YEAR** 023-2024

$\overline{}$							
2NE	PAYMENT DUE						
12/	12/10/2023						
	OWNER NAME						
EIGEN N	MICHAEL J & CARLA S						
	PARCEL ID						
ALPS050	0.244						
AMOUNT							
DUE							
TRUOMA	0.00						
PAID	0.00						
Bal							
Due							

#### TOWN OF READSBORO **TAX YEAR**023-2024

3RI	PAYMENT DUE						
03,	03/10/2024						
	OWNER NAME						
EIGEN M	ICHAEL J & CARLA S						
	PARCEL ID						
ALPS05	ALPS050.244						
AMOUNT							
DUE							
AMOUNT	0.00						
PAID	0.00						
Bal							
Due							
Due							

<b>4</b> TH	PAYMENT DUE					
05/10/2024						
(	WNER NAME					
EIGEN MI	CHAEL J & CARLA S					
	PARCEL ID					
ALPS050	.244					
AMOUNT						
DUE						
AMOUNT	0.00					
PAID	0.00					
Bal						
Due						









## TOWN OF READSBORO

### PO BOX 187

### READSBORO VT 05350 clerk@readsborovt.org (802) 423-5405

Turn over to the new owner if you have sold this property.

PARCEL ID BILL DATE | TAX YEAR ALPS050.258 07/18/2023 2023-2024

TAXES UNPAID AFTER THE DUE DATE ARE DELINQUENT. MAXIMUM INTEREST AS ALLOWED BY LAW WILL BE CHARGED IN ADDITION TO A COLLECTORS FEE OF 8%. YOUR COOPERATION IS GREATLY APPRECIATED.

Description: LAND & DWELLING Location: 245 VALLEY VIEW DR

TAX BILL

EIGEN MICHAEL J & CARLA S 3479 SOUTH 500 EAST SALT LAKE CITY UT 84106

ASSESSED VALUE

MUNICIPAL STATE PAYMENT

MUNICIPAL NET TAX DUE

SPAN # 513-161-10438 SCL CODE: 161 TOTAL PARCEL ACRES 8.20

FOR INCOME TAX PURPOSES

NONHOMESTEAD

REAL		283,200				2	283,200
TOTAL TAXABLE		283,200					283,200
GRAND LIST V	/ALUES	2,832.00			#DT	CATION TAXES	,832.00
TAX RATE NAME	TAX RATE	x GRAND LIST =	TAXES	TAX RATE NAME		RATE x GRAND	LIST = TAXES
Municipal Local Agreement	1.0189 0.0103	x2,832.00= x2,832.00=	2,885.50 29.17	NONHOMESTEAD EDUCA	ATION	1.4391 x2,8	32.00= 4,075.53
					se side for e calculation in		
				Payments 1 09/10/2023	EDUCATION	EDUCATION TA	NT
				2 12/10/2023		TAX SUMM	
	moma		2,914.67	3 03/10/2024	Mu	nicipal + E	ducation 6,990.20
MT	TOTAL MUNI		4,314.0/	4	TOTAL STA	TE PAYMENT	

#### DETACH THE STUBS BELOW AND RETURN WITH YOUR PAYMENT

#### TOWN OF READSBORO **TAX YEAR** 023-2024

1ST	PAYMENT DUE					
09/1	09/10/2023					
(	OWNER NAME					
EIGEN MI	CHAEL J & CARLA S					
	PARCEL ID					
ALPS050.258						
AMOUNT						
DUE						
AMOUNT	0.00					
PAID	0.00					
Bal						
Due						

### TOWN OF READSBORO **TAX YEAR** 023-2024

_	2NI	PAYMI	ENT	DUE	
	12/	10/202	23		
		OWNER	NAN	Æ	
	EIGEN N	MICHAEL	J &	CARLA S	S
		PARCE	L I	D	
	ALPS050.258				
P	TUNOMA				
	DUE				
A	TUUOM			0.00	
	PAID			0.00	
	Bal			•	

#### TOWN OF READSBORO **TAX YEAR**023-2024

TOTAL NET TAX DUE

05/10/2024

3RI	PAYMENT DUE
03.	/10/2024
	OWNER NAME
EIGEN M	ICHAEL J & CARLA S
	PARCEL ID
ALPS05	0.258
AMOUNT	
DUE	
AMOUNT	0.00
PAID	0.00
Bal	
Due	

### TOWN OF READSBORO **TAX YEAR** 2023-2024

4TH	PAYMENT DUE					
05/10/2024						
	WNER NAME					
EIGEN MI	CHAEL J & CARLA S					
	PARCEL ID					
ALPS050	.258					
AMOUNT						
DUE						
AMOUNT	0.00					
PAID	0.00					
Bal						
Due	,					
_						





Due





## TOWN OF READSBORO

#### PO BOX 187

## READSBORO VT 05350 clerk@readsborovt.org (802) 423-5405

Turn over to the new owner if you have sold this property.

PARCEL ID	BILL DATE	TAX YEAR
VTNL068.	07/18/2023	2023-2024

TAXES UNPAID AFTER THE DUE DATE ARE DELINQUENT. MAXIMUM INTEREST AS ALLOWED BY LAW WILL BE CHARGED IN ADDITION TO A COLLECTORS FEE OF 8%. YOUR COOPERATION IS GREATLY APPRECIATED.

Description: LAND & DWELLING

TAX BILL

Location: 512 TUNNEL ST

EILERS AUDREY J & JOSEPH F

REVOCABLE TRUST

PO BOX 216

READSBORO VT 05350

HOUSESITE TAX INFORMATION

SPAN # 513-161-10256 SCL CODE: 161

TOTAL PARCEL ACRES 0.31

HOUSESITE VALUE 167,300

HOUSESITE EDUCATION TAX 2,214.55

HOUSESITE MUNICIPAL TAX 1,721.85 HOUSESITE TOTAL TAX 3,936.40

FOR INCOME TAX PURPOSES

ASSESSED VALUE				HOM	ESTEA	AD .
REAL		167,300		167,3	300	
TOTAL TAXABLE	· VALUE	167,300		167,3		
GRAND LIST	VALUES	1,673.00		1 <b>,</b> 673.	.00	
TAX RATE NAME	MUNICIPAL T	AXES x GRAND LIST =	TAXES	TAX RATE	NAME	EDUCATION TAXES  TAX RATE * GRAND LIST = TAXES
Municipal Local Agreement	1.0189 0.0103	x1,673.00= x1,673.00=	1,704.62 17.23	HOMESTEAD H	EDUCATIO	ON 1.3237 x1,673.00= 2,214.55
						rse side for education calculation information.
				Payme	nts	TOTAL EDUCATION TAX 2,214.55
				1 09/1	0/2023	EDUCATION STATE PAYMENT EDUCATION NET TAX DUE
				2 12/1	0/2023	TAX SUMMARY Municipal + Education
	TOTAL MUNI		1,721.85	3 03/1	0/2024	TOTAL TAX 3,936.40
N	MUNICIPAL STAT			4 05/1	0/2024	TOTAL STATE PAYMENT TOTAL NET TAX DUE

#### DETACH THE STUBS BELOW AND RETURN WITH YOUR PAYMENT

TOWN OF READSBORO
TAX YEAR 023-2024

1ST	PAYMENT DUE
09/2	10/2023
(	OWNER NAME
EILERS A	UDREY J & JOSEPH F
	PARCEL ID
VTNL068.	
AMOUNT	
DUE	
TUUOMA	0.00
PAID	0.00
Bal	
Due	,

TOWN OF READSBORO

**TAX YEAR** 023-2024

_

TOWN OF READSBORO
TAX YEAR023-2024

3RI	D PAYMENT DUE	
03,	/10/2024	
	OWNER NAME	
EILERS	AUDREY J & JOSEPH	F
	PARCEL ID	
VTNL06	8.	
AMOUNT		
DUE		
AMOUNT	0.00	١
PAID	0.00	
Bal		
Due		

4TH	PAY	<b>JENT</b>	DUE	
05,	/10/2	024		
C	WNER	NAM	Œ	
EILERS A	UDREY	J &	JOSEPH F	
	PARCI	EL I	D	
VTNL068.				
AMOUNT				
DUE				
AMOUNT			0.00	
PAID			0.00	
Bal				
Due				ر









## TOWN OF READSBORO

### PO BOX 187

### READSBORO VT 05350 clerk@readsborovt.org (802) 423-5405

Turn over to the new owner if you have sold this property.

PARCEL ID BILL DATE TAX YEAR VTNL075. 07/18/2023 2023-2024

TAXES UNPAID AFTER THE DUE DATE ARE DELINQUENT. MAXIMUM INTEREST AS ALLOWED BY LAW WILL BE CHARGED IN ADDITION TO A COLLECTORS FEE OF 8%. YOUR COOPERATION IS GREATLY APPRECIATED.

Description: LAND & DWELLING

TAX BILL

Location: 557 TUNNEL ST

EILERS RAYMOND J 557 TUNNEL ST

READSBORO VT 05350

HOUSESITE TAX INFORMATION

SPAN # 513-161-10261 SCL CODE: 161

TOTAL PARCEL ACRES 0.50 HOUSESITE VALUE 136,500

HOUSESITE EDUCATION TAX 1,806.85

HOUSESITE MUNICIPAL TAX 1,404.83 HOUSESITE TOTAL TAX 3,211.68

FOR INCOME TAX PURPOSES

	ASSESSED VA	LUE		HOMESTE	AD
REAL		136,500		136,500	
TOTAL TAXABL	E VALUE	136,500		136,500	
GRAND LIST	VALUES	1,365.00		1,365.00	
TAX RATE NAME	MUNICIPAL T. TAX RATE	AXES x GRAND LIST =	TAXES	TAX RATE NAME	EDUCATION TAXES  TAX RATE x GRAND LIST = TAXES
Municipal Local Agreement	1.0189 0.0103	x1,365.00= x1,365.00=	1,390.77 14.06		ON 1.3237 x1,365.00= 1,806.85
				tax rate o	calculation information.  TOTAL EDUCATION TAX 1,806.85
				1 09/10/2023	EDUCATION NET TAX DUE
				2 12/10/2023	Municipal + Education
1	TOTAL MUNI		1,404.83	3 03/10/2024 4 05/10/2024	TOTAL TAX 3,211.68
	MUNICIPAL NE			4 05/10/2024	TOTAL NET TAX DUE

#### DETACH THE STUBS BELOW AND RETURN WITH YOUR PAYMENT

## TOWN OF READSBORO

**TAX YEAR** 023-2024

1ST	PAYMENT	DUE
09/1	10/2023	
(	OWNER NAM	Æ
EILERS R	AYMOND J	
:	PARCEL I	)
VTNL075.		
AMOUNT		
DUE		
TUNOMA		0.00
PAID		0.00
Bal		
Due		)

## TOWN OF READSBORO

**TAX YEAR** 023-2024

2NL	PAYMENT DUE
12/	10/2023
	OWNER NAME
EILERS	RAYMOND J
	PARCEL ID
VTNL075	5.
AMOUNT	
DUE	
TRUOMA	0.00
PAID	0.00
Bal	
Due	

## TOWN OF READSBORO

**TAX YEAR**023-2024

(3RI	PAYMENT DUE
03.	/10/2024
	OWNER NAME
EILERS	RAYMOND J
	PARCEL ID
VTNL07	5.
AMOUNT	_
DUE	
AMOUNT	0.00
PAID	0.00
Bal	
Due	

<b>4</b> TH	PAYM	ENT	DUE	`
05.	/10/20	24		
C	WNER I	NAME	C	
EILERS R	AYMOND	J		
	PARCE	LID	)	
VTNL075.	,			
AMOUNT				
DUE				
AMOUNT			0.00	
PAID			0.00	
Bal	·	_		
Due				ر
				•









## TOWN OF READSBORO

## PO BOX 187

### READSBORO VT 05350 clerk@readsborovt.org (802) 423-5405

Turn over to the new owner if you have sold this property.

PARCEL ID BILL DATE TAX YEAR T15X675. 07/18/2023 2023-2024

TAXES UNPAID AFTER THE DUE DATE ARE DELINQUENT. MAXIMUM INTEREST AS ALLOWED BY LAW WILL BE CHARGED IN ADDITION TO A COLLECTORS FEE OF 8%. YOUR COOPERATION IS GREATLY APPRECIATED.

Description: LAND

Location: BILL T DRIVE

TAX BILL

**ELCHAAR GLADYS** WINTERS KELLY 3 PINE PARK AVE BAYVILLE NY 11709 SPAN # 513-161-10848 SCL CODE: 161 TOTAL PARCEL ACRES 17.00

FOR INCOME TAX PURPOSES

ASSESSED VALUE		NONHOMESTEAD
REAL 43,600		43,600
TOTAL TAXABLE VALUE 43,600		43,600
GRAND LIST VALUES 436.00		436.00
MUNICIPAL TAXES		EDUCATION TAXES
TAX RATE NAME TAX RATE x GRAND LIST =	TAXES TAX RATE NAME	TAX RATE $x$ GRAND LIST = TAXES

MUNICIPAL TAXES									EDU	JCATIO	N TAX	ES		
TAX RATE NAME	TAX RATE	x GRAND	LIST =	TAXES	TAX	RATE	NAME		TAX	RATE	x GR	AND I	IST =	TAXE
Municipal Local Agreement	1.0189 0.0103		36.00= 36.00=	444.22 4.49	NONHO	OMESTE	AD EDU	JCATION		1.4391		x43	6.00=	627.4
								erse side calculati						
						Payme	nts	T	'OTAI	EDUC	CATIO	N TA	x	627.4
					1	09/	10/202			STAT				
					2	12/	10/202	3			AX S			
	TOTAL MUNI	CTDAT. TO	ΔΥ	448.71	3	03/	10/202	4	M		pal L TA		ucati	on 1,076.1
M	UNICIPAL STAT			-10.71	4	05/	10/202	TOTAL	STA	TE PA	YMEN	T		
	MUNICIPAL NE	TAX D	JE			337	10,202	II.	'AL N	ET T	X DU	E		

#### DETACH THE STUBS BELOW AND RETURN WITH YOUR PAYMENT

#### TOWN OF READSBORO **TAX YEAR** 023-2024

$\overline{}$		$\overline{}$
1ST	PAYMENT D	UE
09/1	10/2023	
(	OWNER NAME	
ELCHAAR	GLADYS	
:	PARCEL ID	
T15X675.		
AMOUNT		
DUE		
TOUNA		0.00
PAID		<b>0.</b> 00
Bal		_
Due		

#### TOWN OF READSBORO **TAX YEAR** 023-2024

2NE	PAYMENT DUE
12/	10/2023
	OWNER NAME
ELCHAAF	R GLADYS
	PARCEL ID
T15X675	5.
AMOUNT	
DUE	
AMOUNT	0.00
PAID	
Bal	_
Due	

#### TOWN OF READSBORO **TAX YEAR**023-2024

3RI	PAYMENT DUE
03,	/10/2024
	OWNER NAME
ELCHAAR	GLADYS
	PARCEL ID
T15X67	5.
AMOUNT	
DUE	
AMOUNT	0.00
PAID	0.00
Bal	
Due	

<b>4</b> TH	PAYMEN	T DUE			
05/10/2024					
0	OWNER NAME				
ELCHAAR	GLADYS				
	PARCEL	ID			
T15X675					
TRUOMA					
DUE					
TRUOMA		0.00			
PAID		0.00			
Bal					
Due					









## TOWN OF READSBORO

### PO BOX 187

### READSBORO VT 05350 clerk@readsborovt.org (802) 423-5405

Turn over to the new owner if you have sold this property.

 PARCEL ID
 BILL DATE
 TAX YEAR

 T18X260.7
 07/18/2023
 2023-2024

TAXES UNPAID AFTER THE DUE DATE ARE DELINQUENT. MAXIMUM INTEREST AS ALLOWED BY LAW WILL BE CHARGED IN ADDITION TO A COLLECTORS FEE OF 8%. YOUR COOPERATION IS GREATLY APPRECIATED.

Description: LAND & DWELLING Location: 390 SMITH DRIVE

TAX BILL

ELCHAAR GLADYS
WINTERS KELLY
3 PINE PARK AVENUE
BAYVILLE NY 11709

 SPAN # 513-161-10898
 SCL CODE: 161

 TOTAL PARCEL ACRES
 20.39

FOR INCOME TAX PURPOSES

REAL 191,300	191,300
TOTAL TAXABLE VALUE 191,300	191,300
GRAND LIST VALUES 1,913.00	1,913.00
MUNICIPAL TAXES	EDUCATION TAXES

GRAND LIST	VALUES	2,525.00			1,313.00	
	MUNICIPAL T	AXES			EDUCATION TAXES	
TAX RATE NAME	TAX RATE	x GRAND LIST =	TAXES	TAX RATE NAME	TAX RATE x GRAND LIST =	TAXES
Municipal	1.0189	x1,913.00=	1,949.14	1		
Local Agreement	0.0103	x1,913.00=	19.70	NONHOMESTEAD EDUCA	TION 1.4391 x1,913.00=	2,753.00
					se side for education alculation information.	
				Payments	TOTAL EDUCATION TAX	2,753.00
				1 09/10/2023	EDUCATION STATE PAYMENT EDUCATION NET TAX DUE	
				2 12/10/2023	TAX SUMMARY	
					Municipal + Education	n n
	MOMAT MINI	ICIPAL TAX	1,968.84	3 03/10/2024	TOTAL TAX	
	UNICIPAL STA		1, 500.04	-	TOTAL STATE PAYMENT	
1.	MUNICIPAL SIA			4 05/10/2024	TOTAL NET TAX DUE	
	MUNICIPAL NE	TI TWY DOE			TOTAL REI TAX DOE	

#### DETACH THE STUBS BELOW AND RETURN WITH YOUR PAYMENT

## TOWN OF READSBORO TAX YEAR 023-2024

1ST	PAYMENT	DUE
09/1	10/2023	
(	OWNER NAM	Œ
ELCHAAR	GLADYS	
	PARCEL II	)
T18X260.	7	
AMOUNT		
DUE		
TUOMA		0.00
PAID		0.00
Bal		
Due		

## TOWN OF READSBORO TAX YEAR 023-2024

2NE	PAYMENT DUE
12/	10/2023
	OWNER NAME
ELCHAAI	R GLADYS
	PARCEL ID
T18X260	0.7
AMOUNT	
DUE	
AMOUNT	0.00
PAID	0.00
Bal	
Due	

## TOWN OF READSBORO TAX YEAR023-2024

3RI	PAYMENT DUE
03,	/10/2024
	OWNER NAME
ELCHAAR	GLADYS
	PARCEL ID
T18X26	0.7
AMOUNT	
DUE	
AMOUNT	0.00
PAID	0.00
Bal	_
Due	

<b>4</b> TH	PAYMENT	DUE `	
05/10/2024			
OWNER NAME			
ELCHAAR	GLADYS		
	PARCEL I	D	
T18X260.	T18X260.7		
AMOUNT			
DUE			
AMOUNT		0.00	
PAID		0.00	
Bal			
Due			









## TOWN OF READSBORO

## PO BOX 187

## READSBORO VT 05350 clerk@readsborovt.org (802) 423-5405

Turn over to the new owner if you have sold this property.

PARCEL ID BILL DATE TAX YEAR VMAN111.01 07/18/2023 2023-2024

TAX BILL

TAXES UNPAID AFTER THE DUE DATE ARE DELINQUENT. MAXIMUM INTEREST AS ALLOWED BY LAW WILL BE CHARGED IN ADDITION TO A COLLECTORS FEE OF 8%. YOUR COOPERATION IS GREATLY APPRECIATED.

Description: LAND Location: MAIN ST

> ELDRED VALERIE GILBO WILLIAM

20 NORTH UNION STREET CAMBRIDGE NY 12816

SPAN # 513-161-10853 SCL CODE: 161 TOTAL PARCEL ACRES 11.20

FOR INCOME TAX PURPOSES

ASSESSED VA	LUE	NONHOMESTEAD
REAL	46,300	46,300
TOTAL TAXABLE VALUE	46,300	46,300
GRAND LIST VALUES	463.00	463.00
MUNICIPAL T	AXES	EDUCATION TAXES

( GRAND LIST	VALUES	100.00			100.00	,
	MUNICIPAL TA	XES			EDUCATION TAXES	
TAX RATE NAME	TAX RATE	x GRAND LIST =	TAXES	TAX RATE NAME	TAX RATE x GRAND LIST =	TAXES
Municipal	1.0189	x463.00=	471.73			
Local Agreement	0.0103	x463.00=	4.77	NONHOMESTEAD EDUCA	TION 1.4391 x463.00=	666.30
					se side for education alculation information.	
				Payments	TOTAL EDUCATION TAX	666.30
				1 09/10/2023	EDUCATION STATE PAYMENT	
					EDUCATION NET TAX DUE	
				2 12/10/2023	TAX SUMMARY	
					Municipal + Education	on
			476 50	3 03/10/2024	TOTAL TAX	1,142.80
_	TOTAL MUNIC		476.50		TOTAL STATE PAYMENT	
M	MUNICIPAL STAT	E PAYMENT		4 05/10/2024	TOTAL STATE PAIMENT	
	MUNICIPAL NE	T TAX DUE			TOTAL NET TAX DUE	
				I	1	,

#### DETACH THE STUBS BELOW AND RETURN WITH YOUR PAYMENT

#### TOWN OF READSBORO **TAX YEAR** 023-2024

1ST PAYMENT DUE 09/10/2023 OWNER NAME ELDRED VALERIE PARCEL ID VMAN111.01 **AMOUNT** DUE THUUMA 0.00 PAID Bal Due

## TOWN OF READSBORO

**TAX YEAR** 023-2024

PAYMENT DUE
10/2023
OWNER NAME
VALERIE
PARCEL ID
1.01
0.00

## TOWN OF READSBORO

**TAX YEAR**023-2024

3RI	PAYMENT DUE
03,	/10/2024
	OWNER NAME
ELDRED	VALERIE
	PARCEL ID
VMAN11	1.01
AMOUNT	
DUE	
AMOUNT	0.00
PAID	0.00
Bal	
Due	,

4TH	I PAYMENT	DUE `
05	/10/2024	
C	WNER NAM	E
ELDRED V	ALERIE	
	PARCEL II	D
VMAN111	.01	
AMOUNT		
DUE		
AMOUNT		0.00
PAID		0.00
Bal		
Due		









## TOWN OF READSBORO

### PO BOX 187

## READSBORO VT 05350 clerk@readsborovt.org (802) 423-5405

Turn over to the new owner if you have sold this property.

BILL DATE	TAX YEAR
07/18/2023	2023-2024

TAXES UNPAID AFTER THE DUE DATE ARE DELINQUENT. MAXIMUM INTEREST AS ALLOWED BY LAW WILL BE CHARGED IN ADDITION TO A COLLECTORS FEE OF 8%. YOUR COOPERATION IS GREATLY APPRECIATED.

Description: LAND & DWELLING

TAX BILL

Location: 71 SCHOOL ST

EVANS MARCIA 1450 KING HILL ROAD READSBORO VT 05350 
 SPAN # 513-161-10420
 SCL CODE: 161

 TOTAL PARCEL ACRES
 0.08

FOR INCOME TAX PURPOSES

ASSESSED V	ALUE	NONHOMESTEAD
REAL	105,600	105,600
TOTAL TAXABLE VALUE	105,600	105,600
GRAND LIST VALUES	1,056.00	1,056.00
MUNICIPAL	TAXES	EDUCATION TAXES

	MUNICIPAL TAXES								ED	JCATIO	I NC	'AXES			
TAX RATE NAME	TAX RATE	x GRAND	LIST =	TAXES	TAX	RATE	NAME		TAX	RATE	×	GRAN	D LIST	=	TAXES
Municipal Local Agreement	1.0189 0.0103		66.00= 66.00=	1,075.95 10.88		OMESTE	AD EDU	JCATION		1.4391		x1	,056.00	=	1,519.69
								erse side calculati				1.			
					-	Payme	nts	TO	IATC	EDU	CAT	ION	TAX		1,519.69
					1		10/202			N STA					
					2	12/	10/202	:3	Ma				MARY Educa	tion	
	TOTAL MUNI	CIPAL T	AX	1,086.83	3	03/	10/202	4	Ų	TOTA	_		Educa		i 2,606.52
π	UNICIPAL STAT	TE PAYME	NT		4	05/	10/202	TOTAL	ST	ATE P	AYM	ENT			
	MUNICIPAL NE	TAX D	JE			337	10,202	l l	AL 1	ET T	AX	DUE			

#### DETACH THE STUBS BELOW AND RETURN WITH YOUR PAYMENT

## TOWN OF READSBORO TAX YEAR 023-2024

1ST PAYMENT DUE

09/10/2023

OWNER NAME

EVANS MARCIA

PARCEL ID

VSCL215.

AMOUNT
DUE

AMOUNT
PAID

Bal
Due

## TOWN OF READSBORO TAX YEAR 023-2024

_	
2NE	PAYMENT DUE
12/	10/2023
	OWNER NAME
EVANS N	MARCIA
	PARCEL ID
VSCL215	5.
AMOUNT	
DUE	
AMOUNT	0.00
PAID	0.00
Bal	
Due	
_	

## TOWN OF READSBORO TAX YEAR023-2024

3RD PAYMENT DUE

03/10/2024

OWNER NAME

EVANS MARCIA

PARCEL ID

VSCL215.

AMOUNT
DUE

AMOUNT
PAID

Bal
Due

4TH	PAYMENT	DUE `
05.	/10/2024	
C	WNER NAM	C
EVANS MA	RCIA	
	PARCEL II	)
VSCL215.		
AMOUNT		
DUE		
AMOUNT		0.00
PAID		0.00
Bal		
Due		









## TOWN OF READSBORO

## PO BOX 187

## READSBORO VT 05350 clerk@readsborovt.org (802) 423-5405

Turn over to the new owner if you have sold this property.

 PARCEL ID
 BILL DATE
 TAX YEAR

 T23X610.
 07/18/2023
 2023-2024

TAXES UNPAID AFTER THE DUE DATE ARE DELINQUENT. MAXIMUM INTEREST AS ALLOWED BY LAW WILL BE CHARGED IN ADDITION TO A COLLECTORS FEE OF 8%. YOUR COOPERATION IS GREATLY APPRECIATED.

Description: LAND & DWELLING Location: 1450 KING HILL RD

TAX BILL

EVANS MARCIA C 1450 KING HILL ROAD READSBORO VT 05350 
 SPAN # 513-161-10266
 SCL CODE: 161

 TOTAL PARCEL ACRES
 20.70

FOR INCOME TAX PURPOSES

ASSESSED '	VALUE		NONHOMESTEAD
REAL	266,300		266,300
TOTAL TAXABLE VALUE	266,300		266,300
GRAND LIST VALUES	2,663.00		2,663.00
MUNICIPAL	TAXES		EDUCATION TAXES
TAX RATE NAME TAX RAT	E x GRAND LIST =	TAXES TAX RATE NAME	TAX RATE x GRAND LIST = TAXES

MUNICIPAL TAXES								ות	UCATIO	ለ ጥኢኒዮ	<u>-</u>		= <
TAX RATE NAME	TAX RATE	x GRAND	T.TST =	TAXES	ТΑХ	RATE	NAME:		RATE		ND LIST	' = TAX	ES
Municipal Local Agreement	1.0189	x2,6	63.00= 63.00=	2,713.33				JCATION	1.4391		2,663.00		
								erse side for calculation					
						Payme			L EDUC			3,832.	.32
					1	09/	10/202	EDUCATION EDUCATION					
					2	12/	10/202				MMARY		
					3	03/	10/202		lunici	pal +	Educa		
	TOTAL MUNI	CIPAL T	AX	2,740.76	J	03/	10/202	.4	TOTA	L TAX		6,573.	.08
M	NICIPAL STAT	TE PAYME	NT		4	05/	10/202	TOTAL ST	ATE PA	YMENT	'		
	MUNICIPAL NE	TAX D	UE					TOTAL	NET TA	X DUE			

#### DETACH THE STUBS BELOW AND RETURN WITH YOUR PAYMENT

## TOWN OF READSBORO TAX YEAR 023-2024

1ST	PAYMENT	DUE				
09/1	10/2023					
(	OWNER NAME					
EVANS MA	RCIA C					
	PARCEL II	)				
г23Х610.						
AMOUNT						
DUE						
TUNOMA		0.00				
PAID		0.00				
Bal						
Due		)				

## TOWN OF READSBORO TAX YEAR 023-2024

0375					
2NL	PAYMENT DUE				
12/	10/2023				
	OWNER NAME				
EVANS N	MARCIA C				
	PARCEL ID				
T23X610	T23X610.				
AMOUNT					
DUE					
AMOUNT	0.00				
PAID	<b>0.</b> 00				
Bal					
Due	<i></i>				

## TOWN OF READSBORO TAX YEAR023-2024

3RI	PAYMENT DUE					
03,	03/10/2024					
	OWNER NAME					
EVANS M	ARCIA C					
	PARCEL ID					
T23X61	T23X610.					
AMOUNT						
DUE						
AMOUNT	0.00					
PAID	0.00					
Bal						
Due						

<b>4</b> TH	PAYMENT	DUE		
05/10/2024				
OWNER NAME				
EVANS MARCIA C				
	PARCEL II	)		
T23X610.	T23X610.			
AMOUNT				
DUE				
AMOUNT		0.00		
PAID		0.00		
Bal				
Due				









## TOWN OF READSBORO

## PO BOX 187

### READSBORO VT 05350 clerk@readsborovt.org (802) 423-5405

Turn over to the new owner if you have sold this property.

PARCEL ID BILL DATE TAX YEAR JEMN503. 07/18/2023 2023-2024

TAXES UNPAID AFTER THE DUE DATE ARE DELINQUENT. MAXIMUM INTEREST AS ALLOWED BY LAW WILL BE CHARGED IN ADDITION TO A COLLECTORS FEE OF 8%. YOUR COOPERATION IS GREATLY APPRECIATED.

Description: LAND & DWELLING Location: 59 EAST MAIN ST

TAX BILL

EVANS MARCIA C 1451 KING HILL ROAD READSBORO VT 05350

ASSESSED VALUE

TOTAL MUNICIPAL TAX

MUNICIPAL STATE PAYMENT

MUNICIPAL NET TAX DUE

SPAN # 513-161-10683 SCL CODE: 161 TOTAL PARCEL ACRES 0.15

FOR INCOME TAX PURPOSES

NONHOMESTEAD

REAL		140,400						140,	400
TOTAL TAXABLE	VALUE	140,400						140,	400
GRAND LIST	VALUES	1,404.00						1,404	.00
TAX RATE NAME	MUNICIPAL T	AXES x GRAND LIST =	TAXES	TAX	RATE NAME		UCATIO RATE	N TAXES x GRAND LIST	= TAXES
Municipal 1.018	1.0189 0.0103	x1,404.00= x1,404.00=	1,430.52 14.46		OMESTEAD EDUC	ATION	1.4391	x1,404.00=	= 2,020.50
						rse side for calculation :			
					Payments	TOTA	L EDUC	CATION TAX	2,020.50
				1	09/10/2023			TE PAYMENT ET TAX DUE	
				2	12/10/2023	M		AX SUMMARY pal + Educa	tion
			1 444 00	3	03/10/2024	<b></b>		AL TAX	3,465.48

#### DETACH THE STUBS BELOW AND RETURN WITH YOUR PAYMENT

1,444.98

#### TOWN OF READSBORO **TAX YEAR** 023-2024

_				
1ST	PAYMENT	DUE		
09/10/2023				
OWNER NAME				
EVANS MARCIA C				
PARCEL ID				
VEMN503.				
AMOUNT				
DUE				
TUUOMA		0.00		
PAID				
Bal				
Due				

#### TOWN OF READSBORO TAX YEAR 023-2024

2NE	PAYMENT DUE			
12/10/2023				
OWNER NAME				
EVANS N	MARCIA C			
PARCEL ID				
VEMN503.				
AMOUNT				
DUE				
AMOUNT	0.00			
PAID	0.00			
Bal				
Due				

#### TOWN OF READSBORO TAX YEAR023-2024

05/10/2024

TOTAL STATE PAYMENT

TOTAL NET TAX DUE

3RI	PAYMENT DUE		
03/10/2024			
OWNER NAME			
EVANS M	ARCIA C		
	PARCEL ID		
VEMN503.			
AMOUNT			
DUE			
AMOUNT	0.00		
PAID	0.00		
Bal			
Due			

<b>4</b> TH	PAYMEN	1T	DUE		
05/10/2024					
C	OWNER NAME				
EVANS MA	RCIA C				
PARCEL ID					
VEMN503.					
TRUOMA					
DUE					
AMOUNT			0.00		
PAID			0.00		
Bal					
Due					









### TOWN OF READSBORO

### PO BOX 187

#### READSBORO VT 05350 clerk@readsborovt.org (802) 423-5405

Turn over to the new owner if you have sold this property.

 PARCEL ID
 BILL DATE
 TAX YEAR

 VSCL204.
 07/18/2023
 2023-2024

TAXES UNPAID AFTER THE DUE DATE ARE DELINQUENT. MAXIMUM INTEREST AS ALLOWED BY LAW WILL BE CHARGED IN ADDITION TO A COLLECTORS FEE OF 8%. YOUR COOPERATION IS GREATLY APPRECIATED.

Description: LAND & DWELLING

TAX BILL

Location: 84 SCHOOL ST

EVANS MARCIA C 1450 KING HILL ROAD READSBORO VT 05350 
 SPAN # 513-161-10498
 SCL CODE: 161

 TOTAL PARCEL ACRES
 0.31

FOR INCOME TAX PURPOSES

ASSESSED V	ALUE	NONHOMESTEAD
REAL	142,000	142,000
TOTAL TAXABLE VALUE	142,000	142,000
GRAND LIST VALUES	1,420.00	1,420.00
MINTCTPAT.	TAXES	EDUCATION TAXES

	MUNICIPAL T	AVEC						777	TICAMITO	NT MXVDC		
<b>,</b>					EDUCATION TAXES							
TAX RATE NAME	TAX RATE	x GRAND	LIST =	TAXES	TAX	RATE	NAME	TAX	RATE	x GRAN	ID LIST	= TAXES
Municipal	1.0189	x1,4	20.00=	1,446.81								
Local Agreement	0.0103		20.00=		NONH	OMESTE	AD EDU	JCATION	1.4391	x1	,420.00=	2,043.52
3		•							1.1031		, 120.00	2,010.02
								erse side for				
						ta:	x rate	calculation	informat	cion.		
						Payme	nts	TOTA	L EDUC	CATION	TAX	2,043.52
					1	09/	10/202	3 EDUCATIO	N STAT	CE PAY	<b>MENT</b>	
					_	,	,		TON NE	TAX	DUE	
					2	12/	10/202	23	11	AX SUI	MMARY	
								M	unici	pal +	Educat	ion
					3	03/	10/202					
	TOTAL MUNI	CIPAL T	AX	1,461.44					TOTA	L TAX		3,504.96
м	UNICIPAL STAT				1	/	/	TOTAL ST	ATE PA	AYMENT		
H					4	05/	10/202					
	MUNICIPAL NE	TAX D	UE					TOTAL	NET TA	XX DUE		

#### DETACH THE STUBS BELOW AND RETURN WITH YOUR PAYMENT

## TOWN OF READSBORO TAX YEAR 023-2024

_							
1ST	PAYMENT	DUE					
09/2	10/2023						
OWNER NAME							
EVANS MARCIA C							
PARCEL ID							
VSCL204.							
AMOUNT							
DUE							
TUUOMA		0.00					
PAID		0.00					
Bal							
Due							

## TOWN OF READSBORO TAX YEAR 023-2024

2NE	PAYMENT DUE						
12/10/2023							
OWNER NAME							
EVANS MARCIA C							
PARCEL ID							
VSCL204	1.						
AMOUNT							
DUE							
AMOUNT	0.00						
PAID	0:00						
Bal							
Due							

## TOWN OF READSBORO TAX YEAR023-2024

PAYMENT DUE								
/10/0004								
03/10/2024								
OWNER NAME								
ARCIA C								
PARCEL ID								
1.								
0.00								
0.00								
7								

<b>4</b> TH	PAYMENT	DUE
05	/10/2024	
0	WNER NAM	2
EVANS MA	RCIA C	
	PARCEL II	)
VSCL204		
AMOUNT		
DUE		
AMOUNT		0.00
PAID		0.00
Bal		
Due		









123009073

### TOWN OF READSBORO

### PO BOX 187

#### READSBORO VT 05350 clerk@readsborovt.org (802) 423-5405

Turn over to the new owner if you have sold this property.

 PARCEL ID
 BILL DATE
 TAX YEAR

 T06X390.
 07/18/2023
 2023-2024

TAXES UNPAID AFTER THE DUE DATE ARE DELINQUENT. MAXIMUM INTEREST AS ALLOWED BY LAW WILL BE CHARGED IN ADDITION TO A COLLECTORS FEE OF 8%. YOUR COOPERATION IS GREATLY APPRECIATED.

Description: LAND & DWELLING

TAX BILL

Location: 825 CASE LANE

EVANS MARK 825 CASE LANE READSBORO VT 05350 
 SPAN # 513-161-10782
 SCL CODE: 161

 TOTAL PARCEL ACRES
 52.70

FOR INCOME TAX PURPOSES

ASSESSED V	ALUE	NONHOMESTEAD
REAL	382,400	382,400
TOTAL TAXABLE VALUE	382,400	302 400
TOTAL TAXABLE VALUE	302,400	382,400
GRAND LIST VALUES	3,824.00	3,824.00
MUNICIPAL	TAXES	EDUCATION TAXES

$\succeq$				F:1	UCATIO	N TAXE	5		= <				
TAX RATE NAME	MUNICIPAL TAX RATE	x GRAND	LIST =	TAXES	TAX	RATE	NAME		RATE		ND LIST	. = TA	AXES
Municipal Local Agreement	1.0189 0.0103		24.00= 24.00=	3,896.25 39.39		OMESTE	AD EDU	JCATION	1.4391	х	3,824.00	)= 5,50	03.12
								verse side for e calculation					
						Payme	nts	TOTA	L EDUC	ATION	TAX	5,50	3.12
					1	09/	10/202		TATE NOI!				
					2	12/	10/202	_			MMARY		
					3	03/	10/202		lunici	pal +	Educa		
	TOTAL MUNI	CIPAL T	AX	3,935.64	3	03/	10/202	.4	TOTA	L TAX		9,438	8.76
MU	JNICIPAL STAT	E PAYME	NT		4	05/	10/202	TOTAL ST	ATE PA	YMENT			
	MUNICIPAL NE	TAX D	UE						NET TA	X DUE			

#### DETACH THE STUBS BELOW AND RETURN WITH YOUR PAYMENT

## TOWN OF READSBORO TAX YEAR 023-2024

1ST	PAYMENT	DUE					
09/	10/2023						
OWNER NAME							
EVANS MARK							
PARCEL ID							
T06X390.							
AMOUNT							
DUE							
AMOUNT		0.00					
PAID							
Bal							
Due							

## TOWN OF READSBORO

**TAX YEAR** 023-2024

2NE	PAYMENT DUE							
12/10/2023								
OWNER NAME								
EVANS MARK								
	PARCEL ID							
T06X390	).							
AMOUNT	_							
DUE								
TRUOMA	0.00							
PAID	0.00							
Bal								
Due								

## TOWN OF READSBORO TAX YEAR023-2024

O3/10/2024

OWNER NAME

EVANS MARK

PARCEL ID

T06X390.

AMOUNT
DUE

AMOUNT
PAID

Bal
Due

## **TOWN OF READSBORO TAX YEAR** 2023-2024

OS/10/2024

OWNER NAME

EVANS MARK

PARCEL ID

T06X390.

AMOUNT
DUE

AMOUNT
PAID

Bal
Due









## TOWN OF READSBORO

### PO BOX 187

### READSBORO VT 05350 clerk@readsborovt.org (802) 423-5405

Turn over to the new owner if you have sold this property.

 PARCEL ID
 BILL DATE
 TAX YEAR

 ALPS010.013
 07/18/2023
 2023-2024

TAXES UNPAID AFTER THE DUE DATE ARE DELINQUENT. MAXIMUM INTEREST AS ALLOWED BY LAW WILL BE CHARGED IN ADDITION TO A COLLECTORS FEE OF 8%. YOUR COOPERATION IS GREATLY APPRECIATED.

Description: LAND

Location: LEBENSDORF LANE

TAX BILL

FALLAW MICHAEL L 1309 S MONTANA BOZEMAN MT 59715 
 SPAN # 513-161-10096
 SCL CODE: 161

 TOTAL PARCEL ACRES
 2.00

FOR INCOME TAX PURPOSES

ASSESSED V	ALUE	NONHOMESTEAD
REAL	11,200	11,200
TOTAL TAXABLE VALUE	11,200	11,200
GRAND LIST VALUES	112.00	112.00

MUNICIPAL TAXES								El	UCATIO	N TAXE	S	
TAX RATE NAME	TAX RATE	x GRAND	LIST =	TAXES	TAX	RATE	NAME	TAX	RATE	x GRA	AND LIST =	TAXES
Municipal	1.0189	x1	12.00=	114.11								
Local Agreement	0.0103	x1	12.00=	1.15	NONHO	OMESTE	AD EDU	CATION	1.4391		x112.00=	161.18
						-		erse side for calculation				
						Payme	nts	TOTA	L EDUC	CATION	TAX	161.18
					1	09/	10/202	3 EDUCATIO	N STA	re Pay	MENT	
								EDUCAT	ION NE	ET TA	C DUE	
					2	12/	10/202	3	11	AX SU	JMMARY	
									unici	pal +	- Education	
	TOTAL MUNI	CTDAT TO	יאע	115.26	3	03/	10/202	4	TOTA	L TAX	3	276.44
M	UNICIPAL STA			113.20	4			TOTAL ST	ATE P	AYMENT		
M	MUNICIPAL NE				-1	05/	10/202	4 TOTAL	NET T	אוזם א	7	
	MONICIPAL NE	I IAA D	OE					TOTAL	., 12	21. DOI	•	

#### DETACH THE STUBS BELOW AND RETURN WITH YOUR PAYMENT

## TOWN OF READSBORO TAX YEAR 023-2024

$\overline{}$		$\overline{}$
1ST	PAYMENT	DUE
09/	10/2023	
(	OWNER NAM	Œ
FALLAW M	ICHAEL L	
	PARCEL II	)
ALPS010.	013	
AMOUNT		
DUE		
TUNOMA		0.00
PAID		0.00
Bal		
Due		,

## TOWN OF READSBORO TAX YEAR 023-2024

2NIF	PAYMENT D	TIE .
ZNL	PAIMENT D	OE-
12/	10/2023	
	OWNER NAME	
FALLAW	MICHAEL L	
	PARCEL ID	
ALPS010	0.013	
AMOUNT		
DUE		
TRUOMA		0.00
PAID		
Bal		
Due		

## TOWN OF READSBORO TAX YEAR023-2024

3RI	PAYMENT DUE						
03.	03/10/2024						
	OWNER NAME						
FALLAW	MICHAEL L						
	PARCEL ID						
ALPS01	0.013						
AMOUNT							
DUE							
AMOUNT	0.00						
PAID	0.00						
Bal							
Due							

<b>4</b> TH	PAYMENT DUE						
05/10/2024							
C	WNER NAME						
FALLAW M	ICHAEL L						
	PARCEL ID						
ALPS010.	.013						
AMOUNT							
DUE							
AMOUNT	0.00						
PAID	0.00						
Bal							
Due							











## TOWN OF READSBORO

#### PO BOX 187

#### READSBORO VT 05350 clerk@readsborovt.org (802) 423-5405

Turn over to the new owner if you have sold this property.

PARCEL ID BILL DATE TAX YEAR DH0X012. 07/18/2023 2023-2024

TAXES UNPAID AFTER THE DUE DATE ARE DELINQUENT. MAXIMUM INTEREST AS ALLOWED BY LAW WILL BE CHARGED IN ADDITION TO A COLLECTORS FEE OF 8%. YOUR COOPERATION IS GREATLY APPRECIATED.

Description: LAND & DWELLING Location: 466 RUE MADELINE

TAX BILL

FARRANCE JEFFREY A FARRANCE MICHELE A 466 RUE MADELINE READSBORO VT 05350

HOUSESITE TAX INFORMATION SPAN # 513-161-10014 SCL CODE: 161 1.00 TOTAL PARCEL ACRES HOUSESITE VALUE 120,800 HOUSESITE EDUCATION TAX 1,599.03 HOUSESITE MUNICIPAL TAX 1,243.25 HOUSESITE TOTAL TAX 2,842.28

FOR INCOME TAX PURPOSES

	ASSESSED VA	LUE		HOMESTEA	D			
REAL		120,800		120,800				
TOTAL TAXABLE	VALUE	120,800		120,800				
GRAND LIST	VALUES	1,208.00		1,208.00				
TAX RATE NAME	MUNICIPAL TAX RATE	AXES x GRAND LIST =	TAXES	TAX RATE NAME	EDU TAX 1	CATION RATE 2	TAXES  K GRAND LIST =	TAXES
Municipal Local Agreement	1.0189 0.0103	x1,208.00= x1,208.00=	1,230.81 12.44	HOMESTEAD EDUCATIO	N 1	.3237	x1,208.00=	1,599.03
					se side for e alculation in			
				Payments 1 09/10/2023	TOTAL EDUCATION		TION TAX	1,599.03
				09/10/2023			TAX DUE	
				2 12/10/2023	Mu		X SUMMARY al + Educati	on
	TOTAL MUNI	CIDAI MAY	1,243.25	3 03/10/2024		TOTAL		2,842.28
M	UNICIPAL STAT		1,243.23	4 05/10/2024	TOTAL STA	TE PAY	MENT	
	MUNICIPAL NE	T TAX DUE		15/10/2021	TOTAL N	ET TAX	DUE	
	DET	י ארש ששי שימי	BELOW AND	PETTION WITT VO	ID DAVMENT			

TOWN OF READSBORO **TAX YEAR** 023-2024

1ST	PAYMENT D	UE
09/1	.0/2023	
C	WNER NAME	
FARRANCE	JEFFREY A	
I	PARCEL ID	
DH0X012.		
AMOUNT		
DUE		
TUUOMA		0.00
PAID		<b>0.</b> 00
Bal		
Due		

TOWN OF READSBORO **TAX YEAR** 023-2024

2ND	PAYMENT DUE
12/	10/2023
	OWNER NAME
FARRANC	CE JEFFREY A
	PARCEL ID
DH0X012	2.
AMOUNT	
DUE	
TRUOMA	0.00
PAID	0.00
Bal	_
Due	

TOWN OF READSBORO **TAX YEAR**023-2024

3RI	PAYMENT DUE
03.	/10/2024
	OWNER NAME
FARRANC	E JEFFREY A
	PARCEL ID
DH0X01	2.
AMOUNT	
DUE	
TUNOMA	0.00
PAID	0.00
Bal	
Due	

<b>4</b> TH	PAYMEN'	r due
05.	/10/2024	
C	WNER NA	ME
FARRANCE	JEFFREY A	A
	PARCEL :	[D
DH0X012.	,	
TRUOMA		
DUE		
AMOUNT		0.00
PAID		0.00
Bal		
Due		











### TOWN OF READSBORO

### PO BOX 187

### READSBORO VT 05350 clerk@readsborovt.org (802) 423-5405

Turn over to the new owner if you have sold this property.

 PARCEL ID
 BILL DATE
 TAX YEAR

 ALPS030.098
 07/18/2023
 2023-2024

TAXES UNPAID AFTER THE DUE DATE ARE DELINQUENT. MAXIMUM INTEREST AS ALLOWED BY LAW WILL BE CHARGED IN ADDITION TO A COLLECTORS FEE OF 8%. YOUR COOPERATION IS GREATLY APPRECIATED.

Description: LAND & DWELLING Location: 194 BERGWELT LANE

TAX BILL

FARRELL KELLY J 12 MANCHESTER STREET WARWICK RI 02888-0000 

 SPAN # 513-161-10160
 SCL CODE: 161

 TOTAL PARCEL ACRES
 6.10

FOR INCOME TAX PURPOSES

ASSESSED V	ALUE		NONHOMESTEAD
REAL	125,600		125,600
TOTAL TAXABLE VALUE	125,600		125,600
GRAND LIST VALUES	1,256.00		1,256.00
MUNICIPAL	TAXES		EDUCATION TAXES
TAX RATE NAME TAX RATE	x GRAND LIST =	TAXES TAX RATE NAME	TAX RATE x GRAND LIST = TAXES

MUNICIPAL TAXES									ED	UCATIO	I NC	'AXES	5		
TAX RATE NAME	TAX RATE	x GRANI	LIST =	TAXES	TAX	RATE	NAME		TAX	RATE	x	GRAN	D LIST	! =	TAXES
Municipal Local Agreement	1.0189 0.0103		256.00= 256.00=	1,279.71 12.94		OMESTE	AD EDU	CATION		1.4391	=	x1	,256.00	)=	1,807.51
								erse side calculat				n <b>.</b>			
						Payme	nts		OTA	L EDU	CAT	ION	TAX		1,807.51
					1	09/	10/202			N STA ION N					
					2	12/	10/202	3	Mi				MARY Educ		1
	TOTAL MUN	ICIPAL	TAX	1,292.65	3	03/	10/202			TOT	AL '	TAX			3,100.16
MΩ	UNICIPAL STA	TE PAYM	ENT		4	05/	10/202	TOTAI	ST	ATE P	AYM	ENT			
	MUNICIPAL N	ET TAX	DUE					TOT	'AL I	NET T	AX	DUE			

#### DETACH THE STUBS BELOW AND RETURN WITH YOUR PAYMENT

## TOWN OF READSBORO TAX YEAR 023-2024

15T	PAYMENT	DUE			
09/	10/2023				
(	OWNER NAM	Œ			
FARRELL	KELLY J				
	PARCEL II	)			
ALPS030.098					
TUUOMA					
DUE					
THUUMA		0.00			
PAID		0.00			
Bal					
Due					

## TOWN OF READSBORO TAX YEAR 023-2024

-		
PAYME	INT	DUE
10/202	23	
OWNER	NAM	Œ
KELLY	J	
PARCE	LI	D
0.098		
		0.00
		0.00
	10/202 OWNER KELLY PARCE	OWNER NAM. KELLY J PARCEL II

## TOWN OF READSBORO TAX YEAR023-2024

3RI	PAYMENT DUE
03,	/10/2024
	OWNER NAME
FARRELL	KELLY J
	PARCEL ID
ALPS03	0.098
AMOUNT	
DUE	
AMOUNT	0.00
PAID	0.00
Bal	_
Due	

<b>4</b> TH	I PAYM	ENT	DUE	
05	/10/20	24		
C	WNER	MAM	C	
FARRELL	KELLY 3	J		
	PARCE	L II	)	
ALPS030	.098			
TRUOMA				
DUE				
AMOUNT			0.00	
PAID			0.00	
Bal				
Due				











## TOWN OF READSBORO

#### PO BOX 187

#### READSBORO VT 05350 clerk@readsborovt.org (802) 423-5405

Turn over to the new owner if you have sold this property.

PARCEL ID BILL DATE TAX YEAR T16X675. 07/18/2023 2023-2024

TAXES UNPAID AFTER THE DUE DATE ARE DELINQUENT. MAXIMUM INTEREST AS ALLOWED BY LAW WILL BE CHARGED IN ADDITION TO A COLLECTORS FEE OF 8%. YOUR COOPERATION IS GREATLY APPRECIATED.

Description: LAND & DWELLING Location: 713 SHIPPEE HILL RD

TAX BILL

TOTAL PARCEL ACRES

SPAN # 513-161-10875 SCL CODE: 161 3.50

FEDERAL NATIONAL MORTGAGE GRANITE PARK VII

5600 GRANITE PKWY PLANO TX 75024

FOR INCOME TAX PURPOSES

ASSESSED V	ALUE	NONHOMESTEAD
REAL	119,600	119,600
TOTAL TAXABLE VALUE	119,600	119,600
GRAND LIST VALUES	1,196.00	1,196.00

	MUNICIPAL T	AXES						ΕĎ	UCATIO	N TAXES	3	
TAX RATE NAME	TAX RATE	x GRAND	LIST =	TAXES	TAX	RATE	NAME	TAX	RATE	x GRAN	ND LIST =	TAXES
Municipal	1.0189		96.00=	1,218.60								
Local Agreement	0.0103	x1,1	96.00=	12.32	NONH	OMESTE	AD EDU	CATION	1.4391	x1	1,196.00=	1,721.16
						-		erse side for calculation i				
						Payme	nts	TOTA	L EDUC	CATION	TAX	1,721.16
					1	09/	10/202	3 EDUCATIO	N STAT	CE PAYI	MENT	
								EDUCAT	ION NE	TAX	DUE	
					2	12/	10/202	3	11,	AX SUI	MMARY	
									unici	pal +	Educat	ion
	TOTAL MUNI	CTDAT TO	7 V	1,230.92	3	03/	10/202	4	TOTA	L TAX		2,952.08
м	UNICIPAL STA			1,230.32	4	/		TOTAL ST	ATE PA	AYMENT		
171	MUNICIPAL NE				7	05/	10/202	TOTAL	NET TA	X DUE		
	HONICII NI	11 11M1 D										

#### DETACH THE STUBS BELOW AND RETURN WITH YOUR PAYMENT

#### TOWN OF READSBORO **TAX YEAR** 023-2024

1ST PAYMENT DUE 09/10/2023 OWNER NAME FEDERAL NATIONAL MORTGAGE PARCEL ID T16X675. TUUOMA DUE THUUNA 0.00 PAID Bal

#### TOWN OF READSBORO **TAX YEAR** 023-2024

2NE	PAYMENT DUE			
12/	10/2023			
	OWNER NAME			
FEDERAI	L NATIONAL MORTGAGE			
	PARCEL ID			
T16X675	T16X675.			
AMOUNT				
DUE				
TUUOMA	0.00			
PAID	0.00			
Bal				
Due				

#### TOWN OF READSBORO **TAX YEAR**023-2024

3RI	PAYMENT DUE
03,	/10/2024
	OWNER NAME
FEDERAL	NATIONAL MORTGAGE
	PARCEL ID
T16X67	5.
AMOUNT	
DUE	
AMOUNT	0.00
PAID	0.00
Bal	
Due	

### TOWN OF READSBORO **TAX YEAR** 2023-2024

<b>4</b> TH	PAYMENT DUE
05	/10/2024
0	WNER NAME
FEDERAL	NATIONAL MORTGAGE
	PARCEL ID
T16X675	•
TRUOMA	
DUE	
TRUOMA	0.00
PAID	0.00
Bal	
Due	



Due









## TOWN OF READSBORO

#### PO BOX 187

#### READSBORO VT 05350 clerk@readsborovt.org (802) 423-5405

Turn over to the new owner if you have sold this property.

PARCEL ID BILL DATE TAX YEAR ALPS010.076 07/18/2023 2023-2024

TAXES UNPAID AFTER THE DUE DATE ARE DELINQUENT. MAXIMUM INTEREST AS ALLOWED BY LAW WILL BE CHARGED IN ADDITION TO A COLLECTORS FEE OF 8%. YOUR COOPERATION IS GREATLY APPRECIATED.

Description: LAND & DWELLING Location: 508 ALPENDORF AVE

TAX BILL

FIELD MARK A. 508 ALPENDORF AVENUE READSBORO VT 05350

HOUSESITE TAX INFORMATION SPAN # 513-161-10489 SCL CODE: 161 TOTAL PARCEL ACRES 2.20 HOUSESITE VALUE 269,900 HOUSESITE EDUCATION TAX 3,572.67 HOUSESITE MUNICIPAL TAX 2,777.81 HOUSESITE TOTAL TAX 6,350.48

FOR INCOME TAX PURPOSES

					TON INCOME TAX TON OSES	
	ASSESSED VAL	UE		HOMESTEA	D .	
REAL		270,400		270,400		
TOTAL TAXABLE	VALUE	270,400		270,400		
GRAND LIST	VALUES	2,704.00		2,704.00		
	MUNICIPAL TA	XES			EDUCATION TAXES	$\longrightarrow$
TAX RATE NAME	TAX RATE	k GRAND LIST =	TAXES	TAX RATE NAME	TAX RATE x GRAND LIST =	TAXES
Municipal Local Agreement	1.0189 0.0103	x2,704.00= x2,704.00=	2,755.11 27.85	HOMESTEAD EDUCATION	ON 1.3237 x2,704.00=	3,579.28
					se side for education calculation information.	
				Payments	TOTAL EDUCATION TAX	3,579.28
				1 09/10/2023	EDUCATION STATE PAYMENT	
				03/10/2023	EDUCATION NET TAX DUE	
				2 12/10/2023	TAX SUMMARY	
					Municipal + Educati	on
				3 03/10/2024	TOTAL TAX	6,362.24
	TOTAL MUNIC		2,782.96			0,502.24
М	UNICIPAL STATI			4 05/10/2024	TOTAL STATE PAYMENT	
	MUNICIPAL NET	TAX DUE			TOTAL NET TAX DUE	
	DET	ארט שטע פשוועפ	BELOW AND	PETTION WITH VO	IID DAVMENT	

#### TOWN OF READSBORO **TAX YEAR** 023-2024

1ST	PAYMENT	DUE	
09/	10/2023		
	OWNER NAM	Œ	
FIELD MA	RK A.		
	PARCEL II	)	
ALPS010.076			
AMOUNT			
DUE			
TUNOMA		0.00	
PAID			
Bal			
Due		,	

#### TOWN OF READSBORO TAX YEAR 023-2024

PAYMENT DUE
10/2023
OWNER NAME
MARK A.
PARCEL ID
0.076
0.00
)

#### TOWN OF READSBORO **TAX YEAR**023-2024

3RI	PAYMENT DUE			
03.	03/10/2024			
	OWNER NAME			
FIELD M	ARK A.			
	PARCEL ID			
ALPS01	ALPS010.076			
AMOUNT				
DUE				
AMOUNT	0.00			
PAID	0.00			
Bal				
Due				

<b>4</b> TH	PAY	MENT	DUE			
05/10/2024						
O	WNER	NAM	E			
FIELD MA	RK A.					
	PARCI	EL I	D			
ALPS010	.076					
AMOUNT						
DUE						
AMOUNT			0.0	١.		
PAID			0.0	, 0		
Bal						
Due						











## TOWN OF READSBORO

#### PO BOX 187

#### READSBORO VT 05350 clerk@readsborovt.org (802) 423-5405

Turn over to the new owner if you have sold this property.

PARCEL ID BILL DATE | TAX YEAR T14X620. 07/18/2023 2023-2024

TAXES UNPAID AFTER THE DUE DATE ARE DELINQUENT. MAXIMUM INTEREST AS ALLOWED BY LAW WILL BE CHARGED IN ADDITION TO A COLLECTORS FEE OF 8%. YOUR COOPERATION IS GREATLY APPRECIATED.

Description: LAND Location: TURNER RD

TAX BILL

FINNERAN ETHAN & KATHY 221 WEST 82ND ST APT 1A NEW YORK NY 10024-5406 SPAN # 513-161-10871 SCL CODE: 161 TOTAL PARCEL ACRES 7.76

FOR INCOME TAX PURPOSES

ASSESSED	NONHOMESTEAD					
REAL	35 <b>,</b> 500				35,500	
TOTAL TAXABLE VALUE	35,500				35,500	
GRAND LIST VALUES	355.00				355.00	,
MUNICIPAL	TAXES			EDUCA	TION TAXES	$\overline{}$
ייאע סאיד אוא אויי איי איי איי איי	E & CDAND LIGH -	TAYES	TAY DATE MAME	ጥአህ ይአ	TE V CDAND T.TCT - T	PAYEC

MUNICIPAL TAXES									EDII	CATION	ΤΑΥΓ	<b>c</b>		$\longrightarrow$
TAX RATE NAME		x GRAND	LIST =	TAXES	TAX	RATE	NAME	•	TAX F			ND LI	ST =	TAXES
Municipal Local Agreement	1.0189 0.0103		55.00= 55.00=	361.70 3.66		OMESTE	AD EDU	JCATION	1	.4391		x355.	00=	510.88
								erse side : calculation						
						Payme	nts	TO	TAL	EDUC	ATION	TAX		510.88
					1	09/	10/202			STAT ON NE				
					2	12/	10/202	3		ı.V	X SU	MMAR	Y	
					2	02/	10/202	4	Mu	nicip	al +	Edu	cation	
	TOTAL MUNI	CIPAL T	AX	365.36	3	03/	10/202				L TAX			876.24
M	UNICIPAL STAT				4	05/	10/202							
	MUNICIPAL NE	T TAX D	UE					TOTA	AL NI	ET TA	X DUE	i		_

#### DETACH THE STUBS BELOW AND RETURN WITH YOUR PAYMENT

#### TOWN OF READSBORO **TAX YEAR** 023-2024

1ST	PAYMENT DUE
09/1	0/2023
C	WNER NAME
FINNERAN	ETHAN & KATHY
1	PARCEL ID
T14X620.	
AMOUNT	
DUE	
TUOMA	0.00
PAID	<b>0.00</b>
Bal	
Due	

## TOWN OF READSBORO

TAX YEAR 023-2024

2NE	PAYMENT DUE
12/	10/2023
	OWNER NAME
FINNERA	AN ETHAN & KATHY
	PARCEL ID
T14X620	).
AMOUNT	
DUE	
AMOUNT	0.00
PAID	
Bal	
Due	

#### TOWN OF READSBORO TAX YEAR023-2024

3RD PAYMENT DUE 03/10/2024 OWNER NAME FINNERAN ETHAN & KATHY PARCEL ID T14X620. AMOUNT DUE AMOUNT 0.00 PAID Bal Due

<b>4</b> TH	PAYMENT DUE				
05/10/2024					
C	WNER NAME				
FINNERAN	ETHAN & KATHY				
	PARCEL ID				
T14X620.	•				
AMOUNT					
DUE					
AMOUNT	0.00				
PAID	0.00				
Bal					
Due					







### TOWN OF READSBORO

### PO BOX 187

#### READSBORO VT 05350 clerk@readsborovt.org (802) 423-5405

Turn over to the new owner if you have sold this property.

 PARCEL ID
 BILL DATE
 TAX YEAR

 T14X600.
 07/18/2023
 2023-2024

TAXES UNPAID AFTER THE DUE DATE ARE DELINQUENT. MAXIMUM INTEREST AS ALLOWED BY LAW WILL BE CHARGED IN ADDITION TO A COLLECTORS FEE OF 8%. YOUR COOPERATION IS GREATLY APPRECIATED.

Description: LAND Location: TURNER RD

TAX BILL

FINNERAN ETHAN & KATHY
221 WEST 82ND ST APT 1A
NEW YORK NY 10024-5406

 SPAN # 513-161-10270
 SCL CODE: 161

 TOTAL PARCEL ACRES
 35.50

FOR INCOME TAX PURPOSES

		1011 111001111 11111 10111 0011
ASSESSED V	ALUE	NONHOMESTEAD
REAL	80,400	80,400
EXEMPTION		
LAND USE	73,100	73,100
TOTAL TAXABLE VALUE	7,300	7,300
GRAND LIST VALUES	73.00	73.00

	MUNICIPAL T	AXES			EDUCATION TAXES								
TAX RATE NAME	TAX RATE	x GRAND	LIST =	TAXES	TAX	RATE	NAME	TA	X RATE	x GR	AND LIST	r =	TAXES
Municipal	1.0189	х	73.00=	74.36									
Local Agreement	0.0103	х	73.00=	0.75	NONHO	MESTE	AD EDU	CATION	1.439	L	x73.00	0=	105.05
						-		erse side for calculation					
					1	Payme	nts	TOTA	AL EDU	CATIO	N TAX		105.05
					1	09/	10/202	3 EDUCATIO	ON STA	TE PA	YMENT		
								EDUCA!	rion n	ET TA	X DUE		
					2	12/	10/202	3		TAX S	UMMARY		
								R	funic:	ipal	+ Educ	ation	
	TOTAL MUNI	CTDAT TO	אי	75.11	3	03/	10/202	4	TOT	AL TA	K		180.16
М	UNICIPAL STAT			73.11	1			TOTAL S	TATE P	AYMEN	T		
M					4	05/	10/202	4 TOTAL	NET T	יזם עגי	<b>-</b>		
	MUNICIPAL NE	T TAX D	OE					TOTAL	MEI I	AA DU	Ľ		

#### DETACH THE STUBS BELOW AND RETURN WITH YOUR PAYMENT

## TOWN OF READSBORO TAX YEAR 023-2024

1ST	PAYMENT DUE
09/1	.0/2023
C	WNER NAME
FINNERAN	ETHAN & KATHY
1	PARCEL ID
T14X600.	
AMOUNT	
DUE	
THUOMA	0.00
PAID	0.00
Bal	
Due	

## TOWN OF READSBORO TAX YEAR 023-2024

2NE	PAYMENT DUE			
12/	10/2023			
	OWNER NAME			
FINNER	AN ETHAN & KATHY			
	PARCEL ID			
T14X600.				
AMOUNT				
DUE				
AMOUNT	0.00			
PAID				
Bal				
Due	/			

## TOWN OF READSBORO TAX YEAR023-2024

3RI	PAYMENT DUE					
03/10/2024						
	OWNER NAME					
FINNERA	N ETHAN & KATHY					
	PARCEL ID					
T14X60	0.					
AMOUNT						
DUE						
AMOUNT	0.00					
PAID	0.00					
Bal	_					
Due						

<b>4</b> TH	PAYMENT DU	<b>E</b>
05,	/10/2024	
C	WNER NAME	
FINNERAN	ETHAN & KATHY	
	PARCEL ID	
T14X600.		
AMOUNT		
DUE		
AMOUNT	0	.00
PAID	0.	. 0 0
Bal		
Due		









### TOWN OF READSBORO

### PO BOX 187

#### READSBORO VT 05350 clerk@readsborovt.org (802) 423-5405

Turn over to the new owner if you have sold this property.

PARCEL ID	BILL DATE	TAX YEAR
T09X150.	07/18/2023	2023-2024

TAXES UNPAID AFTER THE DUE DATE ARE DELINQUENT. MAXIMUM INTEREST AS ALLOWED BY LAW WILL BE CHARGED IN ADDITION TO A COLLECTORS FEE OF 8%. YOUR COOPERATION IS GREATLY APPRECIATED.

Description: LAND & DWELLING Location: 396 BOSLEY HILL RD

TAX BILL

FLORIANI ERIC FLORIANI ANN 219 TUNNEL STREET

READSBORO VT 05350

 SPAN # 513-161-10589
 SCL CODE: 161

 TOTAL PARCEL ACRES
 50.00

FOR INCOME TAX PURPOSES

ASSESSED V	ALUE	NONHOMESTEAD
REAL	163,600	163,600
EXEMPTION		
LAND USE	44,000	44,000
TOTAL TAXABLE VALUE	119,600	119,600
GRAND LIST VALUES	1,196.00	1,196.00

MUNICIPAL TAXES							EDUCATION TAXES						
TAX RATE NAME	TAX RATE	x GRAND	LIST =	TAXES	TAX	RATE	NAME		RATE		ND LIST	= TAXES	
Municipal Local Agreement	1.0189 0.0103		96.00= 96.00=	1,218.60 12.32	NONH	OMESTE.	AD EDU	JCATION	1.4391	х	1,196.00=	= 1,721.16	
					See reverse side for education tax rate calculation information.								
						Payme	nts	TOTA	L EDUC	CATION	TAX	1,721.16	
					1	09/	10/202	EDUCATION EDUCAT					
					2	12/	10/202	_			MMARY		
	TOTAL MUNI	CTDAT T	7.Y	1,230.92	3	03/	10/202			pal + L TAX	Educa	tion 2,952.08	
м	UNICIPAL STAT			1,230.72	4	05/:	10/202	TOTAL ST	ATE PA	YMENT	1		
	MUNICIPAL NE	TAX D	UE			30,	, 202	TOTAL	NET T	X DUE			

#### DETACH THE STUBS BELOW AND RETURN WITH YOUR PAYMENT

## TOWN OF READSBORO TAX YEAR 023-2024

$\overline{}$		
1ST	PAYMENT	DUE
09/1	0/2023	
	WNER NAM	Œ
FLORIANI	ERIC	
1	PARCEL II	)
T09X150.		
AMOUNT		
DUE		
TUOMA		0.00
PAID		0.00
Bal		
\Due		

## TOWN OF READSBORO TAX YEAR 023-2024

PAYME	NT	DUE
10/202	:3	
OWNER	NAM	Œ
NI ERIC		
PARCEI	LI	D
).		
		0.00
		0.00
	'10/202 OWNER NI ERIC PARCEI	PARCEL I

## TOWN OF READSBORO TAX YEAR023-2024

257	DAIMENIE DITE
3RI	PAYMENT DUE
03.	/10/2024
	OWNER NAME
FLORIAN	I ERIC
	PARCEL ID
T09X15	0.
AMOUNT	
DUE	
AMOUNT	0.00
PAID	0.00
Bal	
Due	

<b>4</b> TH	PAY	MENT	DUE	
05	/10/2	024		
C	WNER	NAM	E	
FLORIANI	ERIC			
	PARCI	EL I	D	
T09X150				
AMOUNT				
DUE				
AMOUNT			0.00	
PAID			0.00	
Bal				
Due				









## TOWN OF READSBORO

#### PO BOX 187

#### READSBORO VT 05350 clerk@readsborovt.org (802) 423-5405

Turn over to the new owner if you have sold this property.

PARCEL ID BILL DATE TAX YEAR VTNL029. 07/18/2023 2023-2024

TAXES UNPAID AFTER THE DUE DATE ARE DELINQUENT. MAXIMUM INTEREST AS ALLOWED BY LAW WILL BE CHARGED IN ADDITION TO A COLLECTORS FEE OF 8%. YOUR COOPERATION IS GREATLY APPRECIATED.

Description: LAND & DWELLING

TAX BILL

Location: 219 TUNNEL ST

FLORIANI ERIC FLORIANI ANN 219 TUNNEL ST

READSBORO VT 05350

HOUSESITE TAX INFORMATION

SPAN # 513-161-10277 SCL CODE: 161

0.24 TOTAL PARCEL ACRES

HOUSESITE VALUE 145,300

HOUSESITE EDUCATION TAX 1,923.34 HOUSESITE MUNICIPAL TAX 1,495.42

HOUSESITE TOTAL TAX 3,418.76

FOR INCOME TAX PURPOSES HOMESTEAD ASSESSED VALUE REAL 145,300 145,300 145,300 TOTAL TAXABLE VALUE 145,300 1,453.00 1,453.00 GRAND LIST VALUES

MUNICIPAL TAXES						EDUCATION TAXES						
TAX RATE NAME	TAX RATE	x GRAND	LIST =	TAXES	TAX	RATE	NAME	TAX	RATE	x GRA	ND LIST =	TAXES
Municipal Local Agreement	1.0189 0.0103		53.00= 53.00=	1,480.45 14.97	HOME	STEAD	EDUCAT	rion .	1.3237	х	:1,453.00=	1,923.34
					See reverse side for education tax rate calculation information.							
						Payme	ents	TOTAL	L EDUC	ATION	TAX	1,923.34
					1		10/202	EDUCATION EDUCAT:				
					2	12/	10/202				MMARY Educat	ion
	TOTAL MUNI	CIPAL T	'AX	1,495.42	3	03/	10/202	2.4	TOTA	L TAX		3,418.76
,	MUNICIPAL STAT MUNICIPAL NE				4	05/	10/202	TOTAL ST				,

#### DETACH THE STUBS BELOW AND RETURN WITH YOUR PAYMENT

#### TOWN OF READSBORO TAX YEAR 023-2024

1ST PAYMENT DUE 09/10/2023 OWNER NAME LORIANI ERIC PARCEL ID VTNL029. TUUOMA DUE TUUOMA 0.00 PAID Bal Due

## TOWN OF READSBORO

TAX YEAR 023-2024

				_				
2NE	PAY	MENT	DUE					
12/	10/2	023						
OWNER NAME								
FLORIA	FLORIANI ERIC							
	PARC	EL I	D					
VTNL029	9.							
AMOUNT								
DUE								
TRUOMA			0.00	)				
PAID			0.00					
Bal								
Due								

#### TOWN OF READSBORO TAX YEAR023-2024

3RD PAYMENT DUE 03/10/2024 OWNER NAME FLORIANI ERIC PARCEL ID VTNL029. AMOUNT DUE AMOUNT 0.00 PAID Bal Due

## TOWN OF READSBORO

TAX YEAR 2023-2024

PAYMENT	DUE `
/10/2024	
WNER NAM	Œ
ERIC	
PARCEL I	D
	0.00
	0.00
	/10/2024 DWNER NAM ERIC PARCEL I









## TOWN OF READSBORO

### PO BOX 187

### READSBORO VT 05350 clerk@readsborovt.org (802) 423-5405

Turn over to the new owner if you have sold this property.

PARCEL ID	BILL DATE	TAX YEAR
T23X650.	07/18/2023	2023-2024

TAXES UNPAID AFTER THE DUE DATE ARE DELINQUENT. MAXIMUM INTEREST AS ALLOWED BY LAW WILL BE CHARGED IN ADDITION TO A COLLECTORS FEE OF 8%. YOUR COOPERATION IS GREATLY APPRECIATED.

Description: LAND & DWELLING Location: 1153 KING HILL RD

TAX BILL

FOGARTY MATTHEW G FOGARTY MARY V 509 BOSTON STREET GUILFORD CT 06437 SPAN # 513-161-10541 SCL CODE: 161 TOTAL PARCEL ACRES 8.07

FOR INCOME TAX PURPOSES

	ASSESSED	VALUE					NONHOMESTEAD	
REAL		159 <b>,</b> 000					159,000	
TOTAL TAXABLE	VALUE	159,000					159,000	
GRAND LIST	VALUES	1,590.00					1,590.00	
	MUNICIPAL	L TAXES			ED	UCATIO	N TAXES	$\overline{}$
TAX RATE NAME	TAX RAT	TE x GRAND LIST =	TAXES	TAX RATE NAME	TAX	RATE	x GRAND LIST =	TAXES

	MUNICIPAL TAXES				EDUCATION TAXES										
TAX RATE NAME	TAX RATE	x GRANI	LIST =	TAXES	TAX	RATE	NAME		TAX	RATE	x	GRAI	ND LIS	T =	TAXES
Municipal Local Agreement	1.0189 0.0103		590.00= 590.00=	1,620.05 16.38		OMESTE.	AD EDU	JCATION		1.4391	L	x1	1,590.0	0=	2,288.17
								erse side calculat				1.			
						Payme	nts		OTA	L EDU	CAT	ION	TAX		2,288.17
					1	09/	10/202			N STA ION N					
					2	12/	10/202	3	Mi				MMARY Educ		n
	TOTAL MUN	ICIPAL	TAX	1,636.43	3	03/	10/202			TOT	AL	TAX			3,924.60
M	UNICIPAL STA	TE PAYM	ENT		4	05/	10/202	TOTAI	ST	ATE P	AYM	ENT			
	MUNICIPAL N	ET TAX	DUE					TOT	'AL	NET T	AX	DUE			

#### DETACH THE STUBS BELOW AND RETURN WITH YOUR PAYMENT

#### TOWN OF READSBORO **TAX YEAR** 023-2024

1ST	PAYMENT DUE
09/	10/2023
(	OWNER NAME
FOGARTY	MATTHEW G
	PARCEL ID
T23X650.	
AMOUNT	
DUE	
TUNOMA	981.15
PAID	701.13
Bal	
Due	,

#### TOWN OF READSBORO TAX YEAR 023-2024

	2025 2024
2NE	PAYMENT DUE
12/	10/2023
	OWNER NAME
FOGARTY	Y MATTHEW G
	PARCEL ID
T23X650	).
AMOUNT	
DUE	
TUUOMA	911.91
PAID	J11•J1
Bal	
Due	

#### TOWN OF READSBORO **TAX YEAR**023-2024

3RI	PAYMENT DUE
03.	/10/2024
	OWNER NAME
FOGARTY	MATTHEW G
	PARCEL ID
T23X65	0.
AMOUNT	
DUE	
AMOUNT	0.00
PAID	0.00
Bal	
Due	

<b>4</b> TH	PAYMENT	DUE					
05/10/2024							
OWNER NAME							
FOGARTY MATTHEW G							
PARCEL ID							
T23X650.							
AMOUNT							
DUE							
AMOUNT		0.00					
PAID		0.00					
Bal							
Due							







## TOWN OF READSBORO

## PO BOX 187

#### READSBORO VT 05350 clerk@readsborovt.org (802) 423-5405

Turn over to the new owner if you have sold this property.

 PARCEL ID
 BILL DATE
 TAX YEAR

 VJRV906.
 07/18/2023
 2023-2024

TAXES UNPAID AFTER THE DUE DATE ARE DELINQUENT. MAXIMUM INTEREST AS ALLOWED BY LAW WILL BE CHARGED IN ADDITION TO A COLLECTORS FEE OF 8%. YOUR COOPERATION IS GREATLY APPRECIATED.

Description: LAND & DWELLING Location: 56 JARVIS HILL RD

TAX BILL

FOR PAWS ONLY LLC 1450 KING HILL RD READSBORO VT 05350

ASSESSED VALUE

TOTAL MUNICIPAL TAX

MUNICIPAL STATE PAYMENT

MUNICIPAL NET TAX DUE

 SPAN # 513-161-10509
 SCL CODE: 161

 TOTAL PARCEL ACRES
 0.78

FOR INCOME TAX PURPOSES

NONHOMESTEAD

REAL		99,700				99,700	0
TOTAL TAXABLE	-	99,700				99,700	
GRAND LIST							
	MUNICIPAL T		<b></b>			ON TAXES	
TAX RATE NAME	TAX RATE	x GRAND LIST =	TAXES	TAX RATE NAME	TAX RATE	x GRAND LIST =	TAXES
Municipal Local Agreement	1.0189 0.0103	x997.00= x997.00=	1,015.83 10.27	NONHOMESTEAD EDUCATION	1.439	x997.00=	1,434.78
				See reverse s tax rate calcu			
				Payments		JCATION TAX	1,434.78

Payments
1 09/10/2023
EDUCATION STATE PAYMENT
EDUCATION NET TAX DUE

2 12/10/2023
TAX SUMMARY
Municipal + Education
TOTAL TAX 2,460.88

TOTAL STATE PAYMENT
TOTAL TAX DUE

1,026.10
TOTAL STATE PAYMENT
TOTAL TAX DUE

DETACH THE STUBS BELOW AND RETURN WITH YOUR PAYMENT

## TOWN OF READSBORO TAX YEAR 023-2024

_			
	1ST	PAYMENT	DUE
	09/1	.0/2023	
	C	WNER NAM	Œ
FOR	PAWS	ONLY LLC	
	I	PARCEL II	)
VJRV	7906.		
AM	TUUC		
D	UE		
AMO	UNT		0.00
PA	.ID		0.00
Ва	1		
Du	е		

## TOWN OF READSBORO TAX YEAR 023-2024

2NE	PAYM	ENT	DUE
12/	10/20	23	
	OWNER	NAM	ſΕ
FOR PAV	NS ONLY	LLC	
	PARCE	LI	D
VJRV90	5 <b>.</b>		
AMOUNT			
DUE			
AMOUNT			0.00
PAID			0.00
Bal			•
Due			

## TOWN OF READSBORO TAX YEAR023-2024

0.00

<b>4</b> TH	PAYM	ENT	DUE	
05	/10/20	24		
0	WNER	NAMI	Ē.	
FOR PAWS	ONLY I	LLC		
	PARCE	L II	)	
VJRV906				
AMOUNT				
DUE				
THUOMA			0.00	<b>1</b>
PAID			0.00	,
Bal				
Due				











### TOWN OF READSBORO

## PO BOX 187

### READSBORO VT 05350 clerk@readsborovt.org (802) 423-5405

Turn over to the new owner if you have sold this property.

PARCEL ID	BILL DATE	TAX YEAR
T18X500.	07/18/2023	2023-2024
(		

TAXES UNPAID AFTER THE DUE DATE ARE DELINQUENT. MAXIMUM INTEREST AS ALLOWED BY LAW WILL BE CHARGED IN ADDITION TO A COLLECTORS FEE OF 8%. YOUR COOPERATION IS GREATLY APPRECIATED.

Description: LAND & CAMP Location: 661 SMITH DRIVE

TAX BILL

FORDON SUSAN 174 BAY HADLEY MA 01035 SPAN # 513-161-10327 SCL CODE: 161 TOTAL PARCEL ACRES 13.00

FOR INCOME TAX PURPOSES

1	ASSESSED VALU	E						NONHOMESTEAD	
REAL		80,300						80,300	)
TOTAL TAXABLE	VALUE	80,300						80,300	)
GRAND LIST V	ALUES	803.00						803.00	)
	MUNICIPAL TAXE	S					EDUCATIO	N TAXES	$\overline{}$
TAX RATE NAME	TAX RATE x	GRAND LIST =	TAXES	TAX 1	RATE NAME		TAX RATE	x GRAND LIST =	TAXES
Municipal Local Agreement	1.0189 0.0103	x803.00= x803.00=	818.17 8.27	1	MESTEAD EDUCA	TION	1.4391	x803.00=	1,155.60
					See revers		for educati on informat		
				I	Payments	т тс	TAL EDUC	ATION TAX	1,155.60
				1	09/10/2023			E PAYMENT T TAX DUE	
				2	12/10/2023		л	AX SUMMARY	

#### DETACH THE STUBS BELOW AND RETURN WITH YOUR PAYMENT

826.44

#### TOWN OF READSBORO **TAX YEAR** 023-2024

1ST	PAYMENT	DUE
09/1	10/2023	
(	OWNER NAM	Œ
FORDON S	USAN	
:	PARCEL II	)
T18X500.		
AMOUNT		
DUE		
TRUOMA		0.00
PAID		
Bal		
Due		

#### TOWN OF READSBORO **TAX YEAR** 023-2024

TOTAL MUNICIPAL TAX

MUNICIPAL STATE PAYMENT

MUNICIPAL NET TAX DUE

$\overline{}$	
2NI	PAYMENT DUE
12/	10/2023
	OWNER NAME
FORDON	SUSAN
	PARCEL ID
T18X500	).
AMOUNT	
DUE	
TUNOMA	0.00
PAID	0.00
Bal	
Due	

#### TOWN OF READSBORO TAX YEAR023-2024

03/10/2024

05/10/2024

3RI	PAYMENT DUE				
03,	03/10/2024				
	OWNER NAME				
FORDON	SUSAN				
	PARCEL ID				
T18X50	0.				
AMOUNT					
DUE					
AMOUNT	0.00				
PAID	0.00				
Bal					
Due					

### TOWN OF READSBORO **TAX YEAR** 2023-2024

1,982.04

Municipal + Education

TOTAL TAX

TOTAL STATE PAYMENT

TOTAL NET TAX DUE

<b>4</b> TH	PAY	MENT	DUE				
05/10/2024							
C	OWNER NAME						
FORDON S	USAN						
	PARC	EL I	D				
T18X500							
TRUOMA							
DUE							
AMOUNT			0.0	Λ			
PAID			0.0	U			
Bal							
Due							









## TOWN OF READSBORO

### PO BOX 187

### READSBORO VT 05350 clerk@readsborovt.org (802) 423-5405

Turn over to the new owner if you have sold this property.

PARCEL ID BILL DATE TAX YEAR VTNL019. 07/18/2023 2023-2024

TAXES UNPAID AFTER THE DUE DATE ARE DELINQUENT. MAXIMUM INTEREST AS ALLOWED BY LAW WILL BE CHARGED IN ADDITION TO A COLLECTORS FEE OF 8%. YOUR COOPERATION IS GREATLY APPRECIATED.

Description: LAND & DWELLING

TAX BILL

Location: 147 TUNNEL ST

FOREST-USSACH SHAWN T FOREST-USSACH HELICIA R

206 EAST ST

EASTHAMPTON MA 01027

SPAN # 513-161-10232 SCL CODE: 161 TOTAL PARCEL ACRES 0.18

FOR INCOME TAX PURPOSES

ASSESSED VA	LUE	NONHOMESTEAD
REAL	97,000	97,000
TOTAL TAXABLE VALUE	97,000	97,000
GRAND LIST VALUES	970.00	970.00
MUNITOTONI MZ	VEC	EDUCATION MAYES

$\succeq$	MUNICIPAL TZ	AXES						E1	UCATION	TAXE	S	
TAX RATE NAME	TAX RATE	x GRAND	LIST =	TAXES	TAX	RATE	NAME		RATE		ND LIST	= TAXES
Municipal Local Agreement	1.0189 0.0103		70.00= 70.00=	988.32 9.99		OMESTE	AD EDU	JCATION	1.4391		x970.00=	1,395.93
								rerse side for e calculation :				
						Payme	nts	TOTA	L EDUC	ATION	TAX	1,395.93
					1	09/	10/202	EDUCATION EDUCAT				
					2	12/	10/202	:3	11/2	AX SU	MMARY	
					3	03/	10/202				Educat	
	TOTAL MUNI	CIPAL T	AX	998.31	-	,	,	TOTAL ST		L TAX		2,394.24
M	UNICIPAL STAT MUNICIPAL NE				4	05/	10/202	TOTAL ST				

#### DETACH THE STUBS BELOW AND RETURN WITH YOUR PAYMENT

#### TOWN OF READSBORO **TAX YEAR** 023-2024

1ST	1ST PAYMENT DUE				
09/2	09/10/2023				
(	OWNER NAME				
FOREST-U	SSACH SHAWN T				
:	PARCEL ID				
VTNL019.					
AMOUNT					
DUE					
TUOMA	0.00				
PAID	0.00				
Bal					
Due	,				

#### TOWN OF READSBORO **TAX YEAR** 023-2024

2NI	PAYMENT DUE				
12/	10/2023				
	OWNER NAME				
FOREST-	-USSACH SHAWN T				
	PARCEL ID				
VTNL019.					
AMOUNT					
DUE					
TUNOMA	0.00				
PAID					
Bal					
Due	/				

#### TOWN OF READSBORO **TAX YEAR**023-2024

3RI	PAYMENT DUE				
03,	03/10/2024				
	OWNER NAME				
FOREST-	USSACH SHAWN T				
	PARCEL ID				
VTNL01	9.				
AMOUNT					
DUE					
AMOUNT	0.00				
PAID	0.00				
Bal					
Due					

4TH	PAYMENT DUE
05,	/10/2024
С	WNER NAME
FOREST-U	SSACH SHAWN T
	PARCEL ID
VTNL019.	,
AMOUNT	
DUE	
AMOUNT	0.00
PAID	0.00
Bal	
Due	









### TOWN OF READSBORO

### PO BOX 187

### READSBORO VT 05350 clerk@readsborovt.org (802) 423-5405

Turn over to the new owner if you have sold this property.

BILL DATE	TAX YEAR
07/18/2023	2023-2024

TAXES UNPAID AFTER THE DUE DATE ARE DELINQUENT. MAXIMUM INTEREST AS ALLOWED BY LAW WILL BE CHARGED IN ADDITION TO A COLLECTORS FEE OF 8%. YOUR COOPERATION IS GREATLY APPRECIATED.

Description: LAND & DWELLING Location: 2244 KING HILL RD

TAX BILL

SPAN # 513-161-10198 SCL CODE: 161 TOTAL PARCEL ACRES

11.59

FORTIER THERESA M. PO BOX 39 READSBORO VT 05350

FOR INCOME TAX PURPOSES

ASSESSE	D VALUE	NONHOMESTEAD
REAL	197,100	197,100
TOTAL TAXABLE VALUE	197,100	197,100
GRAND LIST VALUES	1,971.00	1,971.00

	MUNICIPAL T	AVEC						च्या	TICATITO	N TO TO TO		
MAY DAME MANE				ma vec	EDUCATION TAXES TAX RATE NAME TAX RATE × GRAND LIST =							
TAX RATE NAME	TAX RATE	x GRAND	LIST =	TAXES	TAX	RATE	NAME	TAX	RATE	X GRA	ND LIST	= TAXES
Municipal	1.0189	x1,9	71.00=	2,008.23								
Local Agreement	0.0103	x1,9	71.00=	20.30	NONH	OMESTE	AD EDU	JCATION	1.4391	Х	1,971.00	= 2,836.4
						Se	e rev	erse side for	educati	on		
								calculation :				
						Payme	nts	TOTA	L EDUC	ATION	TAX	2,836.4
					1		10/202	EDUCATIO	N STAT	E PAY	MENT	
					_	03/.	10/202	EDUCAT	ION NE	TAX	DUE	
					_							
					2	12/1	10/202	23	11)	AX SU	MMARY	
								M	unici	pal +	Educa	ation
					3	03/1	10/202	2.4	TOTA	L TAX		4,865.00
	TOTAL MUNI	CIPAL T	AX	2,028.53								-,000.0
MU	JNICIPAL STAT	TE PAYME	NT		4	05/2	10/202	TOTAL ST	ATE PA	YMENT	•	
	MUNICIPAL NE	TAX D	UE					TOTAL	NET TA	X DUE	1	
			-									

#### DETACH THE STUBS BELOW AND RETURN WITH YOUR PAYMENT

#### TOWN OF READSBORO **TAX YEAR** 023-2024

1ST	PAYMENT	DUE
09/2	10/2023	
(	OWNER NAM	Œ
FORTIER	THERESA M.	
:	PARCEL II	)
T29X610.		
AMOUNT		
DUE		
THUOMA		0.00
PAID		0.00
Bal		
Due		

#### TOWN OF READSBORO **TAX YEAR** 023-2024

2NE	PAYMENT DUE			
12/	10/2023			
	OWNER NAME			
FORTIE	R THERESA M.			
	PARCEL ID			
T29X610.				
AMOUNT				
DUE				
AMOUNT	0.00			
PAID				
Bal				
Due				

#### TOWN OF READSBORO **TAX YEAR**023-2024

3RI	PAYMENT DUE				
03,	03/10/2024				
	OWNER NAME				
FORTIER	THERESA M.				
	PARCEL ID				
T29X61	0.				
AMOUNT					
DUE					
AMOUNT	0.00				
PAID	0.00				
Bal					
Due					

4TH	PAYMEN'	r DUE '
05	/10/2024	
C	WNER NA	ME
FORTIER	THERESA M.	
	PARCEL I	[D
T29X610	•	
TRUOMA		
DUE		
AMOUNT		0.00
PAID		0.00
Bal		
Due		







## TOWN OF READSBORO

### PO BOX 187

#### READSBORO VT 05350 clerk@readsborovt.org (802) 423-5405

Turn over to the new owner if you have sold this property.

 PARCEL ID
 BILL DATE
 TAX YEAR

 T01X988.
 07/18/2023
 2023-2024

TAXES UNPAID AFTER THE DUE DATE ARE DELINQUENT. MAXIMUM INTEREST AS ALLOWED BY LAW WILL BE CHARGED IN ADDITION TO A COLLECTORS FEE OF 8%. YOUR COOPERATION IS GREATLY APPRECIATED.

Description: LAND & DWELLING Location: 353 VT ROUTE 100

TAX BILL

FORTIN RUTH E FORTIN LEONARD G JR

159 NOTCH ROAD

NORTH ADAMS MASS. 01247

 SPAN # 513-161-10278
 SCL CODE: 161

 TOTAL PARCEL ACRES
 20.40

FOR INCOME TAX PURPOSES

ASSESSED V	ALUE	NONHOMESTEAD
REAL	167,500	167,500
TOTAL TAXABLE VALUE	167,500	167,500
GRAND LIST VALUES	1,675.00	1,675.00

GRAND LIST	VALUES	1,073.00				1,075.00	,
	MUNICIPAL 1	TAXES			EDUCATION	TAXES	$\overline{}$
TAX RATE NAME	TAX RATE	x GRAND LIST =	TAXES	TAX RATE NAME	TAX RATE	x GRAND LIST =	TAXES
Municipal Local Agreement	1.0189 0.0103	•	1,706.66 17.25	NONHOMESTEAD EDUCA	TION 1.4391	x1,675.00=	2,410.49
					se side for education alculation information		
				Payments	TOTAL EDUCA	TION TAX	2,410.49
				1 09/10/2023	EDUCATION STATE EDUCATION NET		
				2 12/10/2023		X SUMMARY al + Educatio	on.
	TOTAL MUN	ICIPAL TAX	1,723.91	3 03/10/2024	TOTAL		4,134.40
1	MUNICIPAL STA	TE PAYMENT		4 05/10/2024	TOTAL STATE PAY	MENT	
	MUNICIPAL N	ET TAX DUE		03/10/2024	TOTAL NET TAX	DUE	

#### DETACH THE STUBS BELOW AND RETURN WITH YOUR PAYMENT

## TOWN OF READSBORO TAX YEAR 023-2024

1ST	PAYMENT	DUE				
09/1	09/10/2023					
(	OWNER NAM	Œ				
FORTIN R	UTH E					
:	PARCEL II	)				
T01X988.	T01X988.					
AMOUNT						
DUE						
TOUOMA		0.00				
PAID		0.00				
Bal						
Due		)				

## TOWN OF READSBORO TAX YEAR 023-2024

2NE	PAYMENT DUE		
12/	10/2023		
	OWNER NAME		
FORTIN	RUTH E		
	PARCEL ID		
T01X988.			
AMOUNT			
DUE			
TRUOMA	0.00		
PAID			
Bal			
Due			

## TOWN OF READSBORO TAX YEAR023-2024

( 3RI	PAYMENT DUE				
03	03/10/2024				
	OWNER NAME				
FORTIN	RUTH E				
	PARCEL ID				
T01X98	8.				
AMOUNT					
DUE					
AMOUNT	0.00				
PAID	0.00				
Bal					
Due					
<u>-</u>					

<b>4</b> TH	PAYMENT	DUE `			
05,	05/10/2024				
C	WNER NAM	E			
FORTIN R	UTH E				
	PARCEL I	D			
T01X988.	,				
TRUOMA					
DUE					
AMOUNT		0.00			
PAID		0.00			
Bal					
Due					











### TOWN OF READSBORO

### PO BOX 187

### READSBORO VT 05350 clerk@readsborovt.org (802) 423-5405

Turn over to the new owner if you have sold this property.

PARCEL ID	BILL DATE	TAX YEAR
ALPS020.217	07/18/2023	2023-2024

TAXES UNPAID AFTER THE DUE DATE ARE DELINQUENT. MAXIMUM INTEREST AS ALLOWED BY LAW WILL BE CHARGED IN ADDITION TO A COLLECTORS FEE OF 8%. YOUR COOPERATION IS GREATLY APPRECIATED.

Description: LAND

Location: ALPENWALD LANE

TAX BILL

FORTINI KAREEN

153 BACHESRAND CIRCLE READSBORO VT 05350

SPAN # 513-161-10154 SCL CODE: 161 TOTAL PARCEL ACRES 1.30

FOR INCOME TAX PURPOSES

ASSESSED V	ALUE	NONHOMESTEAD
REAL	10,100	10,100
TOTAL TAXABLE VALUE	10,100	10,100
GRAND LIST VALUES	101.00	101.00

MUNICIPAL TAXES					EDUCATION TAXES							
TAX RATE NAME		GRAND 1	LIST =	TAXES	TAX	RATE	NAME		X RATE		AND LIST =	TAXES
Municipal Local Agreement	1.0189 0.0103		1.00=	102.89 1.04	NONHO	OMESTE	AD EDU	JCATION	1.4391		x101.00=	145.3
								verse side for e calculation				
						Payme	nts	TOT	AL EDU	CATION	TAX	145.3
					1	09/	10/202		ON STA! TION NI			
					2	12/	10/202	_ I			JMMARY	
					3	03/	10/202				- Educat	
	TOTAL MUNIC	IPAL TA	ΑX	103.93	5	037	10/202			L TAX		249.2
MU	NICIPAL STATE	PAYME	NT		4	05/	10/202					
	MUNICIPAL NET	TAX DU	JE					TOTAL	NET T	AX DUE	2	

#### DETACH THE STUBS BELOW AND RETURN WITH YOUR PAYMENT

#### TOWN OF READSBORO **TAX YEAR** 023-2024

1ST	PAYMENT	DUE
09/	10/2023	
(	OWNER NAM	Œ
FORTINI	KAREEN	
	PARCEL II	)
ALPS020.	217	
AMOUNT		
DUE		
TUNOMA		0.00
PAID		
Bal		
Due		

#### TOWN OF READSBORO TAX YEAR 023-2024

2NE	PAYMENT DUE
12/	10/2023
	OWNER NAME
FORTIN	I KAREEN
	PARCEL ID
ALPS020	.217
AMOUNT	
DUE	
AMOUNT	0.00
PAID	
Bal	
Due	

#### TOWN OF READSBORO **TAX YEAR**023-2024

( 3RI	PAYMENT DUE
03.	/10/2024
	OWNER NAME
FORTINI	KAREEN
	PARCEL ID
ALPS02	0.217
AMOUNT	
DUE	
AMOUNT	0.00
PAID	0.00
Bal	
Due	

4TH	I PAYMENT	DUE
05	/10/2024	
C	WNER NAM	E
FORTINI	KAREEN	
	PARCEL I	D
ALPS020	.217	
AMOUNT		
DUE		
AMOUNT		0.00
PAID		0.00
Bal		
Due		









### TOWN OF READSBORO

#### PO BOX 187

#### READSBORO VT 05350 clerk@readsborovt.org (802) 423-5405

Turn over to the new owner if you have sold this property.

PARCEL ID BILL DATE TAX YEAR ALPS020.215 07/18/2023 2023-2024

TAXES UNPAID AFTER THE DUE DATE ARE DELINQUENT. MAXIMUM INTEREST AS ALLOWED BY LAW WILL BE CHARGED IN ADDITION TO A COLLECTORS FEE OF 8%. YOUR COOPERATION IS GREATLY APPRECIATED.

Description: LAND & DWELLING Location: 153 BACHESRAND CIR

TAX BILL

FORTINI, JASON

153 BACHESRAND CIRCLE READSBORO VT 05350

SPAN # 513-161-10490 SCL CODE: 161 TOTAL PARCEL ACRES 1.80

FOR INCOME TAX PURPOSES

ASSESSED V	ALUE		NONHOMESTEAD
REAL	199,800		199,800
TOTAL TAXABLE VALUE	199,800		199,800
GRAND LIST VALUES	1,998.00		1,998.00
MUNICIPAL	TAXES	E	DUCATION TAXES

MUNICIPAL TAXES						EDUCATION TAXES						
TAX RATE NAME	TAX RATE	x GRAND	LIST =	TAXES	TAX	RATE	NAME		K RATE		ND LIST	= TAXE
Municipal Local Agreement	1.0189 0.0103	•	98.00= 98.00=	2,035.74 20.58		OMESTE.	AD EDU	JCATION	1.4391	х	1,998.00	2,875.3
								verse side for e calculation				
						Payme	nts	TOTA	L EDUC	CATION	TAX	2,875.3
					1	09/	10/202		N STAT			
					2	12/	10/202	:3	1	AX SU	MMARY	
									lunici	pal +	Educa	ation
	TOTAL MUNI	CIPAL T	AX	2,056.32	3	03/	10/202	24	TOTA	L TAX		4,931.6
м	UNICIPAL STAT			•	4	05/	10/202	TOTAL ST	TATE P	YMENT	!	
	MUNICIPAL NE	T TAX D	UE			337	10,202		NET TA	X DUE	1	

#### DETACH THE STUBS BELOW AND RETURN WITH YOUR PAYMENT

#### TOWN OF READSBORO **TAX YEAR** 023-2024

1ST PAYMENT DUE 09/10/2023 OWNER NAME FORTINI, JASON PARCEL ID ALPS020.215 TUUOMA DUE THUUNA 0.00 PAID Bal

## TOWN OF READSBORO

**TAX YEAR** 023-2024

PAYMENT DUE
10/2023
OWNER NAME
I, JASON
PARCEL ID
0.215
0.00
0.00

## TOWN OF READSBORO

TAX YEAR023-2024

3RI	PAYMENT DUE
03,	/10/2024
	OWNER NAME
FORTINI	, JASON
	PARCEL ID
ALPS02	0.215
AMOUNT	_
DUE	
AMOUNT	0.00
PAID	0.00
Bal	_
Due	

#### TOWN OF READSBORO **TAX YEAR** 2023-2024

4TH	PAYMENT	DUE `
05	/10/2024	
	WNER NAM	E
FORTINI,	JASON	
	PARCEL I	D
ALPS020	.215	
AMOUNT		
DUE		
AMOUNT		0.00
PAID		0.00
Bal		
Due		



Due







## TOWN OF READSBORO

#### PO BOX 187

#### READSBORO VT 05350 clerk@readsborovt.org (802) 423-5405

Turn over to the new owner if you have sold this property.

PARCEL ID BILL DATE | TAX YEAR T23X390. 07/18/2023 2023-2024

TAXES UNPAID AFTER THE DUE DATE ARE DELINQUENT. MAXIMUM INTEREST AS ALLOWED BY LAW WILL BE CHARGED IN ADDITION TO A COLLECTORS FEE OF 8%. YOUR COOPERATION IS GREATLY APPRECIATED.

Description: LAND & DWELLING Location: 1926 KING HILL RD

TAX BILL

FOSSBENDER EDMUND W JR FOSSBENDER CAROLE A 1926 KING HILL RD READSBORO VT 05350

HOUSESITE TAX INFORMATION SPAN # 513-161-10281 SCL CODE: 161 4.45 TOTAL PARCEL ACRES HOUSESITE VALUE 219,100 HOUSESITE EDUCATION TAX 2,900.23 HOUSESITE MUNICIPAL TAX 2,254.98 HOUSESITE TOTAL TAX 5,155.21

FOR INCOME TAX PURPOSES

	ASSESSED VA	LUE		HOMESTEA	D			
REAL		223,400		223,400				
TOTAL TAXABLE	VALUE	223,400		223,400				
GRAND LIST	VALUES	2,234.00		2,234.00				
TAX RATE NAME	MUNICIPAL TAX RATE	XES x GRAND LIST =	TAXES	TAX RATE NAME	EDU TAX I	CATION RATE 2	TAXES GRAND LIST =	TAXES
Municipal Local Agreement	1.0189 0.0103	x2,234.00= x2,234.00=	2,276.20 23.01	HOMESTEAD EDUCATION	N 1	.3237	x2,234.00=	2,957.15
					se side for e alculation in			
				Payments	TOTAL	EDUCA	TION TAX	2,957.15
				1 09/10/2023	EDUCATION EDUCATION		PAYMENT TAX DUE	
				2 12/10/2023	Mu		X SUMMARY al + Educati	on
	TOTAL MUNI	CIDAI MAY	2,299.21	3 03/10/2024		TOTAL		5,256.36
M	JNICIPAL STAT		2,233.21	4 05/10/2024	TOTAL STA	TE PAY	MENT	
	MUNICIPAL NE	T TAX DUE		00,10,2024	TOTAL N	ET TAX	DUE	
	DET	ו ארט שטב כשוופכ ו	RELOW AND	PETTION WITH VO	ID DAVMENT			

#### TOWN OF READSBORO **TAX YEAR** 023-2024

1ST	PAYMENT DUE				
09/10/2023					
	OWNER NAME				
FOSSBEND	ER EDMUND W JR				
	PARCEL ID				
T23X390.					
AMOUNT					
DUE					
AMOUNT	0.00				
PAID	0.00				
Bal					
Due					

#### TOWN OF READSBORO **TAX YEAR** 023-2024

2NE	PAYMENT DUE
12/	10/2023
	OWNER NAME
FOSSBE	NDER EDMUND W JR
	PARCEL ID
T23X390	).
AMOUNT	
DUE	
AMOUNT	0.00
PAID	0.00
Bal	
Due	

#### TOWN OF READSBORO **TAX YEAR**023-2024

3RI	PAYMENT DUE
03,	/10/2024
	OWNER NAME
FOSSBEN	DER EDMUND W JR
	PARCEL ID
T23X39	0.
AMOUNT	
DUE	
AMOUNT	0.00
PAID	0.00
Bal	
Due	

<b>4</b> TH	PAYMENT DUE				
05,	05/10/2024				
O	WNER NAME				
FOSSBEND	ER EDMUND W JR				
	PARCEL ID				
T23X390.	,				
TRUOMA					
DUE					
AMOUNT	0.00				
PAID	0.00				
Bal					
Due					









## TOWN OF READSBORO

#### PO BOX 187

#### READSBORO VT 05350 clerk@readsborovt.org (802) 423-5405

Turn over to the new owner if you have sold this property.

 PARCEL ID
 BILL DATE
 TAX YEAR

 ALPS020.121
 07/18/2023
 2023-2024

TAXES UNPAID AFTER THE DUE DATE ARE DELINQUENT. MAXIMUM INTEREST AS ALLOWED BY LAW WILL BE CHARGED IN ADDITION TO A COLLECTORS FEE OF 8%. YOUR COOPERATION IS GREATLY APPRECIATED.

Description: LAND & DWELLING Location: 231 BERGRUCKEN LANE

TAX BILL

FOWLER BONITA
SMITH BENJAMIN
231 BERGRUKEN LANE
READSBORO VT 05350

HOUSESITE TAX INFORMATION
SPAN # 513-161-10576 SCL CODE: 161
TOTAL PARCEL ACRES 2.60
HOUSESITE VALUE 172,200
HOUSESITE EDUCATION TAX 2,279.41
HOUSESITE MUNICIPAL TAX 1,772.28
HOUSESITE TOTAL TAX 4,051.69

FOR INCOME TAX PURPOSES

	ASSESSED VA	LUE		HOMESTEA	AD.	
REAL		204,200		204,200		
TOTAL TAXABLE	E VALUE	204,200		204,200		
GRAND LIST	VALUES	2,042.00		2,042.00		
TAX RATE NAME	MUNICIPAL TAX RATE	XES x GRAND LIST =	TAXES	TAX RATE NAME	EDUCATION TAXES  TAX RATE x GRAND LIST =	TAXES
Municipal Local Agreement	1.0189	x2,042.00= x2,042.00=		HOMESTEAD EDUCATION		2,703.00
				Payments	TOTAL EDUCATION TAX	2,703.00
				1 09/10/2023	EDUCATION STATE PAYMENT EDUCATION NET TAX DUE	
				2 12/10/2023	TAX SUMMARY Municipal + Educatio	n
1	TOTAL MUNI MUNICIPAL STAT MUNICIPAL NE	E PAYMENT	2,101.60	3 03/10/2024 4 05/10/2024	TOTAL TAX TOTAL STATE PAYMENT TOTAL NET TAX DUE	4,804.60

#### DETACH THE STUBS BELOW AND RETURN WITH YOUR PAYMENT

## TOWN OF READSBORO TAX YEAR 023-2024

1ST	PAYMENT	DUE
09/	10/2023	
(	OWNER NAM	Œ
FOWLER B	ONITA	
;	PARCEL II	)
ALPS020.	121	
AMOUNT		
DUE		
TUNOMA		0.00
PAID		0.00
Bal		
Due		

## TOWN OF READSBORO TAX YEAR 023-2024

	X 1EAR 023-2024			
2NE	PAYMENT DUE			
12/	10/2023			
	OWNER NAME			
FOWLER	BONITA			
	PARCEL ID			
ALPS020	ALPS020.121			
AMOUNT				
DUE				
AMOUNT	0.00			
PAID	0.00			
Bal				
Due				

## TOWN OF READSBORO TAX YEAR023-2024

(3RI	PAYMENT DUE
03,	/10/2024
	OWNER NAME
FOWLER	BONITA
	PARCEL ID
ALPS02	0.121
AMOUNT	
DUE	
AMOUNT	0.00
PAID	0.00
Bal	
Due	

<b>4</b> TH	PAYMENT DUE
05,	/10/2024
C	WNER NAME
FOWLER B	ONITA
	PARCEL ID
ALPS020.	.121
AMOUNT	
DUE	
AMOUNT	0.00
PAID	0.00
Bal	
Due	











## TOWN OF READSBORO

#### PO BOX 187

#### READSBORO VT 05350 clerk@readsborovt.org (802) 423-5405

Turn over to the new owner if you have sold this property.

 PARCEL ID
 BILL DATE
 TAX YEAR

 ALPS020.088
 07/18/2023
 2023-2024

TAXES UNPAID AFTER THE DUE DATE ARE DELINQUENT. MAXIMUM INTEREST AS ALLOWED BY LAW WILL BE CHARGED IN ADDITION TO A COLLECTORS FEE OF 8%. YOUR COOPERATION IS GREATLY APPRECIATED.

Description: LAND

Location: ALPENDORF AVE

TAX BILL

FOWLER FREDERICK L FOWLER JANET L 9 HYLAND CIRCLE TROY NY 12182 
 SPAN # 513-161-10636
 SCL CODE: 161

 TOTAL PARCEL ACRES
 3.30

FOR INCOME TAX PURPOSES

ASSESSED V	ALUE	NONHOMESTEAD
REAL	31,500	31,500
TOTAL TAXABLE VALUE	31,500	31,500
GRAND LIST VALUES	315.00	315.00

	MINITOTDAT MAS	VTI C						To 1	DUCATIO	T MAVE	a	$\longrightarrow$
MUNICIPAL TAXES												
TAX RATE NAME	TAX RATE >	k GRAND	LIST =	TAXES	TAX	RATE	NAME	TA	X RATE	x GRA	ND LIST =	TAXES
Municipal	1.0189	x31	5.00=	320.96								
Local Agreement	0.0103	x31	5.00=	3.24	NONH	OMESTE	AD EDU	JCATION	1.4391		x315.00=	453.32
								verse side for e calculation				
						Payme	nts	TOTA	AL EDUC	ATION	TAX	453.32
					1		10/202	EDUCATION	ON STAT	E PAY	MENT	
					_	037	10, 202	-	TION NE	T TAX	DUE	
					2	12/	10/202	23	Ų	AX SU	MMARY	
									<b>funici</b> j	pal +	Education	
				204.00	3	03/	10/202	2.4	TOTA	L TAX		777.52
	TOTAL MUNIC			324.20				TOTAL S	מת שתעות	VMENIT	•	
M	UNICIPAL STATE	E PAYMEI	NT		4	05/	10/202	10TAL S	IMIC PA	THENT	•	
	MUNICIPAL NET	TAX D	JE					TOTAL	NET TA	X DUE	1	

#### DETACH THE STUBS BELOW AND RETURN WITH YOUR PAYMENT

## TOWN OF READSBORO TAX YEAR 023-2024

1ST	PAYMENT DUE			
09/	10/2023			
(	OWNER NAME			
FOWLER F	REDERICK L			
	PARCEL ID			
ALPS020.088				
AMOUNT				
DUE				
TOUOMA	0.00			
PAID				
Bal				
Due				

## TOWN OF READSBORO TAX YEAR 023-2024

2ND PAYMENT DUE

12/10/2023

OWNER NAME

FOWLER FREDERICK L

PARCEL ID

ALPS020.088

AMOUNT
DUE

AMOUNT
PAID

Bal

## TOWN OF READSBORO TAX YEAR023-2024

3RD PAYMENT DUE

03/10/2024

OWNER NAME

FOWLER FREDERICK L

PARCEL ID

ALPS020.088

AMOUNT
DUE

AMOUNT
PAID

Bal
Due

## **TOWN OF READSBORO TAX YEAR** 2023-2024

4TH	PAYMEN	ΙT	DUE	
05	/10/202	4		
C	WNER NA	M	<u>.</u>	
FOWLER F	REDERICK	L		
	PARCEL	II	)	
ALPS020	.088			
TRUOMA				
DUE				
AMOUNT			0.00	
PAID			0.00	
Bal				
Due				





Due





## TOWN OF READSBORO

### PO BOX 187

### READSBORO VT 05350 clerk@readsborovt.org (802) 423-5405

Turn over to the new owner if you have sold this property.

PARCEL ID	BILL DATE	TAX YEAR
VBRA728.	07/18/2023	2023-2024

TAXES UNPAID AFTER THE DUE DATE ARE DELINQUENT. MAXIMUM INTEREST AS ALLOWED BY LAW WILL BE CHARGED IN ADDITION TO A COLLECTORS FEE OF 8%. YOUR COOPERATION IS GREATLY APPRECIATED.

Description: LAND & DWELLING

TAX BILL

Location: 80 CANAL DR

FOX MARK E 37 WESTFORD AVE STAFFORD SPRINGS CT 06076 SPAN # 513-161-10087 SCL CODE: 161 TOTAL PARCEL ACRES 0.13

FOR INCOME TAX PURPOSES

	ASSESSED V	/ALUE					NONHOMESTEAD	
REAL		56,600					56,600	
TOTAL TAXABLE	VALUE	56,600					56,600	
GRAND LIST	VALUES	566.00					566.00	
	MUNICIPAL	TAXES			ED	UCATIO	N TAXES	
TAX RATE NAME	TAX RATE	x GRAND LIST =	TAXES	TAX RATE NAME	TAX	RATE	x GRAND LIST =	TAXES

MUNICIPAL TAXES								EDU	JCATIO	N TAX	ES			
TAX RATE NAME	TAX RATE	x GRAND	LIST =	TAXES	TAX	RATE	NAME		TAX	RATE	x GR	AND LI	ST =	TAXES
Municipal Local Agreement	1.0189 0.0103		66.00= 66.00=	576.68 5.83		OMESTE	AD EDU	CATION		1.4391		x566	.00=	814.53
								erse side calculat						
						Payme	nts	7	IATO	EDUC	ATIO	N TAX		814.53
					1	09/	10/202	J		STAT				
					2	12/	10/202	3	Mı			UMMAR	Y catio	<u> </u>
	TOTAL MUNI	CIPAL T	AX	582.51	3	03/	10/202	4	.orc	•	L TAX		Cacic	1,397.04
M	UNICIPAL STAT	TE PAYME	NT		4	05/	10/202	TOTAI	L STA	TE PA	YMEN	T		
	MUNICIPAL NE	TAX D	UE						ral N	ET TA	X DU	E		

#### DETACH THE STUBS BELOW AND RETURN WITH YOUR PAYMENT

#### TOWN OF READSBORO **TAX YEAR** 023-2024

1ST	PAYMENT	DUE
09/1	10/2023	
(	WNER NAM	Æ
FOX MARK	E	
]	PARCEL II	
VBRA728.		
AMOUNT		
DUE		
TRUOMA		0.00
PAID		<b>0.00</b>
Bal		
Due		

#### TOWN OF READSBORO TAX YEAR 023-2024

PAYMENT DUE
10/2023
OWNER NAME
RK E
PARCEL ID
3.
0.00

#### TOWN OF READSBORO **TAX YEAR**023-2024

3RI	PAYMENT DUE
03,	/10/2024
	OWNER NAME
FOX MAR	K E
	PARCEL ID
VBRA72	8.
AMOUNT	
DUE	
AMOUNT	0.00
PAID	0.00
Bal	
Due	

<b>4</b> TH	PAYMENT	DUE `
05.	/10/2024	
C	WNER NAM	Œ
FOX MARK	E	
	PARCEL I	D
VBRA728.		
TRUOMA		
DUE		
AMOUNT		0.00
PAID		0.00
Bal		
Due		









### TOWN OF READSBORO

## PO BOX 187

#### READSBORO VT 05350 clerk@readsborovt.org (802) 423-5405

Turn over to the new owner if you have sold this property.

PARCEL ID BILL DATE TAX YEAR VMAN104. 07/18/2023 2023-2024

TAXES UNPAID AFTER THE DUE DATE ARE DELINQUENT. MAXIMUM INTEREST AS ALLOWED BY LAW WILL BE CHARGED IN ADDITION TO A COLLECTORS FEE OF 8%. YOUR COOPERATION IS GREATLY APPRECIATED.

Description: LUMBER MILL Location: 6706 VT ROUTE 100

TAX BILL

FOX MARK E STARKEL SONJA PO BOX 644 TOLLAND CT 06084 SPAN # 513-161-10144 SCL CODE: 161 TOTAL PARCEL ACRES 1.00

FOR INCOME TAX PURPOSES

ASSESSED V	ALUE	NONHOMESTEAD
REAL	44,000	44,000
TOTAL TAXABLE VALUE	44,000	44,000
GRAND LIST VALUES	440.00	440.00
\#NITGIDII #	31797	TOWARTON MANUA

GRAND LIST	VALUES	440.00				110.00	
	MUNICIPAL T	AXES			EDUCATION TAX	ŒS	$\overline{}$
TAX RATE NAME	TAX RATE	x GRAND LIST =	TAXES	TAX RATE NAME	TAX RATE x GF	RAND LIST =	TAXES
Municipal	1.0189	x440.00=	448.31				
Local Agreement	0.0103	x440.00 =	4.53	NONHOMESTEAD EDUCA	TION 1.4391	x440.00=	633.20
					se side for education alculation information.		
				Payments	TOTAL EDUCATIO	N TAX	633.20
				1 09/10/2023	EDUCATION STATE PA	YMENT	
					EDUCATION NET TA	X DUE	
				2 12/10/2023	TAX S	UMMARY	
					Municipal	+ Education	
			450.04	3 03/10/2024	TOTAL TA	x	1,086.04
		ICIPAL TAX	452.84		TOTAL STATE PAYMEN	ıт	
М	UNICIPAL STA			4 05/10/2024			
	MUNICIPAL N	ET TAX DÜE			TOTAL NET TAX DU	Æ	

#### DETACH THE STUBS BELOW AND RETURN WITH YOUR PAYMENT

#### TOWN OF READSBORO **TAX YEAR** 023-2024

1ST	PAYMENT	DUE
09/1	10/2023	
	OWNER NAM	Œ
FOX MARK	E	
]	PARCEL II	)
VMAN104.		
AMOUNT		
DUE		
TUNOMA		0.00
PAID		0.00
Bal		
Due		

#### TOWN OF READSBORO **TAX YEAR** 023-2024

$\overline{}$					
2NE	PAYMENT DUE				
12/	10/2023				
	OWNER NAME				
FOX MARK E					
	PARCEL ID				
VMAN104	4.				
AMOUNT					
DUE					
TRUOMA	0.00				
PAID	0.00				
Bal					
Due					

#### TOWN OF READSBORO **TAX YEAR**023-2024

3RI	PAYMENT DUE						
03,	03/10/2024						
	OWNER NAME						
FOX MAR	K E						
	PARCEL ID						
VMAN10	4.						
AMOUNT							
DUE							
AMOUNT	0.00						
PAID	0.00						
Bal							
Due							

<b>4</b> TH	PAYMENT	DUE
05,	/10/2024	
C	WNER NAM	E
FOX MARK	E	
	PARCEL I	D
VMAN104.		
TRUOMA		
DUE		
AMOUNT		0.00
PAID		0.00
Bal		
Due		











### TOWN OF READSBORO

### PO BOX 187

### READSBORO VT 05350 clerk@readsborovt.org (802) 423-5405

Turn over to the new owner if you have sold this property.

PARCEL ID	BILL DATE	TAX YEAR
T04X360.	07/18/2023	2023-2024

TAXES UNPAID AFTER THE DUE DATE ARE DELINQUENT. MAXIMUM INTEREST AS ALLOWED BY LAW WILL BE CHARGED IN ADDITION TO A COLLECTORS FEE OF 8%. YOUR COOPERATION IS GREATLY APPRECIATED.

Description: LAND & CAMP Location: 1755 HOWE POND RD

TAX BILL

SPAN # 513-161-10461 SCL CODE: 161 TOTAL PARCEL ACRES

2.00

FOX SHERRIE J LIND DERICK A

PO BOX 553

WILMINGTON VT 05363

FOR INCOME TAX PURPOSES

	ASSESSED VA	ALUE				NONHOMESTEAD	
REAL		48,300				48,300	
TOTAL TAXABLE	VALUE	48,300				48,300	
GRAND LIST	VALUES	483.00				483.00	
	MUNICIPAL T	AXES			EDUCATIO	N TAXES	
TAX RATE NAME	TAX RATE	x GRAND LIST =	TAXES	TAX RATE NAME	TAX RATE	x GRAND LIST =	TAXES
Municipal	1.0189	x483.00=	492.10				
Local Agreement	0.0103	x483.00=	4.97	NONHOMESTEAD EDUCATION	1.4391	x483.00 =	695.09

MUNICIPAL TAXES									ED	UCATIO	ON T	AXES			-
TAX RATE NAME	TAX RATE	x GRAND	LIST =	TAXES	TAX	RATE	NAME		TAX	RATE	x (	GRAN	D LIS	ST =	TAXES
Municipal Local Agreement	1.0189 0.0103		83.00= 83.00=	492.10 4.97		OMESTE	AD EDU	CATION		1.4391			x483.	00=	695.09
								erse side calculat							
						Payme	nts		CATO	L EDU	CAT	ON	TAX		695.09
					1	09/	10/202			N STA ION N					
					2	12/	10/202	3	Μī				MAR Edu	Y catio	n
	TOTAL MUNI	CIPAL T	AX	497.07	3	03/	10/202			TOT	AL I	'AX			1,192.16
M	UNICIPAL STAT	TE PAYME	NT		4	05/	10/202	TOTAI	L ST	ATE P	AYMI	ENT			
	MUNICIPAL NE	TAX D	UE					TOT	ral 1	NET T	AX I	OUE			

#### DETACH THE STUBS BELOW AND RETURN WITH YOUR PAYMENT

#### TOWN OF READSBORO **TAX YEAR** 023-2024

1ST	PAYMENT DUE					
09/2	10/2023					
(	OWNER NAME					
FOX SHER	FOX SHERRIE J					
	PARCEL ID					
T04X360.						
AMOUNT						
DUE						
THUOMA	0.00					
PAID	0.00					
Bal						
Due						

#### TOWN OF READSBORO TAX YEAR 023-2024

PAYMENT	DUE
10/2023	
OWNER NAM	Œ
ERRIE J	
PARCEL I	D
).	
	0.00
	0.00
	PAYMENT /10/2023 OWNER NAMERRIE J PARCEL II

#### TOWN OF READSBORO TAX YEAR023-2024

(3RI	PAYMENT DUE
03.	/10/2024
	OWNER NAME
FOX SHE	RRIE J
	PARCEL ID
T04X36	0.
AMOUNT	
DUE	
AMOUNT	0.00
PAID	0.00
Bal	
Due	

<b>4</b> TH	PAYMENT	DUE
05,	/10/2024	
O	WNER NAM	E
FOX SHER	RIE J	
	PARCEL II	)
T04X360.	,	
AMOUNT		
DUE		
TRUOMA		0.00
PAID		0.00
Bal		•
Due		









## TOWN OF READSBORO

#### PO BOX 187

### READSBORO VT 05350 clerk@readsborovt.org (802) 423-5405

Turn over to the new owner if you have sold this property.

BILL DATE	TAX YEAR
07/18/2023	2023-2024

TAXES UNPAID AFTER THE DUE DATE ARE DELINQUENT. MAXIMUM INTEREST AS ALLOWED BY LAW WILL BE CHARGED IN ADDITION TO A COLLECTORS FEE OF 8%. YOUR COOPERATION IS GREATLY APPRECIATED.

Description: LAND & DWELLING Location: 560 EAST MAIN ST

TAX BILL

FRANCKE LOTHAR & WINNIFRED FRANCKE SUZANNE & BERNHARD

560 EAST MAIN ST READSBORO VT 05350

HOUSESITE TAX INFORMATION SPAN # 513-161-10283 SCL CODE: 161

10.00 TOTAL PARCEL ACRES HOUSESITE VALUE 163,000 HOUSESITE EDUCATION TAX 2,157.63 HOUSESITE MUNICIPAL TAX 1,677.60 HOUSESITE TOTAL TAX 3,835.23

FOR INCOME TAX PURPOSES

ASSESS	SED VALUE		HOMESTEA	D			
REAL	175,000		175 <b>,</b> 000				
TOTAL TAXABLE VALUE			175,000				
GRAND LIST VALUES	1,750.00		1,750.00				
	CIPAL TAXES RATE x GRAND LIST =	TAXES	TAX RATE NAME	EDUC TAX F	CATION '	TAXES  GRAND LIST =	TAXES
Municipal Local Agreement	1.0189 x1,750.00= 0.0103 x1,750.00=	1,783.05 18.03	HOMESTEAD EDUCATIO	N 1	.3237	x1,750.00=	2,316.48
				se side for ed alculation in:	formatio		
			Payments 1 09/10/2023	TOTAL EDUCATION EDUCATION	STATE		2,316.48
			2 12/10/2023 3 03/10/2024	Mui	nicipa	SUMMARY 1 + Educati	
	AL MUNICIPAL TAX	1,801.08	3 03/10/2024 4 05/10/2024	TOTAL STA	TOTAL FE PAYN		4,117.56
MUNICI	PAL NET TAX DUE			TOTAL NI	ET TAX	DUE	

TOWN OF READSBORO TAX YEAR 023-2024

1ST	PAYMENT DUE
09/	10/2023
(	OWNER NAME
FRANCKE	LOTHAR & WINNIFRED
	PARCEL ID
T23X090.	
AMOUNT	
DUE	
TUNOMA	0.00
PAID	0.00
Bal	
Due	)

TOWN OF READSBORO **TAX YEAR** 023-2024

2ND PAYMENT DUE 12/10/2023 OWNER NAME FRANCKE LOTHAR & PARCEL ID T23X090. AMOUNT DUE THUUMA 0.00 PAID Bal Due


TOWN OF READSBORO **TAX YEAR**023-2024

3RI	PAYME	ENT	DUE	١
03,	/10/202	24		
	OWNER	NAN	Œ	
FRANCKE	LOTHAR	& W	INNIFRED	j
	PARCE	L I	D	
T23X09	0.			
AMOUNT				
DUE				
AMOUNT			0.00	_
PAID			0.00	
Bal				
Due				/
-				

<b>4</b> TH	PAYMENT DUE				
05	05/10/2024				
	WNER NAME				
FRANCKE	LOTHAR & WINNIFRED				
	PARCEL ID				
T23X090	•				
AMOUNT					
DUE					
AMOUNT	0.00				
PAID	0.00				
Bal					
Due					









### TOWN OF READSBORO

#### PO BOX 187

#### READSBORO VT 05350 clerk@readsborovt.org (802) 423-5405

Turn over to the new owner if you have sold this property.

PARCEL ID BILL DATE | TAX YEAR T01X302. 07/18/2023 2023-2024

TAXES UNPAID AFTER THE DUE DATE ARE DELINQUENT. MAXIMUM INTEREST AS ALLOWED BY LAW WILL BE CHARGED IN ADDITION TO A COLLECTORS FEE OF 8%. YOUR COOPERATION IS GREATLY APPRECIATED.

Description: LAND

Location: 2941 HOWE POND RD

TAX BILL

FRANCONI ROBERT FRANCONI THERESA 643 WEST HILL ROAD NEW HARTFORD CT 06057 SPAN # 513-161-10949 SCL CODE: 161 TOTAL PARCEL ACRES 50.02

FOR INCOME TAX PURPOSES

		TON INCOME THE TONGOBE
ASSESSED VAI	LUE	NONHOMESTEAD
REAL	91,300	91,300
EXEMPTION		
LAND USE	44,600	44,600
TOTAL TAXABLE VALUE	46,700	46,700
GRAND LIST VALUES	467.00	467.00

	MUNICIPAL T	AXES						E	DUCATIO	N TAXE	S	$\overline{}$
TAX RATE NAME	TAX RATE	x GRAND	LIST =	TAXES	TAX	RATE	NAME	TA	X RATE	x GRA	ND LIST =	TAXES
Municipal	1.0189		67.00=	475.81								
Local Agreement	0.0103	X4	67.00=	4.81	NONH	OMESTE	AD EDU	JCATION	1.4391		x467.00=	672.06
								erse side for calculation				
						Payme	ents	TOT	AL EDUC	CATION	TAX	672.06
					1	09/	10/202	3 EDUCATION	ON STAT	re pay	MENT	
								EDUCA	TION NE	XAT TE	DUE	
					2	12/	10/202	:3	Ц	AX SU	MMARY	
									Munici	pal +	- Educat:	ion
				480.62	3	03/	10/202	4	TOTA	L TAX		1,152.68
M	TOTAL MUNI UNICIPAL STAT			400.02	_			TOTAL S	TATE PA	AYMENT	•	
M					4	05/	10/202		NET TA	אוות אי		
	MUNICIPAL NE	ET TAX D	UE					TOTAL	NET TA	TV DOE	•	

#### DETACH THE STUBS BELOW AND RETURN WITH YOUR PAYMENT

#### TOWN OF READSBORO **TAX YEAR** 023-2024

1ST_	PAYMENT	DUE
09/1	10/2023	
(	WNER NAM	Œ
FRANCONI	ROBERT	
]	PARCEL II	D
T01X302.		
AMOUNT		
DUE		
AMOUNT		0.00
PAID		0.00
Bal		
Due		

## TOWN OF READSBORO

TAX YEAR 023-2024

2NE	PAYMENT DUE
12/	10/2023
	OWNER NAME
FRANCO	NI ROBERT
	PARCEL ID
T01X302	2.
AMOUNT	
DUE	
TUNOMA	0.00
PAID	
Bal	_
Due	

#### TOWN OF READSBORO TAX YEAR023-2024

3RD PAYMENT DUE 03/10/2024 OWNER NAME FRANCONI ROBERT PARCEL ID T01X302. AMOUNT DUE AMOUNT 0.00 PAID Bal Due

ر









## TOWN OF READSBORO

### PO BOX 187

### READSBORO VT 05350 clerk@readsborovt.org (802) 423-5405

Turn over to the new owner if you have sold this property.

PARCEL ID	BILL DATE	TAX YEAR
VTNL086.	07/18/2023	2023-2024

TAXES UNPAID AFTER THE DUE DATE ARE DELINQUENT. MAXIMUM INTEREST AS ALLOWED BY LAW WILL BE CHARGED IN ADDITION TO A COLLECTORS FEE OF 8%. YOUR COOPERATION IS GREATLY APPRECIATED.

Description: LAND & DWELLING

TAX BILL

Location: 636 TUNNEL ST

FREEMAN-O'DELL CHRISTOPHER L

636 TUNNEL STREET READSBORO VT 05350 SPAN # 513-161-10808 SCL CODE: 161 TOTAL PARCEL ACRES 0.50

FOR INCOME TAX PURPOSES

ASSESSED V	ALUE	NONHOMESTEAD
REAL	347,800	347,800
TOTAL TAXABLE VALUE	347,800	347,800
GRAND LIST VALUES	3,478.00	3,478.00
(AUSTATEST	MATERIA	MANAGEME AND MANUAR

MUNICIPAL TAXES TAX RATE NAME TAX RATE × GRAND LIST = TAXES TAX RATE NAME TAX RATE × GRAND LIST =  Municipal 1.0189 ×3,478.00= 3,543.71	TAXES
Municipal 1.0189 x3,478.00= 3,543.71	
	10
0.0100 0.450.00 0.5	F 00F 10
Local Agreement 0.0103 x3,478.00= 35.82 NONHOMESTEAD EDUCATION 1.4391 x3,478.00=	5,005.19
See reverse side for education	
tax rate calculation information.	
Payments TOTAL EDUCATION TAX	,005.19
1 09/10/2023 EDUCATION STATE PAYMENT	
EDUCATION NET TAX DUE	
2 12/10/2023 TAX SUMMARY	
Municipal + Education	
TOTAL MUNICIPAL TAX 3,579.53 3 03/10/2024 TOTAL TAX 8	584.72
MOMAT CHAME DAYMENT	
MUNICIPAL STATE PAIMENT 4 05/10/2024	
MUNICIPAL NET TAX DUE TOTAL NET TAX DUE	

#### DETACH THE STUBS BELOW AND RETURN WITH YOUR PAYMENT

## TOWN OF READSBORO

**TAX YEAR** 023-2024

1ST	PAYMENT DUE			
09/10/2023				
•	OWNER NAME			
FREEMAN-O'DELL CHRISTOPHER				
1	PARCEL ID			
VTNL086.				
AMOUNT				
DUE				
TUONA	0.00			
PAID	0.00			
Bal				
Due	l			

## TOWN OF READSBORO

TAX YEAR 023-2024

2ND	PAYMENT DUE				
12/10/2023					
	OWNER NAME				
FREEMAN	N-O'DELL				
	PARCEL ID				
VTNL086.					
AMOUNT					
DUE					
TRUOMA	0.00				
PAID	0.00				
Bal					
Due					

## TOWN OF READSBORO

**TAX YEAR**023-2024

3RI	PAYMENT DUE
03.	/10/2024
	OWNER NAME
FREEMAN	-O'DELL CHRISTOPHER
	PARCEL ID
VTNL08	6.
AMOUNT	
DUE	
AMOUNT	0.00
PAID	0.00
Bal	
Due	

<b>4</b> TH	PAYMENT DUE				
05,	05/10/2024				
C	WNER NAME				
FREEMAN-	O'DELL CHRISTOPHER				
	PARCEL ID				
VTNL086.	,				
AMOUNT					
DUE					
AMOUNT	0.00				
PAID	0.00				
Bal					
Due					









### TOWN OF READSBORO

### PO BOX 187

### READSBORO VT 05350 clerk@readsborovt.org (802) 423-5405

Turn over to the new owner if you have sold this property.

PARCEL ID	BILL DATE	TAX YEAR
ALPS020.163	07/18/2023	2023-2024

TAXES UNPAID AFTER THE DUE DATE ARE DELINQUENT. MAXIMUM INTEREST AS ALLOWED BY LAW WILL BE CHARGED IN ADDITION TO A COLLECTORS FEE OF 8%. YOUR COOPERATION IS GREATLY APPRECIATED.

Description: LAND Location: OBERDORF RD

TAX BILL

FULLER STEPHEN

595 MAIN ST S. GLASTONBURY VT 06073

SCL CODE: 161 SPAN # 513-161-10668 TOTAL PARCEL ACRES 1.10

FOR INCOME TAX PURPOSES

ASSESSED V	ALUE	NONHOMESTEAD
REAL	12,200	12,200
TOTAL TAXABLE VALUE	12,200	12,200
GRAND LIST VALUES	122.00	122.00

$\succeq$	VIIVITATENT MI	VEO						757	TTO A DITO	T MASS	~	$\longrightarrow$
(	MUNICIPAL TA								DUCATIO			
TAX RATE NAME	TAX RATE	x GRAND	LIST =	TAXES	TAX	RATE	NAME	TAX	RATE	x GRA	ND LIST =	TAXES
Municipal	1.0189	x1:	22.00=	124.29								
Local Agreement	0.0103	x1:	22.00=	1.26	NONH	OMESTE	AD EDU	JCATION	1.4391		x122.00=	175.57
								erse side for calculation				
						Payme	nts	TOTA	L EDUC	ATION	TAX	175.57
					1	09/	10/202	3 EDUCATIO	N STAT	E PAY	MENT	
						,	,		ION NE	T TAX	DUE	
					2	12/	10/202	:3	Į.	AX SU	MMARY	
								M	unici	pal +	Education	
				105 55	3	03/	10/202	4	TOTA	L TAX		301.12
	TOTAL MUNI			125.55				TOTAL ST	מם שידעי	VMENT	1	
M	UNICIPAL STAT	E PAYME	NT		4	05/	10/202	4				
	MUNICIPAL NE	TAX D	UE					TOTAL	NET TA	X DUE	1	

#### DETACH THE STUBS BELOW AND RETURN WITH YOUR PAYMENT

#### TOWN OF READSBORO **TAX YEAR** 023-2024

1ST	PAYMENT	DUE
09/	10/2023	
(	OWNER NAM	Œ
FULLER S	TEPHEN	
	PARCEL II	)
ALPS020.	163	
AMOUNT		
DUE		
TRUOMA		0.00
PAID		<b>0.00</b>
Bal		
Due		,

## TOWN OF READSBORO

TAX YEAR 023-2024

2ND	PAYMENT DUE
12/	10/2023
	OWNER NAME
FULLER	STEPHEN
	PARCEL ID
ALPS020	0.163
AMOUNT	
DUE	
TRUOMA	0.00
PAID	
Bal	
Due	

## TOWN OF READSBORO

**TAX YEAR**023-2024

(3RI	PAYMENT DUE
03.	/10/2024
	OWNER NAME
FULLER	STEPHEN
	PARCEL ID
ALPS02	0.163
AMOUNT	
DUE	
AMOUNT	0.00
PAID	0.00
Bal	
Due	

4TH	I PAYMENT	DUE `	
05/10/2024			
	WNER NAM	ME	
FULLER S	TEPHEN		
	PARCEL 1	ID	
ALPS020	.163		
AMOUNT			
DUE			
AMOUNT		0.00	
PAID		0.00	
Bal			
Due			









## TOWN OF READSBORO

#### PO BOX 187

### READSBORO VT 05350 clerk@readsborovt.org (802) 423-5405

Turn over to the new owner if you have sold this property.

 PARCEL ID
 BILL DATE
 TAX YEAR

 T15X500.
 07/18/2023
 2023-2024

TAXES UNPAID AFTER THE DUE DATE ARE DELINQUENT. MAXIMUM INTEREST AS ALLOWED BY LAW WILL BE CHARGED IN ADDITION TO A COLLECTORS FEE OF 8%. YOUR COOPERATION IS GREATLY APPRECIATED.

Description: LAND & DWELLING Location: 614 BILL T DRIVE

TAX BILL

GAGLIARDUCCI CAROLYN
GAGLIARDUCCI MICHAEL

P.O.BOX 352

READSBORO VT 05350

HOUSESITE TAX INFORMATION

SPAN # 513-161-10287 SCL CODE: 161

TOTAL PARCEL ACRES 7.00 HOUSESITE VALUE 163,200

HOUSESITE EDUCATION TAX 2,160.28
HOUSESITE MUNICIPAL TAX 1 679 65

HOUSESITE MUNICIPAL TAX 1,679.65 HOUSESITE TOTAL TAX 3,839.93

FOR INCOME TAX PURPOSES

	ASSESSED VAL	UE		HOMESTEA	AD.	
REAL		169,500		169,500		
TOTAL TAXABLE	VALUE	169,500		169,500		
GRAND LIST V	<b>/ALUES</b>	1,695.00		1,695.00		
TAX RATE NAME	MUNICIPAL TAX TAX RATE 2	KES GRAND LIST =	TAXES	TAX RATE NAME	EDUCATION TAXES TAX RATE x GRAND LIST =	TAXES
Municipal Local Agreement	1.0189	x1,695.00= x1,695.00=	1,727.03 17.46		ON 1.3237 x1,695.00=  rse side for education calculation information.	2,243.67
				Payments 1 09/10/2023 2 12/10/2023	TOTAL EDUCATION TAX EDUCATION STATE PAYMENT EDUCATION NET TAX DUE	2,243.67
	TOTAL MUNIC UNICIPAL STATE MUNICIPAL NET	PAYMENT	1,744.49	3 03/10/2024 4 05/10/2024	TAX SUMMARY  Municipal + Educati  TOTAL TAX  TOTAL STATE PAYMENT  TOTAL NET TAX DUE	on 3,988.16

#### DETACH THE STUBS BELOW AND RETURN WITH YOUR PAYMENT

## TOWN OF READSBORO TAX YEAR 023-2024

$\overline{}$	
1ST	PAYMENT DUE
09/1	10/2023
-	OWNER NAME
,	WHER HAME
GAGLIARD	UCCI CAROLYN
	PARCEL ID
T15X500.	
AMOUNT	
DUE	
TUNOMA	0.00
PAID	0.00
Bal	
\Due	

## TOWN OF READSBORO TAX YEAR 023-2024

2NE	PAYMENT DUE			
12/	12/10/2023			
	OWNER NAME			
GAGLIA	RDUCCI CAROLYN			
	PARCEL ID			
T15X500	).			
AMOUNT				
DUE				
AMOUNT	0.00			
PAID				
Bal				
Due				

## TOWN OF READSBORO TAX YEAR023-2024

PAYMENT DUE
/10/2024
OWNER NAME
DUCCI CAROLYN
PARCEL ID
0.
0.00
0.00

4TH	PAY	MENT	DUE	
05	/10/	2024		
C	WNE	NAM	E	
GAGLIARD	UCCI	CARO:	LYN	
	PARC	EL I	D	
T15X500				
AMOUNT				
DUE				
AMOUNT			0.00	
PAID			0.00	
Bal		•		
Due				









123005713

## TOWN OF READSBORO

#### PO BOX 187

#### READSBORO VT 05350 clerk@readsborovt.org (802) 423-5405

Turn over to the new owner if you have sold this property.

PARCEL ID BILL DATE TAX YEAR T29X215. 07/18/2023 2023-2024

TAXES UNPAID AFTER THE DUE DATE ARE DELINQUENT. MAXIMUM INTEREST AS ALLOWED BY LAW WILL BE CHARGED IN ADDITION TO A COLLECTORS FEE OF 8%. YOUR COOPERATION IS GREATLY APPRECIATED.

Description: LAND & DWELLING Location: 3814 VT ROUTE 100

TAX BILL

GALORENZO DREW GALORENZO DONNA 3814 VT RT 100 READSBORO VT 05350

HOUSESITE TAX INFORMATION SPAN # 513-161-10787 SCL CODE: 161 TOTAL PARCEL ACRES 7.00 HOUSESITE VALUE 364,700 HOUSESITE EDUCATION TAX 4,827.53 HOUSESITE MUNICIPAL TAX 3,753.49 HOUSESITE TOTAL TAX 8,581.02

FOR INCOME TAX PURPOSES

	ASSESSED VA	e		HOMESTEA	AD	
REAL	ASSESSED VAL	374,700		374,700		
TOTAL TAXABI	LE VALUE	374,700		374,700		
GRAND LIS	T VALUES  MUNICIPAL TA	3,747.00 AXES		3,747.00	EDUCATION TAXES	
TAX RATE NAME	TAX RATE	x GRAND LIST =	TAXES	TAX RATE NAME	TAX RATE x GRAND LIST =	TAXES
Municipal Local Agreement	1.0189 0.0103	x3,747.00= x3,747.00=	3,817.79 38.59		ON 1.3237 x3,747.00=  rse side for education calculation information.	4,959.90
				Payments 1 09/10/2023	TOTAL EDUCATION TAX EDUCATION STATE PAYMENT EDUCATION NET TAX DUE	4,959.90
				2 12/10/2023	TAX SUMMARY Municipal + Education	
	TOTAL MUNI MUNICIPAL STAT MUNICIPAL NE	E PAYMENT	3,856.38	3 03/10/2024 4 05/10/2024	TOTAL TAX S TOTAL STATE PAYMENT TOTAL NET TAX DUE	3,816.28

#### DETACH THE STUBS BELOW AND RETURN WITH YOUR PAYMENT

#### TOWN OF READSBORO **TAX YEAR** 023-2024

1ST	PAYMENT DUE		
09/2	09/10/2023		
(	OWNER NAME		
GALORENZ	O DREW		
	PARCEL ID		
T29X215.			
AMOUNT			
DUE			
AMOUNT	0.00		
PAID	0.00		
Bal			
Due			

#### TOWN OF READSBORO **TAX YEAR** 023-2024

2NE	PAYMENT DUE
12/	10/2023
	OWNER NAME
GALORE	NZO DREW
	PARCEL ID
T29X215	5.
AMOUNT	
DUE	
AMOUNT	0.00
PAID	0.00
Bal	
Due	

#### TOWN OF READSBORO **TAX YEAR**023-2024

03/10/2  OWNE	024 <b>R NAME</b>
	R NAME
GALORENZO DRE	
OTHEOREM DO DIG	CW
PARC	CEL ID
T29X215.	
AMOUNT	
DUE	
AMOUNT	0.00
PAID	0.00
Bal	
Due	

<b>4</b> TH	PAYMEN	T DUE		
05/10/2024				
C	OWNER NAME			
GALORENZ	O DREW			
	PARCEL	ID		
T29X215.				
TRUOMA				
DUE				
AMOUNT		0.00		
PAID		0.00		
Bal	·			
Due				







### TOWN OF READSBORO

#### PO BOX 187

#### READSBORO VT 05350 clerk@readsborovt.org (802) 423-5405

Turn over to the new owner if you have sold this property.

PARCEL ID	BILL DATE	TAX YEAR
T28X500.	07/18/2023	2023-2024

TAXES UNPAID AFTER THE DUE DATE ARE DELINQUENT. MAXIMUM INTEREST AS ALLOWED BY LAW WILL BE CHARGED IN ADDITION TO A COLLECTORS FEE OF 8%. YOUR COOPERATION IS GREATLY APPRECIATED.

Description: LAND Location: RUBA DRIVE

TAX BILL

GATZ DONALD GATZ JACQUELINE 10 BRIAN LANE

MOUNT SINAI NY 11766

SPAN # 513-161-10349 SCL CODE: 161 TOTAL PARCEL ACRES 80.00

FOR INCOME TAX PURPOSES

		TON THEORIE THE TONGOBE
ASSESSED VAI	LUE	NONHOMESTEAD
REAL	113,000	113,000
EXEMPTION		
LAND USE -	53,200	53,200
TOTAL TAXABLE VALUE	59,800	59,800
GRAND LIST VALUES	598.00	598.00

GRAND LIST	VALUES	330.00			030.00	
	MUNICIPAL T	AXES			EDUCATION TAXES	
TAX RATE NAME	TAX RATE	x GRAND LIST =	TAXES	TAX RATE NAME	TAX RATE x GRAND LIST =	TAXES
Municipal	1.0189	x598.00=	609.30	ı		
Local Agreement	0.0103	x598.00=	6.16	NONHOMESTEAD EDUCA	TION 1.4391 x598.00=	860.58
					se side for education calculation information.	
				Payments	TOTAL EDUCATION TAX	860.58
				1 09/10/2023	EDUCATION STATE PAYMENT EDUCATION NET TAX DUE	
				2 12/10/2023	TAX SUMMARY	
				3 03/10/2024	Municipal + Education	
	TOTAL MUN	ICIPAL TAX	615.46		TOTAL TAX	1,476.04
,	MUNICIPAL STA				TOTAL STATE PAYMENT	
•	MUNICIPAL NE			4 05/10/2024	TOTAL NET TAX DUE	
	MUNICIPAL NE	ET TAX DUE			TOTAL NEI TAX DUE	

#### DETACH THE STUBS BELOW AND RETURN WITH YOUR PAYMENT

#### TOWN OF READSBORO **TAX YEAR** 023-2024

1ST	PAYMENT	DUE
09/2	10/2023	
(	OWNER NAM	E
GATZ DON	ALD	
	PARCEL ID	)
T28X500.		
AMOUNT		
DUE		
AMOUNT		64.44
PAID		<u> </u>
Bal		
Due		

#### TOWN OF READSBORO TAX YEAR 023-2024

2NE	PAYMENT DUE	
12/10/2023		
	OWNER NAME	
GATZ DO	ONALD	
	PARCEL ID	
T28X500	).	
AMOUNT		
DUE		
AMOUNT	0.00	
PAID	0.00	
Bal		
Due		

#### TOWN OF READSBORO **TAX YEAR**023-2024

3RI	PAYMENT DUE
03,	/10/2024
	OWNER NAME
GATZ DO	NALD
	PARCEL ID
T28X50	0.
AMOUNT	
DUE	
AMOUNT	0.00
PAID	0.00
Bal	
Due	

4TH	PAY	MENT	DUE	
05	/10/2	024		
C	WNER	NAM	E	
GATZ DON	ALD			
	PARCI	EL I	D	
T28X500				
AMOUNT				
DUE				
AMOUNT			0.0	$\cap$
PAID			0.0	0
Bal				
Due				
	•	•	•	_











## TOWN OF READSBORO

#### PO BOX 187

#### READSBORO VT 05350 clerk@readsborovt.org (802) 423-5405

Turn over to the new owner if you have sold this property.

PARCEL ID BILL DATE TAX YEAR T15X400. 07/18/2023 2023-2024

TAXES UNPAID AFTER THE DUE DATE ARE DELINQUENT. MAXIMUM INTEREST AS ALLOWED BY LAW WILL BE CHARGED IN ADDITION TO A COLLECTORS FEE OF 8%. YOUR COOPERATION IS GREATLY APPRECIATED.

Description: LAND & DWELLING Location: 492 BILL T DRIVE

TAX BILL

GAUDET MARIE 492 BILL T DRIVE READSBORO VT 05350

HOUSESITE TAX INFORMATION SPAN # 513-161-10264 SCL CODE: 161 1.00 TOTAL PARCEL ACRES HOUSESITE VALUE 190,800 HOUSESITE EDUCATION TAX 2,525.62 HOUSESITE MUNICIPAL TAX 1,963.70 HOUSESITE TOTAL TAX 4,489.32

FOR INCOME TAX PURPOSES

ASSESSED VALUE				HOMESTE	AD.	
REAL		190,800		190,800		
TOTAL TAXABLE	E VALUE	190,800		190,800		
GRAND LIST	VALUES	1,908.00		1,908.00		
TAX RATE NAME	MUNICIPAL TA TAX RATE	XES x GRAND LIST =	TAXES	TAX RATE NAME	EDUCATION TAXES  TAX RATE ** GRAND LIST =	TAXES
Municipal Local Agreement	1.0189	x1,908.00= x1,908.00=		HOMESTEAD EDUCATION See reven		2,525.62
				Payments	TOTAL EDUCATION TAX	2,525.62
				1 09/10/2023	EDUCATION STATE PAYMENT EDUCATION NET TAX DUE	
				2 12/10/2023	TAX SUMMARY Municipal + Education	on
M	TOTAL MUNICIPAL STATE	E PAYMENT	1,963.70	3 03/10/2024 4 05/10/2024	TOTAL TAX TOTAL STATE PAYMENT TOTAL NET TAX DUE	4,489.32

#### TOWN OF READSBORO **TAX YEAR** 023-2024

1ST	PAYMENT DUE
09/	10/2023
	OWNER NAME
GAUDET	MARIE
	PARCEL ID
T15X400.	
AMOUN	3
DUE	
TUUOMA	399.74
PAID	333.74
Bal	
Due	

#### TOWN OF READSBORO **TAX YEAR** 023-2024

2ND	PAYMENT DUE
12/	10/2023
	OWNER NAME
GAUDET	MARIE
	PARCEL ID
T15X400	).
AMOUNT	
DUE	
TRUOMA	0.00
PAID	
Bal	
Due	
_	

#### TOWN OF READSBORO TAX YEAR023-2024

( 3RI	PAYMENT DUE
03.	/10/2024
	OWNER NAME
GAUDET	MARIE
	PARCEL ID
T15X40	0.
AMOUNT	
DUE	
AMOUNT	0.00
PAID	0.00
Bal	
Due	

4TH	PAYMENT	DUE					
05,	05/10/2024						
C	WNER NAM	E					
GAUDET	MARIE						
	PARCEL I	D					
T15X400.							
TRUOMA							
DUE							
AMOUNT		0.00					
PAID		0.00					
Bal							
Due							











## TOWN OF READSBORO

#### PO BOX 187

### READSBORO VT 05350 clerk@readsborovt.org (802) 423-5405

Turn over to the new owner if you have sold this property.

PARCEL ID	BILL DATE	TAX YEAR
T14X050.1	07/18/2023	2023-2024

TAXES UNPAID AFTER THE DUE DATE ARE DELINQUENT. MAXIMUM INTEREST AS ALLOWED BY LAW WILL BE CHARGED IN ADDITION TO A COLLECTORS FEE OF 8%. YOUR COOPERATION IS GREATLY APPRECIATED.

Description: LAND & DWELLING Location: 368 BOWEN DRIVE

TAX BILL

GIDDINGS CHERIE & DAVID TRUSTEES

GIDDINGS FAMILY TRUST

368 BOWEN DR

READSBORO VT 05350

HOUSESITE TAX INFORMATION

SPAN # 513-161-10294 SCL CODE: 161

TOTAL PARCEL ACRES 83.00

HOUSESITE VALUE 337,500

HOUSESITE EDUCATION TAX 4,467.49

HOUSESITE MUNICIPAL TAX 3,473.55 HOUSESITE TOTAL TAX 7,941.04

FOR INCOME TAX PURPOSES

						1 01( 11	NCOLIT	IAN I OILL	ЛОЦО	
;	ASSESSED	VALUE	1		HOMESTEAD					
REAL			423,200		423,200					
EXEMPTION										
LAND USE			65 <b>,</b> 100		65,100					
TOTAL TAXABLE	VALUE		358,100		358,100					
GRAND LIST V	VALUES		3,581.00		3,581.00					
	MUNICIPA	L TAXES	3			ED	UCATIO	N TAXES		$\overline{}$
TAX RATE NAME	TAX RAT	re x G	RAND LIST =	TAXES	TAX RATE NAME	TAX	RATE	x GRAND LIS	T =	TAXES
Municipal Local Agreement	1.01		x3,581.00= x3,581.00=	3,648.67 36.88	HOMESTEAD EDUCATION		1.3237	x3,581.0	0=	4,740.17

TAX RATE NAME	TAX RATE	x GRAND I	IST =	TAXES	TAX	RATE	NAME	TAX RA	TE	x GRA	ND LIST =	=	TAXES
Municipal Local Agreement	1.0189 0.0103	x3,583 x3,583		3,648.67 36.88		STEAD	EDUCATIO	ON 1.3	3237	х	3,581.00=	4	1,740.17
								rse side for edu calculation info					
						Payme	nts	TOTAL E	EDUC.	ATION	TAX	4,	740.17
					1	09/	10/2023	EDUCATION S	STAT	E PAY	MENT		
								EDUCATION	NE.	T TAX	DUE		
					2	12/	10/2023		ı V	AX SU	MMARY		
								Mun	icir	oal +	Educat	ion	
					3	03/	10/2024	Т	OTA	L TAX		8.	425.72
	TOTAL MUNI			3,685.55				TOTAL STATE	. D.	VMENT		•	
M	UNICIPAL STAT				4	05/	10/2024						
	MUNICIPAL NE	ET TAX DU	E					TOTAL NET	г та	X DUE			J

DETACH THE STUBS BELOW AND RETURN WITH YOUR PAYMENT

## TOWN OF READSBORO

**TAX YEAR** 023-2024

15T	PAYMENT DUE
09/2	10/2023
(	OWNER NAME
GIDDINGS	CHERIE & DAVID
	PARCEL ID
r14X050.	1
AMOUNT	
DUE	
TUUOMA	0.00
PAID	0.00
Bal	
Due	

#### TOWN OF READSBORO

TAX YEAR 023-2024

2NE	PAYMENT DUE
12/	10/2023
	OWNER NAME
GIDDING	GS CHERIE & DAVID
	PARCEL ID
T14X050	).1
AMOUNT	
DUE	
TRUOMA	0.00
PAID	0.00
Bal	
Due	

#### TOWN OF READSBORO **TAX YEAR**023-2024

3RI	PAYMENT DUE
03.	/10/2024
	OWNER NAME
GIDDING	S CHERIE & DAVID
	PARCEL ID
T14X05	0.1
AMOUNT	
DUE	
AMOUNT	0.00
PAID	0.00
Bal	
Due	

4TH	PAYMENT DUE							
05,	/10/2024							
OWNER NAME								
GIDDINGS	CHERIE & DAVID							
	PARCEL ID							
T14X050.	.1							
AMOUNT								
DUE								
AMOUNT	0.00							
PAID	0.00							
Bal								
Due								
	·							









## TOWN OF READSBORO

#### PO BOX 187

#### READSBORO VT 05350 clerk@readsborovt.org (802) 423-5405

Turn over to the new owner if you have sold this property.

PARCEL ID	BILL DATE	TAX YEAR
T07X800.	07/18/2023	2023-2024

TAXES UNPAID AFTER THE DUE DATE ARE DELINQUENT. MAXIMUM INTEREST AS ALLOWED BY LAW WILL BE CHARGED IN ADDITION TO A COLLECTORS FEE OF 8%. YOUR COOPERATION IS GREATLY APPRECIATED.

Description: LAND & DWELLING Location: 130 GOLD MINE RD

TAX BILL

SPAN # 513-161-10689 SCL CODE: 161

TOTAL PARCEL ACRES

55.90

GILBERT KERRIE A

GILBERT GREGORY, MCNIFF MARIE

130 GOLDMINE ROAD READSBORO VT 05350

FOR INCOME TAX PURPOSES

ASSESSED V	ALUE	NONHOMESTEAD
REAL	296,000	296,000
EXEMPTION		
LAND USE	69,200	69 <b>,</b> 200
TOTAL TAXABLE VALUE	226,800	226,800
GRAND LIST VALUES	2,268.00	2,268.00

	MUNICIPAL T	AXES						E	UCATIO	N TAXE	S	
TAX RATE NAME	TAX RATE	x GRAND	LIST =	TAXES	TAX	RATE	NAME	TAX	RATE	x GRA	ND LIST =	TAXES
Municipal Local Agreement	1.0189 0.0103		68.00= 68.00=	2,310.84 23.36		MESTE	AD EDU	CATION	1.4391	x	2,268.00=	3,263.88
								erse side for calculation				
					- :	Payme	nts	TOTA	L EDUC	CATION	TAX	3,263.88
					1	09/1	10/202	3 EDUCATIO	N STA	CE PAY	MENT	
								EDUCAT	ION NE	TAX	DUE	
					2	12/1	10/202	3	Ц	AX SU	MMARY	
								M	unici	pal +	Educat	ion
	momar white	CIDAL M	3 V	2,334.20	3	03/1	10/202	4	TOTA	L TAX		5,598.08
	TOTAL MUNI			2,334.20				TOTAL ST	ATE PA	AYMENT	ı	
M	UNICIPAL STAT				4	05/1	10/202	4				
	MUNICIPAL NE	TAX D	UE					TOTAL	NET TA	AK DUE		

#### DETACH THE STUBS BELOW AND RETURN WITH YOUR PAYMENT

#### TOWN OF READSBORO **TAX YEAR** 023-2024

<b>1ST</b>	PAYMENT	DUE
09/	10/2023	
(	OWNER NAI	ME
GILBERT	KERRIE A	
	PARCEL I	D
T07X800.		
AMOUNT		
DUE		
TRUOMA		0.00
PAID		<b>0.00</b>
Bal		
Due		

#### TOWN OF READSBORO TAX YEAR 023-2024

PAYMENT DUE
10/2023
OWNER NAME
T KERRIE A
PARCEL ID
).
0.00

#### TOWN OF READSBORO TAX YEAR023-2024

3RI	PAYMENT DUE
03,	/10/2024
	OWNER NAME
GILBERT	KERRIE A
	PARCEL ID
T07X80	0.
AMOUNT	
DUE	
AMOUNT	0.00
PAID	0.00
Bal	_
Due	

<b>4</b> TH	PAYME	ENT	DUE
05,	/10/20	24	
C	WNER 1	IMAN	C
GILBERT	KERRIE	A	
	PARCEI	L II	)
T07X800.			
TRUOMA			
DUE			
TUUOMA			0.00
PAID			0.00
Bal			
Due			











## TOWN OF READSBORO

### PO BOX 187

#### READSBORO VT 05350 clerk@readsborovt.org (802) 423-5405

Turn over to the new owner if you have sold this property.

PARCEL ID	BILL DATE	TAX YEAR
T06X250.	07/18/2023	2023-2024

TAXES UNPAID AFTER THE DUE DATE ARE DELINQUENT. MAXIMUM INTEREST AS ALLOWED BY LAW WILL BE CHARGED IN ADDITION TO A COLLECTORS FEE OF 8%. YOUR COOPERATION IS GREATLY APPRECIATED.

Description: LAND Location: CASE LANE

TAX BILL

GILBERTIE RALPH & INGRID

3 INWOOD LN

WESTPORT CT 06880

SPAN # 513-161-10295 SCL CODE: 161 TOTAL PARCEL ACRES 67.70

FOR INCOME TAX PURPOSES

[	ASSESSED VA	LUE				NONHOMESTEAD	
REAL		118,700				118,700	
TOTAL TAXABLE	VALUE	118,700				118,700	
GRAND LIST	VALUES	1,187.00				1,187.00	,
	MUNICIPAL T	AXES			EDUCATIO	N TAXES	
TAX RATE NAME	TAX RATE	x GRAND LIST =	TAXES	TAX RATE NAME	TAX RATE	x GRAND LIST =	TAXES
Municipal	1.0189	x1,187.00=	1,209.40				
Local Agreement	0.0103	x1,187.00=	12.23	NONHOMESTEAD EDUCATION	1.4391	x1,187.00=	1,708.21
				See reverse side			
				tax rate calcula	tion informat	ion.	

Municipal	1.0189	x1,187.00=	1,209.40						
Local Agreement	0.0103	x1,187.00=	12.23	NONHOMESTEAD	EDUCATIO	N 1.4	391 x	:1,187.00=	1,708.21
						side for educ ulation info			
				Payment	ts	TOTAL E	DUCATION	TAX	1,708.21
				1 09/10	/2023 <b>E</b> I	UCATION S	TATE PAY	MENT	
						EDUCATION	NET TAX	DUE	
				2 12/10	/2023		TAX SU	MMARY	
						Muni	.cipal +	<b>Educati</b>	on
	TOTAL MUNICI	דסאד ייאע	1,221.63	3 03/10	/2024	T	OTAL TAX		2,929.84
MUN	NICIPAL STATE		1,221.00	4 05/10	<b>T</b> C	TAL STATE	PAYMENT	J	
_	MINTCTPAT. NET			05/10	,	TOTAL NET	TAX DUE	!	

#### DETACH THE STUBS BELOW AND RETURN WITH YOUR PAYMENT

#### TOWN OF READSBORO **TAX YEAR** 023-2024

$\overline{}$	$\overline{}$	
1ST	PAYMENT DUE	
09/10/2023		
OWNER NAME		
GILBERTI	E RALPH & INGRID	
PARCEL ID		
r06x250.		
AMOUNT		
DUE		
TUOMA	0.00	
PAID	0.00	
Bal		
Due		

#### TOWN OF READSBORO **TAX YEAR** 023-2024

$\overline{}$			
2NE	PAYMENT DUE		
12/10/2023			
OWNER NAME			
GILBER	TIE RALPH & INGRID		
PARCEL ID			
T06X250.			
AMOUNT			
DUE			
TUUOMA	0.00		
PAID	0.00		
Bal			

#### TOWN OF READSBORO **TAX YEAR**023-2024

(3RI	PAYMENT DUE	
03/10/2024		
OWNER NAME		
GILBERT	IE RALPH & INGRID	
PARCEL ID		
T06X25	0.	
AMOUNT		
DUE		
AMOUNT	0.00	
PAID	0.00	
Bal		
Due		

4TH	PAYMENT DUE	
05/10/2024		
OWNER NAME		
GILBERTI	E RALPH & INGRID	
PARCEL ID		
T06X250.		
AMOUNT		
DUE		
AMOUNT	0.00	
PAID	0.00	
Bal		
Due		











# TOWN OF READSBORO

# PO BOX 187

# READSBORO VT 05350 clerk@readsborovt.org (802) 423-5405

Turn over to the new owner if you have sold this property.

PARCEL ID	BILL DATE	TAX YEAR
T16X201.	07/18/2023	2023-2024

TAXES UNPAID AFTER THE DUE DATE ARE DELINQUENT. MAXIMUM INTEREST AS ALLOWED BY LAW WILL BE CHARGED IN ADDITION TO A COLLECTORS FEE OF 8%. YOUR COOPERATION IS GREATLY APPRECIATED.

Description: LAND & DWELLING Location: 639 SHIPPEE HILL RD

TAX BILL

GINGRAS AARON T GINGRAS DEBRAH J 4 AARONS WAY HARWICH MA 02645 SPAN # 513-161-10360 SCL CODE: 161 TOTAL PARCEL ACRES 43.88

FOR INCOME TAX PURPOSES

ASSESSED V	ALUE	NONHOMESTEAD
REAL	221,900	221,900
TOTAL TAXABLE VALUE	221,900	221,900
GRAND LIST VALUES	2,219.00	2,219.00

GRAND LIST	VALUES	2,213.00								۷,	, 210	• 00	
	MUNICIPAL T	AXES					El	DUCATIO	N TA	XES			
TAX RATE NAME	TAX RATE	x GRAND LIST =	TAXES	TAX	RATE	NAME	TAX	K RATE	жG	RAND	LIST	=	TAXES
Municipal Local Agreement	1.0189 0.0103	x2,219.00= x2,219.00=	2,260.90 22.86		OMESTE	AD EDU	UCATION	1.4391		x2,2	19.00=	=	3,193.36
							verse side for e calculation						
					Payme	nts	TOTA	L EDU	CATI	ON T	AX		3,193.36
				1	09/	10/202	EDUCATION EDUCATION						
				2	12/	10/202	23	11	ΆX	SUMM	ARY		
								<b>funic</b> i	pal	+ E	duca	tior	n
	TOTAL MUN	ICIPAL TAX	2,283.76	3	03/	10/202	24	TOT	AL T	AX			5,477.12
1	MUNICIPAL STA	TE PAYMENT		4	05/	10/202	TOTAL ST	TATE P	AYME	NT			
	MUNICIPAL N	ET TAX DUE			007	,	TOTAL	NET T	AX D	UE			

#### DETACH THE STUBS BELOW AND RETURN WITH YOUR PAYMENT

#### TOWN OF READSBORO **TAX YEAR** 023-2024

1ST	PAYMENT	DUE
09/1	10/2023	
(	OWNER NAM	Œ
GINGRAS	AARON T	
:	PARCEL II	)
T16X201.		
AMOUNT		
DUE		
TUOMA		0.00
PAID		0.00
Bal		
Due		

#### TOWN OF READSBORO TAX YEAR 023-2024

2ND	PAYMENT DUE				
12/	10/2023				
	OWNER NAME				
GINGRAS	S AARON T				
	PARCEL ID				
T16X201.					
AMOUNT					
DUE					
AMOUNT	0.00				
PAID	<b>0.</b> 00				
Bal					
Due					

#### TOWN OF READSBORO **TAX YEAR**023-2024

3RI	PAYMENT DUE
03,	/10/2024
	OWNER NAME
GINGRAS	AARON T
	PARCEL ID
T16X20	1.
AMOUNT	
DUE	
AMOUNT	0.00
PAID	0.00
Bal	
Due	

0.0
00







# TOWN OF READSBORO

# PO BOX 187

## READSBORO VT 05350 clerk@readsborovt.org (802) 423-5405

Turn over to the new owner if you have sold this property.

 PARCEL ID
 BILL DATE
 TAX YEAR

 T14X450.09
 07/18/2023
 2023-2024

TAXES UNPAID AFTER THE DUE DATE ARE DELINQUENT. MAXIMUM INTEREST AS ALLOWED BY LAW WILL BE CHARGED IN ADDITION TO A COLLECTORS FEE OF 8%. YOUR COOPERATION IS GREATLY APPRECIATED.

Description: LAND & DWELLING Location: 2319 WEST HILL DR

TAX BILL

GIOVACCHINO PAUL GIOVACCHINO ROSE 26 BEE MTN RD OXFORD CT 06478 
 SPAN # 513-161-10783
 SCL CODE: 161

 TOTAL PARCEL ACRES
 22.00

FOR INCOME TAX PURPOSES

ASSESSED V	ALUE	NONHOMESTEAD
REAL	161,600	161,600
TOTAL TAXABLE VALUE	161,600	161,600
GRAND LIST VALUES	1,616.00	1,616.00
MIINTCTDAT.	ΨΑΥΕς	EDUCATION TAXES

	MUNICIPAL T	AYES						EDII	CATION	πλγπο		
TAX RATE NAME	TAX RATE	x GRAND	LIST =	TAXES	TAX	RATE	NAME		RATE		ND LIST	= TAXES
Municipal Local Agreement	1.0189 0.0103		16.00= 16.00=	1,646.53 16.64		OMESTE.	AD EDU	JCATION 1	1.4391	x.	1,616.00	= 2,325.5
								erse side for e calculation in				
						Payme	nts	TOTAL	EDUC	ATION	TAX	2,325.5
					1	09/	10/202	3 EDUCATION EDUCATI				
					2	12/	10/202	3	11/2	X SU	MMARY	
					3	03/	10/202				Educa	
	TOTAL MUNI	CIPAL T	AX	1,663.17	5	037.	10/202			L TAX		3,988.7
MU	JNICIPAL STAT	TE PAYME	NT		4	05/	10/202					
	MUNICIPAL NE	TAX D	UE					TOTAL N	ET TA	X DUE		

#### DETACH THE STUBS BELOW AND RETURN WITH YOUR PAYMENT

# TOWN OF READSBORO TAX YEAR 023-2024

1ST	PAYMENT	DUE
09/	10/2023	
(	OWNER NAM	Œ
GIOVACCH	INO PAUL	
	PARCEL II	)
T14X450.	09	
AMOUNT		
DUE		
TUNOMA		0.00
PAID		
Bal		
Due		

# TOWN OF READSBORO TAX YEAR 023-2024

2ND	PAYMENT I	OUE						
12/	12/10/2023							
	OWNER NAME							
GIOVACCHINO PAUL								
PARCEL ID								
T14X450.09								
TRUOMA								
DUE								
TRUOMA		0.00						
PAID								
Bal								
Due								

# TOWN OF READSBORO TAX YEAR023-2024

3RI	PAYMENT DUE
03,	/10/2024
	OWNER NAME
GIOVACC	HINO PAUL
	PARCEL ID
T14X45	0.09
AMOUNT	
DUE	
AMOUNT	0.00
PAID	0.00
Bal	
Due	

<b>4</b> TH	PAYMENT	DUE
05.	/10/2024	
C	WNER NAM	E
GIOVACCH	INO PAUL	
	PARCEL II	)
T14X450.	.09	
AMOUNT		
DUE		
AMOUNT		0.00
PAID		0.00
Bal		
Due		









# TOWN OF READSBORO

# PO BOX 187

## READSBORO VT 05350 clerk@readsborovt.org (802) 423-5405

Turn over to the new owner if you have sold this property.

PARCEL ID	BILL DATE	TAX YEAR
T23X550.	07/18/2023	2023-2024

TAXES UNPAID AFTER THE DUE DATE ARE DELINQUENT. MAXIMUM INTEREST AS ALLOWED BY LAW WILL BE CHARGED IN ADDITION TO A COLLECTORS FEE OF 8%. YOUR COOPERATION IS GREATLY APPRECIATED.

Description: LAND & DWELLING Location: 1352 KING HILL RD

TAX BILL

SPAN # 513-161-10026 TOTAL PARCEL ACRES

SCL CODE: 161

10.40

GIRARD STEVEN C GIRARD TINA M 171 MEADOW ST

WESTFIELD MA 01085

TOTAL MUNICIPAL TAX

MUNICIPAL STATE PAYMENT

MUNICIPAL NET TAX DUE

FOR INCOME TAX PURPOSES

EDUCATION NET TAX DUE

TOTAL STATE PAYMENT

TOTAL NET TAX DUE

TOTAL TAX

TAX SUMMARY Municipal + Education

	ASSESSED VA	TUE					NONHOMESTEAD	
REAL		96,300					96,300	
TOTAL TAXABLE	VALUE	96,300					96,300	
GRAND LIST V	/ALUES	963.00					963.00	
	MUNICIPAL T	AXES			EL	UCATIO	N TAXES	$\overline{}$
TAX RATE NAME	TAX RATE	x GRAND LIST =	TAXES	TAX RATE NAME	TAX	RATE	x GRAND LIST =	TAXES
Municipal Local Agreement	1.0189 0.0103	x963.00= x963.00=	981.19 9.92	NONHOMESTEAD EDUCA	TION	1.4391	x963.00=	1,385.85
					se side for alculation :			
				Payments	TOTA	L EDUC	CATION TAX	1,385.85
				1 09/10/2023	EDUCATIO	N STAT	TE PAYMENT	

DETACH THE STUBS BELOW AND RETURN WITH YOUR PAYMENT

991.11

#### TOWN OF READSBORO **TAX YEAR** 023-2024

_	
1ST	PAYMENT DUE
09/2	10/2023
(	OWNER NAME
GIRARD S	TEVEN C
	PARCEL ID
T23X550.	
AMOUNT	
DUE	
TUUOMA	0.00
PAID	0.00
Bal	
Due	

#### TOWN OF READSBORO TAX YEAR 023-2024

	2029 2021
2NI	PAYMENT DUE
12/	/10/2023
	OWNER NAME
GIRARD	STEVEN C
	PARCEL ID
T23X550	0.
AMOUNT	
DUE	
TRUDOMA	0.00
PAID	0.00
Bal	
Due	_

#### TOWN OF READSBORO **TAX YEAR**023-2024

12/10/2023

03/10/2024

05/10/2024

3RI	PAYMENT DUE
03,	/10/2024
	OWNER NAME
GIRARD	STEVEN C
	PARCEL ID
T23X55	0.
AMOUNT	
DUE	
AMOUNT	0.00
PAID	0.00
Bal	
Due	

# TOWN OF READSBORO **TAX YEAR** 2023-2024

2,376.96

<b>4</b> TH	PAYME	ENT	DUE '
05,	/10/20	24	
C	WNER I	MAN	E
GIRARD S	TEVEN C		
	PARCEI	i I	D
T23X550.	•		
TRUOMA			
DUE			
AMOUNT			0.00
PAID			0.00
Bal			
Due			











# TOWN OF READSBORO

## PO BOX 187

## READSBORO VT 05350 clerk@readsborovt.org (802) 423-5405

Turn over to the new owner if you have sold this property.

PARCEL ID BILL DATE | TAX YEAR T18X275. 07/18/2023 2023-2024

TAXES UNPAID AFTER THE DUE DATE ARE DELINQUENT. MAXIMUM INTEREST AS ALLOWED BY LAW WILL BE CHARGED IN ADDITION TO A COLLECTORS FEE OF 8%. YOUR COOPERATION IS GREATLY APPRECIATED.

Description: LAND & DWELLING Location: 3066 WEST HILL DR

TAX BILL

GIRARDI JOHN GIRARDI WENDY 3066 WEST HILL DR READSBORO VT 05350

HOUSESITE TAX INFORMATION SPAN # 513-161-10298 SCL CODE: 161 TOTAL PARCEL ACRES 10.50 HOUSESITE VALUE 168,000 HOUSESITE EDUCATION TAX 2,223.82 HOUSESITE MUNICIPAL TAX 1,729.06 HOUSESITE TOTAL TAX 3,952.88

FOR INCOME TAX PURPOSES

ASSESSED VALUE			HOMESTEA	D	
REAL	184,700		184,700		
TOTAL TAXABLE VALUE	184,700		184,700		
GRAND LIST VALUES	1,847.00		1,847.00		
MUNICIPAL T TAX RATE NAME TAX RATE	AXES x GRAND LIST =	TAXES	TAX RATE NAME	EDUCATION TAXES TAX RATE x GRAND LIST =	TAXES
Municipal 1.0189 Local Agreement 0.0103	x1,847.00= x1,847.00=	1,881.88 19.02	HOMESTEAD EDUCATION	N 1.3237 x1,847.00=	2,444.87
				se side for education alculation information.	
			Payments	TOTAL EDUCATION TAX	2,444.87
			1 09/10/2023	EDUCATION STATE PAYMENT EDUCATION NET TAX DUE	
			2 12/10/2023	TAX SUMMARY	
PENALTY FOR LATE FILED HOMESTEAD DECLARATION0300	x2,444.87=	73.35	2 00/10/0001	Municipal + Education	on
TOTAL MUN	ICIPAL TAX	2,047.60	3 03/10/2024	TOTAL TAX	4,419.12
MUNICIPAL STA	TE PAYMENT		4 05/10/2024	TOTAL STATE PAYMENT	
MUNICIPAL N	ET TAX DUE			TOTAL NET TAX DUE	

#### TOWN OF READSBORO **TAX YEAR** 023-2024

$\overline{}$		$\overline{}$
1ST	PAYMENT	DUE `
09/	10/2023	
(	OWNER NAM	Œ
GIRARDI	JOHN	
	PARCEL II	)
T18X275.		
AMOUNT		
DUE		
AMOUNT		0.00
PAID		0.00
Bal		
Due		,

# TOWN OF READSBORO

TAX YEAR 023-2024

2NE	PAYMENT DUE
12/	10/2023
	OWNER NAME
GIRARD	I JOHN
	PARCEL ID
T18X275	5.
AMOUNT	
DUE	
AMOUNT	0.00
PAID	
Bal	
Due	

#### TOWN OF READSBORO **TAX YEAR**023-2024

SRI 3RI	PAYMENT	DUE `
03.	/10/2024	
	OWNER NAM	ME
GIRARDI	JOHN	
	PARCEL I	D
T18X27	5.	
AMOUNT		
DUE		
AMOUNT		0.00
PAID		0.00
Bal		
Due		









# TOWN OF READSBORO

# PO BOX 187

# READSBORO VT 05350 clerk@readsborovt.org (802) 423-5405

Turn over to the new owner if you have sold this property.

PARCEL ID	BILL DATE	TAX YEAR
ALPS070.052	07/18/2023	2023-2024

TAXES UNPAID AFTER THE DUE DATE ARE DELINQUENT. MAXIMUM INTEREST AS ALLOWED BY LAW WILL BE CHARGED IN ADDITION TO A COLLECTORS FEE OF 8%. YOUR COOPERATION IS GREATLY APPRECIATED.

Description: LAND

Location: VT ROUTE 100

TAX BILL

GLADYSZAK HELEN F 21 BEACON PL CHELSEA MA 02150 

 SPAN # 513-161-10299
 SCL CODE: 161

 TOTAL PARCEL ACRES
 1.30

FOR INCOME TAX PURPOSES

		. , , , , , , , , , , , , , , , , , , ,
ASSESSED V	ALUE	NONHOMESTEAD
REAL	12,600	12,600
TOTAL TAXABLE VALUE	12,600	12,600
GRAND LIST VALUES	126.00	126.00

	MINITOTDAT MA	<b>ਪ</b> ਜ਼ਰ						771	DUCATION	T MAVE	5	$\longrightarrow$
MUNICIPAL TAXES												
TAX RATE NAME	TAX RATE	x GRAND	LIST =	TAXES	TAX	RATE	NAME	TAX	RATE	x GRA	ND LIST =	TAXES
Municipal	1.0189	x12	26.00=	128.37								
Local Agreement	0.0103	x1:	26.00=	1.30	NONH	OMESTE	AD EDU	JCATION	1.4391		x126.00=	181.33
								erse side for calculation				
					-	Payme	nts	TOTA	L EDUC	ATION	TAX	181.33
					1		10/202	EDUCATIO	N STAT	E PAY	MENT	
					_	037	10/202	.5	ION NE			
					2	12/	10/202	:3	11/2	AX SU	MMARY	
											Education	
					3	03/	10/202	2.4	TOTA	L TAX		311.00
	TOTAL MUNIC	CIPAL T	AX	129.67				попат сп				
Μ	UNICIPAL STAT	E PAYME	NT		4	05/	10/202	TOTAL ST	ALE PA	IMENT		
	MUNICIPAL NE	T TAX D	UE					TOTAL	NET TA	X DUE		

#### DETACH THE STUBS BELOW AND RETURN WITH YOUR PAYMENT

# TOWN OF READSBORO TAX YEAR 023-2024

1ST PAYMENT DUE

09/10/2023

OWNER NAME

GLADYSZAK HELEN F

PARCEL ID

ALPS070.052

AMOUNT
DUE

AMOUNT
PAID

Bal

# TOWN OF READSBORO TAX YEAR 023-2024

2ND PAYMENT DUE

12/10/2023

OWNER NAME

GLADYSZAK HELEN F

PARCEL ID

ALPS070.052

AMOUNT
DUE

AMOUNT
PAID

Bal
Due

# TOWN OF READSBORO TAX YEAR023-2024

3RD PAYMENT DUE

03/10/2024

OWNER NAME

GLADYSZAK HELEN F

PARCEL ID

ALPS070.052

AMOUNT
DUE

AMOUNT
PAID

Bal
Due

# **TOWN OF READSBORO TAX YEAR** 2023-2024

4TH	Ι :	PAYME	NT	DUE	
05	/1	10/202	24		
C	)W	NER N	AMI	C	
GLADYSZA	K	HELEN	F		
	P.	ARCEL	II	)	
ALPS070	. 0	52			
AMOUNT					
DUE					
AMOUNT				0.0	١0
PAID				0.0	, 0
Bal					
Due					
		•			_



Due







# TOWN OF READSBORO

## PO BOX 187

# READSBORO VT 05350 clerk@readsborovt.org (802) 423-5405

Turn over to the new owner if you have sold this property.

PARCEL ID BILL DATE TAX YEAR ALPS020.117 07/18/2023 2023-2024

TAXES UNPAID AFTER THE DUE DATE ARE DELINQUENT. MAXIMUM INTEREST AS ALLOWED BY LAW WILL BE CHARGED IN ADDITION TO A COLLECTORS FEE OF 8%. YOUR COOPERATION IS GREATLY APPRECIATED.

Description: LAND

Location: BERGRUCKEN LANE

TAX BILL

GOLDMAN MORRIS 1414 SAILBOAT CIR

WELLINGTON FL 33414-5525

SCL CODE: 161 SPAN # 513-161-10300 TOTAL PARCEL ACRES 1.10

FOR INCOME TAX PURPOSES

ASSESSED	VALUE	NONHOMESTEAD
REAL	11,000	11,000
TOTAL TAXABLE VALUE	11,000	11,000
GRAND LIST VALUES	110.00	110.00

MUNICIPAL TAXES								I	DUCAT:	ON 1	'AXES		
TAX RATE NAME	TAX RATE	x GRAND	LIST =	TAXES	TAX	RATE	NAME	TA	X RATE	×	GRAN	D LIST =	TAXES
Municipal	1.0189	x1	10.00=	112.05									
Local Agreement	0.0103	x1	10.00=	1.13	NONHO	MESTE	AD EDU	CATION	1.439	1		x110.00=	158.30
						-		erse side fo calculation			ì.		
					1	Payme	nts	TOT	AL ED	JCAT	ION	TAX	158.30
					1	09/	10/202	EDUCATI	ON ST	ATE	PAYM	ENT	
								EDUCA	TION	NET	TAX	DUE	
					2	12/	10/202	3		TAX	SUM	MARY	
									Munic	ipa	1 +	Education	
	TOTAL MUNI	CTDAT TO	13 V	113.18	3	03/	10/202	4	TO	'AL	TAX		271.48
M	UNICIPAL STA			113.10	4			TOTAL S	TATE	PAYM	ENT		
M	MUNICIPAL NE				-1	05/	10/202		NET '	TAX	TUE		
	MONICIPAL NE	I IAA D	OE.					IOIAL	1421		208		

#### DETACH THE STUBS BELOW AND RETURN WITH YOUR PAYMENT

#### TOWN OF READSBORO TAX YEAR 023-2024

1ST PAYMENT DUE 09/10/2023 OWNER NAME GOLDMAN MORRIS PARCEL ID ALPS020.117 TUUOMA DUE THUUNA 0.00 PAID

# TOWN OF READSBORO

TAX YEAR 023-2024

2NE	PAYMENT DUE
12/	10/2023
	OWNER NAME
GOLDMAN	N MORRIS
	PARCEL ID
ALPS020	0.117
AMOUNT	
DUE	
TRUOMA	0.00
PAID	<b>0.00</b>
Bal	
Due	

#### TOWN OF READSBORO **TAX YEAR**023-2024

3RD PAYMENT DUE 03/10/2024 OWNER NAME GOLDMAN MORRIS PARCEL ID ALPS020.117 AMOUNT DUE AMOUNT 0.00 PAID Bal Due

## TOWN OF READSBORO **TAX YEAR** 2023-2024

<b>4</b> TH	I PAYMENT	DUE
05	/10/2024	
C	WNER NAM	2
GOLDMAN	MORRIS	
	PARCEL II	)
ALPS020	.117	
AMOUNT		
DUE		
AMOUNT		0.00
PAID		0.00
Bal		
Due		



Bal

Due









# TOWN OF READSBORO

# PO BOX 187

## READSBORO VT 05350 clerk@readsborovt.org (802) 423-5405

Turn over to the new owner if you have sold this property.

PARCEL ID	BILL DATE	TAX YEAR
T18X300.	07/18/2023	2023-2024

TAXES UNPAID AFTER THE DUE DATE ARE DELINQUENT. MAXIMUM INTEREST AS ALLOWED BY LAW WILL BE CHARGED IN ADDITION TO A COLLECTORS FEE OF 8%. YOUR COOPERATION IS GREATLY APPRECIATED.

Description: LAND & DWELLING Location: 3149 WEST HILL DR

TAX BILL

TOTAL PARCEL ACRES

SPAN # 513-161-10301 SCL CODE: 161

10.90

GOLDSTEIN RICHARD 1 CHRISTOPHER ST 14F

NEW YORK NY 10014

FOR INCOME TAX PURPOSES

	ASSESSED VA	TOR				NONHOMESTEAD	
REAL		183,100				183,100	
TOTAL TAXABLE	VALUE	183,100				183,100	
GRAND LIST V	'ALUES	1,831.00				1,831.00	j
	MUNICIPAL T	AXES			EDUCATIO	N TAXES	
TAX RATE NAME	TAX RATE	x GRAND LIST =	TAXES	TAX RATE NAME	TAX RATE	x GRAND LIST =	TAXES
Municipal	1.0189	x1,831.00=	1,865.59				
Local Agreement	0.0103	x1,831.00=	18.86	NONHOMESTEAD EDUCATION	1.4391	x1,831.00=	2,634.99
				See reverse side	e for educati	on	

Municipal Local Agreement	1.0189 0.0103	x1,831.00= x1,831.00=	1,865.59 18.86	NONI	HOMESTEAD EDUCA:	TION	1.4391	x1,831.00=	2,634.99
						se side for alculation i		ı.	
					Payments	TOTA	L EDUCAT	ION TAX	2,634.99
				1	09/10/2023	EDUCATION EDUCAT	N STATE		
				2	12/10/2023	M		SUMMARY 1 + Educati	.on
	TOTAL MUNICI	РАТ. ТАХ	1,884.45	3	03/10/2024		TOTAL		4,519.44
1	MUNICIPAL STATE		,	4	05/10/2024	TOTAL ST	ATE PAYN	ENT	
	MUNICIPAL NET	TAX DUE				TOTAL 1	NET TAX	DUE	J

#### DETACH THE STUBS BELOW AND RETURN WITH YOUR PAYMENT

#### TOWN OF READSBORO **TAX YEAR** 023-2024

1ST	PAYMENT DUE					
09/10/2023						
(	OWNER NAME					
GOLDSTEIN RICHARD						
	PARCEL ID					
T18X300.						
AMOUNT						
DUE						
THUOMA	0.00					
PAID	0.00					
Bal						
Due						

#### TOWN OF READSBORO TAX YEAR 023-2024

2NE	PAYMENT DUE						
12/10/2023							
OWNER NAME							
GOLDST	EIN RICHARD						
PARCEL ID							
T18X300	).						
AMOUNT							
DUE							
AMOUNT	0.00						
PAID	0:00						
Bal							
Due							

#### TOWN OF READSBORO **TAX YEAR**023-2024

3RI	) ]	PAYM	ENT	. I	OUE	:
03.	/1	0/20	24			
	O	WNER	NA	M	C	
GOLDSTE	ΙN	RICH	ARD			
	P	ARCE	L :	ID		
T18X30	0.					
AMOUNT						
DUE						
AMOUNT					0.	0.0
PAID					0.	00
Bal						
Due						

<b>4</b> TH	PAYMENT	DUE					
05/10/2024							
OWNER NAME							
GOLDSTEI	N RICHARD						
	PARCEL II	)					
T18X300.	,						
THUUMA							
DUE							
TUNOMA		0.00					
PAID		0.00					
Bal							
Due							









# TOWN OF READSBORO

# PO BOX 187

# READSBORO VT 05350 clerk@readsborovt.org (802) 423-5405

Turn over to the new owner if you have sold this property.

PARCEL ID	BILL DATE	TAX YEAR
T15X300.	07/18/2023	2023-2024

TAXES UNPAID AFTER THE DUE DATE ARE DELINQUENT. MAXIMUM INTEREST AS ALLOWED BY LAW WILL BE CHARGED IN ADDITION TO A COLLECTORS FEE OF 8%. YOUR COOPERATION IS GREATLY APPRECIATED.

Description: LAND & CAMP Location: BILL T DRIVE

TAX BILL

GOLSTEIN REBECCA **BOWERS MELANIE** 75 HOSKIN ROAD SIMSBURY CT 06070 SPAN # 513-161-10002 SCL CODE: 161 20.49 TOTAL PARCEL ACRES

FOR INCOME TAX PURPOSES

ASSESSED VA	LUE	NONHOMESTEAD
REAL	58,100	58,100
TOTAL TAXABLE VALUE	58,100	58,100
GRAND LIST VALUES	581.00	581.00
МПИТСТРАТ, Т	AXES	EDUCATION TAXES

MUNICIPAL TAXES									EDU	JCATIO	N TAX	ES		
TAX RATE NAME	TAX RATE	x GRAND	LIST =	TAXES	TAX	RATE	NAME		TAX	RATE	x GR	AND LI	ST =	TAXES
Municipal Local Agreement	1.0189 0.0103		1.00=	591.98 5.98		OMESTE	AD EDU	JCATION		1.4391		x581	.00=	836.12
								erse side calculat						
						Payme	nts		IATO	EDUC	ATIO	XAT N		836.12
					1	09/	10/202			CATE I				
					2	12/	10/202	3	Ma			UMMAR	Y catio	
	TOTAL MUNI	CIPAL TA	AX	597.96	3	03/	10/202	4	Ų(	•	L TAX		Catio	1,434.08
тм	UNICIPAL STAT	re paymen	NT		4	05/	10/202	TOTAI	L STA	ATE PA	YMEN	T		
	MUNICIPAL NE	TAX DU	JE				.,		CAL N	ET TA	X DU	E		

#### DETACH THE STUBS BELOW AND RETURN WITH YOUR PAYMENT

#### TOWN OF READSBORO **TAX YEAR** 023-2024

1ST	PAYMENT	DUE					
09/1	0/2023						
C	WNER NAM	Œ					
GOLSTEIN	REBECCA						
PARCEL ID							
Т15Х300.							
AMOUNT							
DUE							
TUONA		0.00					
PAID							
Bal							
Due							

#### TOWN OF READSBORO TAX YEAR 023-2024

2NE	PAYMENT	DUE					
12/10/2023							
OWNER NAME							
GOLSTEIN REBECCA							
	PARCEL I	D					
T15X300.							
AMOUNT							
DUE							
TRUOMA		0.00					
PAID							
Bal							
Due							

#### TOWN OF READSBORO **TAX YEAR**023-2024

3RI	PAYMENT DUE							
03,	/10/2024							
	OWNER NAME							
GOLSTEI	N REBECCA							
	PARCEL ID							
T15X30	0.							
AMOUNT								
DUE								
AMOUNT	0.00							
PAID	0.00							
Bal								
Due								

<b>4</b> TH	PAYMEN	ΙΤ	DUE	
05.	/10/202	4		
C	WNER NA	ME	2	
GOLSTEIN	REBECCA			
	PARCEL	ID	)	
T15X300.				
TRUOMA				
DUE				
AMOUNT			0.00	١
PAID			0.00	
Bal				
Due				











# TOWN OF READSBORO

# PO BOX 187

## READSBORO VT 05350 clerk@readsborovt.org (802) 423-5405

Turn over to the new owner if you have sold this property.

 PARCEL ID
 BILL DATE
 TAX YEAR

 T01X110.
 07/18/2023
 2023-2024

TAXES UNPAID AFTER THE DUE DATE ARE DELINQUENT. MAXIMUM INTEREST AS ALLOWED BY LAW WILL BE CHARGED IN ADDITION TO A COLLECTORS FEE OF 8%. YOUR COOPERATION IS GREATLY APPRECIATED.

Description: LAND

Location: VT ROUTE 100

TAX BILL

GOMILLVT , LLC 1 PRESBY FARM LANE EAST SANDWICH MA 02537 

 SPAN # 513-161-10177
 SCL CODE: 161

 TOTAL PARCEL ACRES
 311.08

FOR INCOME TAX PURPOSES

ASSESSED	VALUE	NONHOMESTEAD
REAL	283,900	283,900
EXEMPTION		
LAND USE	196,100	196 <b>,</b> 100
TOTAL TAXABLE VALUE	87,800	87,800
GRAND LIST VALUES	878.00	878.00

	MUNICIPAL TAXES							EI	UCATIO	N TAXE	S	$\overline{}$
TAX RATE NAME	TAX RATE	x GRAND	LIST =	TAXES	TAX	RATE	NAME	TAX	RATE	x GRA	ND LIST =	TAXES
Municipal Local Agreement	1.0189 0.0103		78.00= 78.00=	894.59 9.04		OMESTE	AD EDU	JCATION	1.4391		x878.00=	1,263.53
								erse side for calculation :				
						Payme	nts	TOTA	L EDUC	ATION	TAX	1,263.53
					1	09/	10/202	3 EDUCATIO	N STAT	E PAY	MENT	
								EDUCAT	ION NE	TAX	DUE	
					2	12/	10/202	3	לוו	AX SU	MMARY	
								М	unici	pal +	Educat	ion
			<b></b>	903.63	3	03/	10/202	4	TOTA	L TAX	1	2,167.16
M	TOTAL MUNI UNICIPAL STAT			903.63	_			TOTAL ST	ATE PA	YMENT	!	
M	MUNICIPAL STAT				4	05/	10/202	TOTAL	NET TA	אוות צ	1	
	MONICIPAL NE	II IAN D	OE.					TOTAL	IF	Z. DUE		

#### DETACH THE STUBS BELOW AND RETURN WITH YOUR PAYMENT

# TOWN OF READSBORO TAX YEAR 023-2024

1ST	PAYMENT DUE
09/1	0/2023
(	WNER NAME
GOMILLVT	, LLC
]	PARCEL ID
T01X110.	
AMOUNT	
DUE	
TRUOMA	541.79
PAID	541.75
Bal	
Due	

# TOWN OF READSBORO

**TAX YEAR** 023-2024

2NE	PAYMENT DUE					
12/10/2023						
	OWNER NAME					
GOMILLV	T, LLC					
	PARCEL ID					
T01X110.						
AMOUNT						
DUE						
AMOUNT	541.79					
PAID	011.73					
Bal						
Due						

# TOWN OF READSBORO

**TAX YEAR**023-2024

3RI	PAYMENT DUE						
03,	03/10/2024						
	OWNER NAME						
GOMILLV	T , LLC						
	PARCEL ID						
T01X11	T01X110.						
AMOUNT							
DUE							
AMOUNT	0.45						
PAID	0.43						
Bal							
Due							

4TH	PAYMENT DUE
05.	/10/2024
C	WNER NAME
GOMILLVT	, LLC
	PARCEL ID
T01X110.	•
AMOUNT	
DUE	
AMOUNT	0.00
PAID	0.00
Bal	
Due	
Bal	0.00









# TOWN OF READSBORO

# PO BOX 187

READSBORO VT 05350 clerk@readsborovt.org (802) 423-5405 Turn over to the new owner if you have sold this property.

 PARCEL ID
 BILL DATE
 TAX YEAR

 ALPS080.033
 07/18/2023
 2023-2024

TAXES UNPAID AFTER THE DUE DATE ARE DELINQUENT. MAXIMUM INTEREST AS ALLOWED BY LAW WILL BE CHARGED IN ADDITION TO A COLLECTORS FEE OF 8%. YOUR COOPERATION IS GREATLY APPRECIATED.

Description: LOT 33 SECTION 8
Location: HEARTWELLVILLE VIEW DR

TAX BILL

 SPAN # 513-161-10784
 SCL CODE: 161

 TOTAL PARCEL ACRES
 1.10

GONZALEZ ARGELIO 46 THRUSH TERRACE WINDHAM ME 04062

FOR INCOME TAX PURPOSES

ASSESSED VA	LUE		NONHOMESTEAD
REAL	12,200		12,200
TOTAL TAXABLE VALUE	12,200		12,200
GRAND LIST VALUES	122.00		122.00
MUNICIPAL TO	AXES	MAYEC MAY DAME NAME	EDUCATION TAXES

$\succeq$	MUNICIPAL TAX	ŒS						E	DUCATIO	TAXE	S	
TAX RATE NAME		GRAND 1	LIST =	TAXES	TAX	RATE	NAME		RATE		ND LIST =	TAXES
Municipal Local Agreement	1.0189 0.0103		2.00= 2.00=	124.29 1.26		OMESTE	AD EDU	JCATION	1.4391		x122.00=	175.5
								verse side for e calculation				
						Payme	nts	TOTA	L EDUC	ATION	TAX	175.5
					1	09/	10/202		ON STAT			
					2	12/	10/202	_			MMARY	
	TOTAL MUNIC	ידום או חודי	· •	125.55	3	03/	10/202			L TAX	· Educat	301.1
MU	NICIPAL STATE			123.33	4	05/	10/202	TOTAL ST	TATE PA	YMENT	!	
	MUNICIPAL NET	TAX DU	Œ			037	10/202		NET TA	X DUE	ł	

#### DETACH THE STUBS BELOW AND RETURN WITH YOUR PAYMENT

# TOWN OF READSBORO TAX YEAR 023-2024

1ST	PAYMENT	DUE
09/1	10/2023	
(	WNER NAM	Æ
GONZALEZ	ARGELIO	
]	PARCEL II	)
ALPS080.	033	
AMOUNT		
DUE		
TRUOMA		0.00
PAID		0.00
Bal		
Due		

# TOWN OF READSBORO TAX YEAR 023-2024

0375		D					
2NL	PAYMENT	DOE					
12/	12/10/2023						
	OWNER NAM	Œ					
GONZALI	EZ ARGELIO						
PARCEL ID							
ALPS080	0.033						
AMOUNT							
DUE							
TRUOMA		0.00					
PAID		0.00					
Bal							
Due							

# TOWN OF READSBORO TAX YEAR023-2024

PAYMENT DUE						
03/10/2024						
OWNER NAME						
Z ARGELIO						
PARCEL ID						
ALPS080.033						
0.00						
0.00						

4TH	PAYMEN	ΙΤ	DUE	
05	/10/202	4		
C	WNER NA	MI	C	
GONZALEZ	ARGELIO			
	PARCEL	II	)	
ALPS080	.033			
TRUOMA				
DUE				
AMOUNT			0.00	
PAID			0.00	
Bal				
Due				











# TOWN OF READSBORO

# PO BOX 187

## READSBORO VT 05350 clerk@readsborovt.org (802) 423-5405

Turn over to the new owner if you have sold this property.

PARCEL ID BILL DATE TAX YEAR T32X200. 07/18/2023 2023-2024

TAXES UNPAID AFTER THE DUE DATE ARE DELINQUENT. MAXIMUM INTEREST AS ALLOWED BY LAW WILL BE CHARGED IN ADDITION TO A COLLECTORS FEE OF 8%. YOUR COOPERATION IS GREATLY APPRECIATED.

Description: LAND & CAMP Location: 366 DAUBNEY DR

TAX BILL

GORDON RICHARD 181 BOSTON POST RD E #27

TOTAL MUNICIPAL TAX

MUNICIPAL STATE PAYMENT

MUNICIPAL NET TAX DUE

MARLBORO MA 01752

SPAN # 513-161-10858 SCL CODE: 161 TOTAL PARCEL ACRES 16.70

FOR INCOME TAX PURPOSES

	ASSESSED VALU	JE				NONHOMESTEAD	
REAL		64,700				64,700	
TOTAL TAXABLE	VALUE	64,700				64,700	
GRAND LIST		647.00				647.00	
TAX RATE NAME	MUNICIPAL TAX TAX RATE x	ES GRAND LIST =	TAXES	TAX RATE NAME	EDUCATIO TAX RATE	ON TAXES  ** GRAND LIST =	TAXES
Municipal Local Agreement	1.0189 0.0103	x647.00= x647.00=	659.20 6.66	NONHOMESTEAD EDUCATION	ON 1.4391	x647.00=	931.10
					side for educat culation informa		
				Payments 1 09/10/2023 E	TOTAL EDU	CATION TAX	931.10
				09/10/2023	EDUCATION N		
				2 12/10/2023	ı	TAX SUMMARY	

#### DETACH THE STUBS BELOW AND RETURN WITH YOUR PAYMENT

665.86

TOWN OF READSBORO **TAX YEAR** 023-2024

1ST	PAYMENT	DUE				
09/10/2023						
(	OWNER NAM	Œ				
GORDON R	ICHARD					
	PARCEL II	)				
T32X200.						
AMOUNT						
DUE						
TUUOMA		0.00				
PAID		0.00				
Bal						
Due						

TOWN OF READSBORO **TAX YEAR** 023-2024

2NE	PAYMENT	DUE
12/	10/2023	
	OWNER NAM	E
GORDON	RICHARD	
	PARCEL II	)
T32X200	).	
AMOUNT		
DUE		
AMOUNT		0.00
PAID		0.00
Bal	_	
Due		

TOWN OF READSBORO TAX YEAR023-2024

03/10/2024

05/10/2024

3RI	PAYMENT DUE
03,	/10/2024
	OWNER NAME
GORDON	RICHARD
	PARCEL ID
T32X20	0.
AMOUNT	
DUE	
AMOUNT	0.00
PAID	0.00
Bal	
Due	

TOWN OF READSBORO **TAX YEAR** 2023-2024

1,596.96

Municipal + Education

TOTAL TAX

TOTAL STATE PAYMENT

TOTAL NET TAX DUE

<b>4</b> TH	PAYMEN	I TV	OUE	
05.	/10/202	4		
C	WNER N	AME		
GORDON R	ICHARD			
	PARCEL	ID		
T32X200.				_
AMOUNT				
DUE				
AMOUNT			0.00	
PAID			0.00	
Bal	·			_
Due				,











# TOWN OF READSBORO

## PO BOX 187

## READSBORO VT 05350 clerk@readsborovt.org (802) 423-5405

Turn over to the new owner if you have sold this property.

PARCEL ID BILL DATE TAX YEAR T18X230. 07/18/2023 2023-2024

TAXES UNPAID AFTER THE DUE DATE ARE DELINQUENT. MAXIMUM INTEREST AS ALLOWED BY LAW WILL BE CHARGED IN ADDITION TO A COLLECTORS FEE OF 8%. YOUR COOPERATION IS GREATLY APPRECIATED.

Description: LAND & DWELLING Location: 3420 WEST HILL DR

TAX BILL

GOSSELIN TYLOR JEAN 104 EAST HAWLEY RD HAWLEY MA 01339

HOUSESITE TAX INFORMATION SPAN # 513-161-10082 SCL CODE: 161 TOTAL PARCEL ACRES 15.00 HOUSESITE VALUE 233,900 HOUSESITE EDUCATION TAX 3,096.13 HOUSESITE MUNICIPAL TAX 2,407.30 HOUSESITE TOTAL TAX 5,503.43

FOR INCOME TAX PURPOSES

A	ASSESSED VAL	UE		HOMESTEA	AD .
REAL		256,900		256,900	
TOTAL TAXABLE	VALUE	256,900		256,900	
GRAND LIST V	ALUES	2,569.00		2,569.00	
TAX RATE NAME	MUNICIPAL TAX TAX RATE 2	KES GRAND LIST =	TAXES	TAX RATE NAME	EDUCATION TAXES  TAX RATE × GRAND LIST = TAXES
Municipal Local Agreement	1.0189 0.0103	x2,569.00= x2,569.00=	2,617.55 26.46	See rever	ON 1.3237 x2,569.00= 3,400.59  rse side for education calculation information.
				Payments 1 09/10/2023	TOTAL EDUCATION TAX 3,400.59 EDUCATION STATE PAYMENT EDUCATION NET TAX DUE
				2 12/10/2023	TAX SUMMARY Municipal + Education
	TOTAL MUNIC NICIPAL STATE MUNICIPAL NET	PAYMENT	2,644.01	3 03/10/2024 4 05/10/2024	TOTAL TAX 6,044.60 TOTAL STATE PAYMENT TOTAL NET TAX DUE

#### TOWN OF READSBORO **TAX YEAR** 023-2024

1ST	PAYMENT DUE
09/1	0/2023
	WNER NAME
GOSSELIN	TYLOR JEAN
1	PARCEL ID
T18X230.	
AMOUNT	
DUE	
TUONA	0.00
PAID	0.00
Bal	
Due	

# TOWN OF READSBORO

TAX YEAR 023-2024

2NE	PAYMENT DUE		
12/	12/10/2023		
	OWNER NAME		
GOSSELI	IN TYLOR JEAN		
	PARCEL ID		
T18X230.			
AMOUNT			
DUE			
TRUOMA	0.00		
PAID	0.00		
Bal			
Due			

#### TOWN OF READSBORO **TAX YEAR**023-2024

3RD PAYMENT DUE 03/10/2024 OWNER NAME GOSSELIN TYLOR JEAN PARCEL ID T18X230. ΔΜΟΙΙΝΨ

HIJOOHI	
DUE	
TUUOM	0.00
PAID	0.00
Bal	
Dua	

<b>4</b> TH	PAYMENT	DUE			
05	05/10/2024				
	WNER NAM	2			
GOSSELIN	TYLOR JEAN				
	PARCEL II	)			
T18X230	T18X230.				
AMOUNT					
DUE					
AMOUNT		0.00			
PAID		0.00			
Bal					
Due					









# TOWN OF READSBORO

# PO BOX 187

READSBORO VT 05350 clerk@readsborovt.org (802) 423-5405

Turn over to the new owner if you have sold this property.

PARCEL ID BILL DATE TAX YEAR VMAN112. 07/18/2023 2023-2024

TAXES UNPAID AFTER THE DUE DATE ARE DELINQUENT. MAXIMUM INTEREST AS ALLOWED BY LAW WILL BE CHARGED IN ADDITION TO A COLLECTORS FEE OF 8%. YOUR COOPERATION IS GREATLY APPRECIATED.

Description: LAND & DWELLING

TAX BILL

Location: 6904 MAIN ST

GOTTARDI ROBERT SR GOTTARDI BRENDA PO BOX 211 READSBORO VT 05350 SPAN # 513-161-10313 SCL CODE: 161 TOTAL PARCEL ACRES 0.63

FOR INCOME TAX PURPOSES

		. , , , , , , , , , , , , , , , , , , ,
ASSESSED V	ALUE	NONHOMESTEAD
REAL	84,900	84,900
TOTAL TAXABLE VALUE	84,900	84,900
GRAND LIST VALUES	849.00	849.00

GRAND LIST V	ALUES	049.00			043.00	
	MUNICIPAL T	AXES			EDUCATION TAXES	
TAX RATE NAME	TAX RATE	x GRAND LIST =	TAXES	TAX RATE NAME	TAX RATE x GRAND LIST =	TAXES
Municipal	1.0189	x849.00=	865.02			
Local Agreement	0.0103	x849.00=	8.74	NONHOMESTEAD EDUCA	TION 1.4391 x849.00=	1,221.80
					se side for education alculation information.	
				Payments	TOTAL EDUCATION TAX	1,221.80
				1 09/10/2023	EDUCATION STATE PAYMENT	
					EDUCATION NET TAX DUE	
				2 12/10/2023	TAX SUMMARY	
					Municipal + Education	n
			072.76	3 03/10/2024	TOTAL TAX	
		ICIPAL TAX	873.76		TOTAL STATE PAYMENT	
_	NICIPAL STAT			4 05/10/2024		
	MUNICIPAL NE	ET TAX DUE			TOTAL NET TAX DUE	,

#### DETACH THE STUBS BELOW AND RETURN WITH YOUR PAYMENT

#### TOWN OF READSBORO **TAX YEAR** 023-2024

1ST PAYMENT DUE 09/10/2023 OWNER NAME GOTTARDI ROBERT SR PARCEL ID VMAN112. TUUOMA DUE THUUMA 0.00 PAID Bal Due

#### TOWN OF READSBORO **TAX YEAR** 023-2024

2NE	PAYMENT DUE	
12/	10/2023	
	OWNER NAME	
GOTTARI	OI ROBERT SR	
	PARCEL ID	
VMAN112.		
AMOUNT		
DUE		
AMOUNT	0.00	
PAID		
Bal		
Due		

#### TOWN OF READSBORO **TAX YEAR**023-2024

3RI	PAYMENT DUE
03.	/10/2024
	OWNER NAME
GOTTARD	I ROBERT SR
	PARCEL ID
VMAN11	2.
AMOUNT	
DUE	
AMOUNT	0.00
PAID	0.00
Bal	
Due	

4TH	PAYMENT	DUE `		
05/10/2024				
C	WNER NAM	C		
GOTTARDI	ROBERT SR			
	PARCEL II	)		
VMAN112.				
AMOUNT				
DUE				
AMOUNT		0.00		
PAID		0.00		
Bal				
Due				











# TOWN OF READSBORO

#### PO BOX 187

## READSBORO VT 05350 clerk@readsborovt.org (802) 423-5405

Turn over to the new owner if you have sold this property.

 PARCEL ID
 BILL DATE
 TAX YEAR

 T07X550.
 07/18/2023
 2023-2024

TAXES UNPAID AFTER THE DUE DATE ARE DELINQUENT. MAXIMUM INTEREST AS ALLOWED BY LAW WILL BE CHARGED IN ADDITION TO A COLLECTORS FEE OF 8%. YOUR COOPERATION IS GREATLY APPRECIATED.

Description: LAND & DWELLING

TAX BILL

Location: 502 ROSS RD

GRAUER JOEL LEBRON EDGARDO PO BOX 143

READSBORO VT 05350

HOUSESITE TAX INFORMATION

SPAN # 513-161-10314 SCL CODE: 161

TOTAL PARCEL ACRES 8.20 HOUSESITE VALUE 101,200

HOUSESITE VALUE 101,200 HOUSESITE EDUCATION TAX 1,339.58

HOUSESITE MUNICIPAL TAX 1,041.55
HOUSESITE TOTAL TAX 2 381 13

TE TOTAL TAX 2,381.13
FOR INCOME TAX PURPOSES

	ASSESSED VA	LUE		HOMESTI	EAD
REAL		112,100		112,100	
TOTAL TAXABLE	VALUE	112,100		112,100	
GRAND LIST	VALUES	1,121.00		1,121.00	
TAX RATE NAME	MUNICIPAL TA TAX RATE	XES x GRAND LIST =	TAXES	TAX RATE NAME	EDUCATION TAXES  TAX RATE x GRAND LIST = TAXES
Municipal Local Agreement	1.0189 0.0103	x1,121.00= x1,121.00=	1,142.18 11.55	HOMESTEAD EDUCAT	ATION 1.3237 x1,121.00= 1,483.8
					everse side for education ce calculation information.
				Payments	TOTAL EDUCATION TAX 1,483.8
				1 09/10/202	EDUCATION STATE PAYMENT EDUCATION NET TAX DUE
				2 12/10/202	TAX SUMMARY Municipal + Education
	TOTAL MUNI		1,153.73	3 03/10/202	
M	UNICIPAL STAT MUNICIPAL NE			4 05/10/202	TOTAL STATE PAIMENT TOTAL NET TAX DUE

#### DETACH THE STUBS BELOW AND RETURN WITH YOUR PAYMENT

TOWN OF READSBORO
TAX YEAR 023-2024

1ST PAYMENT DUE

09/10/2023

OWNER NAME

GRAUER JOEL

PARCEL ID

107X550.

AMOUNT
DUE

AMOUNT
PAID

Bal
Due

TOWN OF READSBORO

TAX YEAR 023-2024

2NI	PAYMENT	DUE	
12/	10/2023		
	OWNER NAM	Œ	
GRAUER	JOEL		
PARCEL ID			
T07X550.			
AMOUNT			
DUE			
TRUOMA		0.00	
PAID			
Bal			
Due			

TOWN OF READSBORO
TAX YEAR023-2024

3RI	PAYMENT DUE		
03.	/10/2024		
	OWNER NAME		
GRAUER	JOEL		
	PARCEL ID		
T07X55	T07X550.		
AMOUNT			
DUE			
AMOUNT	0.00		
PAID	0.00		
Bal			
Due			

4TH	PAYMEN'I	DUE `			
05.	/10/2024				
C	OWNER NAME				
GRAUER J	OEL				
	PARCEL I	.D			
T07X550.					
AMOUNT					
DUE					
AMOUNT		0.00			
PAID		0.00			
Bal					
Due					









# TOWN OF READSBORO

## PO BOX 187

# READSBORO VT 05350 clerk@readsborovt.org (802) 423-5405

Turn over to the new owner if you have sold this property.

PARCEL ID	BILL DATE	TAX YEAR
ALPS010.012	07/18/2023	2023-2024

TAXES UNPAID AFTER THE DUE DATE ARE DELINQUENT. MAXIMUM INTEREST AS ALLOWED BY LAW WILL BE CHARGED IN ADDITION TO A COLLECTORS FEE OF 8%. YOUR COOPERATION IS GREATLY APPRECIATED.

Description: LAND

Location: LEBENSDORF LANE

TAX BILL

GRAY RAYMOND BOX A 65

READSBORO VT 05350

SPAN # 513-161-10009 SCL CODE: 161 TOTAL PARCEL ACRES 1.50

FOR INCOME TAX PURPOSES

ASSESSED VA	LUE	NONHOMESTEAD
REAL	10,400	10,400
TOTAL TAXABLE VALUE	10,400	10,400
GRAND LIST VALUES	104.00	104.00
MUNICIPAL T	AXES	EDUCATION TAXES

MUNICIPAL TAXES				EDUCATION TAXES								
TAX RATE NAME	TAX RATE	x GRAND	LIST =	TAXES	TAX	RATE	NAME	TAX	K RATE	x GR	AND LIST =	TAXES
Municipal	1.0189	x1	04.00=	105.94								
Local Agreement	0.0103	x1	04.00=	1.07	NONHO	OMESTE	AD EDU	CATION	1.4391		x104.00=	149.67
						-		erse side for calculation				
						Payme	nts	TOTA	L EDU	CATIO	N TAX	149.67
					1	09/	10/202	3 EDUCATIO	N STA	TE PA	YMENT	
								EDUCAT	ION N	ET TA	K DUE	
					2	12/	10/202	3	Į	'AX S	JMMARY	
									funici	pal -	+ Education	
	TOTAL MUNI	CTDAT M	13.0	107.01	3	03/	10/202	4	TOT	AL TAX	ζ	256.68
M	TOTAL MONI UNICIPAL STAT			107.01	4			TOTAL ST	TATE P	AYMEN'	r	
M					4	05/	10/202	TOTAL	NET T	ווות עג	<b>~</b>	
	MUNICIPAL NE	T TAX D	UE					TOTAL	MEI I	מע אמ	<b>-</b>	

#### DETACH THE STUBS BELOW AND RETURN WITH YOUR PAYMENT

#### TOWN OF READSBORO **TAX YEAR** 023-2024

1ST PAYMENT DUE 09/10/2023 OWNER NAME GRAY RAYMOND PARCEL ID ALPS010.012 AMOUNT DUE THUUMA 0.00 PAID Bal

# TOWN OF READSBORO

**TAX YEAR** 023-2024

2NE	PAYMENT DUE
12/	10/2023
	OWNER NAME
GRAY RA	AYMOND
	PARCEL ID
ALPS010	0.012
AMOUNT	
DUE	
TUNOMA	0.00
PAID	0.00
Bal	
Due	

#### TOWN OF READSBORO **TAX YEAR**023-2024

ODD DAMMENTE DITE

3RI	D PAYMENT DUE			
03	/10/2024			
OWNER NAME				
GRAY RA	YMOND			
	PARCEL ID			
ALPS01	0.012			
AMOUNT				
DUE				
AMOUNT	0.00			
PAID	0.00			
Bal				
Due				

## TOWN OF READSBORO **TAX YEAR** 2023-2024

<b>4</b> TH	PAYMENT	DUE			
05/10/2024					
C	WNER NAM	E			
GRAY RAY	MOND				
	PARCEL II	D			
ALPS010.	.012				
AMOUNT					
DUE					
AMOUNT		0.00			
PAID		0.00			
Bal					
Due					



Due







# TOWN OF READSBORO

## PO BOX 187

## READSBORO VT 05350 clerk@readsborovt.org (802) 423-5405

Turn over to the new owner if you have sold this property.

PARCEL ID	BILL DATE	TAX YEAR
T37X430.	07/18/2023	2023-2024

TAXES UNPAID AFTER THE DUE DATE ARE DELINQUENT. MAXIMUM INTEREST AS ALLOWED BY LAW WILL BE CHARGED IN ADDITION TO A COLLECTORS FEE OF 8%. YOUR COOPERATION IS GREATLY APPRECIATED.

Description: LAND & CAMP

TAX BILL

Location: 480 JOHNNY CAKE HILL LN

GRAZIOLA ESTELLE KOLIS MARILYN 117 GREENWICH STREET PITTSFIELD MA 01201

SPAN # 513-161-10604 SCL CODE: 161 TOTAL PARCEL ACRES 16.00

FOR INCOME TAX PURPOSES

		1011 111001111 11111 10111100110
ASSESSED V	ALUE	NONHOMESTEAD
REAL	107,600	107,600
TOTAL TAXABLE VALUE	107,600	107,600
GRAND LIST VALUES	1,076.00	1,076.00

	MUNICIPAL TAXES					EDUCATION TAXES						$\overline{}$
TAX RATE NAME	TAX RATE	x GRAND	LIST =	TAXES	TAX	RATE	NAME	TAX	RATE	x GRA	ND LIST	= TAXES
Municipal Local Agreement	1.0189 0.0103		76.00= 76.00=	1,096.33 11.08		OMESTE	AD EDU	CATION	1.4391	x	1,076.00=	1,548.47
								erse side for calculation				
						Payme	nts	TOTA	L EDUC	CATION	TAX	1,548.47
					1	09/	10/202	EDUCATION EDUCAT				
					2	12/	10/202	3	11	AX SU	MMARY	
									unici	pal +	Educa	tion
	TOTAL MUNI	CTPAT. T	'AX	1,107.41	3	03/1	10/202	4	TOTA	L TAX		2,655.88
м	UNICIPAL STAT			,	4	05/	10/202	TOTAL ST	ATE PA	YMENT	1	
	MUNICIPAL NE	TAX D	UE			03/.	10,202	TOTAL	NET TA	X DUE		

#### DETACH THE STUBS BELOW AND RETURN WITH YOUR PAYMENT

#### TOWN OF READSBORO **TAX YEAR** 023-2024

$\overline{}$		
1ST_	PAYMENT	DUE
09/1	0/2023	
C	WNER NAM	1E
GRAZIOLA	ESTELLE	
]	PARCEL II	)
r37x430.		
TRUOMA		
DUE		
TUUOMA		0.00
PAID		0.00
Bal		
Due		

#### TOWN OF READSBORO TAX YEAR 023-2024

2NE	PAYMENT	DUE
12/	10/2023	
	OWNER NAM	E
GRAZIO	LA ESTELLE	
	PARCEL II	)
T37X430	).	
AMOUNT		
DUE		
AMOUNT		0.00
PAID		0.00
Bal		
Due		

#### TOWN OF READSBORO **TAX YEAR**023-2024

3RI	PAYMENT DUE
03.	/10/2024
	OWNER NAME
GRAZIOL	A ESTELLE
	PARCEL ID
T37X43	0.
AMOUNT	
DUE	
AMOUNT	0.00
PAID	0.00
Bal	
Due	

4TH	PAYMEN	T DUE
05,	/10/2024	4
C	WNER NA	ME
GRAZIOLA	ESTELLE	
	PARCEL	ID
T37X430.		
AMOUNT		
DUE		
AMOUNT		0.00
PAID		0.00
Bal	·	
Due		









# TOWN OF READSBORO

#### PO BOX 187

## READSBORO VT 05350 clerk@readsborovt.org (802) 423-5405

Turn over to the new owner if you have sold this property.

PARCEL ID	BILL DATE	TAX YEAR
T22X900.	07/18/2023	2023-2024

TAXES UNPAID AFTER THE DUE DATE ARE DELINQUENT. MAXIMUM INTEREST AS ALLOWED BY LAW WILL BE CHARGED IN ADDITION TO A COLLECTORS FEE OF 8%. YOUR COOPERATION IS GREATLY APPRECIATED.

Description: ELECTRIC UTILITY
Location: 988 HARRIMAN STATION RD

TAX BILL

 SPAN # 513-161-10789
 SCL CODE: 161

 TOTAL PARCEL ACRES
 306.00

GREAT RIVER HYDRO, LLC.

C/O MARK CLEVERDON, PROPERTY TAX MGR.

112 TURNPIKE ROAD, SUITE 202

WESTBOROUGH MA 01581

FOR INCOME TAX PURPOSES

A	SSESSED VA	LUE				NONHOMESTEAL	)
REAL		731,500				731,50	0
TOTAL TAXABLE	VALUE	731,500				731,50	0
GRAND LIST V	ALUES	7,315.00				7,315.0	0
TAX RATE NAME	MUNICIPAL T TAX RATE	AXES x GRAND LIST =	TAXES	TAX RATE NAME	EDUCATION TAX RATE	N TAXES * GRAND LIST =	TAXES
Municipal Local Agreement	1.0189 0.0103	x7,315.00= x7,315.00=	7,453.24 75.34	NONHOMESTEAD EDUCA	TION 1.4391	x7,315.00=	10,527.02
					se side for educat alculation informa		
				Payments	TOTAL EDU	CATION TAX	10,527.02
				1 09/10/2023	EDUCATION STA EDUCATION N		
				2 12/10/2023		'AX SUMMARY .pal + Educati	on
		ICIPAL TAX	7,528.58	3 03/10/2024		AL TAX	18,055.60
	NICIPAL STA' MUNICIPAL NE			4 05/10/2024	TOTAL NET T		

#### DETACH THE STUBS BELOW AND RETURN WITH YOUR PAYMENT

TOWN OF READSBORO
TAX YEAR 023-2024

1ST PAYMENT DUE

09/10/2023

OWNER NAME

GREAT RIVER HYDRO, LLC.

PARCEL ID

122X900.

AMOUNT
DUE

AMOUNT
PAID

Bal
Due

TOWN OF READSBORO
TAX YEAR 023-2024

2ND PAYMENT DUE

12/10/2023

OWNER NAME

GREAT RIVER HYDRO, LLC.

PARCEL ID

T22X900.

AMOUNT
DUE

AMOUNT
PAID

Bal
Due

TOWN OF READSBORO
TAX YEAR023-2024

3RD PAYMENT DUE

03/10/2024

OWNER NAME
GREAT RIVER HYDRO, LLC.

PARCEL ID

T22X900.

AMOUNT DUE

AMOUNT PAID

Bal
Due

4TH	PAYMENT	DUE `
05	/10/2024	
C	WNER NAM	<u>c</u>
GREAT RI	VER HYDRO,	LLC.
	PARCEL II	)
T22X900		
AMOUNT		
DUE		
AMOUNT		0.00
PAID		0.00
Bal		
Due		









# TOWN OF READSBORO

# PO BOX 187

# READSBORO VT 05350 clerk@readsborovt.org (802) 423-5405

Turn over to the new owner if you have sold this property.

PARCEL ID	BILL DATE	TAX YEAR
VMAN133.	07/18/2023	2023-2024

TAXES UNPAID AFTER THE DUE DATE ARE DELINQUENT. MAXIMUM INTEREST AS ALLOWED BY LAW WILL BE CHARGED IN ADDITION TO A COLLECTORS FEE OF 8%. YOUR COOPERATION IS GREATLY APPRECIATED.

Description: LAND & DWELLING

TAX BILL

Location: 6987 MAIN ST

GREEN BRIAN 1112 WILMINGTON CROSS ROAD WHITINGHAM VT 05361

SPAN # 513-161-10073 SCL CODE: 161 TOTAL PARCEL ACRES 0.09

FOR INCOME TAX PURPOSES

ASSESSED VA	LUE	NONHOMESTEAD
REAL	104,100	104,100
TOTAL TAXABLE VALUE	104,100	104,100
GRAND LIST VALUES	1,041.00	1,041.00
MUNICIPAL T	AXES	EDUCATION TAXES

( GRAND HIST	VALUES	, -								, -	
	MUNICIPAL '	TAXES						EDUCAT	ON TAX	ES	
TAX RATE NAME	TAX RATE	x GRAND	LIST =	TAXES	TAX R	ATE NAME		TAX RATE	x GR	AND LIST =	TAXES
Municipal	1.0189	x1,0	41.00=	1,060.66							
Local Agreement	0.0103	x1,0	41.00=	10.72	NONHOM	ESTEAD EDU	JCATION	1.439	91	x1,041.00=	1,498.10
							rerse side e calculat:				
					Pa	ayments	T	OTAL ED	UCATIO	N TAX	1,498.10
					1	09/10/202	EDUCA	TION ST	ATE PA	YMENT	
							EDU	CATION	NET TA	X DUE	
					2	12/10/202	23		TAX S	UMMARY	
								Munic	ipal ·	+ Educati	on
				1 071 00	3	03/10/202	2.4	TO:	TAL TA	x	2,569.48
	TOTAL MUN			1,071.38			TOTAT	STATE	D A VMEN	TT.	,
	MUNICIPAL STA	ATE PAYME	NT		4	05/10/202	24	JIAIE .	FAIMEN	•	
	MUNICIPAL N	ET TAX D	UE				TOT	'AL NET	TAX DU	E	

#### DETACH THE STUBS BELOW AND RETURN WITH YOUR PAYMENT

#### TOWN OF READSBORO **TAX YEAR** 023-2024

$\overline{}$								
1S1	PAYMENT DUE							
09/	10/2023							
OWNER NAME								
GREEN	BRIAN							
	PARCEL ID							
VMAN133	•							
AMOUN'	r							
DUE								
TUNOMA	0.00							
PAID	0.00							
Bal								
Due								

#### TOWN OF READSBORO **TAX YEAR**023-2024

2ND PAYMENT DUE 12/10/2023 OWNER NAME GREEN BRIAN PARCEL ID VMAN133.

AMOUNT	
DUE	
TUNOMA	0.00
PAID	0.00
Bal	
Due	

#### TOWN OF READSBORO **TAX YEAR**023-2024

(3RI	PAYMENT DUE								
03/10/2024									
	OWNER NAME								
GREEN	BRIAN								
	PARCEL ID								
VMAN13	3.								
AMOUNT									
DUE									
AMOUNT	0.00								
PAID	0.00								
Bal									
Due									

<b>4</b> TH	PAY	<b>T</b> IABL	DUE	
05	/10/2	024		
C	WNER	NAM	E	
GREEN B	RIAN			
	PARCI	EL I	D	
VMAN133				
TRUOMA				
DUE				
AMOUNT			0.0	· n
PAID			0.0	0
Bal				
Due				









# TOWN OF READSBORO

## PO BOX 187

## READSBORO VT 05350 clerk@readsborovt.org (802) 423-5405

Turn over to the new owner if you have sold this property.

PARCEL ID BILL DATE TAX YEAR VJRV910. 07/18/2023 2023-2024

TAXES UNPAID AFTER THE DUE DATE ARE DELINQUENT. MAXIMUM INTEREST AS ALLOWED BY LAW WILL BE CHARGED IN ADDITION TO A COLLECTORS FEE OF 8%. YOUR COOPERATION IS GREATLY APPRECIATED.

Description: LAND & DWELLING Location: 98 JARVIS HILL RD

TAX BILL

GREEN JEREMY M 98 JARVIS HILL ROAD READSBORO VT 05350

HOUSESITE TAX INFORMATION SPAN # 513-161-10217 SCL CODE: 161 TOTAL PARCEL ACRES 0.48 HOUSESITE VALUE 91,900 HOUSESITE EDUCATION TAX 1,216.48 HOUSESITE MUNICIPAL TAX 945.80 HOUSESITE TOTAL TAX 2,162.28

FOR INCOME TAX PURPOSES

	ASSESSED VALUE	1		HOMESTEA	D		
REAL		91,900		91,900			
TOTAL TAXABLE	VALUE	91,900		91,900			
GRAND LIST	VALUES	919.00		919.00			
TAX RATE NAME	MUNICIPAL TAXES TAX RATE x 0	RAND LIST =	TAXES	TAX RATE NAME	EDUCATI TAX RATE	ON TAXES  x GRAND LIST =	TAXES
Municipal Local Agreement	1.0189 0.0103	x919.00= x919.00=	936.33 9.47	HOMESTEAD EDUCATIO	N 1.323	7 x919.00=	1,216.48
					se side for educat alculation informa		
				Payments		CATION TAX	1,216.48
				1 09/10/2023	EDUCATION STA		
				2 12/10/2023		TAX SUMMARY ipal + Educati	on
	TOTAL MUNICIPAL		945.80	3 03/10/2024	TOT	AL TAX	2,162.28
М	JNICIPAL STATE I MUNICIPAL NET I			4 05/10/2024	TOTAL STATE F		
	DEMAG		77 OF 7 337D	DEBITON MEDIT VO			

#### TOWN OF READSBORO **TAX YEAR** 023-2024

<b>1</b> ST	PAYM	ENT	DUE	
09/	10/20	23		
	OWNER	NAI	Æ	
GREEN J	JEREMY	M		
	PARCE	LI	D	
VJRV910.				
AMOUNT	:			
DUE				
TRUOMA			0.0	<b>1</b> 0
PAID			0.1	
Bal				
Due				,

#### TOWN OF READSBORO **TAX YEAR** 023-2024

2NE	PAYMI	ENT	DUE
12/	10/202	23	
	OWNER	NAM	Œ
GREEN	JEREMY	M	
	PARCE	LI	D
VJRV91	).		
AMOUNT			
DUE			
TRUOMA			0.00
PAID			0.00
Bal			
Due			

#### TOWN OF READSBORO **TAX YEAR**023-2024

10/20	24	
OWNER	NAI	ME
JEREMY	М	
PARCE	LI	D
).		
		0.00
		0.00
	JEREMY PARCE	JEREMY M  PARCEL I

4T1	H PAYN	ÆN	IT	DUE					
05/10/2024									
OWNER NAME									
GREEN .	JEREMY	М							
	PARCE	EL	II	)					
VJRV910									
AMOUNT									
DUE									
AMOUNT				0.0	n n				
PAID				0.	00				
Bal									
Due									









# TOWN OF READSBORO

## PO BOX 187

# READSBORO VT 05350 clerk@readsborovt.org (802) 423-5405

Turn over to the new owner if you have sold this property.

PARCEL ID	BILL DATE	TAX YEAR
T22X840.	07/18/2023	2023-2024

TAXES UNPAID AFTER THE DUE DATE ARE DELINQUENT. MAXIMUM INTEREST AS ALLOWED BY LAW WILL BE CHARGED IN ADDITION TO A COLLECTORS FEE OF 8%. YOUR COOPERATION IS GREATLY APPRECIATED.

Description: DISTRIBUTION SYSTEM

TAX BILL

Location:

SPAN # 513-161-10317 SCL CODE: 161

GREEN MOUNTAIN POWER CORPORATION

ATTN; PROPERTY TAX ADMIN

2154 POST RD

RUTLAND VT 05701-6200

FOR INCOME TAX PURPOSES

ASSESSED V	/ALUE	NONHOMESTEAD
REAL	2,711,100	2,711,100
TOTAL TAXABLE VALUE	2,711,100	2,711,100
GRAND LIST VALUES	27,111.00	27,111.00
MUNICIPAL	TAXES	EDUCATION TAXES

	MUNICIPAL T	AXES						E	DUCATIO	N TAXE	S	$\overline{}$
TAX RATE NAME	TAX RATE	x GRAND	LIST =	TAXES	TAX	RATE	NAME	TA	X RATE	x GRA	ND LIST =	TAXES
Municipal Local Agreement	1.0189 0.0103		111.00= 111.00=	27,623.40 279.24		OMESTE	AD EDU	CATION	1.4391	x2	7,111.00=	39,015.44
								erse side for calculation				
						Payme	nts	TOT	AL EDUC	CATION	TAX	39,015.44
					1	09/1	10/202					
								EDUCA	rion ni	ET TAX	DUE	
					2	12/1	10/202	3	11	AX SU	MMARY	
									Munici	pal +	Educati	ion
	TOTAL MUNI	CTPAT.	TAX	27,902.64	3	03/1	10/202	4	TOTA	L TAX		66,918.08
м	UNICIPAL STAT			,	4	05/1	10/202	TOTAL S	TATE P	AYMENT		
<del></del> -	MUNICIPAL NE				1	05/1	10/202		NET T	X DUE		

#### DETACH THE STUBS BELOW AND RETURN WITH YOUR PAYMENT

# TOWN OF READSBORO

**TAX YEAR** 023-2024

PAYMENT DUE
10/2023
OWNER NAME
UNTAIN POWER
PARCEL ID
0.00
0.00
,

# TOWN OF READSBORO

**TAX YEAR** 023-2024

2NE	PAYMENT DUE
12/	10/2023
	OWNER NAME
GREEN N	MOUNTAIN POWER
	PARCEL ID
T22X840	).
AMOUNT	
DUE	
TUUOMA	0.00
PAID	0:00
Bal	
Due	

# TOWN OF READSBORO

**TAX YEAR**023-2024

3RI	PAYMENT DUE
03.	/10/2024
	OWNER NAME
GREEN M	OUNTAIN POWER
	PARCEL ID
T22X84	0.
AMOUNT	
DUE	
AMOUNT	0.00
PAID	0.00
Bal	
Due	

<b>4</b> TH	PAYM	ENT	DUE		
05/10/2024					
C	WNER	NAM	E		
GREEN MO	UNTAIN	POWE	R		
	PARCE	L II	)		
T22X840.	•				
AMOUNT					
DUE					
AMOUNT			0.00		
PAID			0.00		
Bal					
Due					







# TOWN OF READSBORO

# PO BOX 187

## READSBORO VT 05350 clerk@readsborovt.org (802) 423-5405

Turn over to the new owner if you have sold this property.

PARCEL ID	BILL DATE	TAX YEAR
ALPS010.030	07/18/2023	2023-2024
(		

TAXES UNPAID AFTER THE DUE DATE ARE DELINQUENT. MAXIMUM INTEREST AS ALLOWED BY LAW WILL BE CHARGED IN ADDITION TO A COLLECTORS FEE OF 8%. YOUR COOPERATION IS GREATLY APPRECIATED.

Description: LAND & DWELLING Location: 173 LEBENSDORF LANE

TAX BILL

SPAN # 513-161-10316 SCL CODE: 161

TOTAL PARCEL ACRES

1.00

GREEN WILLARD JR GREEN PATRICIA 17 HARWINTON HEIGHTS RD

HARWINTON CT 06791

FOR INCOME TAX PURPOSES

ASSESSED V	ALUE	NONHOMESTEAD
REAL	121,100	121,100
TOTAL TAXABLE VALUE	121,100	121,100
GRAND LIST VALUES	1,211.00	1,211.00

$\succeq$	MINITOTENT M	A VIII O						757	TICAMITO	N MN VM	-	$\overline{}$
(	MUNICIPAL T								DUCATIO			
TAX RATE NAME	TAX RATE	x GRAND	LIST =	TAXES	TAX	RATE	NAME	TAX	RATE	x GRAI	ND LIST	= TAXES
Municipal	1.0189	x1,2	11.00=	1,233.86								
Local Agreement	0.0103		11.00=			OMESTE.	AD EDU	JCATION	1.4391	X.	1,211.00=	1,742.75
						Se	ee rev	erse side for	educati	.on		
						ta	x rate	calculation	informat	ion.		
						Payme	nts	TOTA	L EDUC	CATION	TAX	1,742.75
					1	09/	10/202	3 EDUCATIO	N STAT	E PAY	MENT	
								EDUCAT	ION NE	TAX	DUE	
					2	12/	10/202	:3	71	AX SU	MMARY	
								1			Educat	-ion
					3	03/	10/202				Educa	
	TOTAL MUNI	CIPAL T	AX	1,246.33	•	007	10,202		TOTA	L TAX		2,989.08
M	UNICIPAL STAT				4	0 E /	10/202	TOTAL ST	ATE PA	YMENT		
	MUNICIPAL NE				-	05/.	10/202	TOTAL	NET TZ	אוות א		
	MONICIPAL NE	I IAX D	OE.					TOTAL	MRT IL	M DOE		

#### DETACH THE STUBS BELOW AND RETURN WITH YOUR PAYMENT

#### TOWN OF READSBORO **TAX YEAR** 023-2024

1ST	PAYMENT	DUE
09/2	10/2023	
(	OWNER NAM	Œ
GREEN WI	LLARD JR	·
	PARCEL II	<b>)</b>
ALPS010.	030	
AMOUNT		
DUE		
TOUNA		0.00
PAID		<b>0.00</b>
Bal		
Due		,

#### TOWN OF READSBORO **TAX YEAR** 023-2024

2NIE	PAYMENT DUE
ZINL	PAIMENI DUE
12/	10/2023
	OWNER NAME
GREEN V	VILLARD JR
	PARCEL ID
ALPS010	0.030
AMOUNT	
DUE	
AMOUNT	0.00
PAID	<b>0.</b> 00
Bal	
Due	,

#### TOWN OF READSBORO **TAX YEAR**023-2024

3RI	PAYMENT	DUE
03	/10/2024	
	OWNER NAM	Œ
GREEN W	ILLARD JR	
	PARCEL I	D
ALPS01	0.030	
AMOUNT		
DUE		
AMOUNT		0.00
PAID		0.00
Bal		•
Due		
_		

<b>4</b> TH	PAYMENT DUE				
05/10/2024					
C	WNER NAME				
GREEN WI	LLARD JR				
	PARCEL ID				
ALPS010.	.030				
TRUOMA					
DUE					
AMOUNT	0.00				
PAID	0.00				
Bal					
Due					









# TOWN OF READSBORO

# PO BOX 187

# READSBORO VT 05350 clerk@readsborovt.org (802) 423-5405

Turn over to the new owner if you have sold this property.

PARCEL ID	BILL DATE	TAX YEAR
ALPS010.028	07/18/2023	2023-2024

TAXES UNPAID AFTER THE DUE DATE ARE DELINQUENT. MAXIMUM INTEREST AS ALLOWED BY LAW WILL BE CHARGED IN ADDITION TO A COLLECTORS FEE OF 8%. YOUR COOPERATION IS GREATLY APPRECIATED.

Description: LAND

Location: LEBENSDORF LANE

TAX BILL

GREENLEAF TIMOTHY

KANELOS

125 LEBESDORF

READSBORO VT 05350

 SPAN # 513-161-10427
 SCL CODE: 161

 TOTAL PARCEL ACRES
 1.00

FOR INCOME TAX PURPOSES

ASSESSED VA	LUE	NONHOMESTEAD
REAL	10,200	10,200
TOTAL TAXABLE VALUE	10,200	10,200
GRAND LIST VALUES	102.00	102.00

$\succeq$	MUNICIPAL TA	YES						Tr.	DUCATIO	Ν ΤΑΥΕ	<u> </u>	
TAX RATE NAME		x GRAND	LIST =	TAXES	TAX	RATE	NAME		X RATE		ND LIST =	TAXES
Municipal Local Agreement	1.0189 0.0103		)2.00= )2.00=	103.92 1.05		OMESTE	AD EDU	JCATION	1.4391		x102.00=	146.79
								verse side for e calculation				
					1	Payme	nts 10/202	EDUCATION		E PAY	MENT	146.79
					2	12/	10/202	23		AX SU	MMARY - Educatio	<u> </u>
	TOTAL MUNI			104.97	3	03/	10/202		TOTA	L TAX		251.76
М	JNICIPAL STAT MUNICIPAL NE				4	05/	10/202	2.4	NET TA			

#### DETACH THE STUBS BELOW AND RETURN WITH YOUR PAYMENT

# TOWN OF READSBORO TAX YEAR 023-2024

$\overline{}$	
1ST	PAYMENT DUE
09/	10/2023
(	OWNER NAME
GREENLEA	F TIMOTHY
	PARCEL ID
ALPS010.	028
AMOUNT	
DUE	
TOUOMA	0.00
PAID	<b>0.</b> 00
Bal	
Due	,

# TOWN OF READSBORO

**TAX YEAR** 023-2024

2NE	PAYMENT DUE
12/	10/2023
	OWNER NAME
GREENLE	EAF TIMOTHY
	PARCEL ID
ALPS010	0.028
AMOUNT	
DUE	
AMOUNT	0.00
PAID	0.00
Bal	
Due	

# TOWN OF READSBORO TAX YEAR023-2024

(3RI	PAYMENT DUE
03.	/10/2024
	OWNER NAME
GREENLE	AF TIMOTHY
	PARCEL ID
ALPS01	0.028
AMOUNT	
DUE	
AMOUNT	0.00
PAID	0.00
Bal	
Due	
_	

<b>4TH</b>	PAYMENT DUE
05.	/10/2024
C	WNER NAME
GREENLEA	F TIMOTHY
	PARCEL ID
ALPS010.	.028
AMOUNT	
DUE	
AMOUNT	0.00
PAID	0.00
Bal	
Due	









# TOWN OF READSBORO

## PO BOX 187

## READSBORO VT 05350 clerk@readsborovt.org (802) 423-5405

Turn over to the new owner if you have sold this property.

 PARCEL ID
 BILL DATE
 TAX YEAR

 ALPS010.029
 07/18/2023
 2023-2024

TAXES UNPAID AFTER THE DUE DATE ARE DELINQUENT. MAXIMUM INTEREST AS ALLOWED BY LAW WILL BE CHARGED IN ADDITION TO A COLLECTORS FEE OF 8%. YOUR COOPERATION IS GREATLY APPRECIATED.

Description: LAND & DWELLING Location: 125 LEBENSDORF LANE

TAX BILL

GREENLEAF TIMOTHY G
KANELOS AMANDA
125 LEBENSDORF LANE
READSBORO VT 05350

HOUSESITE TAX INFORMATION
SPAN # 513-161-10302 SCL CODE: 161
TOTAL PARCEL ACRES 1.00
HOUSESITE VALUE 135,500
HOUSESITE EDUCATION TAX 1,793.61
HOUSESITE MUNICIPAL TAX 1,394.55
HOUSESITE TOTAL TAX 3,188.16

FOR INCOME TAX PURPOSES

	ASSESSED VA	LUE		HOMESTEA	D	
REAL		135,500		135,500		
TOTAL TAXABL	E VALUE	135,500		135,500		
GRAND LIST	VALUES	1,355.00		1,355.00		
TAX RATE NAME	MUNICIPAL TAX RATE	AXES x GRAND LIST =	TAXES	TAX RATE NAME	EDUCATION TAXES TAX RATE x GRAND LIST =	TAXES
Municipal Local Agreement	1.0189 0.0103	x1,355.00= x1,355.00=	1,380.59 13.96	See rever	n 1.3237 x1,355.00= se side for education alculation information.	1,793.61
				Payments 1 09/10/2023	TOTAL EDUCATION TAX EDUCATION STATE PAYMENT EDUCATION NET TAX DUE	1,793.61
				2 12/10/2023 3 03/10/2024	TAX SUMMARY Municipal + Education	
	TOTAL MUNI MUNICIPAL STAT MUNICIPAL NE	E PAYMENT	1,394.55	4 05/10/2024	TOTAL TAX TOTAL STATE PAYMENT TOTAL NET TAX DUE	3,188.16

#### DETACH THE STUBS BELOW AND RETURN WITH YOUR PAYMENT

# TOWN OF READSBORO TAX YEAR 023-2024

1ST	PAYMENT DUE		
09/1	10/2023		
(	OWNER NAME		
GREENLEA	F TIMOTHY G		
	PARCEL ID		
ALPS010.	ALPS010.029		
AMOUNT			
DUE			
AMOUNT	0.00		
PAID	0.00		
Bal			
Due	,		

# TOWN OF READSBORO TAX YEAR 023-2024

2NE	PAYMENT DUE
12/	10/2023
	OWNER NAME
GREENLE	EAF TIMOTHY G
	PARCEL ID
ALPS010	0.029
AMOUNT	
DUE	
AMOUNT	0.00
PAID	
Bal	
Due	

# TOWN OF READSBORO TAX YEAR023-2024

3RI	PAYMENT DUE
03,	/10/2024
	OWNER NAME
GREENLE	AF TIMOTHY G
	PARCEL ID
ALPS01	0.029
AMOUNT	
DUE	
AMOUNT	0.00
PAID	0.00
Bal	
Due	
_	

<b>4</b> TH	PAYMENT	DUE \
05,	/10/2024	
C	WNER NAME	:
GREENLEA	F TIMOTHY G	
	PARCEL ID	)
ALPS010.	.029	
AMOUNT		
DUE		
AMOUNT		0.00
PAID		0.00
Bal		•
Due		









# TOWN OF READSBORO

## PO BOX 187

# READSBORO VT 05350 clerk@readsborovt.org (802) 423-5405

Turn over to the new owner if you have sold this property.

PARCEL ID	BILL DATE	TAX YEAR
ALPS050.234	07/18/2023	2023-2024

TAXES UNPAID AFTER THE DUE DATE ARE DELINQUENT. MAXIMUM INTEREST AS ALLOWED BY LAW WILL BE CHARGED IN ADDITION TO A COLLECTORS FEE OF 8%. YOUR COOPERATION IS GREATLY APPRECIATED.

Description: LAND & DWELLING Location: 228 ALPENWALD LANE

TAX BILL

GREISEN PETER & CHRISTINA 541 BRONX RIVER RD

YONKERS NY 10704

 SPAN # 513-161-10322
 SCL CODE: 161

 TOTAL PARCEL ACRES
 1.00

FOR INCOME TAX PURPOSES

	ASSESSED VA	LUE				NONHOMESTEAD	
REAL		170,400				170,400	
TOTAL TAXABLE	VALUE	170,400				170,400	
GRAND LIST	VALUES	1,704.00				1,704.00	
MUNICIPAL TAXES			EDUCATION TAXES				
TAX RATE NAME	TAX RATE	x GRAND LIST =	TAXES	TAX RATE NAME	TAX RATE	x GRAND LIST =	TAXES
Municipal	1.0189	x1,704.00=	1,736.18				
Local Agreement	0.0103	x1,704.00=	17.55	NONHOMESTEAD EDUCATION	1.4391	x1,704.00=	2,452.23

MUNICIPAL TAXES				EDUCATION TAXES				
TAX RATE NAME	TAX RATE	x GRAND	LIST =	TAXES	TAX	RATE	NAME	E TAX RATE x GRAND LIST = TAXES
Municipal	1.0189		04.00=	1,736.18				NAME OF THE OWNER OWNER OF THE OWNER OWNE
Local Agreement	0.0103	X1,/	04.00=	17.55	NONH	OMESTE	SAD EDU	DUCATION 1.4391 x1,704.00= 2,452.23
								everse side for education ce calculation information.
						Payme	ents	TOTAL EDUCATION TAX 2,452.23
					1	09/	10/202	EDUCATION STATE PAYMENT
								EDUCATION NET TAX DUE
					2	12/	10/202	TAX SUMMARY
								Municipal + Education
				1 750 70	3	03/	10/202	TOTAL TAX 4,205.96
	TOTAL MUNI			1,753.73				TOTAL STATE PAYMENT
M	UNICIPAL STA				4	05/	10/202	024
	MUNICIPAL NE	ET TAX D	UE					TOTAL NET TAX DUE

#### DETACH THE STUBS BELOW AND RETURN WITH YOUR PAYMENT

# TOWN OF READSBORO TAX YEAR 023-2024

1ST PAYMENT DUE

09/10/2023

OWNER NAME

GREISEN PETER & CHRISTINA

PARCEL ID

ALPS050.234

AMOUNT
DUE

AMOUNT
PAID

Bal

# TOWN OF READSBORO TAX YEAR 023-2024

2ND PAYMENT DUE

12/10/2023

OWNER NAME

GREISEN PETER & CHRISTINA

PARCEL ID

ALPS050.234

AMOUNT
DUE

AMOUNT
PAID

Bal
Due

# TOWN OF READSBORO TAX YEAR023-2024

3RD PAYMENT DUE

03/10/2024

OWNER NAME

GREISEN PETER & CHRISTINA

PARCEL ID

ALPS050.234

AMOUNT
DUE

AMOUNT
PAID

Bal
Due

# TOWN OF READSBORO TAX YEAR 2023-2024

<b>4TH</b>	PAYMENT DUE							
05,	/10/2024							
C	OWNER NAME							
GREISEN	PETER & CHRISTINA							
	PARCEL ID							
ALPS050.	.234							
AMOUNT								
DUE								
AMOUNT	0.00							
PAID	0.00							
Bal								
Due								



Due







# TOWN OF READSBORO

# PO BOX 187

## READSBORO VT 05350 clerk@readsborovt.org (802) 423-5405

Turn over to the new owner if you have sold this property.

PARCEL ID	BILL DATE	TAX YEAR
T32X530.	07/18/2023	2023-2024

TAXES UNPAID AFTER THE DUE DATE ARE DELINQUENT. MAXIMUM INTEREST AS ALLOWED BY LAW WILL BE CHARGED IN ADDITION TO A COLLECTORS FEE OF 8%. YOUR COOPERATION IS GREATLY APPRECIATED.

Description: LAND Location: DAUBNEY DR

TAX BILL

GRILLO FRANK J P.O.BOX 1033

ASSESSED VALUE

EAST GRANBY CT 06026

 SPAN # 513-161-10803
 SCL CODE: 161

 TOTAL PARCEL ACRES
 50.00

FOR INCOME TAX PURPOSES

NONHOMESTEAD

REAL	60,600				60,6	00
TOTAL TAXABLE VALUI					60,6	
GRAND LIST VALUE:					606.	
	CIPAL TAXES X RATE x GRAND LIST =	TAXES	TAX RATE NAME	EDUCA TAX RA	TION TAXES TE x GRAND LIST =	TAXES
-	1.0189 x606.00= 0.0103 x606.00=	617.43 6.24	NONHOMESTEAD EDUCA	ATION 1.4	391 x606.00=	872.09
				se side for edu alculation info		
			Payments	TOTAL E	DUCATION TAX	872.09
			1 09/10/2023		STATE PAYMENT I NET TAX DUE	
			2 12/10/2023	Muni	TAX SUMMARY cipal + Educat	ion
	AL MUNICIPAL TAX	623.67	3 03/10/2024		OTAL TAX	1,495.76
	AL STATE PAYMENT IPAL NET TAX DUE		4 05/10/2024	TOTAL STATE		

#### DETACH THE STUBS BELOW AND RETURN WITH YOUR PAYMENT

# TOWN OF READSBORO TAX YEAR 023-2024

1ST	PAYMENT	DUE
09/	10/2023	
(	OWNER NAM	Æ
GRILLO	FRANK J	
	PARCEL I	D
T32X530.		
TOUOMA		
DUE		
TOUOMA		0.00
PAID		
Bal		
Due		

# TOWN OF READSBORO

**TAX YEAR** 023-2024

2NE	PAYM	ENT	DUE
12/	10/20	23	
	OWNER	NAN	Æ
GRILLO	FRANK	J	
	PARCE	LI	D
T32X530	).		
AMOUNT			
DUE			
AMOUNT			0.00
PAID			0.00
Bal	·	_	
Due			

# TOWN OF READSBORO TAX YEAR023-2024

3RD PAYMENT DUE

03/10/2024

OWNER NAME

GRILLO FRANK J

PARCEL ID

T32X530.

AMOUNT
DUE

AMOUNT
PAID

Bal
Due

4TH	I PAYI	MENT	DUE	
05	/10/2	024		
C	WNER	NAM	E	
GRILLO	FRANK	J		
	PARCI	EL I	D	
T32X530	•			
AMOUNT				
DUE				
AMOUNT			0.00	)
PAID			0.00	
Bal				
Due				









123007884

# TOWN OF READSBORO

## PO BOX 187

## READSBORO VT 05350 clerk@readsborovt.org (802) 423-5405

Turn over to the new owner if you have sold this property.

 PARCEL ID
 BILL DATE
 TAX YEAR

 T01X570.
 07/18/2023
 2023-2024

TAXES UNPAID AFTER THE DUE DATE ARE DELINQUENT. MAXIMUM INTEREST AS ALLOWED BY LAW WILL BE CHARGED IN ADDITION TO A COLLECTORS FEE OF 8%. YOUR COOPERATION IS GREATLY APPRECIATED.

Description: LAND & DWELLING Location: 1087 RUE MADELINE

TAX BILL

 SPAN # 513-161-10324
 SCL CODE: 161

 TOTAL PARCEL ACRES
 31.40

GRIMES ANDREW W
GILBURG DEBORAH ET AL
103 OAK ST

READING MA 01867

FOR INCOME TAX PURPOSES

		101: 11:001111 11111 101111 00110
ASSESSED V	ALUE	NONHOMESTEAD
REAL	321,700	321,700
TOTAL TAXABLE VALUE	321,700	321,700
GRAND LIST VALUES	3,217.00	3,217.00

	MUNICIPAL T	AXES						EL	UCATIO	N TAXE:	S	
TAX RATE NAME	TAX RATE	x GRAND	LIST =	TAXES	TAX	RATE	NAME	TAX	RATE	x GRA	ND LIST =	TAXES
Municipal	1.0189	x3,21	17.00=	3,277.80								
Local Agreement	0.0103	x3,21	17.00=	33.14	NONHO	OMESTE	AD EDU	CATION	1.4391	Х	3,217.00=	4,629.58
								erse side for calculation :				
						Payme	nts	TOTA	L EDUC	CATION	TAX	4,629.58
					1	09/1	10/202	3 EDUCATIO	N STA	CE PAY	MENT	
								EDUCAT	ION NE	ET TAX	DUE	
					2	12/	10/202	3	11	AX SU	MMARY	
								M	unici	pal +	Educat	ion
	MOMAT MINI	CIDAL M	3.37	3,310.94	3	03/1	10/202	4	TOTA	L TAX		7,940.52
v	TOTAL MUNI UNICIPAL STA			3,310.94				TOTAL ST	ATE PA	AYMENT		
М					4	05/1	10/202	TOTAL				
	MUNICIPAL NE	T TAX D	OE					TOTAL	NET TA	YV DOE		

#### DETACH THE STUBS BELOW AND RETURN WITH YOUR PAYMENT

# TOWN OF READSBORO TAX YEAR 023-2024

1ST PAYMENT DUE

OWNER NAME

09/10/2023

2ND PAYMENT DUE

12/10/2023

OWNER NAME

GRIMES ANDREW W

Due

GRIMES A	NDREW	W					
PARCEL ID							
T01X570.							
AMOUNT							
DUE							
AMOUNT				0.00			
PAID							
Bal							
Due							

# PARCEL ID T01X570. AMOUNT DUE AMOUNT PAID Bal

TOWN OF READSBORO

**TAX YEAR** 023-2024

# TOWN OF READSBORO TAX YEAR023-2024

3RI	D PAYM	ENT	DUE	
03.	/10/20	24		
	OWNER	NAN	ſΕ	
GRIMES	ANDREW	W		
	PARCE	LI	D	
T01X57	0.			
AMOUNT				
DUE				
TUNOMA			0.00	
PAID			••••	
Bal				
Due				J

4TF	I PAYN	ÆN	Т	DUE		
05/10/2024						
(	OWNER	N <i>I</i>	MI	C		
GRIMES A	NDREW	W				
	PARCE	EL	II	)		
T01X570						
AMOUNT						
DUE						
AMOUNT				0.0	<b>1</b> 0	
PAID				0.0	<i>.</i>	
Bal						
Due						









# TOWN OF READSBORO

# PO BOX 187

# READSBORO VT 05350 clerk@readsborovt.org (802) 423-5405

Turn over to the new owner if you have sold this property.

PARCEL ID	BILL DATE	TAX YEAR
ALPS010.087	07/18/2023	2023-2024

TAXES UNPAID AFTER THE DUE DATE ARE DELINQUENT. MAXIMUM INTEREST AS ALLOWED BY LAW WILL BE CHARGED IN ADDITION TO A COLLECTORS FEE OF 8%. YOUR COOPERATION IS GREATLY APPRECIATED.

Description: LAND

Location: ALPENDORF AVE

TAX BILL

GRIMM JR THOMAS E 133 FILLOW STREET NORWALK CT 06850 SPAN # 513-161-10998 SCL CODE: 161 TOTAL PARCEL ACRES 1.00

FOR INCOME TAX PURPOSES

ASSESSED VALUE			NONHOMESTEAD
REAL	12,000		12,000
TOTAL TAXABLE VALUE	12,000		12,000
GRAND LIST VALUES	120.00		120.00
MUNICIPAL TAXES		E	DUCATION TAXES
FAX RATE NAME TAX RATE x GRA	ND LIST = TAXES	TAX RATE NAME TAX	RATE x GRAND LIST = TAXES

	MUNICIPAL T	AXES							EI	UCATI	ON T	AXES	5		
TAX RATE NAME	TAX RATE	x GRAND	LIST =	TAXES	TAX	RATE	NAME		TAX	RATE	x	GRAN	ID LIST =		TAXES
Municipal Local Agreement	1.0189 0.0103		20.00= 20.00=	122.23 1.24		OMESTE	EAD EDU	JCATION		1.439	1		x120.00=		172.69
								verse si e calcul							
						Payme	ents	$\overline{}$	TOTA	L EDU	CAT	ION	TAX		172.69
					1	09/	10/202		CATIO DUCAT						
					2	12/	10/202	23	М				MMARY Educat	ion	
	TOTAL MUNI	CIPAL T	AX	123.47	3	03/	10/202			TOT	AL :	TAX			296.16
4	MUNICIPAL STAT MUNICIPAL NE				4	05/	10/202	24	AL ST						

#### DETACH THE STUBS BELOW AND RETURN WITH YOUR PAYMENT

#### TOWN OF READSBORO TAX YEAR 023-2024

		$\overline{}$				
1ST	PAYMENT	DUE				
09/1	10/2023					
OWNER NAME						
GRIMM JR	THOMAS E					
PARCEL ID						
ALPS010.087						
AMOUNT						
DUE						
AMOUNT		0.00				
PAID						
Bal						
Due						

#### TOWN OF READSBORO **TAX YEAR** 023-2024

2ND PAYMENT DUE 12/10/2023 OWNER NAME GRIMM JR THOMAS E PARCEL ID ALPS010.087 DUE

# AMOUNT THUUMA 0.00 PAID Bal Due

#### TOWN OF READSBORO TAX YEAR023-2024

3RD PAYMENT DUE 03/10/2024 OWNER NAME GRIMM JR THOMAS E PARCEL ID ALPS010.087 AMOUNT DUE AMOUNT 0.00 PAID Bal Due

4TH	PAYMENT	DUE `					
05	/10/2024						
OWNER NAME							
GRIMM JR	THOMAS E						
PARCEL ID							
ALPS010	.087						
AMOUNT							
DUE							
AMOUNT		0.00					
PAID		0.00					
Bal							
Due							









# TOWN OF READSBORO

# PO BOX 187

# READSBORO VT 05350 clerk@readsborovt.org (802) 423-5405

Turn over to the new owner if you have sold this property.

 PARCEL ID
 BILL DATE
 TAX YEAR

 ALPS020.118
 07/18/2023
 2023-2024

TAXES UNPAID AFTER THE DUE DATE ARE DELINQUENT. MAXIMUM INTEREST AS ALLOWED BY LAW WILL BE CHARGED IN ADDITION TO A COLLECTORS FEE OF 8%. YOUR COOPERATION IS GREATLY APPRECIATED.

Description: LAND & DWELLING Location: 163 BERGRUCKEN LANE

TAX BILL

GRIMM JR THOMAS E GRIMM THOMAS 133 FILLOW ST NORWALK CT 06850 

 SPAN # 513-161-10637
 SCL CODE: 161

 TOTAL PARCEL ACRES
 1.20

FOR INCOME TAX PURPOSES

ASSESSED VA	LUE		NONHOMESTEAD
REAL	83 <b>,</b> 500		83,500
TOTAL TAXABLE VALUE	83,500		83 <b>,</b> 500
GRAND LIST VALUES	835.00		835.00
MUNICIPAL TA	XES	EDU	CATION TAXES

	MUNICIPAL T	AXES							ED	UCATIO	N TAX	ES		
TAX RATE NAME	TAX RATE	x GRAND	LIST =	TAXES	TAX	RATE	NAME		TAX	RATE	x GR	AND LI	ST =	TAXES
Municipal Local Agreement	1.0189 0.0103		35.00= 35.00=	850.75 8.60		OMESTE	AD EDU	JCATION		1.4391		x835.	.00=	1,201.65
								erse side calculat						
						Payme	nts		TOTA:	L EDUC	CATIO	N TAX		1,201.65
					1	09/	10/202	J		N STA: ION NI				
					2	12/	10/202	3				UMMAR		
					3	03/	10/202	4	Mτ		pal L TA	+ Edu	cati	on 2,061.00
	TOTAL MUNI			859.35				тота:	т. ст	ATE P				2,001.00
M	UNICIPAL STAT MUNICIPAL NE				4	05/	10/202	4		NET T				
	MONICIPAL NE	I IAA D	<i>)</i> <u> </u>					1 -0		11	2. DO	_		

#### DETACH THE STUBS BELOW AND RETURN WITH YOUR PAYMENT

# TOWN OF READSBORO TAX YEAR 023-2024

		$\overline{}$				
1ST	PAYMENT	DUE				
09/1	10/2023					
OWNER NAME						
GRIMM JR	THOMAS E					
PARCEL ID						
ALPS020.118						
AMOUNT						
DUE						
TRUOMA		0.00				
PAID		0.00				
Bal						
Due		,				

# TOWN OF READSBORO

**TAX YEAR** 023-2024

2NE	PAYMENT DUE	<u> </u>
12/	10/2023	
	OWNER NAME	
GRIMM (	JR THOMAS E	
	PARCEL ID	
ALPS020	0.118	
AMOUNT		
DUE		
AMOUNT	0	.00
PAID	0.	. 00
Bal		
Due		

# TOWN OF READSBORO

TAX YEAR023-2024

3RI	PAYMENT DUE
03.	/10/2024
	OWNER NAME
GRIMM J	R THOMAS E
	PARCEL ID
ALPS02	0.118
AMOUNT	
DUE	
AMOUNT	0.00
PAID	0.00
Bal	
Due	

4TH	PAYMENT	DUE `				
05/10/2024						
OWNER NAME						
GRIMM JR	THOMAS E					
PARCEL ID						
ALPS020	.118					
AMOUNT						
DUE						
AMOUNT		0.00				
PAID		0.00				
Bal						
Due						
`	•					









123000884

# TOWN OF READSBORO

## PO BOX 187

## READSBORO VT 05350 clerk@readsborovt.org (802) 423-5405

Turn over to the new owner if you have sold this property.

PARCEL ID BILL DATE TAX YEAR T09X600. 07/18/2023 2023-2024

TAXES UNPAID AFTER THE DUE DATE ARE DELINQUENT. MAXIMUM INTEREST AS ALLOWED BY LAW WILL BE CHARGED IN ADDITION TO A COLLECTORS FEE OF 8%. YOUR COOPERATION IS GREATLY APPRECIATED.

Description: LAND

Location: 111 SHIPPEE HILL RD

TAX BILL

GRUDEM VICTORA J 4 BACK ROW ST ADAMS MA 01220-2106 SPAN # 513-161-10692 SCL CODE: 161 TOTAL PARCEL ACRES 16.00

FOR INCOME TAX PURPOSES

JE	NONHOMESTEAD
66,400	66,400
66,400	66,400
664.00	664.00
	66,400

GRAND LIST V	ALUES	004.00				004.00
	MUNICIPAL T	AXES			EDUCATION TAXES	
TAX RATE NAME	TAX RATE	x GRAND LIST =	TAXES	TAX RATE NAME	TAX RATE x GRAN	D LIST = TAXES
Municipal	1.0189	x664.00=	676.52			
Local Agreement	0.0103	x664.00=	6.84	NONHOMESTEAD EDUCA	TION 1.4391	x664.00= 955.56
					se side for education alculation information.	
				Payments	TOTAL EDUCATION	<b>TAX</b> 955.56
				1 09/10/2023	EDUCATION STATE PAYM	ENT
					EDUCATION NET TAX	DUE
				2 12/10/2023	TAX SUM	MARY
					Municipal +	Education
			602.26	3 03/10/2024	TOTAL TAX	1,638.92
3.07	TOTAL MUNI		683.36		TOTAL STATE PAYMENT	
	NICIPAL STAT			4 05/10/2024		
	MUNICIPAL NE	ET TAX DUE			TOTAL NET TAX DUE	

#### DETACH THE STUBS BELOW AND RETURN WITH YOUR PAYMENT

#### TOWN OF READSBORO TAX YEAR 023-2024

1ST PAYMENT DUE 09/10/2023 OWNER NAME GRUDEM VICTORA J PARCEL ID T09X600. **AMOUNT** DUE THUUMA 0.00 PAID Bal

#### TOWN OF READSBORO TAX YEAR 023-2024

2NE	PAYMENT	DUE			
12/10/2023					
	OWNER NAM	Œ			
GRUDEM	VICTORA J				
	PARCEL I	D			
T09X600	).				
AMOUNT					
DUE					
AMOUNT		0.00			
PAID					
Bal					
Due					

#### TOWN OF READSBORO TAX YEAR023-2024

3RD PAYMENT DUE 03/10/2024 OWNER NAME GRUDEM VICTORA J PARCEL ID

	PARCEL	דט
T09X60	0.	
AMOUNT		
DUE		
AMOUNT		0.00
PAID		0.00
Bal		

## TOWN OF READSBORO **TAX YEAR** 2023-2024

<b>4</b> TH	PAYMENT	DUE
05.	/10/2024	
O	WNER NAM	2
GRUDEM V	ICTORA J	
	PARCEL II	)
T09X600.	,	
TRUOMA		
DUE		
TUUOMA		0.00
PAID		0.00
Bal		
Due		



Due





Due



# TOWN OF READSBORO

# PO BOX 187

# READSBORO VT 05350 clerk@readsborovt.org (802) 423-5405

Turn over to the new owner if you have sold this property.

PARCEL ID BILL DATE TAX YEAR VTNL042. 07/18/2023 2023-2024

TAXES UNPAID AFTER THE DUE DATE ARE DELINQUENT. MAXIMUM INTEREST AS ALLOWED BY LAW WILL BE CHARGED IN ADDITION TO A COLLECTORS FEE OF 8%. YOUR COOPERATION IS GREATLY APPRECIATED.

Description: LAND & DWELLING

TAX BILL

Location: 270 TUNNEL ST

GUEST VINCENT GUEST SUSAN 270 TUNNEL STREET READSBORO VT 05350 SPAN # 513-161-10175 SCL CODE: 161 TOTAL PARCEL ACRES 1.25

FOR INCOME TAX PURPOSES

ASSESSED	VALUE	NONHOMESTEAD
REAL	172,100	172,100
TOTAL TAXABLE VALUE	172,100	172,100
GRAND LIST VALUES	1,721.00	1,721.00

	MUNICIPAL T.	AXES					El	DUCATIO	N TAXES		
TAX RATE NAME	TAX RATE	x GRAND	LIST =	TAXES	TAX RA	TE NAME	TAX	K RATE	x GRAN	D LIST =	TAXES
Municipal Local Agreement	1.0189 0.0103		21.00= 21.00=	1,753.50 17.73		STEAD EDU	JCATION	1.4391	x1	,721.00=	2,476.69
							erse side for calculation				
					Pa	ments	TOTA	L EDUC	CATION	TAX	2,476.69
						9/10/202			FE PAYM ET TAX		
					2	2/10/202	:3	11	AX SUM	MARY	
							M	unici	pal +	Educati	on
	TOTAL MUNI	ГСТРАТ. Т	ΔΥ	1,771.23		3/10/202	4	TOTA	L TAX		4,247.92
м	UNICIPAL STA			,	4	05/10/202	TOTAL ST	TATE P	AYMENT		
	MUNICIPAL NE				-	13/10/202	TOTAL	NET T	AX DUE		

#### DETACH THE STUBS BELOW AND RETURN WITH YOUR PAYMENT

#### TOWN OF READSBORO **TAX YEAR** 023-2024

1ST	PAYMENT	DUE		
09/1	10/2023			
(	OWNER NAM	Œ		
GUEST VI	NCENT			
	PARCEL II	<u> </u>		
VTNL042.				
AMOUNT				
DUE				
TOUOMA		0.00		
PAID				
Bal				
Due				

#### TOWN OF READSBORO **TAX YEAR** 023-2024

$\overline{}$	
2NE	PAYMENT DUE
12/	10/2023
	OWNER NAME
GUEST V	/INCENT
	PARCEL ID
VTNL042	2.
AMOUNT	
DUE	
TRUOMA	0.00
PAID	0.00
Bal	
Due	

#### TOWN OF READSBORO **TAX YEAR**023-2024

3RI	PAYMENT DUE				
03,	03/10/2024				
	OWNER NAME				
GUEST V	INCENT				
	PARCEL ID				
VTNL04	2.				
AMOUNT					
DUE					
AMOUNT	0.00				
PAID	0.00				
Bal					
Due					

<b>4</b> TH	PAYN	<b>ÆNT</b>	DUE	`	
05/10/2024					
C	WNER	NAM	C		
GUEST VI	NCENT				
	PARCE	EL II	)		
VTNL042.					
AMOUNT					
DUE					
AMOUNT			0.00		
PAID			0.00		
Bal					
Due			_	ر	









# TOWN OF READSBORO

# PO BOX 187

## READSBORO VT 05350 clerk@readsborovt.org (802) 423-5405

Turn over to the new owner if you have sold this property.

PARCEL ID BILL DATE TAX YEAR VBRA724. 07/18/2023 2023-2024

TAXES UNPAID AFTER THE DUE DATE ARE DELINQUENT. MAXIMUM INTEREST AS ALLOWED BY LAW WILL BE CHARGED IN ADDITION TO A COLLECTORS FEE OF 8%. YOUR COOPERATION IS GREATLY APPRECIATED.

Description: LAND & DWELLING

TAX BILL

Location: 78 CANAL DR

GUEST VINCENT J GUEST SUSAN PARKER 270 TUNNEL STREET READSBORO VT 05350

SCL CODE: 161 SPAN # 513-161-10086 TOTAL PARCEL ACRES 0.02

FOR INCOME TAX PURPOSES

		TON TWOOLE TIME TONG OBED
ASSESSED V	ALUE	NONHOMESTEAD
REAL	62,900	62,900
TOTAL TAXABLE VALUE	62,900	62,900
GRAND LIST VALUES	629.00	629.00

MUNICIPAL TAXES								EI	DUCATIO	1 TAXE	S		= <
TAX RATE NAME	TAX RATE	x GRAND	LIST =	TAXES	TAX	RATE	NAME	TAX	RATE	x GRA	ND LIST	= TAX	KES
Municipal Local Agreement	1.0189 0.0103		29.00= 29.00=	640.89 6.48		OMESTE	AD EDU	JCATION	1.4391		x629.00=	= 905	5.19
					See reverse side for education tax rate calculation information.								
						Payme	nts	TOTA	L EDUC	ATION	TAX	905	.19
					1	09/	10/202	3 EDUCATIO	N STAT	E PAY	MENT		
								EDUCAT	ION NE	T TAX	DUE		
					2	12/	10/202	3	11/	AX SU	MMARY		
								M	unici	pal +	Educa	tion	
				C47 27	3	03/	10/202	4	TOTA	L TAX		1,552	. 56
2.00	TOTAL MUNI			647.37	_			TOTAL ST	ATE PA	YMENT			
M	UNICIPAL STAT				4	05/	10/202	4					
	MUNICIPAL NE	TAX D	UE					TOTAL	NET TA	X DOE	İ		

#### DETACH THE STUBS BELOW AND RETURN WITH YOUR PAYMENT

#### TOWN OF READSBORO **TAX YEAR** 023-2024

1ST	PAYMENT DUE						
09/	10/2023						
OWNER NAME							
GUEST VI	NCENT J						
	PARCEL ID						
VBRA724.							
AMOUNT							
DUE							
TUNOMA	0.00						
PAID	0.00						
Bal							
Due							

#### TOWN OF READSBORO **TAX YEAR** 023-2024

2NI	PAYMENT DUE								
12/10/2023									
	OWNER NAME								
GUEST V	VINCENT J								
	PARCEL ID								
VBRA72	VBRA724.								
AMOUNT									
DUE									
TRUDOMA	0.00								
PAID	0.00								
Bal									
Due	<i>,</i>								

#### TOWN OF READSBORO **TAX YEAR**023-2024

DUE E
€
C.
)
0.00
0.00

<b>4</b> TH	PAYMENT	DUE						
05/10/2024								
OWNER NAME								
GUEST VI	NCENT J							
	PARCEL I	D						
VBRA724.								
TRUOMA								
DUE								
TRUOMA		0.00						
PAID		0.00						
Bal								
Due								







# TOWN OF READSBORO

## PO BOX 187

## READSBORO VT 05350 clerk@readsborovt.org (802) 423-5405

Turn over to the new owner if you have sold this property.

PARCEL ID BILL DATE | TAX YEAR VMAN119. 07/18/2023 2023-2024

TAXES UNPAID AFTER THE DUE DATE ARE DELINQUENT. MAXIMUM INTEREST AS ALLOWED BY LAW WILL BE CHARGED IN ADDITION TO A COLLECTORS FEE OF 8%. YOUR COOPERATION IS GREATLY APPRECIATED.

Description: LAND & DWELLING

TAX BILL

Location: 6943 MAIN ST

GUEST VINCENT J 270 TUNNEL ST READSBORO VT 05350 SPAN # 513-161-10446 SCL CODE: 161 TOTAL PARCEL ACRES 0.20

FOR INCOME TAX PURPOSES

ASSESSED VA	LUE	NONHOMESTEAD
REAL	89,900	89,900
TOTAL TAXABLE VALUE	89,900	89,900
GRAND LIST VALUES	899.00	899.00
MUNICIPAL T	AXES	EDUCATION TAXES
שמע שאנו שאנו שאנו או	CDAND TICH -	MAYER MAY DAME NAME MAY DAME CDAND ITEM - MAYER

MUNICIPAL TAXES					EDUCATION TAXES							
TAX RATE NAME		GRAND LI	IST =	TAXES	TAX	RATE	NAME		RATE		ND LIST	= TAXES
Municipal Local Agreement	1.0189 0.0103	x899 x899		915.99 9.26	NONHO	MESTE	AD EDU	UCATION	1.4391		x899.00	= 1,293.7
								verse side for e calculation				
						Payme	nts	TOTA	L EDUC	ATION	TAX	1,293.7
					1	09/	10/202		N STAT			
					2	12/	10/202	23	11/2	AX SU	MMARY	
									lunicip	pal +	- Educa	tion
	TOTAL MUNIC	IPAL TAX	<u> </u>	925.25	3	03/	10/202	24	TOTA	L TAX		2,219.0
MU	JNICIPAL STATE				4	05/	10/202	TOTAL ST	ATE PA	YMENT		
	MUNICIPAL NET	TAX DUE	1			337	10,202		NET TA	X DUE	1	

#### DETACH THE STUBS BELOW AND RETURN WITH YOUR PAYMENT

#### TOWN OF READSBORO **TAX YEAR** 023-2024

1ST	PAYMENT DUE						
09/1	10/2023						
OWNER NAME							
GUEST VINCENT J							
	PARCEL ID						
VMAN119.							
AMOUNT							
DUE							
TUOMA	0.00						
PAID	0.00						
Bal							
Due							

# TOWN OF READSBORO

TAX YEAR 023-2024

2NE	PAYMENT DUE
12/	10/2023
	OWNER NAME
GUEST V	JINCENT J
	PARCEL ID
VMAN119	9.
AMOUNT	
DUE	
TRUOMA	0.00
PAID	0.00
Bal	
Due	

#### TOWN OF READSBORO TAX YEAR023-2024

3RD PAYMENT DUE 03/10/2024 OWNER NAME GUEST VINCENT J PARCEL ID VMAN119. AMOUNT DUE AMOUNT 0.00 PAID Bal Due

<b>4</b> TH	PAY	MENT	DUE						
05.	/10/2	2024							
OWNER NAME									
GUEST VI	NCENT	J							
	PARC	EL I	D						
VMAN119.	,								
TRUOMA									
DUE									
AMOUNT			0.0	۱0					
PAID			0.0	, 0					
Bal									
Due									







# TOWN OF READSBORO

# PO BOX 187

## READSBORO VT 05350 clerk@readsborovt.org (802) 423-5405

Turn over to the new owner if you have sold this property.

 PARCEL ID
 BILL DATE
 TAX YEAR

 ALPS010.145
 07/18/2023
 2023-2024

TAXES UNPAID AFTER THE DUE DATE ARE DELINQUENT. MAXIMUM INTEREST AS ALLOWED BY LAW WILL BE CHARGED IN ADDITION TO A COLLECTORS FEE OF 8%. YOUR COOPERATION IS GREATLY APPRECIATED.

Description: LAND & DWELLING Location: 145 OBERDORF RD

TAX BILL

GUILIANELLI JOAN 145 OBERDORF RD READSBORO VT 05350 

 SPAN # 513-161-10321
 SCL CODE: 161

 TOTAL PARCEL ACRES
 2.00

FOR INCOME TAX PURPOSES

	ASSESSED VA	TOE					NONHOMESTEAD	
REAL		242,500					242,500	
TOTAL TAXABLE	VALUE	242,500					242,500	
GRAND LIST V	/ALUES	2,425.00					2,425.00	
	MUNICIPAL T	AXES			ED	UCATIO	N TAXES	$\overline{}$
TAX RATE NAME	TAX RATE	x GRAND LIST =	TAXES	TAX RATE NAME	TAX	RATE	x GRAND LIST =	TAXES
Municipal Local Agreement	1.0189 0.0103	x2,425.00= x2,425.00=	2,470.80 24.98	NONHOMESTEAD EDUCATION		1.4391	x2,425.00=	3,489.82
				See reverse sid tax rate calcula				

Municipal Local Agreement	1.0189 0.0103	x2,425.00= x2,425.00=	2,470.80 24.98		HOMESTEAD EDUCA	TION	1.4391	x2,425.00=	3,489.82
							or education n informatio		
					Payments	TOT	TAL EDUCAT	TION TAX	3,489.82
				1	09/10/2023		ON STATE		
						EDUC	ATION NET		
				2	12/10/2023			SUMMARY	
				3	03/10/2024	1	_	ıl + Educati	
	TOTAL MUNICI	PAL TAX	2,495.78		03/10/2021		TOTAL	TAX	5,985.60
MUI	NICIPAL STATE	PAYMENT		4	05/10/2024	TOTAL S	STATE PAY	MENT	
l l	MUNICIPAL NET	TAX DUE				TOTAI	L NET TAX	DUE	

#### DETACH THE STUBS BELOW AND RETURN WITH YOUR PAYMENT

# TOWN OF READSBORO TAX YEAR 023-2024

1ST	PAYMENT	DUE
09/1	10/2023	
(	OWNER NAM	Æ
GUILIANE	LLI JOAN	
	PARCEL II	)
ALPS010.	145	
AMOUNT		
DUE		
AMOUNT		0.00
PAID		0.00
Bal		
Due		

# TOWN OF READSBORO TAX YEAR 023-2024

2NI	PAYMENT DUE
12/	10/2023
	OWNER NAME
GUILIA	NELLI JOAN
	PARCEL ID
ALPS010	0.145
AMOUNT	
DUE	
TUUOMA	0.00
PAID	0.00
Bal	
Due	

# TOWN OF READSBORO TAX YEAR023-2024

3RI	PAYMENT DUE
03,	/10/2024
	OWNER NAME
GUILIAN	ELLI JOAN
	PARCEL ID
ALPS01	0.145
AMOUNT	
DUE	
AMOUNT	0.00
PAID	0.00
Bal	
Due	

<b>4</b> TH	PAYMENT	DUE				
05/10/2024						
C	WNER NAM	C				
GUILIANELLI JOAN						
	PARCEL II					
ALPS010.	.145					
TRUOMA						
DUE						
AMOUNT		0.00				
PAID		0.00				
Bal						
Due						









# TOWN OF READSBORO

# PO BOX 187

## READSBORO VT 05350 clerk@readsborovt.org (802) 423-5405

Turn over to the new owner if you have sold this property.

 PARCEL ID
 BILL DATE
 TAX YEAR

 T31X500.
 07/18/2023
 2023-2024

TAXES UNPAID AFTER THE DUE DATE ARE DELINQUENT. MAXIMUM INTEREST AS ALLOWED BY LAW WILL BE CHARGED IN ADDITION TO A COLLECTORS FEE OF 8%. YOUR COOPERATION IS GREATLY APPRECIATED.

Description: LAND & DWELLING Location: 281 OLD COUNTY LANE

TAX BILL

GUTLERNER ORIN
GUTLERNER JOHANNA
10 LOMBARD ST
DORCHESTER MA 02124

 SPAN # 513-161-10441
 SCL CODE: 161

 TOTAL PARCEL ACRES
 2.00

FOR INCOME TAX PURPOSES

ASSESSED V	ALUE	NONHOMESTEAD
REAL	241,900	241,900
TOTAL TAXABLE VALUE	241,900	241,900
GRAND LIST VALUES	2,419.00	2,419.00

VALUES	2,419.00			2,419.00	
MUNICIPAL T	AXES			EDUCATION TAXES	
TAX RATE	x GRAND LIST =	TAXES	TAX RATE NAME	TAX RATE x GRAND LIST =	TAXES
1.0189 0.0103	x2,419.00= x2,419.00=			TION 1.4391 x2,419.00=	3,481.18
			Payments	TOTAL EDUCATION TAX	3,481.18
			1 09/10/2023	EDUCATION STATE PAYMENT EDUCATION NET TAX DUE	
			2 12/10/2023	TAX SUMMARY	
			3 03/10/2024		on 5,970.80
TOTAL MUN	ICIPAL TAX	2,489.62			3,370.00
MUNICIPAL STA	TE PAYMENT		4 05/10/2024	TOTAL STATE PAYMENT	
MUNICIPAL N	ET TAX DUE			TOTAL NET TAX DUE	
	MUNICIPAL T TAX RATE  1.0189 0.0103  TOTAL MUN MUNICIPAL STA	MUNICIPAL TAXES TAX RATE x GRAND LIST =  1.0189 x2,419.00=	MUNICIPAL TAXES TAX RATE x GRAND LIST = TAXES  1.0189	MUNICIPAL TAXES TAX RATE x GRAND LIST = TAXES TAX RATE NAME  1.0189	MUNICIPAL TAXES  TAX RATE x GRAND LIST = TAXES  1.0189 x2,419.00= 2,464.70 0.0103 x2,419.00= 24.92 NONHOMESTEAD EDUCATION 1.4391 x2,419.00=  See reverse side for education tax rate calculation information.  Payments 1 09/10/2023 EDUCATION STATE PAYMENT EDUCATION NET TAX DUE  2 12/10/2023 TAX SUMMARY MUNICIPAL TAX 2,489.62  TOTAL MUNICIPAL TAX 4 05/10/2024 TOTAL STATE PAYMENT

#### DETACH THE STUBS BELOW AND RETURN WITH YOUR PAYMENT

# TOWN OF READSBORO TAX YEAR 023-2024

1ST	PAYMENT	DUE
09/1	10/2023	
(	OWNER NAM	Œ
GUTLERNE	R ORIN	
1	PARCEL II	)
T31X500.		
AMOUNT		
DUE		
AMOUNT		0.00
PAID		0.00
Bal		
Due		

# TOWN OF READSBORO TAX YEAR 023-2024

PAYM	ENT	DUE
10/202	23	
OWNER	NAM	Œ
NER ORIN	1	
PARCE	L I	D
).		
•		0.00
		0.00
	10/202 OWNER NER ORIN	PAYMENT 10/2023 OWNER NAM NER ORIN PARCEL II

# TOWN OF READSBORO TAX YEAR023-2024

3RI	PAYMENT DUE
03,	/10/2024
	OWNER NAME
GUTLERN	ER ORIN
	PARCEL ID
T31X50	0.
AMOUNT	
DUE	
AMOUNT	0.00
PAID	0.00
Bal	
Due	

4TH	PAYM	ENT	DUE	`
05.	/10/20	24		
C	WNER I	IMAN	C	
GUTLERNE	R ORIN			
	PARCE	LII	)	
T31X500.	,			
AMOUNT				
DUE				
AMOUNT			0.00	
PAID			0.00	
Bal				
Due				ر
				_









# TOWN OF READSBORO

# PO BOX 187

# READSBORO VT 05350 clerk@readsborovt.org (802) 423-5405

Turn over to the new owner if you have sold this property.

 PARCEL ID
 BILL DATE
 TAX YEAR

 ALPS010.025
 07/18/2023
 2023-2024

TAXES UNPAID AFTER THE DUE DATE ARE DELINQUENT. MAXIMUM INTEREST AS ALLOWED BY LAW WILL BE CHARGED IN ADDITION TO A COLLECTORS FEE OF 8%. YOUR COOPERATION IS GREATLY APPRECIATED.

Description: LAND

Location: MATTENBERG AVE

TAX BILL

HACKNEY HOLLY 63 BROOKSIDE DRIVE STRATHAM NH 03885 
 SPAN # 513-161-10330
 SCL CODE: 161

 TOTAL PARCEL ACRES
 1.00

FOR INCOME TAX PURPOSES

ASSESSED VA	LUE	NONHOMESTEAD
REAL	12,000	12,000
TOTAL TAXABLE VALUE	12,000	12,000
GRAND LIST VALUES	120.00	120.00
MUNICIPAL T	AXES	EDUCATION TAXES

MUNICIPAL TAXES							पाप	UCATION	πανπ:	ς	
TAX RATE NAME		GRAND LIS	T = TAXES	TAX	RATE	NAME		RATE		ND LIST =	TAXES
Municipal Local Agreement	1.0189 0.0103	x120.0 x120.0			)MESTE	AD EDU	JCATION	1.4391		x120.00=	172.69
							verse side for e calculation i				
				1	Payme	<b>nts</b>		L EDUC			172.69
					037	20,202	EDUCAT	ION NE	T TAX	DUE	
				2	12/	10/202				MMARY	
				3	03/1	10/202			al + L TAX	Education	296.16
	TOTAL MUNICI		123.47				TOTAL ST				290.10
	NICIPAL STATE MUNICIPAL NET			4	05/1	10/202	TOTAL				

#### DETACH THE STUBS BELOW AND RETURN WITH YOUR PAYMENT

# TOWN OF READSBORO TAX YEAR 023-2024

$\overline{}$				
1ST	PAYMENT	DUE		
09/	10/2023			
(	OWNER NAM	Œ		
HACKNEY	HOLLY			
PARCEL ID				
ALPS010.025				
INUOMA	1			
DUE				
TUNOMA		0.00		
PAID		0.00		
Bal				
Due				

# TOWN OF READSBORO TAX YEAR 023-2024

2ND PAYMENT DUE

12/10/2023

OWNER NAME

HACKNEY HOLLY

PARCEL ID

ALPS010.025

AMOUNT
DUE

AMOUNT
PAID

Bal

# TOWN OF READSBORO TAX YEAR023-2024

3RD PAYMENT DUE

03/10/2024

OWNER NAME

HACKNEY HOLLY

PARCEL ID

ALPS010.025

AMOUNT
DUE

AMOUNT
PAID

Bal
Due

# **TOWN OF READSBORO TAX YEAR** 2023-2024

ATH PAYMENT DUE

05/10/2024

OWNER NAME

HACKNEY HOLLY

PARCEL ID

ALPS010.025

AMOUNT
DUE

AMOUNT
PAID

Bal
Due





Due





# TOWN OF READSBORO

# PO BOX 187

READSBORO VT 05350 clerk@readsborovt.org (802) 423-5405

Turn over to the new owner if you have sold this property.

PARCEL ID BILL DATE TAX YEAR T15X225. 07/18/2023 2023-2024

TAXES UNPAID AFTER THE DUE DATE ARE DELINQUENT. MAXIMUM INTEREST AS ALLOWED BY LAW WILL BE CHARGED IN ADDITION TO A COLLECTORS FEE OF 8%. YOUR COOPERATION IS GREATLY APPRECIATED.

Description: LAND & DWELLING

TAX BILL

Location: 86 LEE RD

HALVORSEN JOHN II EDWARD CRAIG 10503 ARCHMONT DR HOUSTON TX 77070-4030 SPAN # 513-161-10339 SCL CODE: 161 TOTAL PARCEL ACRES 4.40

FOR INCOME TAX PURPOSES

ASSESSED V	/ALUE	NONHOMESTEAD
REAL	51,600	51,600
TOTAL TAXABLE VALUE	51,600	51,600
GRAND LIST VALUES	516.00	516.00

	MUNICIPAL T	AXES						El	UCATIO	N TAXE	S	$\overline{}$
TAX RATE NAME	TAX RATE	x GRAND	LIST =	TAXES	TAX	RATE	NAME	TAX	RATE	x GRA	ND LIST =	TAXES
Municipal Local Agreement	1.0189 0.0103		16.00= 16.00=	525.75 5.31		OMESTE	AD EDU	JCATION	1.4391		x516.00=	742.58
								rerse side for calculation				
						Payme	ents	TOTA	L EDUC	ATION	TAX	742.58
					1	09/	10/202	EDUCATIO	N STAT	E PAY	MENT	
								EDUCAT	ION NE	TAX	DUE	
					2	12/	10/202	13	Į.	AX SU	MMARY	
								M	unici	pal +	Educat	ion
				531.06	3	03/	10/202	2.4	TOTA	L TAX		1,273.64
147	TOTAL MUNI			531.06	_			TOTAL ST	ATE PA	YMENT	•	
M	UNICIPAL STAT				4	05/	10/202	2.4	NET TA			
	MUNICIPAL NE	T TAX D	UE					TOTAL	NET TA	א סטפ	1	

#### DETACH THE STUBS BELOW AND RETURN WITH YOUR PAYMENT

#### TOWN OF READSBORO **TAX YEAR** 023-2024

1ST	PAYMENT	DUE			
09/10/2023					
(	OWNER NA	ME			
HALVORSEN JOHN II					
1	PARCEL 1	D			
T15X225.					
AMOUNT					
DUE					
TUONA		0.00			
PAID		0.00			
Bal					
Due					

#### TOWN OF READSBORO TAX YEAR 023-2024

2NE	PAYMENT DUE			
12/10/2023				
OWNER NAME				
HALVORSEN JOHN II				
PARCEL ID				
T15X225.				
AMOUNT				
DUE				
TRUOMA	0.00			
PAID	0:00			
Bal				
Due	,			

#### TOWN OF READSBORO **TAX YEAR**023-2024

3RI	PAYMENT DUE				
03/10/2024					
OWNER NAME					
HALVORS	EN JOHN II				
	PARCEL ID				
T15X22	5.				
AMOUNT					
DUE					
AMOUNT	0.00				
PAID	0.00				
Bal					
Due					

4TH	PAYMENT	DUE			
05/10/2024					
C	WNER NAM	C			
HALVORSE	N JOHN II				
	PARCEL II				
T15X225.	,				
TRUOMA					
DUE					
AMOUNT		0.00			
PAID		0.00			
Bal					
Due					











## TOWN OF READSBORO

### PO BOX 187

### READSBORO VT 05350 clerk@readsborovt.org (802) 423-5405

Turn over to the new owner if you have sold this property.

BILL DATE | TAX YEAR PARCEL ID ALPS06A.425 07/18/2023 2023-2024

TAXES UNPAID AFTER THE DUE DATE ARE DELINQUENT. MAXIMUM INTEREST AS ALLOWED BY LAW WILL BE CHARGED IN ADDITION TO A COLLECTORS FEE OF 8%. YOUR COOPERATION IS GREATLY APPRECIATED.

Description: LAND

Location: OLD TOWN ROAD

TAX BILL

HAND JOSEPH JR

HAND BRIAN HAND BARBARA 2873 SUMMERTREES BLVD JOHNS ISLAND S C 29455

SPAN # 513-161-10341 SCL CODE: 161 TOTAL PARCEL ACRES 1.30

FOR INCOME TAX PURPOSES

ASSESSED VAI	LUE		NONHOMESTEAD			
REAL	8,800		8,800			
TOTAL TAXABLE VALUE	8,800		8,800			
GRAND LIST VALUES	88.00		88.00			
MUNICIPAL TA	XES	E	DUCATION TAXES			

$\geq$	VENUTATION IN	VEC							DUCAMITA	AT MASSE		$\longrightarrow$
<b>/</b>	MUNICIPAL TA				EDUCATION TAXES					`		
TAX RATE NAME	TAX RATE	x GRAND	LIST =	TAXES	TAX	RATE	NAME	TA	X RATE	x GRA	ND LIST =	TAXES
Municipal	1.0189	x8	38.00=	89.65								
Local Agreement	0.0103	x8	38.00=	0.91	NONH	OMESTE	AD EDU	JCATION	1.4391		x88.00=	126.64
								verse side for e calculation				
						Payme	nts	TOT	AL EDU	CATION	TAX	126.64
					1		10/202	3 EDUCATI	ON STA	TE PAY	MENT	
						,	,	-	TION N	ET TAX	DUE	
					2	12/	10/202	23	Į.	AX SU	MMARY	
									Munici	pal +	- Education	n
				00.56	3	03/	10/202	2.4	TOTA	L TAX		217.20
	TOTAL MUNI			90.56				TOTAL S	ጥ <b>አ</b> ጥም D:	A VMFNT	,	
M	UNICIPAL STAT	E PAYME	NT		4	05/	10/202	24 TOTAL 3	IAIE F	TIMEN I	•	
	MUNICIPAL NE	T TAX D	UE					TOTAL	NET T	AX DUE	ł	

#### DETACH THE STUBS BELOW AND RETURN WITH YOUR PAYMENT

### TOWN OF READSBORO TAX YEAR 023-2024

1ST PAYMENT DUE 09/10/2023 OWNER NAME HAND JOSEPH JR PARCEL ID ALPS06A.425 TUUOMA DUE THUUNA 0.00 PAID Bal Due

### TOWN OF READSBORO **TAX YEAR** 023-2024

2ND PAYMENT DUE 12/10/2023 OWNER NAME HAND JOSEPH JR PARCEL ID ALPS06A.425 AMOUNT DUE THUUMA 0.00 PAID Bal Due

### TOWN OF READSBORO **TAX YEAR**023-2024

3RD PAYMENT DUE 03/10/2024 OWNER NAME HAND JOSEPH JR PARCEL ID ALPS06A.425 AMOUNT DUE AMOUNT 0.00 PAID Bal Due

<b>4</b> TH	I PA	YME	NT	DUE	
05	/10	/202	4		
C	INWC	ER N	AMI	C	
HAND JOS	EPH	JR			
	PAI	RCEL	II	)	
ALPS06A	.425				
AMOUNT					
DUE					
AMOUNT				0.0	Λ
PAID				0.0	U
Bal					
Due					









## TOWN OF READSBORO

### PO BOX 187

### READSBORO VT 05350 clerk@readsborovt.org (802) 423-5405

Turn over to the new owner if you have sold this property.

PARCEL ID BILL DATE TAX YEAR T03X270. 07/18/2023 2023-2024

TAXES UNPAID AFTER THE DUE DATE ARE DELINQUENT. MAXIMUM INTEREST AS ALLOWED BY LAW WILL BE CHARGED IN ADDITION TO A COLLECTORS FEE OF 8%. YOUR COOPERATION IS GREATLY APPRECIATED.

Description: LAND & DWELLING Location: 346 VT ROUTE 8

TAX BILL

HANEKE LORELIE H 346 VT RTE 8 READSBORO VT 05350

TOTAL MUNICIPAL TAX

MUNICIPAL STATE PAYMENT

MUNICIPAL NET TAX DUE

SPAN # 513-161-10614 SCL CODE: 161 TOTAL PARCEL ACRES 23.00

FOR INCOME TAX PURPOSES

EDUCATION NET TAX DUE

TOTAL STATE PAYMENT

TOTAL NET TAX DUE

TOTAL TAX

TAX SUMMARY Municipal + Education

A	SSESSED VA	ALUE				NONHOMESTEAD	
REAL		114,900				114,900	
TOTAL TAXABLE	VALUE	114,900				114,900	
GRAND LIST V	ALUES	1,149.00				1,149.00	
	MUNICIPAL T	AXES			EDUCATIO	N TAXES	$\overline{}$
TAX RATE NAME	TAX RATE	x GRAND LIST =	TAXES	TAX RATE NAME	TAX RATE	x GRAND LIST =	TAXES
Municipal Local Agreement	1.0189 0.0103	x1,149.00= x1,149.00=	1,170.72 11.83	NONHOMESTEAD EDUCATION	1.4391	x1,149.00=	1,653.53
				See reverse side tax rate calculat			
				- u y c c		CATION TAX	1,653.53

DETACH THE STUBS BELOW AND RETURN WITH YOUR PAYMENT

1,182.55

### TOWN OF READSBORO **TAX YEAR** 023-2024

$\overline{}$							
1ST	PAYMENT DUE						
09/1	09/10/2023						
OWNER NAME							
HANEKE LORELIE H							
PARCEL ID							
T03X270.							
AMOUNT							
DUE							
TRUOMA	0.00						
PAID							
Bal							
Due							

### TOWN OF READSBORO TAX YEAR 023-2024

2NE	PAYMENT	DUE				
12/	10/2023					
	OWNER NAM	Œ				
HANEKE	LORELIE H					
PARCEL ID						
T03X270	).					
AMOUNT						
DUE						
AMOUNT		0.00				
PAID						
Bal						
Due						

### TOWN OF READSBORO **TAX YEAR**023-2024

12/10/2023

03/10/2024

05/10/2024

3RI	PAYMENT DUE
03,	/10/2024
	OWNER NAME
HANEKE	LORELIE H
	PARCEL ID
T03X27	0.
AMOUNT	
DUE	
AMOUNT	0.00
PAID	0.00
Bal	
Due	

### TOWN OF READSBORO **TAX YEAR** 2023-2024

2,836.08

<b>4</b> TH	PAYMENT	DUE
05.	/10/2024	
C	WNER NAM	E
HANEKE L	ORELIE H	
	PARCEL I	D
T03X270.		
AMOUNT		
DUE		
AMOUNT		0.00
PAID		0.00
Bal		
Due		











## TOWN OF READSBORO

### PO BOX 187

### READSBORO VT 05350 clerk@readsborovt.org (802) 423-5405

Turn over to the new owner if you have sold this property.

PARCEL ID BILL DATE TAX YEAR T14X390. 07/18/2023 2023-2024

TAXES UNPAID AFTER THE DUE DATE ARE DELINQUENT. MAXIMUM INTEREST AS ALLOWED BY LAW WILL BE CHARGED IN ADDITION TO A COLLECTORS FEE OF 8%. YOUR COOPERATION IS GREATLY APPRECIATED.

Description: LAND & DWELLING Location: 1273 WEST HILL DR

TAX BILL

SPAN # 513-161-10343 SCL CODE: 161 TOTAL PARCEL ACRES 4.50

HANSEN DORIS & WARREN

PATENAUDE-HANSEN GALE & NILSEN JILL

292 PRESTON AVE

STATEN ISLAND NY 10312

FOR INCOME TAX PURPOSES

ASSESSED V	ALUE	NONHOMESTEAD
REAL	176,200	176,200
TOTAL TAXABLE VALUE	176,200	176,200
GRAND LIST VALUES	1,762.00	1,762.00
MUNICIPAL	TAXES	EDUCATION TAXES

	MUNICIPAL T	AVEC						יים	TICATTO	N TAXES	•	
TAX RATE NAME	TAX RATE	x GRAND	T.TCT -	TAXES	TAY	RATE	NAME		RATE		, ND LIST =	TAXES
						MIE	IVAME	1112	· MAIL	A GRAI	1D 1131 -	IANES
Municipal	1.0189		62.00=	1,795.28								
Local Agreement	0.0103	x1,7	62.00=	18.15	NONH	OMESTE	AD EDU	JCATION	1.4391	x1	L,762.00=	2,535.69
						S	ee rev	erse side for	educati	.on		
						ta	x rate	calculation	informat	ion.		
						Payme	nts	TOTA	L EDUC	CATION	TAX	2 <b>,</b> 535.69
					1	09/	10/202	3 EDUCATIO	ON STAT	CE PAYI	MENT	
								EDUCAT	ION NE	TAX	DUE	
					2	12/	10/202	3	11	AX SU	MMADV	
					_	,	,					
					2	00/	10/000		unici	paı +	Educat	ion
	MOMBT MINIT	CIDAI M	NV.	1,813.43	3	03/	10/202	:4	TOTA	L TAX		4,349.12
	TOTAL MUNI			1,013.43				TOTAL ST	TATE PA	AYMENT		
M	UNICIPAL STAT	LE PAYME	INT		4	05/	10/202	4				
	MUNICIPAL NE	TAX D	UE					TOTAL	NET TA	X DUE		

#### DETACH THE STUBS BELOW AND RETURN WITH YOUR PAYMENT

### TOWN OF READSBORO **TAX YEAR** 023-2024

			_				
1ST	PAY	MEN	T	DUE			
09/	09/10/2023						
(	OWNE	R N	ΑM	E			
HANSEN D	ORIS	&	WZ	ARREN			
	PARC	EL	II	)			
T14X390.							
AMOUNT							
DUE							
TOUNA				0.	0.0		
PAID				•			
Bal							
Due							

## TOWN OF READSBORO

**TAX YEAR** 023-2024

2NE	PAYM	EN'	T DUE
12/	10/20	23	
	OWNER	NZ	AME
HANSEN	DORIS	&	WARREN
	PARCE	L	ID
T14X390	).		
AMOUNT			
DUE			
AMOUNT			0.00
PAID			0.00
Bal	·		
Due			

### TOWN OF READSBORO **TAX YEAR**023-2024

ODD DAMMENTE DITE

3RI	PAY	MENT	DUE	
03.	/10/2	024		
	OWNE	R NA	ME	
HANSEN	DORIS	& W	IARREN	
	PARC	EL I	:D	
T14X39	0.			
AMOUNT				
DUE				
AMOUNT			0.00	
PAID			0.00	
Bal				
Due				J

4T	H PAY	ME	T	DUE			
05	05/10/2024						
	OWNE	R N	AM	C			
HANSEN I	OORIS	&	WA	RREN			
	PARC	EL	II	)			
T14X390							
AMOUNT							
DUE							
AMOUNT				0.00			
PAID				0.00			
Bal							
Due							









## TOWN OF READSBORO

### PO BOX 187

### READSBORO VT 05350 clerk@readsborovt.org (802) 423-5405

Turn over to the new owner if you have sold this property.

PARCEL ID	BILL DATE	TAX YEAR
T23X560.	07/18/2023	2023-2024

TAXES UNPAID AFTER THE DUE DATE ARE DELINQUENT. MAXIMUM INTEREST AS ALLOWED BY LAW WILL BE CHARGED IN ADDITION TO A COLLECTORS FEE OF 8%. YOUR COOPERATION IS GREATLY APPRECIATED.

Description: LAND & DWELLING Location: 1386 KING HILL RD

TAX BILL

HANSON DEVIN H 1386 KING HILL RD READSBORO VT 05350 

 SPAN # 513-161-10032
 SCL CODE: 161

 TOTAL PARCEL ACRES
 10.40

FOR INCOME TAX PURPOSES

ASSESSED	VALUE	NONHOMESTEAD
REAL	208,200	208,200
EXEMPTION		
VETERANS	40,000	40,000
TOTAL TAXABLE VALUE	168,200	168,200
GRAND LIST VALUES	1,682.00	1,682.00

	MUNICIPAL T	AXES						EDUCA	TION	TAXES		
TAX RATE NAME	TAX RATE	x GRAND	LIST =	TAXES	TAX	RATE	NAME	TAX RA	TE >	GRANI	LIST =	TAXES
Municipal	1.0189		82.00=	1,713.79								
Local Agreement	0.0103	x1,68	82.00=	17.32	NONHO	OMESTE.	AD EDU	CATION 1.4	391	x1,	,682.00=	2,420.57
								erse side for edu calculation info		-		
						Payme	nts	TOTAL E	DUCA	TION '	TAX	2,420.57
					1	09/1	10/202	EDUCATION S	TATE	PAYM	ENT	
								EDUCATION	NET	TAX	DUE	
					2	12/	10/202	3	ПΑ	K SUM	MARY	
								Mun:	cipa	al +	Educati	.on
	TOTAL MUNI	CTDAT M	7 V	1,731.11	3	03/	10/202	1 <b>T</b>	OTAL	TAX		4,151.68
w	UNICIPAL STA			1, /31.11	4			TOTAL STATE	PAY	MENT		
141	MUNICIPAL NE				4	05/1	10/202	TOTAL NET	ע מידי	DIE		
	MONICIPAL NE	I IAA D	OE.					TOTAL REI	IAA	208		

#### DETACH THE STUBS BELOW AND RETURN WITH YOUR PAYMENT

## TOWN OF READSBORO TAX YEAR 023-2024

1ST PAYMENT DUE

09/10/2023

OWNER NAME

HANSON DEVIN H

PARCEL ID

123X560.

AMOUNT
DUE

AMOUNT
PAID

Bal
Due

## TOWN OF READSBORO TAX YEAR 023-2024

2NI	PAYMENT	DUE
12/	10/2023	
	OWNER NAM	Æ
HANSON	DEVIN H	
	PARCEL I	D
T23X560	ο.	
AMOUNT		
DUE		
TUNOMA		0.00
PAID		
Bal		
Due		

## TOWN OF READSBORO TAX YEAR023-2024

3RI	PAYMENT DUE					
03,	03/10/2024					
	OWNER NAME					
HANSON	DEVIN H					
	PARCEL ID					
T23X56	0.					
AMOUNT						
DUE						
AMOUNT	0.00					
PAID	0.00					
Bal						
Due						

<b>4</b> TH	PAYMENT DUE	١					
05.	05/10/2024						
C	WNER NAME						
HANSON D	EVIN H						
	PARCEL ID						
T23X560.	•						
AMOUNT							
DUE							
AMOUNT	0.00						
PAID	0.00						
Bal							
Due		/					









## TOWN OF READSBORO

### PO BOX 187

### READSBORO VT 05350 clerk@readsborovt.org (802) 423-5405

Turn over to the new owner if you have sold this property.

2024
2

TAXES UNPAID AFTER THE DUE DATE ARE DELINQUENT. MAXIMUM INTEREST AS ALLOWED BY LAW WILL BE CHARGED IN ADDITION TO A COLLECTORS FEE OF 8%. YOUR COOPERATION IS GREATLY APPRECIATED.

Description: LAND & DWELLING Location: 1680 WEST HILL DR

TAX BILL

HANSSEN HAROLD & EVELYN 1680 WEST HILL DR

TOTAL MUNICIPAL TAX

MUNICIPAL STATE PAYMENT

MUNICIPAL NET TAX DUE

READSBORO VT 05350

SPAN # 513-161-10347 SCL CODE: 161 TOTAL PARCEL ACRES 109.00

FOR INCOME TAX PURPOSES

TOTAL TAX

TOTAL STATE PAYMENT

TOTAL NET TAX DUE

(	ASSESSED VAI	LUE						NONHOMESTEAD	
REAL		360,800						360,800	)
TOTAL TAXABLE	VALUE	360,800						360,800	
GRAND LIST V		3,608.00						3,608.00	<u> </u>
TAX RATE NAME	MUNICIPAL TA TAX RATE	XES x GRAND LIST =	TAXES	TAX RATE	NAME		EDUCATION TAX RATE	N TAXES × GRAND LIST =	TAXES
Municipal Local Agreement	1.0189 0.0103	x3,608.00= x3,608.00=	3,676.17 37.16	NONHOMEST	EAD EDUCA	TION	1.4391	x3,608.00=	5,192.27
							for education informat		
				<b>Paym</b> 1 09/	ents /10/2023	EDUCA	TION STAT	ATION TAX E PAYMENT T TAX DUE	5,192.27
			ļ	2 12,	/10/2023			AX SUMMARY pal + Education	on

#### DETACH THE STUBS BELOW AND RETURN WITH YOUR PAYMENT

3,713.33

### TOWN OF READSBORO **TAX YEAR** 023-2024

1ST	PAYMENT DUE
09/	10/2023
	OWNER NAME
HANSSEN	HAROLD & EVELYN
	PARCEL ID
T14X310.	
NUOMA	3
DUE	
TRUDOMA	0.00
PAID	0.00
Bal	
Due	

### TOWN OF READSBORO **TAX YEAR** 023-2024

2NE	PAYMENT DUE
12/	10/2023
	OWNER NAME
HANSSE	N HAROLD & EVELYN
	PARCEL ID
T14X310	).
AMOUNT	
DUE	
TUUOMA	0.00
PAID	0.00
Bal	
Due	

### TOWN OF READSBORO **TAX YEAR**023-2024

03/10/2024

05/10/2024

_						
3RI	PAYMENT DUE					
03,	03/10/2024					
	OWNER NAME					
HANSSEN	HAROLD & EVELYN					
	PARCEL ID					
T14X31	0.					
AMOUNT						
DUE						
AMOUNT	0.00					
PAID	0.00					
Bal						
Due						

### TOWN OF READSBORO **TAX YEAR** 2023-2024

8,905.60

<b>4</b> TH	PAYM	Εì	1T	DUE		
05/10/2024						
C	OWNER NAME					
HANSSEN	HAROLD	&	ΕV	ELYN		
	PARCE	L	II	)		
T14X310.						
THUUMA						
DUE						
TUUOMA	•			0.0	ın	
PAID				0.0		
Bal						
Due						









## TOWN OF READSBORO

### PO BOX 187

### READSBORO VT 05350 clerk@readsborovt.org (802) 423-5405

Turn over to the new owner if you have sold this property.

PARCEL ID BILL DATE TAX YEAR T04X510. 07/18/2023 2023-2024

TAXES UNPAID AFTER THE DUE DATE ARE DELINQUENT. MAXIMUM INTEREST AS ALLOWED BY LAW WILL BE CHARGED IN ADDITION TO A COLLECTORS FEE OF 8%. YOUR COOPERATION IS GREATLY APPRECIATED.

Description: LAND & DWELLING

TAX BILL

Location: 34 TURNER RD

HARDISON LEVIN A 34 TURNER RD READSBORO VT 05350

HOUSESITE TAX INFORMATION SPAN # 513-161-10348 SCL CODE: 161 TOTAL PARCEL ACRES 3.20 HOUSESITE VALUE 178,500 HOUSESITE EDUCATION TAX 2,362.80 HOUSESITE MUNICIPAL TAX 1,837.12 HOUSESITE TOTAL TAX 4,199.92

FOR INCOME TAX PURPOSES

	HOMESTEA	D	
)	181,500		
<u></u>	181,500		
)	1,815.00		
TAXES	TAX RATE NAME	EDUCATION TAXES  TAX RATE x GRAND LIST =	TAXES
		DN 1.3237 x1,815.00=	2,402.52
	Payments	TOTAL EDUCATION TAX	2,402.52
	1 09/10/2023	EDUCATION STATE PAYMENT EDUCATION NET TAX DUE	
	2 12/10/2023	TAX SUMMARY Municipal + Education	on
1 060 00	3 03/10/2024	TOTAL TAX	4,270.52
1,000.00		TOTAL STATE PAYMENT	
	05/10/2024	TOTAL NET TAX DUE	
	TAXES 1,849.31 18.69	181,500  181,500  181,500  1,815.00  TAXES  1,849.31 18.69  See rever tax rate of tax rate	181,500  1,815.00  TAXES TAX RATE NAME TAX RATE x GRAND LIST =  1,849.31 HOMESTEAD EDUCATION 1.3237 x1,815.00=  See reverse side for education tax rate calculation information.  Payments 1 09/10/2023 TOTAL EDUCATION TAX EDUCATION NET TAX DUE 2 12/10/2023 TAX SUMMARY Municipal + Education TOTAL TAX  1,868.00  1,868.00  TOTAL STATE PAYMENT  TOTAL STATE PAYMENT

### TOWN OF READSBORO **TAX YEAR** 023-2024

1ST	PAYMENT	DUE
09/1	10/2023	
(	OWNER NAM	Œ
HARDISON	LEVIN A	
	PARCEL II	)
T04X510.		
AMOUNT		
DUE		
TUUOMA		0.00
PAID		0.00
Bal		
Due		)

## TOWN OF READSBORO

**TAX YEAR** 023-2024

2NE	PAYMENT DUE					
12/	12/10/2023					
	OWNER NAME					
HARDISC	ON LEVIN A					
	PARCEL ID					
T04X510	).					
AMOUNT						
DUE						
TRUOMA	0.00					
PAID	0.00					
Bal						
Due						

### TOWN OF READSBORO **TAX YEAR**023-2024

3RI	PAYMENT DUE				
03/10/2024					
	OWNER NAME				
HARDISO	N LEVIN A				
	PARCEL ID				
T04X51	0.				
AMOUNT					
DUE					
AMOUNT	0.00				
PAID	0.00				
Bal					
Due					
$\overline{}$					

<b>4</b> TH	PAYMENT DUE				
05/10/2024					
C	WNER NAME				
HARDISON	LEVIN A				
	PARCEL ID				
T04X510.	,				
TRUOMA					
DUE					
TUUOMA	0.00				
PAID	0.00				
Bal					
Due					









## TOWN OF READSBORO

### PO BOX 187

### READSBORO VT 05350 clerk@readsborovt.org (802) 423-5405

Turn over to the new owner if you have sold this property.

PARCEL ID	BILL DATE	TAX YEAR
T06X400.	07/18/2023	2023-2024

TAXES UNPAID AFTER THE DUE DATE ARE DELINQUENT. MAXIMUM INTEREST AS ALLOWED BY LAW WILL BE CHARGED IN ADDITION TO A COLLECTORS FEE OF 8%. YOUR COOPERATION IS GREATLY APPRECIATED.

Description: LAND & DWELLING

TAX BILL

Location: 358 CASE LANE

HARDY RICHARD C. P.O. BOX 1114

NORTH EASTHAM MA 02651

 SPAN # 513-161-10557
 SCL CODE: 161

 TOTAL PARCEL ACRES
 5.10

FOR INCOME TAX PURPOSES

ASSESSED VA	LUE	NONHOMESTEAD
REAL	65 <b>,</b> 200	65,200
TOTAL TAXABLE VALUE	65,200	65,200
GRAND LIST VALUES	652.00	652.00
MUNICIPAL T	AXES	EDUCATION TAXES
	CDAND TECH	#347 G #347 D #347 G #3

( GRAND LIST	VALUES	002.00						v	.02.00	
	MUNICIPAL T	AXES				EDU	CATION	TAXES		
TAX RATE NAME	TAX RATE	x GRAND LIST =	TAXES	TAX RATE	NAME	TAX	RATE :	x GRAND LI	IST =	TAXES
Municipal	1.0189	x652.00=	664.31							
Local Agreement	0.0103	x652.00=	6.72	NONHOMESTE	EAD EDUCATI	ION	1.4391	x652	.00=	938.29
				S	ee reverse	side for e	education	n		
				ta	x rate cal	culation in	nformati	on.		
				Payme	ents	TOTAL	EDUCA	TION TAX		938.29
				1 09/	10/2023 I	EDUCATION				
						EDUCATI	ON NET	TAX DUE		
				2 12/	10/2023		TΆ	X SUMMAF	RY	
						Μu	nicip	al + Edu	catio	n
	momat 14771		671.03		10/2024		TOTAL	TAX		
		ICIPAL TAX	6/1.03			TOTAL STA	ль ру	мент		
	MUNICIPAL STA	TE PAYMENT		4 05/	10/2024					
	MUNICIPAL N	ET TAX DUE				TOTAL N	ET TAX	DUE		

#### DETACH THE STUBS BELOW AND RETURN WITH YOUR PAYMENT

## TOWN OF READSBORO TAX YEAR 023-2024

1ST	PAYMENT DUE					
09/1	09/10/2023					
(	OWNER NAME					
HARDY RI	CHARD C.					
1	PARCEL ID					
T06X400.						
AMOUNT						
DUE						
TUOMA	0.00					
PAID	0.00					
Bal						
Due						

## TOWN OF READSBORO TAX YEAR 023-2024

OWNER NAME

HARDY RICHARD C.

PARCEL ID

T06X400.

AMOUNT
DUE

AMOUNT
PAID

Bal
Due

## TOWN OF READSBORO TAX YEAR023-2024

O3/10/2024

OWNER NAME

HARDY RICHARD C.

PARCEL ID

T06X400.

AMOUNT
DUE

AMOUNT
PAID

Bal
Due

<b>4</b> TH	PAYMEN	T DUE		
05/10/2024				
C	WNER NA	ME		
HARDY RI	CHARD C.			
	PARCEL	ID		
T06X400.				
TRUOMA				
DUE				
AMOUNT		0.00		
PAID		0.00		
Bal				
Due				









## TOWN OF READSBORO

### PO BOX 187

### READSBORO VT 05350 clerk@readsborovt.org (802) 423-5405

Turn over to the new owner if you have sold this property.

PARCEL ID	BILL DATE	TAX YEAR
T25X110.	07/18/2023	2023-2024

TAXES UNPAID AFTER THE DUE DATE ARE DELINQUENT. MAXIMUM INTEREST AS ALLOWED BY LAW WILL BE CHARGED IN ADDITION TO A COLLECTORS FEE OF 8%. YOUR COOPERATION IS GREATLY APPRECIATED.

Description: LAND & DWELLING Location: 136 POTTER HILL RD

TAX BILL

HARRISON GLENN & PHYLLIS 136 POTTER HILL RD

READSBORO VT 05350

TOTAL PARCEL ACRES

SPAN # 513-161-10351 SCL CODE: 161

11.00

FOR INCOME TAX PURPOSES

NONHOMESTEAD

	ASSESSED VA	LUE				NONE	IOMESTEAD	
REAL		283 <b>,</b> 000					283,000	
TOTAL TAXABI	E VALUE	283,000					283,000	
GRAND LIST	VALUES	2,830.00					2,830.00	1
TAX RATE NAME	MUNICIPAL T TAX RATE	AXES x GRAND LIST =	TAXES	TAX RATE NAME		CATION TAXE RATE x GRA	S ND LIST =	TAXES
Municipal Local Agreement	1.0189 0.0103	x2,830.00= x2,830.00=	2,883.48 29.15	NONHOMESTEAD EDUCA	TION	1.4391 x	2,830.00=	4,072.65
					se side for e alculation ir			
				Payments	TOTAL	EDUCATION	TAX	4,072.65
				1 09/10/2023		STATE PAYON NET TAX		
				2 12/10/2023	Mu	TAX SU nicipal +		on
	TOTAL MUNI	TE PAYMENT	2,912.63	3 03/10/2024 4 05/10/2024		TOTAL TAX TE PAYMENT	•	6,985.28
	MUNICIPAL NE	ET TAX DUE			TOTAL N	ET TAX DUE		

#### DETACH THE STUBS BELOW AND RETURN WITH YOUR PAYMENT

### TOWN OF READSBORO **TAX YEAR** 023-2024

1ST	PAYMENT DUE
09/1	10/2023
(	WNER NAME
HARRISON	GLENN & PHYLLIS
]	PARCEL ID
T25X110.	
AMOUNT	
DUE	
THUOMA	0.00
PAID	0.00
Bal	
Due	

### TOWN OF READSBORO **TAX YEAR** 023-2024

	$\overline{}$
2NE	PAYMENT DUE
12/	10/2023
	OWNER NAME
HARRISO	ON GLENN & PHYLLIS
	PARCEL ID
T25X110	).
AMOUNT	
DUE	
TUUOMA	0.00
PAID	0.00
Bal	
Due	

#### TOWN OF READSBORO **TAX YEAR**023-2024

3RI	PAYMENT DUE
03,	/10/2024
	OWNER NAME
HARRISO	N GLENN & PHYLLIS
	PARCEL ID
T25X11	0.
AMOUNT	
DUE	
AMOUNT	0.00
PAID	0.00
Bal	_
Due	

<b>4TH</b>	PAYMENT DUE
05	/10/2024
	WNER NAME
HARRISON	GLENN & PHYLLIS
	PARCEL ID
T25X110	•
AMOUNT	
DUE	
AMOUNT	0.00
PAID	0.00
Bal	
Due	









## TOWN OF READSBORO

### PO BOX 187

### READSBORO VT 05350 clerk@readsborovt.org (802) 423-5405

Turn over to the new owner if you have sold this property.

PARCEL ID	BILL DATE	TAX YEAR
ALPS080.072	07/18/2023	2023-2024
ADE 5000.072	07/10/2023	2023-202

TAXES UNPAID AFTER THE DUE DATE ARE DELINQUENT. MAXIMUM INTEREST AS ALLOWED BY LAW WILL BE CHARGED IN ADDITION TO A COLLECTORS FEE OF 8%. YOUR COOPERATION IS GREATLY APPRECIATED.

Description: LAND & DWELLING

TAX BILL

Location: 349 HEARTWELLVILLE VIEW DR

HARTMAN STEPHEN & SUSAN
349 HEARTWELLVILLE VIEW RD A-9
READSBORO VT 05350

HOUSESITE TAX INFORMATION
SPAN #513-161-10354 SCL CODE: 161

TOTAL PARCEL ACRES 2.10

HOUSESITE VALUE 137,500

HOUSESITE EDUCATION TAX 1,820.09 HOUSESITE MUNICIPAL TAX 1,415.15

HOUSESITE TOTAL TAX 3,235.24

FOR INCOME TAX PURPOSES

	ASSESSED VAI	UE		HOMESTEA	AD .	
REAL		137,800		137,800		
TOTAL TAXABLE	VALUE	137,800		137,800		
GRAND LIST	VALUES	1,378.00		1,378.00		
TAX RATE NAME	MUNICIPAL TA TAX RATE	XES k GRAND LIST =	TAXES	TAX RATE NAME	EDUCATION TAXES TAX RATE x GRAND LIST =	TAXES
Municipal 1.0189 Local Agreement 0.0103	x1,378.00= x1,378.00=	1,404.03 14.19	HOMESTEAD EDUCATIO	ON 1.3237 x1,378.00=	1,824.06	
					calculation information.	
				Payments	TOTAL EDUCATION TAX	1,824.06
				1 09/10/2023	EDUCATION STATE PAYMENT EDUCATION NET TAX DUE	
				2 12/10/2023	TAX SUMMARY Municipal + Educati	on
	TOTAL MUNIC	CIPAL TAX	1,418.22	3 03/10/2024	TOTAL TAX	3,242.28
М	UNICIPAL STATI MUNICIPAL NET			4 05/10/2024	TOTAL STATE PAYMENT TOTAL NET TAX DUE	

#### DETACH THE STUBS BELOW AND RETURN WITH YOUR PAYMENT

## TOWN OF READSBORO TAX YEAR 023-2024

1ST PAYMENT DUE
09/10/2023

OWNER NAME
HARTMAN STEPHEN & SUSAN

PARCEL ID
ALPS080.072

AMOUNT
DUE
AMOUNT
PAID
Bal
Due

## TOWN OF READSBORO TAX YEAR 023-2024

2ND PAYMENT DUE

12/10/2023

OWNER NAME

HARTMAN STEPHEN & SUSAN

PARCEL ID

ALPS080.072

AMOUNT
DUE

AMOUNT
PAID

Bal
Due

## TOWN OF READSBORO TAX YEAR023-2024

3RD PAYMENT DUE

03/10/2024

OWNER NAME

HARTMAN STEPHEN & SUSAN

PARCEL ID

ALPS080.072

AMOUNT
DUE

AMOUNT
PAID

Bal
Due

## **TOWN OF READSBORO TAX YEAR** 2023-2024

OS/10/2024

OWNER NAME

HARTMAN STEPHEN & SUSAN

PARCEL ID

ALPS080.072

AMOUNT
DUE

AMOUNT
PAID

Bal
Due









## TOWN OF READSBORO

### PO BOX 187

### READSBORO VT 05350 clerk@readsborovt.org (802) 423-5405

Turn over to the new owner if you have sold this property.

PARCEL ID	BILL DATE	TAX YEAR
T29X320.	07/18/2023	2023-2024

TAXES UNPAID AFTER THE DUE DATE ARE DELINQUENT. MAXIMUM INTEREST AS ALLOWED BY LAW WILL BE CHARGED IN ADDITION TO A COLLECTORS FEE OF 8%. YOUR COOPERATION IS GREATLY APPRECIATED.

Description: LAND & CAMP Location: 831 BAILEY HILL RD

TAX BILL

 SPAN # 513-161-10355
 SCL CODE: 161

 TOTAL PARCEL ACRES
 10.00

HATHAWAY RAYMOND A, LIFE ESTATE HATHAWAY RANDOLPH

831 BAILEY HILL ROAD READSBORO VT 05350

FOR INCOME TAX PURPOSES

ASSESSED V	ALUE	NONHOMESTEAD
REAL	104,900	104,900
TOTAL TAXABLE VALUE	104,900	104,900
GRAND LIST VALUES	1,049.00	1,049.00
MUNICIPAL	TAXES	EDUCATION TAXES

$\succeq$	MUNICIPAL TZ	AYES						F.T	UCATIO	υ πννέ	ς		= <
TAX RATE NAME	TAX RATE	x GRAND	LIST =	TAXES	TAX	RATE	NAME		RATE		ND LIST	r = TAX	XES
Municipal Local Agreement	1.0189 0.0103		19.00= 19.00=	1,068.82 10.80		OMESTE	AD EDU	JCATION	1.4391	х	1,049.00	)= 1,509	9.62
								verse side for e calculation i					
						Payme	nts	TOTA	L EDUC	ATION	TAX	1,509	9.62
					1	09/	10/202	EDUCATIO EDUCAT					
					2	12/	10/202	23	Ų	AX SU	MMARY		
					3	03/	10/202				Educ		
	TOTAL MUNI	CIPAL T	AX	1,079.62	J	037	10/202			L TAX		2,589	. 24
Μ	UNICIPAL STAT				4	05/	10/202						
	MUNICIPAL NE	T TAX D	UE					TOTAL	NET TA	X DUE			

#### DETACH THE STUBS BELOW AND RETURN WITH YOUR PAYMENT

## TOWN OF READSBORO TAX YEAR 023-2024

## TOWN OF READSBORO TAX YEAR 023-2024

2NE	) ]	PAYMENT	DU	IE
12/	1	0/2023		
	O	WNER NAM	Œ	
HATHAWA	ΑY	RAYMOND	A,	LIFE
	P	ARCEL I	D	
T29X320	ο.			
AMOUNT				
DUE				
TUUOMA			0	.00
PAID			U	• • • •
Bal		•		
Due				

## TOWN OF READSBORO TAX YEAR023-2024

3RI	PAYMENT DUE
03,	/10/2024
	OWNER NAME
HATHAWA	Y RAYMOND A, LIFE
	PARCEL ID
T29X32	0.
AMOUNT	
DUE	
AMOUNT	0.00
PAID	0.00
Bal	
Due	

# TOWN OF READSBORO TAX YEAR 2023-2024

4TH	PAYMEN	T DUE								
05/10/2024										
C	OWNER NAME									
HATHAWAY	RAYMOND	A, LIFE								
	PARCEL	ID								
T29X320.										
TRUDOMA										
DUE										
AMOUNT		0.00								
PAID		0.00								
Bal	·									
Due										









L23007373

## TOWN OF READSBORO

### PO BOX 187

### READSBORO VT 05350 clerk@readsborovt.org (802) 423-5405

Turn over to the new owner if you have sold this property.

PARCEL ID	BILL DATE	TAX YEAR
T06X500.	07/18/2023	2023-2024

TAXES UNPAID AFTER THE DUE DATE ARE DELINQUENT. MAXIMUM INTEREST AS ALLOWED BY LAW WILL BE CHARGED IN ADDITION TO A COLLECTORS FEE OF 8%. YOUR COOPERATION IS GREATLY APPRECIATED.

Description: LAND & DWELLING

TAX BILL

Location: 504 CASE LANE

HAUGH NANCY B PO BOX 202

READSBORO VT 05350

SPAN # 513-161-10356 SCL CODE: 161 TOTAL PARCEL ACRES 36.70

FOR INCOME TAX PURPOSES

ASSESSED V	ALUE	NONHOMESTEAD
REAL	185,100	185,100
EXEMPTION		
LAND USE	_ 47,100	47,100
TOTAL TAXABLE VALUE	138,000	138,000
GRAND LIST VALUES	1,380.00	1,380.00

MUNICIPAL TAXES								का	UCATIO	T TO TO		
						D3.000	ATA 14TE					
TAX RATE NAME	TAX RATE	X GRAND	LIST =	TAXES	TAX	RATE	NAME	TAX	RATE	X GRA	ND LIST	! = TAXES
Municipal	1.0189	x1,38	80.00=	1,406.07								
Local Agreement	0.0103	x1,38	80.00=	14.21	NONH	OMESTE	AD EDU	JCATION	1.4391	×	1,380.00	1,985.9
						S	ee rev	erse side for	educati	on		
						ta	x rate	calculation :	informat	ion.		
												4 005 0
						Payme	nts	TOTA	L EDUC	ATION	TAX	1,985.9
					1	09/	10/202	EDUCATIO	N STAT	E PAY	MENT	
								EDUCAT	ION NE	XAT T	DUE	
					2	12/	10/202	.3	<u> </u>	AX SU	MMARY	
								M	unici	pal +	- Educa	ation
					3	03/	10/202			L TAX		3,406.2
	TOTAL MUNI	CIPAL T	AX	1,420.28								3,400.2
M	UNICIPAL STAT	TE PAYME	NT		4	05/	10/202	TOTAL ST	ATE PA	YMENT		
	MUNICIPAL NE	ים אבי ידי	UE.			557	10,202	TOTAL	NET TA	X DUE	:	
	MONICIPAL NE	II IM D	-								-	

#### DETACH THE STUBS BELOW AND RETURN WITH YOUR PAYMENT

### TOWN OF READSBORO **TAX YEAR** 023-2024

1ST	PAYMENT DUE							
09/1	10/2023							
OWNER NAME								
HAUGH NA	NCY B							
1	PARCEL ID							
T06X500.								
AMOUNT								
DUE								
TUNOMA	0.00							
PAID	0.00							
Bal								
Due								

### TOWN OF READSBORO TAX YEAR 023-2024

2NE	PAYMENT DUE									
12/	10/2023									
	OWNER NAME									
HAUGH 1	NANCY B									
	PARCEL ID									
T06X500.										
AMOUNT										
DUE										
TUUOMA	0.00									
PAID	0.00									
Bal										
Due	,									

#### TOWN OF READSBORO **TAX YEAR**023-2024

301	PAYMENT DUE							
) SRI	PAIMENT DUE							
03/10/2024								
	OWNER NAME							
HAUGH N	ANCY B							
	PARCEL ID							
T06X50	0.							
AMOUNT								
DUE								
AMOUNT	0.00							
PAID	0.00							
Bal								
Due								

<b>4</b> TH	PAYMEN	T DUE					
05/10/2024							
C	WNER N	AME					
HAUGH NA	NCY B						
	PARCEL	ID					
T06X500.							
AMOUNT							
DUE							
AMOUNT		0.00					
PAID		0.00					
Bal							
Due							











## TOWN OF READSBORO

### PO BOX 187

### READSBORO VT 05350 clerk@readsborovt.org (802) 423-5405

Turn over to the new owner if you have sold this property.

PARCEL ID BILL DATE TAX YEAR VSCL202. 07/18/2023 2023-2024

TAXES UNPAID AFTER THE DUE DATE ARE DELINQUENT. MAXIMUM INTEREST AS ALLOWED BY LAW WILL BE CHARGED IN ADDITION TO A COLLECTORS FEE OF 8%. YOUR COOPERATION IS GREATLY APPRECIATED.

Description: LAND & DWELLING

TAX BILL

Location: 98 SCHOOL ST

HAVRELUK MARY HAVRELUK MARGARET BOX 241

READSBORO VT 05350

SPAN # 513-161-10357 SCL CODE: 161 TOTAL PARCEL ACRES 0.61

FOR INCOME TAX PURPOSES

ASSESSED	NONHOMESTEAD	
REAL	181,800	181,800
TOTAL TAXABLE VALUE	181,800	181,800
GRAND LIST VALUES	1,818.00	1,818.00

MUNICIPAL TAXES								EI	DUCATIO	N TAXE	S	$\overline{}$
TAX RATE NAME	TAX RATE	x GRAND	LIST =	TAXES	TAX	RATE	NAME	TAX	RATE	x GRA	ND LIST =	TAXES
Municipal Local Agreement	1.0189 0.0103		18.00= 18.00=	1,852.35 18.73		OMESTE	AD EDU	JCATION	1.4391	х	:1,818.00=	2,616.28
								erse side for calculation				
						Payme	nts	TOTA	L EDUC	CATION	TAX	2,616.28
					1		10/202	3 EDUCATION EDUCAT				
					2	12/	10/202	_			MMARY	
	TOTAL MUNI	гстрат. т	ΔΥ	1,871.08	3	03/	10/202			pal + L TAX	Educat	10n 4,487.36
М	UNICIPAL STAT			2,371.00	4	05/	10/202					
	MUNICIPAL NE	ET TAX D	UE					TOTAL	NET TA	AX DUE		

#### DETACH THE STUBS BELOW AND RETURN WITH YOUR PAYMENT

### TOWN OF READSBORO TAX YEAR 023-2024

1ST PAYMENT DUE 09/10/2023 OWNER NAME HAVRELUK MARY PARCEL ID VSCL202. TUUOMA DUE THUUNA 0.00 PAID Bal

## TOWN OF READSBORO

TAX YEAR 023-2024

2NE	PAYMENT DUE
12/	10/2023
	OWNER NAME
HAVRELU	JK MARY
	PARCEL ID
VSCL202	2.
AMOUNT	
DUE	
AMOUNT	0.00
PAID	0.00
Bal	
Due	

### TOWN OF READSBORO TAX YEAR023-2024

3RD PAYMENT DUE 03/10/2024 OWNER NAME HAVRELUK MARY PARCEL ID VSCL202.

AMOUNT	
DUE	
TUOUNT	0.00
PAID	0.00
Bal	

Due

### TOWN OF READSBORO **TAX YEAR** 2023-2024

<b>4</b> TH	PAYMENT	DUE				
05/10/2024						
C	WNER NAM	E				
HAVRELUK	MARY					
	PARCEL I	D				
VSCL202.	,					
AMOUNT						
DUE						
AMOUNT		0.00				
PAID		0.00				
Bal		•				
Due						



Due





## TOWN OF READSBORO

### PO BOX 187

### READSBORO VT 05350 clerk@readsborovt.org (802) 423-5405

Turn over to the new owner if you have sold this property.

PARCEL ID	BILL DATE	TAX YEAR
DH0X008.	07/18/2023	2023-2024

TAXES UNPAID AFTER THE DUE DATE ARE DELINQUENT. MAXIMUM INTEREST AS ALLOWED BY LAW WILL BE CHARGED IN ADDITION TO A COLLECTORS FEE OF 8%. YOUR COOPERATION IS GREATLY APPRECIATED.

Description: LAND

Location: RUE MADELINE

TAX BILL

HAYES JESSE 9 LEGION DRIVE SMITHTOWN NY 11787

SPAN # 513-161-10687 SCL CODE: 161 TOTAL PARCEL ACRES 1.10

FOR INCOME TAX PURPOSES

ASSESSED VALUE		NONHOMESTEAD
REAL	12,200	12,200
TOTAL TAXABLE VALUE	12,200	12,200
GRAND LIST VALUES	122.00	122.00
MINITOTRAT TO	N V T C	Philoapton paved

MUNICIPAL TAXES					EDUCATION TAXES							
TAX RATE NAME	TAX RATE	x GRAND	LIST =	TAXES	TAX	RATE	NAME	T?	X RATE	x GRZ	AND LIST =	TAXES
Municipal Local Agreement	1.0189 0.0103		22.00= 22.00=	124.29 1.26		OMESTE	AD EDU	CATION	1.4391	-	x122.00=	175.5
								erse side fo calculation				
						Payme	nts	TOI	AL EDU	CATION	TAX	175.5
					1	09/	10/202	3 EDUCATI	ON STA	TE PA	YMENT	
								EDUCA	TION N	ET TAX	K DUE	
					2	12/	10/202	3	į	'AX S	JMMARY	
									Munici	pal -	+ Educat	ion
				105 55	3	03/	10/202	4	TOT	AL TAX	ζ	301.1
	TOTAL MUNI			125.55	_			TOTAL S	TATE P	AYMEN'	r	
MC	UNICIPAL STAT				4	05/	10/202	4	NET T			
	MUNICIPAL NE	T TAX D	UE					TOTAL	NET T	AX DUI	<u>.</u>	

#### DETACH THE STUBS BELOW AND RETURN WITH YOUR PAYMENT

### TOWN OF READSBORO **TAX YEAR** 023-2024

1ST	PAYMENT	DUE
09/	10/2023	
(	OWNER NAM	Œ
HAYES JE	SSE	
;	PARCEL II	)
рнохоов.		
AMOUNT		
DUE		
TUNOMA		0.00
PAID		0.00
Bal		
Due		)

### TOWN OF READSBORO TAX YEAR 023-2024

$\overline{}$	
2NE	PAYMENT DUE
12/	10/2023
	OWNER NAME
HAYES (	JESSE
	PARCEL ID
DH0X008	3.
AMOUNT	
DUE	
TRUOMA	0.00
PAID	0.00
Bal	
Due	

#### TOWN OF READSBORO **TAX YEAR**023-2024

3RI	PAYMENT DUE
03,	/10/2024
	OWNER NAME
HAYES J	ESSE
	PARCEL ID
DH0X00	8.
AMOUNT	
DUE	
AMOUNT	0.00
PAID	0.00
Bal	
Due	

<b>4</b> TH	PAYMENT	DUE					
05/10/2024							
(	WNER NAM	C					
HAYES JE	SSE						
	PARCEL II	)					
DH0X008							
AMOUNT							
DUE							
AMOUNT		0.00					
PAID		0.00					
Bal							
Due							











## TOWN OF READSBORO

### PO BOX 187

### READSBORO VT 05350 clerk@readsborovt.org (802) 423-5405

Turn over to the new owner if you have sold this property.

 PARCEL ID
 BILL DATE
 TAX YEAR

 VMAN146.
 07/18/2023
 2023-2024

TAXES UNPAID AFTER THE DUE DATE ARE DELINQUENT. MAXIMUM INTEREST AS ALLOWED BY LAW WILL BE CHARGED IN ADDITION TO A COLLECTORS FEE OF 8%. YOUR COOPERATION IS GREATLY APPRECIATED.

Description: LAND & DWELLING

TAX BILL

Location: 7056 MAIN ST

HAZELL COLT J LILLIE BRITTANY L PO BOX 54

READSBORO VT 05350

HOUSESITE TAX INFORMATION

SPAN # 513-161-10046 SCL CODE: 161

TOTAL PARCEL ACRES 0.04 HOUSESITE VALUE 61,400

HOUSESITE EDUCATION TAX 812.75

HOUSESITE MUNICIPAL TAX 631.93 HOUSESITE TOTAL TAX 1,444.68

FOR INCOME TAX PURPOSES

ASSESSED VALUE				HOMESTEA	AD
REAL		61,400		61,400	
TOTAL TAXABLE	VALUE	61,400		61,400	
GRAND LIST	VALUES	614.00		614.00	
TAX RATE NAME	MUNICIPAL TAXE TAX RATE x	S GRAND LIST =	TAXES	TAX RATE NAME	EDUCATION TAXES  TAX RATE ** GRAND LIST = TAXES
Municipal Local Agreement	1.0189 0.0103	x614.00= x614.00=	625.61 6.32	HOMESTEAD EDUCATION	ON 1.3237 x614.00= 812.75
					rse side for education calculation information.
				Payments	TOTAL EDUCATION TAX 812.75
				1 09/10/2023	EDUCATION STATE PAYMENT EDUCATION NET TAX DUE
				2 12/10/2023	TAX SUMMARY Municipal + Education
	TOTAL MUNICI		631.93	3 03/10/2024	TOTAL TAX 1,444.68
MU	JNICIPAL STATE MUNICIPAL NET			4 05/10/2024	TOTAL STATE PAYMENT TOTAL NET TAX DUE

#### DETACH THE STUBS BELOW AND RETURN WITH YOUR PAYMENT

TOWN OF READSBORO
TAX YEAR 023-2024

1ST PAYMENT DUE

09/10/2023

OWNER NAME

HAZELL COLT J

PARCEL ID

VMAN146.

AMOUNT
DUE

AMOUNT
PAID

Bal
Due

TOWN OF READSBORO

**TAX YEAR** 023-2024

2ND PAYMENT DUE

12/10/2023

OWNER NAME

HAZELL COLT J

PARCEL ID

VMAN146.

AMOUNT
DUE

AMOUNT
PAID

Bal
Due

TOWN OF READSBORO
TAX YEAR023-2024

3RD PAYMENT DUE

03/10/2024

OWNER NAME

HAZELL COLT J

PARCEL ID

VMAN146.

AMOUNT
DUE

AMOUNT
PAID

Bal
Due

<b>4</b> TH	PA	YME	T	DUE	
05.	/10,	/202	4		
C	WNE	R N	AMI	C	
HAZELL C	OLT	J			
	PAR	CEL	II		
VMAN146.					
AMOUNT					
DUE					
AMOUNT				0.0	Λ
PAID				0.0	0
Bal					
Due					
					_











## TOWN OF READSBORO

### PO BOX 187

### READSBORO VT 05350 clerk@readsborovt.org (802) 423-5405

Turn over to the new owner if you have sold this property.

PARCEL ID BILL DATE TAX YEAR T04X380. 07/18/2023 2023-2024

TAXES UNPAID AFTER THE DUE DATE ARE DELINQUENT. MAXIMUM INTEREST AS ALLOWED BY LAW WILL BE CHARGED IN ADDITION TO A COLLECTORS FEE OF 8%. YOUR COOPERATION IS GREATLY APPRECIATED.

Description: LAND

Location: HOWE POND RD

TAX BILL

HELFRICK DOROTHY 18 SHERMAN AVE

EAST HARTFORD CT 06108

SPAN # 513-161-10359 SCL CODE: 161 TOTAL PARCEL ACRES 12.00

FOR INCOME TAX PURPOSES

			1011 111001111 11111 1 01111 00110
ASSESSED	VALUE		NONHOMESTEAD
REAL	40,100		40,100
	40.100		
TOTAL TAXABLE VALUE	40,100		40,100
GRAND LIST VALUES	401.00		401.00
MUNICIPAL	TAXES		EDUCATION TAXES
דאע סאחה אזאשה אדא סאח	E & CDAND TICH -	TAVES TAV DATE NAME	יייע אור איייע אור די איייע איייע איייע איייע איייע איייע איייע איייע איייע איייע איייע איייע איייע איייע איייע

$\succ$	MUNICIPAL TA	YEC						וס	DUCATIO	<u>፣ ሞአዊ</u> ድ	2	===
TAX RATE NAME		x GRAND I	LIST =	TAXES	TAX	RATE	NAME		RATE		ND LIST =	TAXES
Municipal Local Agreement	1.0189 0.0103		1.00= 1.00=	408.55 4.13	NONH	OMESTE	AD EDU	UCATION	1.4391		x401.00=	577.08
								verse side for e calculation				
					1	Payme	nts 10/202	EDUCATIO	L EDUC ON STAT	E PAY	MENT	577.08
					2	12/	10/202	23	לָּוו	AX SU	MMARY Education	
N.T.	TOTAL MUNIC			412.68	3		10/202	TOTAL ST		L TAX		989.76
M	UNICIPAL STATI MUNICIPAL NET				4	05/	10/202	24	NET TA			

#### DETACH THE STUBS BELOW AND RETURN WITH YOUR PAYMENT

### TOWN OF READSBORO **TAX YEAR** 023-2024

1ST	PAYMENT	DUE
09/1	0/2023	
C	WNER NAM	Œ
HELFRICK	DOROTHY	
1	PARCEL II	)
T04X380.		
TRUOMA		
DUE		
TRUOMA		0.00
PAID		0.00
Bal		
Due		

## TOWN OF READSBORO

TAX YEAR 023-2024

2NI	PAYMENT DUE
12/	10/2023
	OWNER NAME
HELFRIC	CK DOROTHY
	PARCEL ID
T04X380	).
AMOUNT	
DUE	
AMOUNT	0.00
PAID	
Bal	_
Due	

### TOWN OF READSBORO **TAX YEAR**023-2024

3RI	PAYMENT DUE
03.	/10/2024
	OWNER NAME
HELFRIC	K DOROTHY
	PARCEL ID
T04X38	0.
AMOUNT	
DUE	
AMOUNT	0.00
PAID	0.00
Bal	
Due	

<b>4</b> TH	PAYMENT DUE
05,	/10/2024
C	WNER NAME
HELFRICK	DOROTHY
	PARCEL ID
T04X380.	,
AMOUNT	
DUE	
AMOUNT	0.00
PAID	0.00
Bal	
Due	









## TOWN OF READSBORO

### PO BOX 187

### READSBORO VT 05350 clerk@readsborovt.org (802) 423-5405

Turn over to the new owner if you have sold this property.

PARCEL ID BILL DATE TAX YEAR ALPS020.167 07/18/2023 2023-2024

TAXES UNPAID AFTER THE DUE DATE ARE DELINQUENT. MAXIMUM INTEREST AS ALLOWED BY LAW WILL BE CHARGED IN ADDITION TO A COLLECTORS FEE OF 8%. YOUR COOPERATION IS GREATLY APPRECIATED.

Description: LAND Location: OBERDORF RD

TAX BILL

SPAN # 513-161-10525 SCL CODE: 161 TOTAL PARCEL ACRES 2.40

HEMMERICH FAMILY REVOCABLE TRUST OF 5 MEMORY LANE MILFORD NH 03055

FOR INCOME TAX PURPOSES

		_	
ASSESSED	VALUE		NONHOMESTEAD
REAL	14,400		14,400
TOTAL TAXABLE VALUE	14,400		14,400
GRAND LIST VALUES	144.00		144.00
MUNICIPA	L TAXES		EDUCATION TAXES
TAX RATE NAME TAX RA	TE x GRAND LIST =	TAXES TAX RATE NAME	TAX RATE $x$ GRAND LIST = TAXES

$\succ$	MUNICIPAL TAXE	is.			ED	UCATION TAX	ES	$\longrightarrow$
TAX RATE NAME		GRAND LIST =	TAXES	TAX RATE NA			AND LIST =	TAXES
Municipal Local Agreement	1.0189 0.0103	x144.00= x144.00=	146.69 1.48	NONHOMESTEAD	EDUCATION	1.4391	x144.00=	207.23
					reverse side for rate calculation i			
				Payment	s TOTA	L EDUCATION	N TAX	207.23
				1 09/10/	2023	ON STATE PA		
				2 12/10/	/2023	TAX S	UMMARY	
				2		unicipal	+ Education	
	TOTAL MUNICI	PAL TAX	148.17	3 03/10/	/2024	TOTAL TAX	x	355.40
MU	NICIPAL STATE	PAYMENT		4 05/10/	TOTAL ST	ATE PAYMEN	T	
	MUNICIPAL NET	TAX DUE			TOTAL	NET TAX DU	E	

#### DETACH THE STUBS BELOW AND RETURN WITH YOUR PAYMENT

### TOWN OF READSBORO **TAX YEAR** 023-2024

$\overline{}$				
1ST	PAYMENT DUE			
09/	10/2023			
(	OWNER NAME			
HEMMERIC	H FAMILY REVOCABLE			
	PARCEL ID			
ALPS020.167				
AMOUNT				
DUE				
TRUOMA	0.00			
PAID	0.00			
Bal				
Due				

### TOWN OF READSBORO **TAX YEAR** 023-2024

2ND	PAYMENT DUE			
12/	10/2023			
	OWNER NAME			
HEMMER]	ICH FAMILY			
	PARCEL ID			
ALPS020.167				
AMOUNT				
DUE				
AMOUNT	0.00			
PAID				
Bal				
Due				

#### TOWN OF READSBORO **TAX YEAR**023-2024

3RI	) ]	PAYMEN	T	DUE
03,	/1	0/2024		
	O	WNER N	ΑŅ	Œ
HEMMERI	СН	FAMILY	R	EVOCABLE
	P	ARCEL	I	D
ALPS02	0.1	L67		
AMOUNT				
DUE				
AMOUNT				0.00
PAID				0.00
Bal				
Due				
		•		

<b>4</b> TH	PAYMENT DUE					
05	05/10/2024					
	WNER NAME					
HEMMERIC	H FAMILY REVOCABLE					
	PARCEL ID					
ALPS020	.167					
AMOUNT						
DUE						
THUOMA	0.00					
PAID	0.00					
Bal						
Due						









## TOWN OF READSBORO

PO BOX 187

### READSBORO VT 05350 clerk@readsborovt.org (802) 423-5405

Turn over to the new owner if you have sold this property.

 PARCEL ID
 BILL DATE
 TAX YEAR

 ALPS080.024
 07/18/2023
 2023-2024

TAXES UNPAID AFTER THE DUE DATE ARE DELINQUENT. MAXIMUM INTEREST AS ALLOWED BY LAW WILL BE CHARGED IN ADDITION TO A COLLECTORS FEE OF 8%. YOUR COOPERATION IS GREATLY APPRECIATED.

Description: LAND & DWELLING

TAX BILL

Location: 566 HEARTWELLVILLE VIEW DR

HENDRICKS FRANCES
566 HEARTWELLVILLE VIEW RD A45
READSBORO VT 05350

HOUSESITE TAX INFORMATION
SPAN # 513-161-10361 SCL CODE: 161
TOTAL PARCEL ACRES 3.50
HOUSESITE VALUE 110,100
HOUSESITE EDUCATION TAX 1,457.39
HOUSESITE MUNICIPAL TAX 1,133.15
HOUSESITE TOTAL TAX 2,590.54

FOR INCOME TAX PURPOSES

ASSESSED VALUE				HOMES	STEAD			
REAL		113,500		113,500	)			
TOTAL TAXABLE	VALUE	113,500		113,500				
GRAND LIST	VALUES	1,135.00		1,135.00	0			
TAX RATE NAME	MUNICIPAL TA TAX RATE	XES x GRAND LIST =	TAXES	TAX RATE NAI	ME	EDUCATION TAX RATE	TAXES x GRAND LIST =	TAXES
Municipal Local Agreement	1.0189 0.0103	x1,135.00= x1,135.00=	1,156.43 11.69	HOMESTEAD EDU	CATION	1.3237	x1,135.00=	1,502.40
						for education ion informati		
				Payments	ı ı	OTAL EDUCA	TION TAX	1,502.40
				1 09/10/2	2023	ATION STATE JCATION NEI		
				2 12/10/2	2023		X SUMMARY al + Educati	on
	TOTAL MUNI		1,168.12	3 03/10/		TOTAL	TAX	2,670.52
М	UNICIPAL STAT MUNICIPAL NE			4 05/10/2	2024	TAL NET TAX		

#### DETACH THE STUBS BELOW AND RETURN WITH YOUR PAYMENT

## TOWN OF READSBORO TAX YEAR 023-2024

1ST	PAYMENT DUE			
09/2	10/2023			
(	OWNER NAME			
HENDRICK	S FRANCES			
	PARCEL ID			
ALPS080.024				
AMOUNT				
DUE				
THUOMA	0.00			
PAID	0.00			
Bal				
Due				

## TOWN OF READSBORO TAX YEAR 023-2024

$\overline{}$						
2NE	PAYMENT DUE					
12/	12/10/2023					
	OWNER NAME					
HENDRI	CKS FRANCES					
	PARCEL ID					
ALPS080	0.024					
AMOUNT						
DUE						
TUUOMA	0.00					
PAID	0.00					
Bal						
Due						
$\overline{}$						

## TOWN OF READSBORO TAX YEAR023-2024

(3RI	PAYMENT DUE
03.	/10/2024
	OWNER NAME
HENDRIC	KS FRANCES
	PARCEL ID
ALPS08	0.024
AMOUNT	
DUE	
AMOUNT	0.00
PAID	0.00
Bal	
Due	

## TOWN OF READSBORO TAX YEAR 2023-2024

<b>4</b> TH	PAYMENT DUE			
05,	/10/2024			
C	WNER NAME			
HENDRICK	S FRANCES			
	PARCEL ID			
ALPS080.	ALPS080.024			
TRUOMA				
DUE				
TUOMA	0.00			
PAID	0.00			
Bal				
Due				







## TOWN OF READSBORO

### PO BOX 187

### READSBORO VT 05350 clerk@readsborovt.org (802) 423-5405

Turn over to the new owner if you have sold this property.

PARCEL ID	BILL DATE	TAX YEAR
T23X140.	07/18/2023	2023-2024

TAXES UNPAID AFTER THE DUE DATE ARE DELINQUENT. MAXIMUM INTEREST AS ALLOWED BY LAW WILL BE CHARGED IN ADDITION TO A COLLECTORS FEE OF 8%. YOUR COOPERATION IS GREATLY APPRECIATED.

Description: LAND & CAMP Location: 786 KING HILL RD

TAX BILL

SPAN # 513-161-10065 SCL CODE: 161 TOTAL PARCEL ACRES

80.02

HENRY MASON

GRAZIANO DANIEL

53 BRIARWOOD HILL RAOD

EXETER RI 02822

FOR INCOME TAX PURPOSES

		2011 21100112 11111 201120020
ASSESSED VA	LUE	NONHOMESTEAD
REAL	153,900	153,900
EXEMPTION		
LAND USE -	45 <b>,</b> 600	45 <b>,</b> 600
TOTAL TAXABLE VALUE	108,300	108,300
GRAND LIST VALUES	1,083.00	1,083.00

GRAND LIST	VALUES	_,000.00			1,000.	
	MUNICIPAL T	AXES			EDUCATION TAXES	
TAX RATE NAME	TAX RATE	x GRAND LIST =	TAXES	TAX RATE NAME	TAX RATE x GRAND LIST =	TAXES
Municipal Local Agreement	1.0189 0.0103	x1,083.00= x1,083.00=	1,103.46 11.15	5 NONHOMESTEAD EDUCA	ATION 1.4391 x1,083.00=	1,558.55
					se side for education calculation information.	
				Payments	TOTAL EDUCATION TAX	1,558.55
				1 09/10/2023	EDUCATION STATE PAYMENT EDUCATION NET TAX DUE	
				2 12/10/2023	TAX SUMMARY Municipal + Educat	ion
	TOTAL MUNI	ICIPAL TAX	1,114.61	3 03/10/2024	TOTAL TAX	2,673.16
M	MUNICIPAL STAT	TE PAYMENT		4 05/10/2024	TOTAL STATE PAYMENT	
	MUNICIPAL NE	ET TAX DUE		,,	TOTAL NET TAX DUE	

#### DETACH THE STUBS BELOW AND RETURN WITH YOUR PAYMENT

## TOWN OF READSBORO

**TAX YEAR** 023-2024

15T	PAYMENT DUE	_
09/1	10/2023	
(	OWNER NAME	
HENRY M	ASON	
1	PARCEL ID	
T23X140.		
AMOUNT		
DUE		
TUONA	0.00	
PAID	0.00	
Bal		
Due		

## TOWN OF READSBORO

TAX YEAR 023-2024

2NE	PAYMENT DUE
12/	10/2023
	OWNER NAME
HENRY	MASON
	PARCEL ID
T23X140	0.
AMOUNT	
DUE	
TUUOMA	0.00
PAID	0.00
Bal	
Due	)

## TOWN OF READSBORO

**TAX YEAR**023-2024

10/2024				
OWNER NA	ME			
ASON				
PARCEL 1	[D			
T23X140.				
	0.00			
	0.00			
	ASON PARCEL 1			

<b>4</b> TH	PAYN	<b>ÆNT</b>	DUE	_		
05/10/2024						
C	WNER	NAM	E			
HENRY M	ASON					
	PARCE	EL II	)			
T23X140						
AMOUNT						
DUE						
AMOUNT			0.00			
PAID			0.00			
Bal						
Due						









## TOWN OF READSBORO

### PO BOX 187

### READSBORO VT 05350 clerk@readsborovt.org (802) 423-5405

Turn over to the new owner if you have sold this property.

PARCEL ID	BILL DATE	TAX YEAR
T26X250.	07/18/2023	2023-2024

TAXES UNPAID AFTER THE DUE DATE ARE DELINQUENT. MAXIMUM INTEREST AS ALLOWED BY LAW WILL BE CHARGED IN ADDITION TO A COLLECTORS FEE OF 8%. YOUR COOPERATION IS GREATLY APPRECIATED.

Description: LAND & CAMP

TAX BILL

Location: 505 FREEZING HOLE DR

HERA MARK
HERA ANDREA
5 KENT DRIVE
HUDSON MA 01749

 SPAN # 513-161-10123
 SCL CODE: 161

 TOTAL PARCEL ACRES
 6.80

FOR INCOME TAX PURPOSES

ASSESSE	D VALUE	NONHOMESTEAD
REAL	111,800	111,800
TOTAL TAXABLE VALUE	111,800	111,800
GRAND LIST VALUES	1,118.00	1,118.00

	MUNICIPAL T	AVEC						চা	OUCATIO	NT TO VE	,	
TAX RATE NAME	TAX RATE	x GRAND	LIST =	TAXES	TAX	RATE	NAME		RATE		, ND LIST	= TAXES
Municipal Local Agreement	1.0189	x1,1	18.00= 18.00=	1,139.13				JCATION	1.4391		1,118.00=	<u>-</u>
								erse side for calculation				
						Payme	nts	TOTA	L EDUC	CATION	TAX	1,608.91
					1	09/	10/202		N STAT			
					2	12/	10/202	23	17	AX SUI	MMARY	
					3	03/	10/202				Educa	
	TOTAL MUNI	CIPAL T	AX	1,150.65	5	037	10/202			L TAX		2,759.56
M	UNICIPAL STAT MUNICIPAL NE				4	05/	10/202		NET TA			
	MONICIPAL NE	II IAA D	05					10171				_

#### DETACH THE STUBS BELOW AND RETURN WITH YOUR PAYMENT

## TOWN OF READSBORO TAX YEAR 023-2024

1ST	PAYMENT	DUE
09/1	10/2023	
(	OWNER NAM	Œ
HERA MAR	K	
1	PARCEL II	)
T26X250.		
AMOUNT		
DUE		
TRUOMA		0.00
PAID		0.00
Bal		
Due		

## TOWN OF READSBORO TAX YEAR 023-2024

2ND PAYMENT DUE
12/10/2023
OWNER NAME

HERA M	ARK	
	PARCEL	ID
T26X25	0.	
AMOUNT		
DUE		
TRUDOMA		0.00
PAID		0.00
Bal		
Due		

## TOWN OF READSBORO TAX YEAR023-2024

3RI	PAYMENT DUE
03.	/10/2024
	OWNER NAME
HERA MA	RK
	PARCEL ID
T26X25	0.
AMOUNT	
DUE	
AMOUNT	0.00
PAID	0.00
Bal	
Due	

<b>4</b> TH	PAYMENT	DUE
05	/10/2024	
0	WNER NAM	2
HERA MAR	K	
	PARCEL II	)
T26X250	•	
AMOUNT		
DUE		
AMOUNT		0.00
PAID		0.00
Bal		
Due		









## TOWN OF READSBORO

### PO BOX 187

### READSBORO VT 05350 clerk@readsborovt.org (802) 423-5405

Turn over to the new owner if you have sold this property.

BILL DATE	TAX YEAR
07/18/2023	2023-2024
	07/18/2023

TAXES UNPAID AFTER THE DUE DATE ARE DELINQUENT. MAXIMUM INTEREST AS ALLOWED BY LAW WILL BE CHARGED IN ADDITION TO A COLLECTORS FEE OF 8%. YOUR COOPERATION IS GREATLY APPRECIATED.

Description: LAND & DWELLING & WINDMILL

Location: 301 COLLINS DRIVE

TAX BILL

HESPOS MICHAEL R 30 ANDERSON ROAD WHARTON NJ 07885 

 SPAN # 513-161-10364
 SCL CODE: 161

 TOTAL PARCEL ACRES
 140.00

FOR INCOME TAX PURPOSES

ASSESSED V	ALUE	NONHOMESTEAD
REAL	333,700	333,700
EXEMPTION		
LAND USE	99,100	99,100
TOTAL TAXABLE VALUE	234,600	234,600
GRAND LIST VALUES	2,346.00	2,346.00

( GRAND LIST	VALUES	2,3	-0.00									۷,	510.	00	
	MUNICIPAL 1	AXES							ED	UCATIO	N TA	XES			$\overline{}$
TAX RATE NAME	TAX RATE	x GRAND 1	LIST =	TAXES	TAX	RATE	NAME		TAX	RATE	жG	RAND	LIST =	:	TAXES
Municipal	1.0189	x2,34	6.00=	2,390.31											
Local Agreement	0.0103	x2,34	6.00=	24.16	NONH	OMESTE	AD EDU	CATION		1.4391		x2,34	46.00=	3	376.13
								erse side calculat							
						Payme	nts	7	COTA	L EDU	CATI	ON TA	X	3,	376.13
					1	09/	10/2023	, l		N STA' ION N					
					2	12/	10/2023	3		11	AX S	SUMM	ARY		
									M	unici	pal	+ E	ducat	ion	
	TOTAL MUN	TCTDAT TO	· · · · · · · · · · · · · · · · · · ·	2,414.47	3	03/	10/2024	1		TOTA	AL T	AX		5,	790.60
,	MUNICIPAL STA			2, 114.47	1	0.5.7	10/000	TOTA	L ST	ATE P	AYME	NT			
•	MUNICIPAL N					05/	10/2024		ral 1	NET T	AX D	UE			
	MONICIPAL N	EI IAN D	, 11					1 -0.				~_			

#### DETACH THE STUBS BELOW AND RETURN WITH YOUR PAYMENT

## TOWN OF READSBORO TAX YEAR 023-2024

15T	PAYMEN	T DUE
09/2	10/2023	
(	OWNER N	AME
HESPOS	MICHAEL I	R
	PARCEL	ID
T27X800.		
AMOUNT		
DUE		
THUOMA		0.00
PAID		0.00
Bal		
Due		

## TOWN OF READSBORO TAX YEAR 023-2024

2ND	PAYMENT DUE
12/	10/2023
	OWNER NAME
HESPOS	MICHAEL R
	PARCEL ID
T27X800	).
AMOUNT	
DUE	
AMOUNT	0.00
PAID	0.00
Bal	
Due	

## TOWN OF READSBORO TAX YEAR023-2024

PAYMENT DUE
/10/2024
OWNER NAME
MICHAEL R
PARCEL ID
0.
0.00
0.00

## TOWN OF READSBORO TAX YEAR 2023-2024

<b>4</b> TH	PAYMENT	DUE			
05	05/10/2024				
C	WNER NAM	2			
HESPOS	MICHAEL R				
	PARCEL II	)			
T27X800	•				
AMOUNT					
DUE					
AMOUNT		0.00			
PAID		0.00			
Bal					
Due					









53 12300725

## TOWN OF READSBORO

### PO BOX 187

### READSBORO VT 05350 clerk@readsborovt.org (802) 423-5405

Turn over to the new owner if you have sold this property.

PARCEL ID BILL DATE TAX YEAR VBRK411. 07/18/2023 2023-2024

TAXES UNPAID AFTER THE DUE DATE ARE DELINQUENT. MAXIMUM INTEREST AS ALLOWED BY LAW WILL BE CHARGED IN ADDITION TO A COLLECTORS FEE OF 8%. YOUR COOPERATION IS GREATLY APPRECIATED.

Description: LAND & DWELLING Location: 73 BRANCH HILL RD

TAX BILL

HICKS CYNTHIA BOX 463

JACKSONVILLE VT 05342

HOUSESITE TAX INFORMATION

SPAN # 513-161-10815 SCL CODE: 161

TOTAL PARCEL ACRES 10.60 HOUSESITE VALUE 117,800

HOUSESITE EDUCATION TAX 1,559.32

HOUSESITE MUNICIPAL TAX 1,212.40 HOUSESITE TOTAL TAX 2,771.72

FOR INCOME TAX PURPOSES

A	SSESSED VAL	UE		HOMESTEA	AD	
REAL		132,500		132,500		
TOTAL TAXABLE	VALUE	132,500		132,500		
GRAND LIST V	ALUES	1,325.00		1,325.00		
TAX RATE NAME	MUNICIPAL TAX TAX RATE	KES GRAND LIST =	TAXES	TAX RATE NAME	EDUCATION TAXES  TAX RATE x GRAND LIST =	TAXES
Municipal Local Agreement	1.0189	x1,325.00= x1,325.00=	1,350.01 13.65		ON 1.3237 $\times$ 1,325.00= 1	,753.90
				Payments 1 09/10/2023	TOTAL EDUCATION TAX 1, EDUCATION STATE PAYMENT EDUCATION NET TAX DUE	753.90
				2 12/10/2023	TAX SUMMARY Municipal + Education	
	TOTAL MUNIC NICIPAL STATI MUNICIPAL NET	E PAYMENT	1,363.66	3 03/10/2024 4 05/10/2024	TOTAL TAX 3,1  TOTAL STATE PAYMENT  TOTAL NET TAX DUE	17.56

### TOWN OF READSBORO **TAX YEAR** 023-2024

1ST	PAYMENT	DUE
09/1	10/2023	
(	OWNER NAM	Œ
HICKS CY	NTHIA	
1	PARCEL II	)
VBRK411.		
AMOUNT		
DUE		
TUNOMA		0.00
PAID		0.00
Bal		
Due		

### TOWN OF READSBORO

**TAX YEAR** 023-2024

2NI	PAYMENT DUE		
12/	10/2023		
	OWNER NAME		
HICKS (	CYNTHIA		
	PARCEL ID		
VBRK411.			
AMOUNT			
DUE			
AMOUNT	0.00		
PAID			
Bal			
Due			

### TOWN OF READSBORO **TAX YEAR**023-2024

3RI	PAYMENT DUE
03,	/10/2024
	OWNER NAME
HICKS C	YNTHIA
	PARCEL ID
VBRK41	1.
AMOUNT	
DUE	
AMOUNT	0.00
PAID	0.00
Bal	
Due	
	·

## TOWN OF READSBORO

**TAX YEAR** 2023-2024

<b>4</b> TH	PAYMENT	DUE
05.	/10/2024	
C	WNER NAM	Œ
HICKS CY	NTHIA	
	PARCEL I	D
VBRK411.		
AMOUNT		
DUE		
AMOUNT		0.00
PAID		0.00
Bal		
Due		









## TOWN OF READSBORO

### PO BOX 187

### READSBORO VT 05350 clerk@readsborovt.org (802) 423-5405

Turn over to the new owner if you have sold this property.

 PARCEL ID
 BILL DATE
 TAX YEAR

 T01X530.
 07/18/2023
 2023-2024

TAXES UNPAID AFTER THE DUE DATE ARE DELINQUENT. MAXIMUM INTEREST AS ALLOWED BY LAW WILL BE CHARGED IN ADDITION TO A COLLECTORS FEE OF 8%. YOUR COOPERATION IS GREATLY APPRECIATED.

Description: LAND & DWELLING Location: 3986 VT ROUTE 100

TAX BILL

HILL, JONATHAN
BOWLES, JANE
3986 VT. ROUTE 100
READSBORO VT 05350

HOUSESITE TAX INFORMATION
SPAN # 513-161-10527 SCL CODE: 161
TOTAL PARCEL ACRES 44.34
HOUSESITE VALUE 66,900
HOUSESITE EDUCATION TAX 885.56
HOUSESITE MUNICIPAL TAX 688.53
HOUSESITE TOTAL TAX 1,574.09

FOR INCOME TAX PURPOSES

	ASSESSED VA	LUE		HOMESTE	AD
REAL		115,000		115,000	
TOTAL TAXABI	LE VALUE	115,000		115,000	
GRAND LIS	T VALUES	1,150.00		1,150.00	
TAX RATE NAME	MUNICIPAL T TAX RATE	AXES x GRAND LIST =	TAXES	TAX RATE NAME	EDUCATION TAXES  TAX RATE x GRAND LIST = TAXES
Municipal Local Agreement	1.0189	x1,150.00= x1,150.00=	1,171.73 11.85	See reve	erse side for education
				Payments 1 09/10/2023	TOTAL EDUCATION TAX 1,522.26 EDUCATION STATE PAYMENT EDUCATION NET TAX DUE
				2 12/10/2023	Municipal + Education
	TOTAL MUN MUNICIPAL STA MUNICIPAL N		1,183.58	3 03/10/2024 4 05/10/2024	TOTAL TAX 2,705.84

#### DETACH THE STUBS BELOW AND RETURN WITH YOUR PAYMENT

## TOWN OF READSBORO TAX YEAR 023-2024

1ST	PAYMENT	DUE
09/1	10/2023	
(	OWNER NAM	Æ
HILL, JO	NATHAN	
:	PARCEL I	D
T01X530.		
AMOUNT		
DUE		
TRUOMA		0.00
PAID		
Bal		_
Due		

## TOWN OF READSBORO TAX YEAR 023-2024

2ND	PAYMENT DUE		
12/	10/2023		
	OWNER NAME		
HILL, S	JONATHAN		
	PARCEL ID		
T01X530.			
AMOUNT			
DUE			
AMOUNT	0.00		
PAID	0:00		
Bal			
Due			

## TOWN OF READSBORO TAX YEAR023-2024

( 3RI	PAYMENT DUE
03,	/10/2024
	OWNER NAME
HILL, J	ONATHAN
	PARCEL ID
T01X53	0.
AMOUNT	
DUE	
AMOUNT	0.00
PAID	0.00
Bal	
Due	

<b>4</b> TH	PAYMENT	DUE
05,	/10/2024	
C	WNER NAM	<u>c</u>
HILL, JO	NATHAN	
	PARCEL II	)
T01X530.	,	
AMOUNT		
DUE		
TUUOMA		0.00
PAID		0.00
Bal		
Due		









## TOWN OF READSBORO

### PO BOX 187

### READSBORO VT 05350 clerk@readsborovt.org (802) 423-5405

Turn over to the new owner if you have sold this property.

BILL DATE | TAX YEAR PARCEL ID ALPS050.251 07/18/2023 2023-2024

TAXES UNPAID AFTER THE DUE DATE ARE DELINQUENT. MAXIMUM INTEREST AS ALLOWED BY LAW WILL BE CHARGED IN ADDITION TO A COLLECTORS FEE OF 8%. YOUR COOPERATION IS GREATLY APPRECIATED.

Description: LAND

Location: VALLEY VIEW DR

TAX BILL

HOAGLAND GREG GRIMM, TOM

93 MATTENBERG AVE, READSBORO VT 05350 SPAN # 513-161-10752 SCL CODE: 161 TOTAL PARCEL ACRES 2.00

FOR INCOME TAX PURPOSES

		TON TWOOLE TIM TONGODED
ASSESSED '	VALUE	NONHOMESTEAD
REAL	11,200	11,200
TOTAL TAXABLE VALUE	11,200	11,200
GRAND LIST VALUES	112.00	112.00

MUNICIPAL TAXES						EDUCATION TAXES						
TAX RATE NAME	TAX RATE	x GRAND	LIST =	TAXES	TAX	RATE	NAME	TAX	RATE	x GRA	AND LIST =	TAXES
Municipal	1.0189	x1	12.00=	114.11								
Local Agreement	0.0103	x1	12.00=	1.15	NONHO	OMESTE	AD EDU	CATION	1.4391		x112.00=	161.18
						-		erse side for calculation				
						Payme	nts	TOTA	L EDUC	CATION	TAX	161.18
					1	09/	10/202	3 EDUCATIO	N STA	re Pay	MENT	
								EDUCAT	ION NE	ET TA	C DUE	
					2	12/	10/202	3	11	AX SU	JMMARY	
									unici	pal +	- Education	
	TOTAL MUNI	CTDAT TO	יאע	115.26	3	03/	10/202	4	TOTA	L TAX	3	276.44
M	UNICIPAL STA			113.20	4			TOTAL ST	ATE P	AYMENT		
M	MUNICIPAL NE				-1	05/	10/202	4 TOTAL	NET T	אוזם א	7	
	MONICIPAL NE	I IAA D	OE					TOTAL	., 12	21. DOI	•	

#### DETACH THE STUBS BELOW AND RETURN WITH YOUR PAYMENT

### TOWN OF READSBORO TAX YEAR 023-2024

1ST PAYMENT DUE 09/10/2023 OWNER NAME HOAGLAND GREG PARCEL ID ALPS050.251 TUUOMA DUE THUUNA 0.00 PAID

## TOWN OF READSBORO

TAX YEAR 023-2024

2NE	PAYMENT DUE								
12/	10/2023								
	OWNER NAME								
HOAGLA	ND GREG								
	PARCEL ID								
ALPS050	0.251								
AMOUNT									
DUE									
TRUOMA	0.00								
PAID	<b>0.</b> 00								
Bal									
Due									

### TOWN OF READSBORO TAX YEAR023-2024

3RD PAYMENT DUE 03/10/2024 OWNER NAME HOAGLAND GREG PARCEL ID

### ALPS050.251 AMOUNT DUE AMOUNT 0.00 PAID Bal

Due

### TOWN OF READSBORO **TAX YEAR** 2023-2024

<b>4</b> TH	PAYMENT	DUE								
05/10/2024										
OWNER NAME										
HOAGLAND	GREG									
	PARCEL II	)								
ALPS050.	.251									
AMOUNT										
DUE										
AMOUNT		0.00								
PAID		0.00								
Bal										
Due										



Bal

Due





## TOWN OF READSBORO

### PO BOX 187

### READSBORO VT 05350 clerk@readsborovt.org (802) 423-5405

Turn over to the new owner if you have sold this property.

BILL DATE	TAX YEAR
07/18/2023	2023-2024

TAXES UNPAID AFTER THE DUE DATE ARE DELINQUENT. MAXIMUM INTEREST AS ALLOWED BY LAW WILL BE CHARGED IN ADDITION TO A COLLECTORS FEE OF 8%. YOUR COOPERATION IS GREATLY APPRECIATED.

Description: LAND & DWELLING Location: 93 MATTENBERG AVE

TAX BILL

HOAGLAND GREGORY L HOAGLAND SOFIELA 92 THAMES STREET NEW LONDON CT 06320 

 SPAN # 513-161-10029
 SCL CODE: 161

 TOTAL PARCEL ACRES
 1.10

FOR INCOME TAX PURPOSES

ASSESSED V	ALUE	NONHOMESTEAD
REAL	126,600	126,600
TOTAL TAXABLE VALUE	126,600	126,600
GRAND LIST VALUES	1,266.00	1,266.00

	MUNICIPAL T	AXES	•					EI	UCATIO	N TAXE	IS	
TAX RATE NAME	TAX RATE	x GRAND	LIST =	TAXES	TAX :	RATE :	NAME	TAX	RATE	x GRA	AND LIST =	TAXES
Municipal Local Agreement	1.0189 0.0103		66.00= 66.00=	1,289.90 13.04		MESTE <i>A</i>	AD EDUC	CATION	1.4391	2	x1,266.00=	1,821.90
								rse side for calculation				
						Paymer	nts	TOTA	L EDU	CATION	TAX	1,821.90
					1		0/2023	EDUCATIO EDUCAT				
					2	12/1	0/2023		11	'AX SU	JMMARY	
								M	unici	pal 4	Educati	on
	TOTAL MUNI	CTDAT III	13 V	1,302.94	3	03/1	0/2024	_	TOTA	L TAX		3,124.84
M	UNICIPAL STA			1,302.94	4	05/1	0./0004	TOTAL ST	ATE P	AYMEN'I	r	
	MUNICIPAL NE				1	05/1	0/2024	TOTAL	NET T	AX DUE	E	

#### DETACH THE STUBS BELOW AND RETURN WITH YOUR PAYMENT

## TOWN OF READSBORO TAX YEAR 023-2024

1ST PAYMENT DUE

09/10/2023

OWNER NAME

HOAGLAND GREGORY L

PARCEL ID

ALPS010.040

AMOUNT
DUE

AMOUNT
PAID

Bal
Due

## TOWN OF READSBORO

TAX YEAR 023-2024

2NE	PAYMENT DUE									
12/10/2023										
OWNER NAME										
HOAGLAND GREGORY L										
PARCEL ID										
ALPS010.040										
AMOUNT										
DUE										
TUUOMA	0.00									
PAID	0.00									
Bal										
Due										

## TOWN OF READSBORO

**TAX YEAR**023-2024

3RI	D PAYMEN	T DUE
03.	/10/2024	l
	OWNER N	AME
HOAGLAN	ID GREGORY	L
	PARCEL	ID
ALPS01	0.040	
AMOUNT		
DUE		
AMOUNT		0.00
PAID		0.00
Bal		
Due		

# TOWN OF READSBORO TAX YEAR 2023-2024

4TH	PAYMEN	ΙT	DUE	_
05	/10/202	4		
C	WNER NA	MI	2	
HOAGLAND	GREGORY	L		
	PARCEL	II	)	
ALPS010	.040			
AMOUNT				
DUE				
AMOUNT			0.00	
PAID			0.00	
Bal				
Due				J









## TOWN OF READSBORO

### PO BOX 187

### READSBORO VT 05350 clerk@readsborovt.org (802) 423-5405

Turn over to the new owner if you have sold this property.

 PARCEL ID
 BILL DATE
 TAX YEAR

 DH0X015.
 07/18/2023
 2023-2024

TAXES UNPAID AFTER THE DUE DATE ARE DELINQUENT. MAXIMUM INTEREST AS ALLOWED BY LAW WILL BE CHARGED IN ADDITION TO A COLLECTORS FEE OF 8%. YOUR COOPERATION IS GREATLY APPRECIATED.

Description: LAND Location: RUE MADELINE

TAX BILL

HOFFSTATTER EDWARD W JR 2840A NORTH BEACH RD ENGLEWOOD FL 34223-9120 
 SPAN # 513-161-10368
 SCL CODE: 161

 TOTAL PARCEL ACRES
 1.00

FOR INCOME TAX PURPOSES

A	ASSESSED VA	LUE		NONHOMESTEAD							
REAL		12,000				12,000					
TOTAL TAXABLE	VALUE	12,000				12,000					
GRAND LIST V	ALUES	120.00				120.00					
	MUNICIPAL T.	AXES			EDUCATIO	N TAXES					
TAX RATE NAME	TAX RATE	x GRAND LIST =	TAXES	TAX RATE NAME	TAX RATE	x GRAND LIST =	TAXES				
Municipal	1.0189	x120.00=	122.23								
Local Agreement	0.0103	x120.00=	1.24	NONHOMESTEAD EDUCATION	1.4391	x120.00=	172.69				
				See reverse side	e for educati	Lon					

MUNICIPAL TAXES						EDUCATION TAXES						)
TAX RATE NAME	TAX RATE	x GRAND	LIST =	TAXES	TAX	RATE	NAME	TAX F	RATE	x GRA	ND LIST =	TAXES
Municipal	1.0189	x1	20.00=	122.23								
Local Agreement	0.0103	x1	20.00=	1.24	NONH	OMESTE	AD EDUC	ATION 1	.4391		x120.00=	172.69
								rse side for ed calculation in				
						Payme	ents	TOTAL	EDUC	ATION	TAX	172.69
					1	09/	10/2023	EDUCATION	STAT	E PAY	MENT	
								EDUCATIO	ON NE	T TAX	DUE	
					2	12/	10/2023		ıy:	X SU	MMARY	
								Mur	nicip	pal +	Education	
	momat Minit	CIDAL M	3.7	123.47	3	03/	10/2024		TOTA	L TAX		296.16
	TOTAL MUNI UNICIPAL STAT			123.47	4			TOTAL STAT	re pa	YMENT		
M	MUNICIPAL STAT				4	05/	10/2024	TOTAL NE	ም ጥል∙	אוות א		
	MUNICIPAL NE	T TAX D	OE					TOTAL NE	i ia	A DUE		

#### DETACH THE STUBS BELOW AND RETURN WITH YOUR PAYMENT

## TOWN OF READSBORO TAX YEAR 023-2024

		$\overline{}$
1ST	PAYMENT DU	E `
09/1	10/2023	
(	OWNER NAME	
HOFFSTAT	TER EDWARD W 3	R
	PARCEL ID	
DH0X015.	_	
AMOUNT		
DUE		
TOUOMA	0	.00
PAID	0	
Bal		
Due		,

## TOWN OF READSBORO TAX YEAR 023-2024

2ND PAYMENT DUE

12/10/2023

OWNER NAME

HOFFSTATTER EDWARD W JR

PARCEL ID

DH0X015.

AMOUNT	_
DUE	
TUNOMA	0.00
PAID	0.00
Bal	_
Duio	


## TOWN OF READSBORO TAX YEAR023-2024

3RI	D PAYMENT DUE
03.	/10/2024
	OWNER NAME
HOFFSTA	ATTER EDWARD W JR
	PARCEL ID
DH0X01	5.
AMOUNT	
DUE	
AMOUNT	0.00
PAID	0.00
Bal	
Due	

<b>4</b> TH	PAYMENT DUE
05.	/10/2024
C	WNER NAME
HOFFSTAT	TER EDWARD W JR
	PARCEL ID
DH0X015.	•
TRUOMA	
DUE	
AMOUNT	0.00
PAID	0.00
Bal	
Due	)









102000644

## TOWN OF READSBORO

### PO BOX 187

### READSBORO VT 05350 clerk@readsborovt.org (802) 423-5405

Turn over to the new owner if you have sold this property.

 PARCEL ID
 BILL DATE
 TAX YEAR

 VTNL022.
 07/18/2023
 2023-2024

TAXES UNPAID AFTER THE DUE DATE ARE DELINQUENT. MAXIMUM INTEREST AS ALLOWED BY LAW WILL BE CHARGED IN ADDITION TO A COLLECTORS FEE OF 8%. YOUR COOPERATION IS GREATLY APPRECIATED.

Description: LAND & DWELLING

TAX BILL

Location: 122 TUNNEL ST

HOLLAND MITCHELL H
HOLLAND AMBER

BOX 262

READSBORO VT 05350

HOUSESITE TAX INFORMATION

SPAN # 513-161-10369 SCL CODE: 161

TOTAL PARCEL ACRES 13.20 HOUSESITE VALUE 94,900

HOUSESITE EDUCATION TAX 1,256.19

HOUSESITE MUNICIPAL TAX 976.71
HOUSESITE TOTAL TAX 2,232.90

FOR INCOME TAX PURPOSES

	ASSESSED VA	LUE		HOMESTEA	D	
REAL		114,400		114,400		
TOTAL TAXABLI	E VALUE	114,400		114,400		
GRAND LIST	VALUES	1,144.00		1,144.00		
	MUNICIPAL TA			TAX RATE NAME	EDUCATION TAXES	
Municipal Local Agreement	1.0189 0.0103	x1,144.00= x1,144.00= x1,144.00=	1,165.59 11.78	HOMESTEAD EDUCATION	TAX RATE x GRAND LIST =  0N 1.3237 x1,144.00=  se side for education alculation information.	1,514.31
				Payments	TOTAL EDUCATION TAX	1,514.31
				1 09/10/2023	EDUCATION STATE PAYMENT EDUCATION NET TAX DUE	
				2 12/10/2023	TAX SUMMARY Municipal + Education	
1	TOTAL MUNI MUNICIPAL STAT MUNICIPAL NE	E PAYMENT	1,177.37	3 03/10/2024 4 05/10/2024	TOTAL TAX 2 TOTAL STATE PAYMENT TOTAL NET TAX DUE	2,691.68

#### DETACH THE STUBS BELOW AND RETURN WITH YOUR PAYMENT

TOWN OF READSBORO
TAX YEAR 023-2024

1ST PAYMENT DUE

09/10/2023

OWNER NAME

HOLLAND MITCHELL H

PARCEL ID

VTNL022.

AMOUNT
DUE

AMOUNT
PAID

Bal
Due

TOWN OF READSBORO

**TAX YEAR** 023-2024

2NE	PAYMENT DUE
12/	10/2023
	OWNER NAME
HOLLANI	MITCHELL H
	PARCEL ID
VTNL022	2.
AMOUNT	
DUE	
TRUOMA	0.00
PAID	<b>0.00</b>
Bal	
Due	

TOWN OF READSBORO
TAX YEAR023-2024

3RI	PAYMENT DUE
03.	/10/2024
	OWNER NAME
HOLLAND	MITCHELL H
	PARCEL ID
VTNL02	2.
AMOUNT	
DUE	
AMOUNT	0.00
PAID	0.00
Bal	
Due	
_	

**TOWN OF READSBORO TAX YEAR** 2023-2024

O5/10/2024

OWNER NAME

HOLLAND MITCHELL H

PARCEL ID

VINL022.

AMOUNT
DUE

AMOUNT
PAID

Bal
Due









## TOWN OF READSBORO

### PO BOX 187

### READSBORO VT 05350 clerk@readsborovt.org (802) 423-5405

Turn over to the new owner if you have sold this property.

PARCEL ID BILL DATE TAX YEAR DH0XLOT.G 07/18/2023 2023-2024

TAXES UNPAID AFTER THE DUE DATE ARE DELINQUENT. MAXIMUM INTEREST AS ALLOWED BY LAW WILL BE CHARGED IN ADDITION TO A COLLECTORS FEE OF 8%. YOUR COOPERATION IS GREATLY APPRECIATED.

Description: LAND & CAMP Location: 1056 RUE MADELINE

TAX BILL

SPAN # 513-161-10855 SCL CODE: 161 TOTAL PARCEL ACRES 10.20

HOLLAND MITCHELL HOLLAND ELWIN PETERS TIMOTHY

PO BOX 262

READSBORO VT 05350

FOR INCOME TAX PURPOSES

ASSESSED VA	ALUE	NONHOMESTEAD
REAL	75,700	75,700
TOTAL TAXABLE VALUE	75,700	75,700
GRAND LIST VALUES	757.00	757.00
(#11777517 #	13 17 8 7	HATTAS MEANS

$\succeq$	MUNICIPAL T	AYES						E	UCATION	ι πανε	2	
TAX RATE NAME	TAX RATE	x GRAND	LIST =	TAXES	TAX	RATE	NAME		RATE		ND LIST	= TAXES
Municipal Local Agreement	1.0189 0.0103		57.00= 57.00=	771.28 7.80		OMESTE	AD EDU	JCATION	1.4391		x757.00=	1,089.40
								erse side for calculation				
						Payme	nts		L EDUC			1,089.40
					1	09/	10/202		N STAT			
					2	12/	10/202				MMARY	
					3	03/	10/202			oal + L TAX	Educa	tion 1,868.48
	TOTAL MUNI			779.08				TOTAL ST				1,000.40
M	UNICIPAL STAT MUNICIPAL NE				4	05/	10/202	4	NET TA			

#### DETACH THE STUBS BELOW AND RETURN WITH YOUR PAYMENT

### TOWN OF READSBORO **TAX YEAR** 023-2024

$\overline{}$	
1ST	PAYMENT DUE
09/	10/2023
	OWNER NAME
HOLLAND	MITCHELL HOLLAND
	PARCEL ID
DH0XLOT.	G
AMOUNT	
DUE	
TUUOMA	467.12
PAID	407.12
Bal	
Due	

### TOWN OF READSBORO **TAX YEAR** 023-2024

2ND	PAYMENT DUE
12/	10/2023
	OWNER NAME
HOLLANI	MITCHELL HOLLAND
	PARCEL ID
DH0XLO1	ſ.G
AMOUNT	
DUE	
AMOUNT	107.88
PAID	107.00
Bal	
Due	

### TOWN OF READSBORO **TAX YEAR**023-2024

3RI	PAYMENT DUE
03,	/10/2024
	OWNER NAME
HOLLAND	MITCHELL HOLLAND
	PARCEL ID
DH0XLO	T.G
AMOUNT	
DUE	
AMOUNT	0.00
PAID	0.00
Bal	
Due	

<b>4</b> TH	I PAYMENT DUE						
05	05/10/2024						
0	WNER NAME						
HOLLAND	MITCHELL HOLLAND						
	PARCEL ID						
DH0XLOT	. G						
TRUOMA							
DUE							
TRUOMA	0.00						
PAID	0.00						
Bal							
Due							











## TOWN OF READSBORO

### PO BOX 187

### READSBORO VT 05350 clerk@readsborovt.org (802) 423-5405

Turn over to the new owner if you have sold this property.

PARCEL ID	BILL DATE	TAX YEAR
ALPS020.144	07/18/2023	2023-2024

TAXES UNPAID AFTER THE DUE DATE ARE DELINQUENT. MAXIMUM INTEREST AS ALLOWED BY LAW WILL BE CHARGED IN ADDITION TO A COLLECTORS FEE OF 8%. YOUR COOPERATION IS GREATLY APPRECIATED.

Description: LAND & DWELLING Location: 144 OBERDORF RD

TAX BILL

HOLM JODY 156 BUNGAY ROAD SEYMOUR CT 06483 SPAN # 513-161-10151 SCL CODE: 161 TOTAL PARCEL ACRES 1.40

FOR INCOME TAX PURPOSES

ASSE	SSED VALUE	NONHOMESTEAD
REAL	222,800	222,800
TOTAL TAXABLE VAL	UE 222,800	222,800
GRAND LIST VALU	ES 2,228.00	2,228.00
MU	NICIPAL TAXES	EDUCATION TAXES
ייאע באייבי אואשי יייער איז	- השאל אות אל אים אות אלים אות	TAVEC TAV DATE NAME TAV DATE & CDAND ITCH - TAVEC

	MUNICIPAL T	AVEC						ा	UCATIO	NT TO VE		
TAX RATE NAME	TAX RATE	x GRAND	T T C TT -	TAXES	ma v	RATE	NAME		RATE		ND LIST	= TAXES
TAX RATE NAME	TAX KATE	X GRAND	T121 =	TAKES	IAA	KATE	NAME	TAZ	KATE	X GRAI	ND LIST	= TANES
Municipal	1.0189	x2,2	28.00=	2,270.10								
Local Agreement	0.0103	x2,2	28.00=	22.95	NONH	OMESTE	AD EDU	JCATION	1.4391	X	2,228.00=	3,206.31
						S	ee rev	erse side for	educati	.on		
						ta	x rate	calculation	informat	ion.		
						Payme	nts	TOTA	L EDUC	CATION	TAX	3,206.31
					1	09/	10/202	3 EDUCATIO	N STAT	re pay	MENT	
								EDUCAT	ION NE	ET TAX	DUE	
					2	12/	10/202	:3	71	AX SU	MMARY	
								- I			Educa	-i on
					3	03/	10/202				Educa	
	TOTAL MUNI	CTPAT. T	ΔX	2,293.05	5	037	10/202		TOTA	L TAX		5,499.36
мт	UNICIPAL STAT			,	1	0.5.7	10/000	TOTAL ST	ATE PA	AYMENT		
PAC					7	05/	10/202		NET TO	ישוות ע		
	MUNICIPAL NE	T TAX D	OE					TOTAL	NET TA	YV DOE		

#### DETACH THE STUBS BELOW AND RETURN WITH YOUR PAYMENT

### TOWN OF READSBORO **TAX YEAR** 023-2024

$\overline{}$		$\overline{}$				
1ST	PAYMENT	DUE				
09/	09/10/2023					
(	OWNER NAM	Œ				
HOLM JO	DY					
;	PARCEL II	)				
ALPS020.	144					
AMOUNT						
DUE						
AMOUNT		0.00				
PAID						
Bal						
Due						

### TOWN OF READSBORO TAX YEAR 023-2024

2NI	PAYMENT	DUE
12/	10/2023	
	OWNER NAM	E
HOLM	JODY	
	PARCEL II	)
ALPS02	0.144	
AMOUNT		
DUE		
TUNOMA		0.00
PAID		0.00
Bal		
Due		

#### TOWN OF READSBORO **TAX YEAR**023-2024

3RI	PAYMENT DUE						
03,	03/10/2024						
	OWNER NAME						
HOLM J	ODY						
	PARCEL ID						
ALPS02	0.144						
AMOUNT							
DUE							
AMOUNT	0.00						
PAID	0.00						
Bal							
Due							

<b>4</b> TH	PAYMENT	DUE					
05,	05/10/2024						
C	WNER NAM	E					
HOLM JO	DY						
	PARCEL I	D					
ALPS020.	.144						
THUUMA							
DUE							
TUNOMA		0.00					
PAID		0.00					
Bal							
Due							











## TOWN OF READSBORO

### PO BOX 187

### READSBORO VT 05350 clerk@readsborovt.org (802) 423-5405

Turn over to the new owner if you have sold this property.

PARCEL ID	BILL DATE	TAX YEAR
ALPS060.123	07/18/2023	2023-2024

TAX BILL

TAXES UNPAID AFTER THE DUE DATE ARE DELINQUENT. MAXIMUM INTEREST AS ALLOWED BY LAW WILL BE CHARGED IN ADDITION TO A COLLECTORS FEE OF 8%. YOUR COOPERATION IS GREATLY APPRECIATED.

Description: LAND

Location: STAMFORD / READSBORO LINE

HONIG DUNCAN L 4651 MAIN ROAD STAMFORD VT 05352 

 SPAN # 513-161-10982
 SCL CODE: 161

 TOTAL PARCEL ACRES
 1.10

FOR INCOME TAX PURPOSES

ASSESSED VA	LUE	NONHOMESTEAD
REAL	6,200	6,200
TOTAL TAXABLE VALUE	6,200	6,200
GRAND LIST VALUES	62.00	62.00
MIINTOTDAT, TO	YEC	EDUCATION TAXES

$\geq$	MINITOTONI III	VEC							EDITO	X III T C X I	TAXES		
	MUNICIPAL TAXES												
TAX RATE NAME	TAX RATE :	x GRAND	LIST =	TAXES	TAX	RATE	NAME	T	AX RA	ATE	x GRAI	ND LIST =	TAXES
Municipal	1.0189	x6	52.00=	63.14									
Local Agreement	0.0103	x6	52.00=	0.64	NONH	OMESTE	AD EDU	JCATION	1.	4391		x62.00=	89.22
								erse side fo calculation					
						Payme	nts	TO:	CAL I	EDUC <i>I</i>	ATION	TAX	89.22
					1		10/202	3 EDUCAT	ION :	STATI	E PAY	MENT	
					-	037	10,202	-	ATIO	N NE	TAX	DUE	
					2	12/	10/202	3		11/2	X SU	MMARY	
									Mun			Educat	ion
	MOMAT MINIT	TDAT M	NY	63.78	3	03/	10/202	4	7	TOTAI	TAX		153.00
3.00	TOTAL MUNIC			03.70				TOTAL	STAT	E PA	YMENT		
M	UNICIPAL STATI				4	05/	10/202	4					
	MUNICIPAL NET	TAX D	JE					TOTA	L NE'	T TAX	K DUE		

#### DETACH THE STUBS BELOW AND RETURN WITH YOUR PAYMENT

## TOWN OF READSBORO TAX YEAR 023-2024

1ST	PAYMENT	DUE
09/2	10/2023	
(	OWNER NAM	Œ
HONIG DU	NCAN L	
:	PARCEL II	<u> </u>
ALPS060.	123	
AMOUNT		
DUE		
TOUOMA		0.00
PAID		0.00
Bal		
Due		)

## TOWN OF READSBORO TAX YEAR 023-2024

2NE	PAYMENT	DUE	
12/	10/2023		
	OWNER NAM	Œ	
HONIG I	DUNCAN L		
	PARCEL I	D	
ALPS060.123			
AMOUNT			
DUE			
AMOUNT		0.00	
PAID			
Bal			
Due			

## TOWN OF READSBORO TAX YEAR023-2024

( 3RI	PAYMENT DUE		
03/10/2024			
	OWNER NAME		
HONIG D	UNCAN L		
	PARCEL ID		
ALPS06	0.123		
AMOUNT			
DUE			
AMOUNT	0.00		
PAID	0.00		
Bal			
Due			

<b>4</b> TH	PAYMENT	DUE `	
05/10/2024			
C	WNER NAM	E	
HONIG DU	NCAN L		
	PARCEL II	)	
ALPS060.123			
TRUOMA			
DUE			
AMOUNT		0.00	
PAID		0.00	
Bal			
Due			











## TOWN OF READSBORO

### PO BOX 187

### READSBORO VT 05350 clerk@readsborovt.org (802) 423-5405

Turn over to the new owner if you have sold this property.

BILL DATE | TAX YEAR PARCEL ID VBRK405. 07/18/2023 2023-2024

TAXES UNPAID AFTER THE DUE DATE ARE DELINQUENT. MAXIMUM INTEREST AS ALLOWED BY LAW WILL BE CHARGED IN ADDITION TO A COLLECTORS FEE OF 8%. YOUR COOPERATION IS GREATLY APPRECIATED.

Description: LAND & DWELLING Location: 41 BRANCH HILL RD

TAX BILL

HOPKINS LAWRENCE PO BOX 293

READSBORO VT 05350

HOUSESITE TAX INFORMATION SPAN # 513-161-10371 SCL CODE: 161 TOTAL PARCEL ACRES 0.48 HOUSESITE VALUE 161,900 HOUSESITE EDUCATION TAX 2,143.07 HOUSESITE MUNICIPAL TAX 1,666.25 HOUSESITE TOTAL TAX 3,809.32

FOR INCOME TAX PURPOSES

	ASSESSED VAI	LUE		HOMESTE	AD.	
REAL		161,900		161,900		
TOTAL TAXABLE	: VALUE	161,900		161,900		
GRAND LIST	VALUES	1,619.00		1,619.00		
TAX RATE NAME	MUNICIPAL TA TAX RATE	XES x GRAND LIST =	TAXES	TAX RATE NAME	EDUCATION TAXES  TAX RATE x GRAND LIST =	TAXES
Municipal Local Agreement	1.0189 0.0103	x1,619.00= x1,619.00=	1,649.57 16.68	HOMESTEAD EDUCATION	ON 1.3237 x1,619.00=	2,143.07
					rse side for education calculation information.	
				Payments	TOTAL EDUCATION TAX	2,143.07
				1 09/10/2023	EDUCATION STATE PAYMENT EDUCATION NET TAX DUE	
				2 12/10/2023	TAX SUMMARY Municipal + Education	a
	TOTAL MUNI	CIPAL TAX	1,666.25	3 03/10/2024	TOTAL TAX	3,809.32
M	MUNICIPAL STAT MUNICIPAL NE			4 05/10/2024	TOTAL STATE PAYMENT TOTAL NET TAX DUE	

#### DETACH THE STUBS BELOW AND RETURN WITH YOUR PAYMENT

### TOWN OF READSBORO TAX YEAR 023-2024

1ST	PAYMENT	DUE
09/	10/2023	
(	OWNER NAM	Œ
HOPKINS	LAWRENCE	
	PARCEL II	)
VBRK405.		
TOUOMA		
DUE		
THUUMA		0.00
PAID		0.00
Bal		
Due		

## TOWN OF READSBORO

**TAX YEAR** 023-2024

2ND	PAYMENT DUE
12/	10/2023
	OWNER NAME
HOPKINS	S LAWRENCE
	PARCEL ID
VBRK405	5.
AMOUNT	
DUE	
TRUOMA	0.00
PAID	<b>0.00</b>
Bal	_
Due	

### TOWN OF READSBORO **TAX YEAR**023-2024

(3RI	PAYMENT DUE
03,	/10/2024
	OWNER NAME
HOPKINS	LAWRENCE
	PARCEL ID
VBRK40	5.
AMOUNT	
DUE	
AMOUNT	0.00
PAID	0.00
Bal	
Due	

<b>4</b> TH	PAYMENT	r DUE
05	/10/2024	
C	WNER NAI	ME
HOPKINS	LAWRENCE	
	PARCEL 1	ID
VBRK405		
AMOUNT		
DUE		
THUOMA		0.00
PAID		0.00
Bal		
Due		











## TOWN OF READSBORO

### PO BOX 187

### READSBORO VT 05350 clerk@readsborovt.org (802) 423-5405

Turn over to the new owner if you have sold this property.

PARCEL ID	BILL DATE	TAX YEAR
VBRK407.	07/18/2023	2023-2024
(		)

TAXES UNPAID AFTER THE DUE DATE ARE DELINQUENT. MAXIMUM INTEREST AS ALLOWED BY LAW WILL BE CHARGED IN ADDITION TO A COLLECTORS FEE OF 8%. YOUR COOPERATION IS GREATLY APPRECIATED.

Description: LAND Location: LEMAIRE DR

TAX BILL

HOPKINS TEDDY W PO BOX 121

READSBORO VT 05350

SCL CODE: 161 SPAN # 513-161-10374 TOTAL PARCEL ACRES 0.74

FOR INCOME TAX PURPOSES

	ASSESSED VALUE					NONHOMESTEAD	
REAL		7,800				7,800	
TOTAL TAXABI	LE VALUE	7,800				7,800	
GRAND LIST	r values	78.00				78.00	
	MUNICIPAL TAXES					ON TAXES	
TAX RATE NAME	TAX RATE x G	RAND LIST =	TAXES	TAX RATE NAME	TAX RATE	x GRAND LIST =	TAXES
Municipal Local Agreement	1.0189 0.0103	x78.00= x78.00=	79.47 0.80	NONHOMESTEAD EDUCA	TION 1.439	1 x78.00=	112.25
					se side for educat alculation informa		
				Payments	TOTAL EDU	CATION TAX	112.25
				1 09/10/2023	EDUCATION STA		
					EDUCATION N	ET TAX DUE	
				2 12/10/2023		TAX SUMMARY	
						ipal + Education	m.
				3 03/10/2024		AL TAX	192.52
	TOTAL MUNICIP		80.27		TOTAL STATE F		172.32
	MUNICIPAL STATE P			4 05/10/2024			
	MUNICIPAL NET T	AX DUE			TOTAL NET I	AX DUE	
•					·		

#### DETACH THE STUBS BELOW AND RETURN WITH YOUR PAYMENT

### TOWN OF READSBORO **TAX YEAR** 023-2024

1ST	PAYMENT	DUE
09/	10/2023	
(	OWNER NAM	Œ
HOPKINS	TEDDY W	
	PARCEL II	)
VBRK407.		
AMOUNT		
DUE		
THUUMA		0.00
PAID		0.00
Bal		
Due		

### TOWN OF READSBORO **TAX YEAR** 023-2024

$\overline{}$	
2NE	PAYMENT DUE
12/	10/2023
	-
	OWNER NAME
HOPKINS	S TEDDY W
	DADCEL ID
	PARCEL ID
VBRK40	7.
AMOUNT	
DUE	
TRUOMA	0.00
PAID	0.00
Bal	
Due	

### TOWN OF READSBORO **TAX YEAR**023-2024

3RI	PAYMENT DUE
03,	/10/2024
	OWNER NAME
HOPKINS	TEDDY W
	PARCEL ID
VBRK40	7.
AMOUNT	
DUE	
AMOUNT	0.00
PAID	0.00
Bal	
Due	
	·

<b>4</b> TH	PAYMEN	T DUE
05,	/10/202	4
C	WNER NA	AME
HOPKINS	TEDDY W	
	PARCEL	ID
VBRK407.	,	
AMOUNT		
DUE		
AMOUNT		0.00
PAID		0.00
Bal		
Due		











## TOWN OF READSBORO

### PO BOX 187

### READSBORO VT 05350 clerk@readsborovt.org (802) 423-5405

Turn over to the new owner if you have sold this property.

PARCEL ID BILL DATE TAX YEAR T08X225. 07/18/2023 2023-2024

TAXES UNPAID AFTER THE DUE DATE ARE DELINQUENT. MAXIMUM INTEREST AS ALLOWED BY LAW WILL BE CHARGED IN ADDITION TO A COLLECTORS FEE OF 8%. YOUR COOPERATION IS GREATLY APPRECIATED.

Description: LAND & DWELLING

TAX BILL

Location: 471 ROSS RD

HOROTAN ADRIAN O'ROURKE ANASTASIA 35 LINSLEY LAKE ROAD NORTH BRANFORD CT 06471 SPAN # 513-161-10008 SCL CODE: 161 TOTAL PARCEL ACRES 8.80

FOR INCOME TAX PURPOSES

ASSESSED V	ALUE	NONHOMESTEAD
REAL	284,800	284,800
TOTAL TAXABLE VALUE	284,800	284,800
GRAND LIST VALUES	2,848.00	2,848.00

$\succeq$	MUNICIPAL T	AVEC			_			Te <sup>1</sup>	OUCATIO	NT MAVE		$\overline{}$
TAX RATE NAME	TAX RATE	x GRAND	TTCM -	TAXES	mav	DAME	MAME		RATE			- MAYEC
TAX RATE NAME	TAX KATE	x GRAND	T121 =	TAALS	IAA	RATE	NAME	IAZ	KAIL	X GRA	ND LIST	= TAXES
Municipal	1.0189	x2,8	48.00=	2,901.83								
Local Agreement	0.0103	x2,8	48.00=	29.33	NONH	OMESTE	AD EDU	JCATION	1.4391	x	2,848.00=	4,098.56
İ												
1						S	ee rev	erse side for	educati	on		
I						ta	x rate	calculation	informat	ion.		
I												
I						Payme	nts	TOTA	L EDUC	CATION	TAX	4,098.56
I					1	09/	10/202	EDUCATION OF THE PROPERTY OF T	ON STAT	CE PAY	MENT	
İ								EDUCAT	ION NE	ET TAX	DUE	
İ					2	12/	10/202	13	71	AX SU	MMARY	
								N	unici	pal +	Educa	tion
<del> </del>					3	03/	10/202			L TAX		7,029.72
I	TOTAL MUNI	CIPAL T	AX	2,931.16								1,029.12
M	UNICIPAL STAT	TE PAYME	NT		4	05/	10/202	TOTAL ST	ATE PA	AYMENT		
I	MUNICIPAL NE	TAX D	UE			037	10,202		NET TA	X DUE		
			<u> </u>					30111				

#### DETACH THE STUBS BELOW AND RETURN WITH YOUR PAYMENT

### TOWN OF READSBORO **TAX YEAR** 023-2024

1ST	PAYMENT	DUE
09/1	10/2023	
(	OWNER NAM	Æ
HOROTAN	ADRIAN	
:	PARCEL I	D
T08X225.		
AMOUNT		
DUE		
TUNOMA		0.00
PAID		<b>0.00</b>
Bal		
Due		

### TOWN OF READSBORO **TAX YEAR** 023-2024

2NE	PAYMENT DUE
12/	10/2023
	OWNER NAME
HOROTAN	N ADRIAN
	PARCEL ID
T08X225	5.
AMOUNT	
DUE	
AMOUNT	0.00
PAID	
Bal	
Due	

### TOWN OF READSBORO TAX YEAR023-2024

3RI	PAYMENT DUE
03,	/10/2024
	OWNER NAME
HOROTAN	ADRIAN
	PARCEL ID
T08X22	5.
AMOUNT	
DUE	
AMOUNT	0.00
PAID	0.00
Bal	
Due	

<b>4</b> TH	PAYMENT	DUE
05	/10/2024	
O	WNER NAM	Œ
HOROTAN	ADRIAN	
	PARCEL I	D
T08X225		
TRUOMA		
DUE		
THUUMA		0.00
PAID		0.00
Bal		
Due		







## TOWN OF READSBORO

### PO BOX 187

READSBORO VT 05350 clerk@readsborovt.org (802) 423-5405

Turn over to the new owner if you have sold this property.

PARCEL ID BILL DATE | TAX YEAR T09X800. 07/18/2023 2023-2024

TAXES UNPAID AFTER THE DUE DATE ARE DELINQUENT. MAXIMUM INTEREST AS ALLOWED BY LAW WILL BE CHARGED IN ADDITION TO A COLLECTORS FEE OF 8%. YOUR COOPERATION IS GREATLY APPRECIATED.

Description: LAND & DWELLING Location: 451 SHIPPEE HILL RD

TAX BILL

SPAN # 513-161-10305 SCL CODE: 161 TOTAL PARCEL ACRES 7.40

HOULE DONALD P 451 SHIPPEE HILL ROAD PO BOX 26

READSBORO VT 05350

FOR INCOME TAX PURPOSES

		1011 111001111 11111 1 01111 00110
ASSESSED VA	LUE	NONHOMESTEAD
REAL	122,700	122,700
EXEMPTION		
VETERANS -	40,000	40,000
TOTAL TAXABLE VALUE	82,700	82,700
GRAND LIST VALUES	827.00	827.00

( GRAND LIST	VALUES	027.00							027.00	
	MUNICIPAL T	AXES				Edit	UCATIO	TAXES		
TAX RATE NAME	TAX RATE	x GRAND LIST =	TAXES	TAX RAT	E NAME	TAX	RATE	x GRAN	D LIST =	TAXES
Municipal	1.0189	x827.00=	842.62							
Local Agreement	0.0103	x827.00=	8.52	NONHOMES	TEAD EDUCA	ATION	1.4391	:	x827.00=	1,190.14
						rse side for				
				'	cax race (	Calculation .	IIIIOIIIIat	1011.		
				Pay	ments	TOTA	L EDUC	ATION	TAX	1,190.14
				1 0	9/10/2023	EDUCATIO	N STAT	E PAYM	ENT	
						EDUCAT	ION NE	T TAX	DUE	
				2 1:	2/10/2023		ı u)	AX SUM	MARY	
						M	unici	oal +	Educati	on
			054.44		3/10/2024		TOTA	L TAX		2,041.28
		ICIPAL TAX	851.14			TOTAL ST	7 mg D7	VMENIT		,
	MUNICIPAL STA	TE PAYMENT		4 0	5/10/2024	TIOIAL SI	AIE PA	THENT		
	MUNICIPAL N	ET TAX DUE				TOTAL	NET TA	X DUE		
				I		1				2

#### DETACH THE STUBS BELOW AND RETURN WITH YOUR PAYMENT

### TOWN OF READSBORO **TAX YEAR** 023-2024

15T	PAYMENT DUE
09/2	10/2023
(	OWNER NAME
HOULE DO	NALD P
	PARCEL ID
T09X800.	
AMOUNT	
DUE	
TUUOMA	0.00
PAID	0.00
Bal	
Due	

### TOWN OF READSBORO TAX YEAR 023-2024

2NI	PAYME	NT	DUE	
12/	10/202	23		
	OWNER	NAM	E	
HOULE I	OONALD P			
	PARCE	LI	<b>o</b>	
T09X80	).			
AMOUNT				
DUE				
TUNOMA			0.0	Λ
PAID			0.0	
Bal			•	
Due				

### TOWN OF READSBORO **TAX YEAR**023-2024

3RI	PAYMENT DUE
03,	/10/2024
	OWNER NAME
HOULE D	ONALD P
	PARCEL ID
T09X80	0.
AMOUNT	
DUE	
AMOUNT	0.00
PAID	0.00
Bal	
Due	

<b>4</b> TH	PAYMENT DUE
05.	/10/2024
C	WNER NAME
HOULE DO	NALD P
	PARCEL ID
T09X800.	
AMOUNT	
DUE	
AMOUNT	0.00
PAID	0.00
Bal	
Due	











## TOWN OF READSBORO

### PO BOX 187

### READSBORO VT 05350 clerk@readsborovt.org (802) 423-5405

Turn over to the new owner if you have sold this property.

BILL DATE | TAX YEAR PARCEL ID T25X150. 07/18/2023 2023-2024

TAXES UNPAID AFTER THE DUE DATE ARE DELINQUENT. MAXIMUM INTEREST AS ALLOWED BY LAW WILL BE CHARGED IN ADDITION TO A COLLECTORS FEE OF 8%. YOUR COOPERATION IS GREATLY APPRECIATED.

Description: LAND & DWELLING Location: 675 POTTER HILL RD

TAX BILL

HOUSTON MATTHEW N HOUSTON MARIE K 675 POTTER HILL ROAD READSBORO VT 05350

HOUSESITE TAX INFORMATION SPAN # 513-161-10376 SCL CODE: 161 TOTAL PARCEL ACRES 11.90 HOUSESITE VALUE 191,000 HOUSESITE EDUCATION TAX 2,528.27 HOUSESITE MUNICIPAL TAX 1,965.77 HOUSESITE TOTAL TAX 4,494.04

FOR INCOME TAX PURPOSES

ASSES	SSED VALUE		HOMESTEA	D	
REAL	209,700		209,700		
TOTAL TAXABLE VALU			209,700		
GRAND LIST VALUE	2,097.00		2,097.00		
	ICIPAL TAXES AX RATE x GRAND LIST =	TAXES	TAX RATE NAME	EDUCATION TAXES TAX RATE x GRAND LIST =	TAXES
Municipal Local Agreement	1.0189 x2,097.00= 0.0103 x2,097.00=	2,136.60 21.60		,	2,775.80
				se side for education calculation information.  TOTAL EDUCATION TAX	2,775.80
			1 09/10/2023	EDUCATION STATE PAYMENT EDUCATION NET TAX DUE	
			2 12/10/2023	TAX SUMMARY  Municipal + Educatio	n
MUNICI	FAL MUNICIPAL TAX PAL STATE PAYMENT CIPAL NET TAX DUE	2,158.20	3 03/10/2024 4 05/10/2024	TOTAL TAX TOTAL STATE PAYMENT TOTAL NET TAX DUE	4,934.00

### TOWN OF READSBORO **TAX YEAR** 023-2024

_	
1ST	PAYMENT DUE
09/	10/2023
(	OWNER NAME
HOUSTON	MATTHEW N
	PARCEL ID
T25X150.	
AMOUNT	
DUE	
TRUOMA	0.00
PAID	0.00
Bal	
Due	

### TOWN OF READSBORO **TAX YEAR** 023-2024

2ND	PAYMENT DUE		
12/	10/2023		
	OWNER NAME		
HOUSTON	N MATTHEW N		
	PARCEL ID		
T25X150.			
AMOUNT			
DUE			
TRUOMA	0.00		
PAID	0.00		
Bal			
Due			

#### TOWN OF READSBORO **TAX YEAR**023-2024

3RI	PAYMENT DUE
03.	/10/2024
	OWNER NAME
HOUSTON	MATTHEW N
	PARCEL ID
T25X15	0.
AMOUNT	
DUE	
AMOUNT	0.00
PAID	0.00
Bal	
Due	

<b>4</b> TH	PAYMENT DUE		
05,	/10/2024		
O	WNER NAME		
HOUSTON	MATTHEW N		
	PARCEL ID		
T25X150.			
TRUOMA			
DUE			
AMOUNT	0.00		
PAID	0.00		
Bal			
Due			









## TOWN OF READSBORO

### PO BOX 187

### READSBORO VT 05350 clerk@readsborovt.org (802) 423-5405

Turn over to the new owner if you have sold this property.

PARCEL ID	BILL DATE	TAX YEAR
ALPS080.025	07/18/2023	2023-2024

TAXES UNPAID AFTER THE DUE DATE ARE DELINQUENT. MAXIMUM INTEREST AS ALLOWED BY LAW WILL BE CHARGED IN ADDITION TO A COLLECTORS FEE OF 8%. YOUR COOPERATION IS GREATLY APPRECIATED.

Description: LAND

Location: HEARTWELLVILLE VIEW DR

TAX BILL

HOWARD JONATHAN C. 76-36 113 STREET APT 2R FOREST HILLS NY 11375 

 SPAN # 513-161-10231
 SCL CODE: 161

 TOTAL PARCEL ACRES
 1.20

FOR INCOME TAX PURPOSES

ASSESSED VA	LUE	NONHOMESTEAD
REAL	12,400	12,400
TOTAL TAXABLE VALUE	12,400	12,400
GRAND LIST VALUES	124.00	124.00
MUNICIPAL T	AXES	EDUCATION TAXES

	MUNICIPAL T	AXES						El	UCATIO	N TAXE	S	
TAX RATE NAME	TAX RATE	x GRAND	LIST =	TAXES	TAX	RATE	NAME	TAX	RATE	x GRA	AND LIST =	TAXES
Municipal	1.0189	x1	24.00=	126.31								
Local Agreement	0.0103	x1	24.00=	1.28	NONHO	MESTE	AD EDU	CATION	1.4391		x124.00 =	178.45
						-		erse side for calculation				
						Payme	nts	TOTA	L EDUC	CATION	TAX	178.45
					1	09/	10/202	3 EDUCATIO	N STA	CE PA	MENT	
								EDUCAT	ION NE	CAT TA	K DUE	
					2	12/	10/202	3	11	AX SU	JMMARY	
								M	unici	pal +	- Education	
	TOTAL MUNI	CTDAT M	13 V	127.59	3	03/	10/202	4	TOTA	L TAX	•	306.04
M	UNICIPAL STA			127.55	1			TOTAL ST	ATE P	AYMENT	ŗ	
M	MUNICIPAL NE				4	05/	10/202	4 TOTAL	NET T	אוזם א	2	
	MONICIPAL NE	I IAA D	OE.					TOTAL	., 11	2. DOI	•	

#### DETACH THE STUBS BELOW AND RETURN WITH YOUR PAYMENT

## TOWN OF READSBORO TAX YEAR 023-2024

1ST	PAYMENT	DUE
09/1	10/2023	
(	OWNER NAM	Œ
HOWARD J	ONATHAN C.	
:	PARCEL II	)
ALPS080.	025	
AMOUNT		
DUE		
TOUOMA		0.00
PAID		<b>0.</b> 00
Bal		
Due		

## TOWN OF READSBORO TAX YEAR 023-2024

2NE	PAYMENT DUE		
12/10/2023			
	OWNER NAME		
HOWARD	JONATHAN C.		
	PARCEL ID		
ALPS080.025			
AMOUNT			
DUE			
TRUOMA	0.00		
PAID			
Bal	_		
Due			


## TOWN OF READSBORO TAX YEAR023-2024

D PAYMENT DUE			
03/10/2024			
OWNER NAME			
JONATHAN C.			
PARCEL ID			
0.025			
0.00			
0.00			

<b>4</b> TH	PAYMENT	DUE		
05/10/2024				
0	WNER NAM	E		
HOWARD J	ONATHAN C.			
	PARCEL I	D		
ALPS080	.025			
AMOUNT				
DUE				
AMOUNT		0.00		
PAID		0.00		
Bal				
Due				









## TOWN OF READSBORO

### PO BOX 187

### READSBORO VT 05350 clerk@readsborovt.org (802) 423-5405

Turn over to the new owner if you have sold this property.

PARCEL ID BILL DATE TAX YEAR VTNL049. 07/18/2023 2023-2024

TAXES UNPAID AFTER THE DUE DATE ARE DELINQUENT. MAXIMUM INTEREST AS ALLOWED BY LAW WILL BE CHARGED IN ADDITION TO A COLLECTORS FEE OF 8%. YOUR COOPERATION IS GREATLY APPRECIATED.

Description: LAND & DWELLING

TAX BILL

Location: 323 TUNNEL ST

HOWARD LANCE P.O.BOX 173

READSBORO VT 05350

HOUSESITE TAX INFORMATION

SPAN # 513-161-10555 SCL CODE: 161

TOTAL PARCEL ACRES 0.87

HOUSESITE VALUE 136,200 HOUSESITE EDUCATION TAX

1,802.88 HOUSESITE MUNICIPAL TAX 1,401.76

HOUSESITE TOTAL TAX 3,204.64

FOR INCOME TAX PURPOSES

	ASSESSED VAL	.UE		HOMESTEA	AD.	
REAL		136,200		136,200		
TOTAL TAXABLE	E VALUE	136,200		136,200		
GRAND LIST	VALUES	1,362.00		1,362.00		
TAX RATE NAME	MUNICIPAL TA	XES k GRAND LIST =	TAXES	MAY DAME WAVE	EDUCATION TAXES	TAXES
Municipal Local Agreement	1.0189 0.0103	x1,362.00= x1,362.00=		73 HOMESTEAD EDUCATION 1.3237 x1,362.00=		1,802.88
				Payments 1 09/10/2023	TOTAL EDUCATION TAX EDUCATION STATE PAYMENT EDUCATION NET TAX DUE	1,802.88
M	TOTAL MUNICIPAL STATI	E PAYMENT	1,401.76	2 12/10/2023 3 03/10/2024 4 05/10/2024	TAX SUMMARY  Municipal + Education  TOTAL TAX  TOTAL STATE PAYMENT  TOTAL NET TAX DUE	on 3,204.64

## TOWN OF READSBORO

**TAX YEAR** 023-2024

1ST	PAYMENT	DUE		
09/10/2023				
OWNER NAME				
HOWARD LANCE				
PARCEL ID				
VTNL049.				
AMOUNT				
DUE				
TUUOMA		0.00		
PAID		0.00		
Bal				
Due				

### TOWN OF READSBORO

**TAX YEAR** 023-2024

2NE	PAYMENT DUE			
12/10/2023				
	OWNER NAME			
HOWARD	LANCE			
PARCEL ID				
VTNL049	9.			
AMOUNT				
DUE				
TUUOMA	0.00			
PAID	0.00			
Bal				
Due				

## TOWN OF READSBORO

**TAX YEAR**023-2024

D PAYMENT DUE				
03/10/2024				
OWNER NAME				
LANCE				
PARCEL ID				
VTNL049.				
0.00				
0.00				

PAYMENT	DUE
/10/2024	
WNER NAM	E
ANCE	
PARCEL I	D
	0.00
	0.00
	/10/2024 DWNER NAM ANCE PARCEL I









## TOWN OF READSBORO

## PO BOX 187

### READSBORO VT 05350 clerk@readsborovt.org (802) 423-5405

Turn over to the new owner if you have sold this property.

PARCEL ID BILL DATE TAX YEAR T29X310. 07/18/2023 2023-2024

TAXES UNPAID AFTER THE DUE DATE ARE DELINQUENT. MAXIMUM INTEREST AS ALLOWED BY LAW WILL BE CHARGED IN ADDITION TO A COLLECTORS FEE OF 8%. YOUR COOPERATION IS GREATLY APPRECIATED.

Description: LAND & CAMP Location: BAILEY HILL RD

TAX BILL

HOWELL TODD 49 HOLMES RD.

ASSESSED VALUE

PITTSFIELD MA 01201-0000

MUNICIPAL NET TAX DUE

SPAN # 513-161-10250 SCL CODE: 161 TOTAL PARCEL ACRES 17.50

FOR INCOME TAX PURPOSES

NONHOMESTEAD

REAL			55,000								55,00	0	
	TAXABLE		55,000 550.00								55 <b>,</b> 00		
$\succeq$		MUNICIPAL	TAXES							N TAXES	5		<del></del>
TAX RATE	E NAME	TAX RATE	x GRAND LIST =	TAXES	TAX	RATE NAME		TAX	RATE	x GRAI	ND LIST =	7	TAXES
Municipal Local Agr		1.0189 0.0103		560.38 5.67		OMESTEAD EDUC	CATION	1	1.4391		x550.00=		791.51
							erse side calculati						
						Payments	T	TAL	EDUC	ATION	TAX	7	91.51
					1	09/10/2023	l l			E PAYI			
					2	12/10/2023	3		ı ıy	AX SU	MMARY		
								Mu	nici	pal +	Educati	on	
		TOTAL MIN	NICIPAL TAX	566.05	3	03/10/2024	1		TOTA	L TAX		1,35	57.56
	M	UNICIPAL STA			4	05/10/2024	TOTAL	STA	TE PA	YMENT			

#### DETACH THE STUBS BELOW AND RETURN WITH YOUR PAYMENT

#### TOWN OF READSBORO **TAX YEAR** 023-2024

1ST	PAYMENT DUE						
09/	09/10/2023						
(	OWNER NAME						
HOWELL	TODD						
	PARCEL ID						
T29X310.	T29X310.						
INUOMA							
DUE							
TUUOMA	0.00						
PAID	0.00						
Bal							
Due							

#### TOWN OF READSBORO **TAX YEAR** 023-2024

2ND	PAYMENT	DUE				
12/	12/10/2023					
	OWNER NAM	E				
HOWELL	TODD					
	PARCEL II	)				
T29X310	T29X310.					
AMOUNT						
DUE						
TRUOMA		0.00				
PAID		<b>0.00</b>				
Bal						
Due						

#### TOWN OF READSBORO TAX YEAR023-2024

TOTAL NET TAX DUE

3RI	PAYMENT DUE					
03,	03/10/2024					
	OWNER NAME					
HOWELL	TODD					
	PARCEL ID					
T29X31	0.					
AMOUNT						
DUE						
AMOUNT	0.00					
PAID	0.00					
Bal						
Due						

( 4TH	PAYMEN	IT DUE				
05/10/2024						
	WNER NA	AME				
HOWELL	TODD					
	PARCEL	ID				
T29X310						
AMOUNT						
DUE						
AMOUNT		0.00				
PAID		0.00				
Bal						
Due						











## TOWN OF READSBORO

### PO BOX 187

## READSBORO VT 05350 clerk@readsborovt.org (802) 423-5405

Turn over to the new owner if you have sold this property.

PARCEL ID	BILL DATE	TAX YEAR
T29X430.	07/18/2023	2023-2024

TAXES UNPAID AFTER THE DUE DATE ARE DELINQUENT. MAXIMUM INTEREST AS ALLOWED BY LAW WILL BE CHARGED IN ADDITION TO A COLLECTORS FEE OF 8%. YOUR COOPERATION IS GREATLY APPRECIATED.

Description: LAND & DWELLING Location: 1183 BAILEY HILL RD

TAX BILL

HOWES BARRY 1183 BAILEY HILL RD READSBORO VT 05350

HOUSESITE TAX INFORMATION SPAN # 513-161-10377 SCL CODE: 161 TOTAL PARCEL ACRES 21.47 HOUSESITE VALUE 185,800 HOUSESITE EDUCATION TAX 2,459.43 HOUSESITE MUNICIPAL TAX 1,912.25 HOUSESITE TOTAL TAX 4,371.68

FOR INCOME TAX PURPOSES

	LUE		HOM	ESTEA	AD .	
REAL		209,800		209,8	300	
TOTAL TAXABLE	VALUE	209,800		209,8		
GRAND LIST	VALUES	2,098.00		2,098.	.00	
TAX RATE NAME	MUNICIPAL TA TAX RATE	XES x GRAND LIST =	TAXES	TAX RATE	NAME	EDUCATION TAXES  TAX RATE * GRAND LIST = TAXES
Municipal Local Agreement	1.0189 0.0103	x2,098.00= x2,098.00=	2,137.63 21.61	HOMESTEAD E	EDUCATIO	ON 1.3237 x2,098.00= 2,777.12
						rse side for education calculation information.
				Payme	nts	TOTAL EDUCATION TAX 2,777.12
				1 09/1	.0/2023	EDUCATION STATE PAYMENT EDUCATION NET TAX DUE
				2 12/1	0/2023	TAX SUMMARY Municipal + Education
	TOTAL MUNI		2,159.24		0/2024	TOTAL TAX 4,936.36
М	UNICIPAL STAT MUNICIPAL NE			4 05/1	.0/2024	TOTAL STATE PAYMENT TOTAL NET TAX DUE

#### DETACH THE STUBS BELOW AND RETURN WITH YOUR PAYMENT

#### TOWN OF READSBORO TAX YEAR 023-2024

$\overline{}$						
1ST PAYMENT DUE						
09/2	10/2023					
(	OWNER NAM	Œ				
HOWES BA	RRY					
	PARCEL II	)				
Г29Х430.						
AMOUNT						
DUE						
TRUOMA		0.00				
PAID		0.00				
Bal						
Due						

#### TOWN OF READSBORO **TAX YEAR** 023-2024

2ND PAYMENT DUE 12/10/2023 OWNER NAME HOWES BARRY PARCEL ID T29X430. AMOUNT DUE THUUMA 0.00 PAID

#### TOWN OF READSBORO TAX YEAR023-2024

3RI	PAYMENT DUE
03.	/10/2024
	OWNER NAME
HOWES B	ARRY
	PARCEL ID
T29X43	0.
AMOUNT	
DUE	
AMOUNT	0.00
PAID	0.00
Bal	
Due	

### TOWN OF READSBORO **TAX YEAR** 2023-2024

<b>4</b> TH	PAYMENT DUE
05,	/10/2024
C	WNER NAME
HOWES BA	RRY
	PARCEL ID
T29X430.	,
TRUOMA	
DUE	
TUUOMA	0.00
PAID	0.00
Bal	
Due	





Bal Due







## TOWN OF READSBORO

### PO BOX 187

### READSBORO VT 05350 clerk@readsborovt.org (802) 423-5405

Turn over to the new owner if you have sold this property.

 PARCEL ID
 BILL DATE
 TAX YEAR

 VSCL219.
 07/18/2023
 2023-2024

TAXES UNPAID AFTER THE DUE DATE ARE DELINQUENT. MAXIMUM INTEREST AS ALLOWED BY LAW WILL BE CHARGED IN ADDITION TO A COLLECTORS FEE OF 8%. YOUR COOPERATION IS GREATLY APPRECIATED.

Description: LAND & DWELLING

TAX BILL

Location: 55 SCHOOL ST

HOWES BARTHOLOMEW B HURLBUT KACI L 55 SCHOOL STREET READSBORO VT 05350 HOUSESITE TAX INFORMATION

SPAN # 513-161-10310 SCL CODE: 161

TOTAL PARCEL ACRES 0.16
HOUSESITE VALUE 125,400

HOUSESITE EDUCATION TAX 1,659.92
HOUSESITE MUNICIPAL TAX 1,290.60

HOUSESITE TOTAL TAX 2,950.52

FOR INCOME TAX PURPOSES

ASSESSED VAI	LUE		HOMESTEA	D	
REAL	125,400		125,400		
TOTAL TAXABLE VALUE	125,400		125,400		
GRAND LIST VALUES	1,254.00		1,254.00		
MUNICIPAL TA TAX RATE NAME TAX RATE	XES x GRAND LIST =	TAXES	TAX RATE NAME	EDUCATION TAXES TAX RATE x GRAND LIST =	TAXES
Municipal 1.0189 Local Agreement 0.0103	x1,254.00= x1,254.00=	1,277.68 12.92		,	1,659.92
				se side for education alculation information.	
			Payments	TOTAL EDUCATION TAX	1,659.92
			1 09/10/2023	EDUCATION STATE PAYMENT EDUCATION NET TAX DUE	
			2 12/10/2023	TAX SUMMARY Municipal + Education	on
TOTAL MUNIC	CIPAL TAX	1,290.60	3 03/10/2024	TOTAL TAX	2,950.52
MUNICIPAL STAT: MUNICIPAL NE			4 05/10/2024	TOTAL STATE PAYMENT TOTAL NET TAX DUE	

#### DETACH THE STUBS BELOW AND RETURN WITH YOUR PAYMENT

## TOWN OF READSBORO TAX YEAR 023-2024

1ST	PAYMENT DUE			
09/2	10/2023			
(	OWNER NAME			
HOWES BA	RTHOLOMEW B			
	PARCEL ID			
VSCL219.				
AMOUNT				
DUE				
TUNOMA	0.00			
PAID	0.00			
Bal				
Due				

## TOWN OF READSBORO TAX YEAR 023-2024

2NE	PAYMENT	DUE
12/	10/2023	
	OWNER NAM	E
HOWES E	BARTHOLOMEW	В
	PARCEL II	)
VSCL219	9.	
AMOUNT		
DUE		
AMOUNT		0.00
PAID		0.00
Bal		
Due		

## TOWN OF READSBORO TAX YEAR023-2024

3RI	PAYMENT DUE
03.	/10/2024
	OWNER NAME
HOWES B	ARTHOLOMEW B
	PARCEL ID
VSCL21	9.
AMOUNT	
DUE	
AMOUNT	0.00
PAID	0.00
Bal	
Due	

<b>4</b> TH	PAYMENT DUE				
05/10/2024					
C	WNER NAME				
HOWES BA	RTHOLOMEW B				
	PARCEL ID				
VSCL219.	,				
AMOUNT					
DUE					
AMOUNT	0.00				
PAID	0.00				
Bal					
Due					









## TOWN OF READSBORO

#### PO BOX 187

### READSBORO VT 05350 clerk@readsborovt.org (802) 423-5405

Turn over to the new owner if you have sold this property.

 PARCEL ID
 BILL DATE
 TAX YEAR

 VTNL067.
 07/18/2023
 2023-2024

TAXES UNPAID AFTER THE DUE DATE ARE DELINQUENT. MAXIMUM INTEREST AS ALLOWED BY LAW WILL BE CHARGED IN ADDITION TO A COLLECTORS FEE OF 8%. YOUR COOPERATION IS GREATLY APPRECIATED.

Description: LAND & DWELLING

TAX BILL

Location: 505 TUNNEL ST

HOYT LORRE L. P.O. BOX 300

READSBORO VT 05350

HOUSESITE TAX INFORMATION

SPAN # 513-161-10292 SCL CODE: 161

TOTAL PARCEL ACRES 0.25 HOUSESITE VALUE 98,200

HOUSESITE VALUE 98,200
HOUSESITE EDUCATION TAX 1,299.87

HOUSESITE MUNICIPAL TAX 1,010.65

HOUSESITE TOTAL TAX 2,310.52

					FOR I	NCOME	TAX PURPOSES	
	ASSESSED VA	LUE		HOMESTEAD				
REAL		98,200		98,200				
TOTAL TAXABLE	VALUE	98,200		98 <b>,</b> 200				
GRAND LIST	VALUES	982.00		982.00				
	MUNICIPAL T	AXES			ED	UCATIO	N TAXES	$\overline{}$
TAX RATE NAME	TAX RATE	x GRAND LIST =	TAXES	TAX RATE NAME	TAX	RATE	x GRAND LIST =	TAXES
Municipal	1.0189	x982.00=	1,000.54	HOMESTEAD EDUCATION		1.3237	x982.00=	1,299.87

MUNICIPAL TAXES								ED	DUCATIO	ON TAXE	is	)
TAX RATE NAME	TAX RATE	x GRAND	LIST =	TAXES	TAX	RATE	NAME	TAX	RATE	x GRA	AND LIST =	TAXES
Municipal Local Agreement	1.0189 0.0103		82.00= 82.00=	1,000.54 10.11	HOME	ESTEAD I	EDUCATIO	N	1.3237		x982.00=	1,299.87
								se side for alculation i				
						Payme	nts	TOTA	L EDU	CATION	TAX	1,299.87
					1	09/1	10/2023	EDUCATIO EDUCAT				
					2	12/1	10/2023	EDOCAL			JMMARY	
								М	unici	pal +	- Educati	.on
	TOTAL MUNI	CIPAL T	AX	1,010.65	3	03/1	10/2024		TOTA	AL TAX	3	2,310.52
М	UNICIPAL STAT	E PAYME	NT		4	05/1	10/2024	TOTAL ST				
	MUNICIPAL NE	T TAX D	UE					TOTAL	NET T	AX DUE	2	J

#### DETACH THE STUBS BELOW AND RETURN WITH YOUR PAYMENT

## TOWN OF READSBORO TAX YEAR 023-2024

1ST PAYMENT DUE

09/10/2023

OWNER NAME

HOYT LORRE L.

PARCEL ID

VINLO67.

AMOUNT
DUE

AMOUNT
PAID

Bal
Due

## TOWN OF READSBORO TAX YEAR 023-2024

2ND PAYMENT DUE

12/10/2023

OWNER NAME

HOYT LORRE L.

PARCEL ID

VINL067.

AMOUNT
DUE

AMOUNT
PAID

Bal
Due

## TOWN OF READSBORO TAX YEAR023-2024

O3/10/2024

OWNER NAME

HOYT LORRE L.

PARCEL ID

VINL067.

AMOUNT
DUE

AMOUNT
PAID

0.00

## TOWN OF READSBORO TAX YEAR 2023-2024

<b>4</b> TH	P	AYN	ŒN	Т	DUE	_
05	/10	/2	024	1		
	WN:	ER	NA	ME	2	
HOYT LOR	RE	L.				
	PA	RCE	EL	ID	)	
VTNL067	,					
AMOUNT						
DUE						
AMOUNT					0.00	
PAID					0.00	
Bal						
Due						







Bal

Due



## TOWN OF READSBORO

## PO BOX 187

## READSBORO VT 05350 clerk@readsborovt.org (802) 423-5405

Turn over to the new owner if you have sold this property.

PARCEL ID BILL DATE TAX YEAR ALPS010.043 07/18/2023 2023-2024

TAXES UNPAID AFTER THE DUE DATE ARE DELINQUENT. MAXIMUM INTEREST AS ALLOWED BY LAW WILL BE CHARGED IN ADDITION TO A COLLECTORS FEE OF 8%. YOUR COOPERATION IS GREATLY APPRECIATED.

Description: LAND

Location: VT ROUTE 100

TAX BILL

HUBBELL WILLIAM H C/0 MARK A MAKIN CPA 461 DANBURY ROAD NEW MILFORD CT 06776

SCL CODE: 161 SPAN # 513-161-10380 TOTAL PARCEL ACRES 1.00

FOR INCOME TAX PURPOSES

		101(11/00112 11111 1 0112 0020
ASSESSED V	ALUE	NONHOMESTEAD
REAL	10,800	10,800
TOTAL TAXABLE VALUE	10,800	10,800
GRAND LIST VALUES	108.00	108.00

	MUNICIPAL T	AXES							EDUCA	TION	TAXE	S	
TAX RATE NAME	TAX RATE	x GRAND	LIST =	TAXES	TAX	RATE	NAME	T	AX RA	TE 2	k GRA	ND LIST =	TAXES
Municipal	1.0189	x1	=00.80	110.03									
Local Agreement	0.0103	x1	08.00=	1.11	NONH	OMESTE	AD EDU	CATION	1.4	391		x108.00=	155.42
						-		erse side fo calculation			-		
						Payme	nts	TO:	TAL E	DUCA	TION	TAX	155.42
					1	09/	10/202	3 EDUCAT	ION S	TATE	PAY	MENT	
								EDUC	ATION	NET	TAX	DUE	
					2	12/	10/202	3		ΠΆ	X SU	MMARY	
									Muni	cip	al +	Education	
	MOMBIT MINIT	CIDAL E	13.00	111.14	3	03/	10/202	4	Т	OTAL	TAX		266.56
M	TOTAL MUNI UNICIPAL STA			111.14	4			TOTAL	STATE	PAY	MENT		
M					4	05/	10/202	4	L NET				
	MUNICIPAL NE	IT TAX D	UE					TOTA	r wet	IAX	. DOE		

#### DETACH THE STUBS BELOW AND RETURN WITH YOUR PAYMENT

#### TOWN OF READSBORO **TAX YEAR** 023-2024

$\overline{}$	
1ST	PAYMENT DUE
09/	10/2023
(	OWNER NAME
HUBBELL	WILLIAM H
	PARCEL ID
ALPS010.	043
AMOUNT	
DUE	
TUNOMA	0.00
PAID	<b>0.</b> 00
Bal	
Due	,

#### TOWN OF READSBORO TAX YEAR 023-2024

PAYMEI 10/2023 WNER 1	3	DUE
WNER 1		
	1AN	Œ
WILLIAM	I H	
PARCEL	I	D
.043		
		0.00
		0.00
	PARCEL	PARCEL I

#### TOWN OF READSBORO **TAX YEAR**023-2024

3RI	PAYMENT DUE				
03.	/10/2024				
	OWNER NAME				
HUBBELL	WILLIAM H				
	PARCEL ID				
ALPS01	ALPS010.043				
AMOUNT					
DUE					
AMOUNT	0.00				
PAID	0.00				
Bal					
Due					

<b>4</b> TH	PAYMENT	DUE
05	/10/2024	
0	WNER NAM	2
HUBBELL	WILLIAM H	
	PARCEL II	)
ALPS010	.043	
TRUOMA		
DUE		
AMOUNT		0.00
PAID		0.00
Bal		
Due		









## TOWN OF READSBORO

### PO BOX 187

### READSBORO VT 05350 clerk@readsborovt.org (802) 423-5405

Turn over to the new owner if you have sold this property.

 PARCEL ID
 BILL DATE
 TAX YEAR

 ALPS010.032
 07/18/2023
 2023-2024

TAXES UNPAID AFTER THE DUE DATE ARE DELINQUENT. MAXIMUM INTEREST AS ALLOWED BY LAW WILL BE CHARGED IN ADDITION TO A COLLECTORS FEE OF 8%. YOUR COOPERATION IS GREATLY APPRECIATED.

Description: LAND & DWELLING Location: 343 LEBENSDORF LANE

TAX BILL

HURLBURT KENNETH J
343 LEBENSDORF LANE
READSBORO VT 05350

HOUSESITE TAX INFORMATION
SPAN # 513-161-10381 SCL CODE: 161
TOTAL PARCEL ACRES 1.20
HOUSESITE VALUE 107,500
HOUSESITE EDUCATION TAX 1,422.98
HOUSESITE MUNICIPAL TAX 1,106.38
HOUSESITE TOTAL TAX 2,529.36

FOR INCOME TAX PURPOSES

	ASSESSED VA	LUE		HOMESTE	AD	
REAL		107,500		107,500		
TOTAL TAXABLE	E VALUE	107,500		107,500		
GRAND LIST	VALUES	1,075.00		1,075.00		
TAX RATE NAME	MUNICIPAL TA	XES x GRAND LIST =	TAXES	TAX RATE NAME	EDUCATION TAXES  TAX RATE * GRAND LIST = T	AXES
Municipal Local Agreement	1.0189 0.0103	x1,075.00= x1,075.00=	1,095.31 11.07	HOMESTEAD EDUCATION	3,000	122.98
					rse side for education calculation information.	
				Payments	TOTAL EDUCATION TAX 1,4	22.98
				1 09/10/2023	EDUCATION STATE PAYMENT EDUCATION NET TAX DUE	
				2 12/10/2023	TAX SUMMARY Municipal + Education	
	TOTAL MUNI		1,106.38	3 03/10/2024	TOTAL TAX 2,52	9.36
A	MUNICIPAL STAT MUNICIPAL NE			4 05/10/2024	TOTAL STATE PAYMENT TOTAL NET TAX DUE	

#### DETACH THE STUBS BELOW AND RETURN WITH YOUR PAYMENT

## TOWN OF READSBORO TAX YEAR 023-2024

1ST	PAYMENT	DUE						
09/1	10/2023							
OWNER NAME								
HURLBURT	KENNETH J							
1	PARCEL II	)						
ALPS010.	032							
AMOUNT								
DUE								
TUONA		0.00						
PAID		0.00						
Bal								
Due								

## TOWN OF READSBORO TAX YEAR 023-2024

IA	A IEAR 023-2024							
2NE	PAYMENT DUE							
12/10/2023								
OWNER NAME								
HURLBURT KENNETH J								
	PARCEL ID							
ALPS010.032								
AMOUNT								
DUE								
TUUOMA	0.00							
PAID	L							
Bal								
Due								

## TOWN OF READSBORO TAX YEAR023-2024

3RI	PAYMENT DUE
03.	/10/2024
	OWNER NAME
HURLBUR	T KENNETH J
	PARCEL ID
ALPS01	0.032
AMOUNT	
DUE	
AMOUNT	0.00
PAID	0.00
Bal	
Due	
`	

## TOWN OF READSBORO TAX YEAR 2023-2024

<b>4</b> TH	PAYMEN	T DUE							
05/10/2024									
OWNER NAME									
HURLBURT	KENNETH	J							
	PARCEL	ID							
ALPS010.	.032								
TRUOMA									
DUE									
AMOUNT		0.00							
PAID		0.00							
Bal									
Due									











## TOWN OF READSBORO

## PO BOX 187

READSBORO VT 05350 clerk@readsborovt.org (802) 423-5405

Turn over to the new owner if you have sold this property.

PARCEL ID BILL DATE TAX YEAR T14X515. 07/18/2023 2023-2024

TAXES UNPAID AFTER THE DUE DATE ARE DELINQUENT. MAXIMUM INTEREST AS ALLOWED BY LAW WILL BE CHARGED IN ADDITION TO A COLLECTORS FEE OF 8%. YOUR COOPERATION IS GREATLY APPRECIATED.

Description: LAND

Location: WEST HILL DR

TAX BILL

ICELAND MICHAEL J 24 MAYLAND STREET PORTLAND ME 04103

SCL CODE: 161 SPAN # 513-161-10578 TOTAL PARCEL ACRES 13.01

FOR INCOME TAX PURPOSES

	ASSESSED VA	LUE				NONHOMESTEAD	
REAL		44,200				44,200	
TOTAL TAXABLE	VALUE	44,200				44,200	
GRAND LIST	VALUES	442.00				442.00	
	MUNICIPAL T	AXES			EDUCA	TION TAXES	
TAX RATE NAME	TAX RATE	x GRAND LIST =	TAXES	TAX RATE NAME	TAX RA	TE x GRAND LIST =	TAXES

MUNICIPAL TAXES							EDUCATION TAXES								
TAX RATE NAME		x GRAND	LIST =	TAXES	TAX	RATE	NAME	7		RATE			LIST	=	TAXES
Municipal Local Agreement	1.0189 0.0103		12.00= 12.00=	450.33 4.55		OMESTE	AD EDU	JCATION	1	1.4391		X.	442.00=	:	636.08
								erse side f calculation							
						Payme	nts	TC	TAL	EDUC	CATIO	ON T	'AX		636.08
					1	09/	10/202			STA:					
					2	12/	10/202	:3		11	AX S	SUMN	<b>IARY</b>		
					2	00.7	10/000	4	Mu	nici	pal	+ E	Educa	tion	
	TOTAL MUNIC	CIPAL TA	AX	454.88	3	03/	10/202	.4		TOTA	AL TA	XA		1	,090.96
MU	JNICIPAL STAT	E PAYMEI	NT		4	05/	10/202	TOTAL	STA	TE P	AYME	NT			
	MUNICIPAL NET	TAX DU	JE					TOTA	L N	ET TA	AX DI	UE			

#### DETACH THE STUBS BELOW AND RETURN WITH YOUR PAYMENT

#### TOWN OF READSBORO **TAX YEAR** 023-2024

1ST PAYMENT DUE 09/10/2023 OWNER NAME ICELAND MICHAEL J PARCEL ID T14X515. TUUOMA DUE THUUNA 0.00 PAID Bal Due

## TOWN OF READSBORO

**TAX YEAR** 023-2024

2NE	PAYMENT DUE						
12/	10/2023						
	OWNER NAME						
ICELANI	MICHAEL J						
	PARCEL ID						
T14X515.							
AMOUNT							
DUE							
AMOUNT	0.00						
PAID							
Bal	_						
Due							

## TOWN OF READSBORO

TAX YEAR023-2024

3RI	PAYMENT	DUE
03.	/10/2024	
	OWNER NAM	Œ
ICELAND	MICHAEL J	
	PARCEL I	D
T14X51	5.	
AMOUNT		
DUE		
AMOUNT		0.00
PAID		0.00
Bal		
Due		

<b>4</b> TH	PAYMENT	DUE
05.	/10/2024	
C	WNER NAM	2
ICELAND	MICHAEL J	
	PARCEL II	)
T14X515.		
AMOUNT		
DUE		
AMOUNT		0.00
PAID		0.00
Bal		
Due		









## TOWN OF READSBORO

## PO BOX 187

## READSBORO VT 05350 clerk@readsborovt.org (802) 423-5405

Turn over to the new owner if you have sold this property.

 PARCEL ID
 BILL DATE
 TAX YEAR

 T01X770.
 07/18/2023
 2023-2024

TAXES UNPAID AFTER THE DUE DATE ARE DELINQUENT. MAXIMUM INTEREST AS ALLOWED BY LAW WILL BE CHARGED IN ADDITION TO A COLLECTORS FEE OF 8%. YOUR COOPERATION IS GREATLY APPRECIATED.

Description: LAND & DWELLING

TAX BILL

Location: 39 GB DRIVE

INFANTINO MARY 6 E SLOPE RD BAYVILLE NY 11709 
 SPAN # 513-161-10093
 SCL CODE: 161

 TOTAL PARCEL ACRES
 0.65

FOR INCOME TAX PURPOSES

		TON TINGGILL TIME TONG OBLE
ASSESSED VA	LUE	NONHOMESTEAD
REAL	66,300	66,300
TOTAL TAXABLE VALUE	66,300	66,300
GRAND LIST VALUES	663.00	663.00
MINITOTDAT, T	AYES	EDUCATION TAXES

MUNICIPAL TAXES						EDUCATION TAXES							
TAX RATE NAME	TAX RATE	x GRAND	LIST =	TAXES	TAX	RATE	NAME	T	AX RA	TE 2	k GRAI	ND LIST =	TAXES
Municipal	1.0189	x6	63.00=	675.53									
Local Agreement	0.0103	x6	63.00=	6.83	NONHO	MESTE	AD EDU	CATION	1.4	391		x663.00=	954.12
						-		erse side f calculatio			-		
					- 1	Payme	nts	TO	TAL E	DUCA	TION	TAX	954.12
					1	09/	10/202	3 EDUCAT	ION S	TATE	PAY	MENT	
								EDUC.	ATION	NET	TAX	DUE	
					2	12/	10/202	3		ΠĄ	X SU	MMARY	
									Muni	cipa	al +	Educat	cion
	TOTAL MUNI	CTDAT M	AV.	682.36	3	03/	10/202	4	T	OTAL	TAX		1,636.48
v	TOTAL MONI UNICIPAL STA			002.50	4			TOTAL	STATE	PAY	MENT		
М					4	05/	10/202		L NET	TTA V	שוות		
	MUNICIPAL NE	T TAX D	OE					IOIA	T WEI	THY	DOE		

#### DETACH THE STUBS BELOW AND RETURN WITH YOUR PAYMENT

## TOWN OF READSBORO TAX YEAR 023-2024

$\overline{}$					
1ST_	PAYMENT DUE				
09/10/2023					
(	OWNER NAME				
INFANTIN	O MARY				
	PARCEL ID				
T01X770.					
AMOUNT					
DUE					
THUOMA	0.00				
PAID	0.00				
Bal					
Due					

## TOWN OF READSBORO TAX YEAR 023-2024

2NE	PAYMENT DUE					
12/	12/10/2023					
	OWNER NAME					
INFANT	INO MARY					
	PARCEL ID					
T01X770	).					
AMOUNT						
DUE						
AMOUNT	0.00					
PAID	0.00					
Bal						
Due						

## TOWN OF READSBORO TAX YEAR023-2024

3RI	PAYMENT DUE					
03,	03/10/2024					
	OWNER NAME					
INFANTI	NO MARY					
	PARCEL ID					
T01X77	T01X770.					
AMOUNT						
DUE						
AMOUNT	0.00					
PAID	0.00					
Bal						
Due						

## TOWN OF READSBORO TAX YEAR 2023-2024

<b>4</b> TH	PAYMENT DUE				
05/10/2024					
O	WNER NAME				
INFANTIN	O MARY				
	PARCEL ID				
T01X770.	,				
AMOUNT					
DUE					
TRUOMA	0.00				
PAID	0.00				
Bal					
Due					









## TOWN OF READSBORO

### PO BOX 187

### READSBORO VT 05350 clerk@readsborovt.org (802) 423-5405

Turn over to the new owner if you have sold this property.

PARCEL ID BILL DATE TAX YEAR T01X850. 07/18/2023 2023-2024

TAXES UNPAID AFTER THE DUE DATE ARE DELINQUENT. MAXIMUM INTEREST AS ALLOWED BY LAW WILL BE CHARGED IN ADDITION TO A COLLECTORS FEE OF 8%. YOUR COOPERATION IS GREATLY APPRECIATED.

Description: LAND & DWELLING Location: 1603 VT ROUTE 100

TAX BILL

IRACE JAMES L IRACE KRISTEN 1603 ROUTE 100 READSBORO VT 05350

HOUSESITE TAX INFORMATION SPAN # 513-161-10543 SCL CODE: 161 TOTAL PARCEL ACRES 1.75 HOUSESITE VALUE 197,200 HOUSESITE EDUCATION TAX 2,610.34 HOUSESITE MUNICIPAL TAX 2,029.58 HOUSESITE TOTAL TAX 4,639.92

FOR INCOME TAX PURPOSES

	ASSESSED VA	LUE		HOMESTEA	D		
REAL		197,200		197,200			
TOTAL TAXAB	LE VALUE	197,200		197,200			
GRAND LIS	T VALUES	1,972.00		1,972.00			
TAX RATE NAME	MUNICIPAL TA TAX RATE	XES x GRAND LIST =	TAXES	TAX RATE NAME	EDUCATIO TAX RATE	N TAXES x GRAND LIST =	TAXES
Municipal Local Agreement	1.0189 0.0103	x1,972.00= x1,972.00=	2,009.27 20.31	HOMESTEAD EDUCATIO	DN 1.3237	x1,972.00=	2,610.34
				tax rate c	se side for educati alculation informat	ion.	2 (10 24
				Payments	TOTAL EDUC		2,610.34
				1 09/10/2023	EDUCATION NE		
				2 12/10/2023		AX SUMMARY	
	TOTAL MUNI	CIPAL TAX	2,029.58	3 03/10/2024		pal + Educati L TAX	911 4,639.92
	MUNICIPAL STAT MUNICIPAL NE			4 05/10/2024	TOTAL STATE PA		

#### DETACH THE STUBS BELOW AND RETURN WITH YOUR PAYMENT

#### TOWN OF READSBORO **TAX YEAR** 023-2024

1ST	PAYMENT DUE				
09/1	09/10/2023				
(	OWNER NAME				
IRACE JA	MES L				
	PARCEL ID				
T01X850.					
AMOUNT					
DUE					
TOUNT	0.00				
PAID	0.00				
Bal					
Due					

#### TOWN OF READSBORO TAX YEAR 023-2024

$\overline{}$	$\overline{}$			
2NE	PAYMENT DUE			
12/	10/2023			
	OWNER NAME			
IRACE (	JAMES L			
PARCEL ID				
T01X850.				
AMOUNT				
DUE				
TRUOMA	0.00			
PAID				
Bal				
Due				

#### TOWN OF READSBORO **TAX YEAR**023-2024

3RI	PAYMENT DUE				
03/10/2024					
	OWNER NAME				
IRACE J	AMES L				
	PARCEL ID				
T01X85	0.				
AMOUNT					
DUE					
AMOUNT	0.00				
PAID	0.00				
Bal					
Due					

<b>4</b> TH	PAYMENT	DUE `			
05/10/2024					
C	WNER NAM	C.			
IRACE JA	MES L				
	PARCEL II	)			
T01X850.	,				
AMOUNT					
DUE					
AMOUNT		0.00			
PAID		0.00			
Bal					
Due					











## TOWN OF READSBORO

## PO BOX 187

## READSBORO VT 05350 clerk@readsborovt.org (802) 423-5405

Turn over to the new owner if you have sold this property.

PARCEL ID	BILL DATE	TAX YEAR
T29X220.	07/18/2023	2023-2024

TAXES UNPAID AFTER THE DUE DATE ARE DELINQUENT. MAXIMUM INTEREST AS ALLOWED BY LAW WILL BE CHARGED IN ADDITION TO A COLLECTORS FEE OF 8%. YOUR COOPERATION IS GREATLY APPRECIATED.

Description: LAND & CAMP Location: 269 BAILEY HILL RD

TAX BILL

JANOVSKY STANLEY A SR JANOVSKY NANCY L BOX 62 BRICKHOUSE RD WHITINGHAM VT 05361

TOTAL MUNICIPAL TAX

MUNICIPAL STATE PAYMENT

MUNICIPAL NET TAX DUE

 SPAN # 513-161-10387
 SCL CODE: 161

 TOTAL PARCEL ACRES
 127.00

FOR INCOME TAX PURPOSES

(	ASSESSED VA	LUE					NONHOMESTEAD	Ì
REAL		162,800					162,800	
TOTAL TAXABLE	VALUE	162,800					162,800	
GRAND LIST V	<b>VALUES</b>	1,628.00					1,628.00	
	MUNICIPAL T	AXES			ED	UCATIO	N TAXES	
TAX RATE NAME	TAX RATE	x GRAND LIST =	TAXES	TAX RATE NAME	TAX	RATE	x GRAND LIST =	TAXES
Municipal Local Agreement	1.0189 0.0103	x1,628.00= x1,628.00=	1,658.74 16.77	NONHOMESTEAD EDUCATION		1.4391	x1,628.00=	2,342.85
				See reverse sido tax rate calcula				
				- Dormont a	т∩та	r. EDIIC	אַייר אין דער	2.342.85

09/10/2023 EDUCATION STATE PAYMENT
EDUCATION NET TAX DUE

12/10/2023 TAX SUMMARY

TOTAL STATE PAYMENT

TOTAL NET TAX DUE

Municipal + Education

TOTAL TAX

DETACH THE STUBS BELOW AND RETURN WITH YOUR PAYMENT

1,675.51

## TOWN OF READSBORO TAX YEAR 023-2024

_		
1ST	PAYMENT	DUE
09/1	.0/2023	
C	WNER NAM	Œ
JANOVSKY	STANLEY A	SR
1	PARCEL II	)
T29X220.		
AMOUNT		
DUE		
TRUOMA		0.00
PAID		<b>0.00</b>
Bal		
Due		

## TOWN OF READSBORO TAX YEAR 023-2024

2NE	PAYMENT DUE						
12/	12/10/2023						
	OWNER NAME						
JANOVSKY STANLEY A SR							
	PARCEL ID						
T29X220.							
AMOUNT							
DUE							
AMOUNT	0.00						
PAID							
Bal							
Due							

## TOWN OF READSBORO TAX YEAR023-2024

03/10/2024

05/10/2024

3RI	PAYMENT DUE
03,	/10/2024
	OWNER NAME
JANOVSK	Y STANLEY A SR
	PARCEL ID
T29X22	0.
AMOUNT	
DUE	
AMOUNT	0.00
PAID	0.00
Bal	
Due	

## TOWN OF READSBORO TAX YEAR 2023-2024

4,018.36

4TH	PAYMENT DUE
05	/10/2024
0	WNER NAME
JANOVSKY	STANLEY A SR
	PARCEL ID
T29X220	,
TRUOMA	
DUE	
AMOUNT	0.00
PAID	0.00
Bal	
Due	









## TOWN OF READSBORO

## PO BOX 187

## READSBORO VT 05350 clerk@readsborovt.org (802) 423-5405

Turn over to the new owner if you have sold this property.

PARCEL ID BILL DATE TAX YEAR VGLN603. 07/18/2023 2023-2024

TAXES UNPAID AFTER THE DUE DATE ARE DELINQUENT. MAXIMUM INTEREST AS ALLOWED BY LAW WILL BE CHARGED IN ADDITION TO A COLLECTORS FEE OF 8%. YOUR COOPERATION IS GREATLY APPRECIATED.

Description: LAND & DWELLING

TAX BILL

Location: 69 GLEN AVE

JARACZEWSKI STEPHEN JARACZEWSKI JANET J. 601 PIERMONT RD DEMAREST NJ 07627

SPAN # 513-161-10388 SCL CODE: 161 TOTAL PARCEL ACRES 0.52

FOR INCOME TAX PURPOSES

ASSESSED V	ALUE	NONHOMESTEAD
REAL	192,000	192,000
TOTAL TAXABLE VALUE	192,000	192,000
GRAND LIST VALUES	1,920.00	1,920.00

	MINITOTENT H	3 V T C						1717	TTO A M T O	AT MASSM	_	$\longrightarrow$
<b>,</b>	MUNICIPAL T								DUCATIO			
TAX RATE NAME	TAX RATE	x GRAND	LIST =	TAXES	TAX	RATE	NAME	TAX	RATE	x GRA	ND LIST =	TAXES
Municipal	1.0189	x1,9	20.00=	1,956.27								
Local Agreement	0.0103		20.00=		NONH	OMESTE	AD EDU	JCATION	1.4391	x	1,920.00=	2,763.07
-											,	,
								erse side for				
						ta	x rate	calculation	informat	cion.		
						Payme	nts	TOTA	L EDUC	CATION	TAX	2,763.07
					1	09/	10/202	EDUCATIO	N STAT	CE PAY	MENT	
								EDUCAT	ION NE	TAX	DUE	
					_							
					2	12/	10/202	23	11	AX SU	MMARY	
								M	lunici	pal +	Educat	ion
					3	03/	10/202			L TAX		4,739.12
	TOTAL MUNI	CIPAL T	AX	1,976.05					IOIA	TT IAV		4,739.12
м	UNICIPAL STAT	TE PAYME	NT		4	05/	10/202	TOTAL ST	TATE PA	AYMENT		
					-	05/	10/202					
•	MUNICIPAL NE	TAX D	UE					TOTAL	NET TA	X DUE		

#### DETACH THE STUBS BELOW AND RETURN WITH YOUR PAYMENT

#### TOWN OF READSBORO **TAX YEAR** 023-2024

1ST	PAYMENT DUE					
09/2	09/10/2023					
(	OWNER NAME					
JARACZEWSKI STEPHEN						
:	PARCEL ID					
VGLN603.						
AMOUNT						
DUE						
TOUOMA	0.00					
PAID	0.00					
Bal						
Due	,					

#### TOWN OF READSBORO TAX YEAR 023-2024

$\overline{}$							
2ND	PAYMENT DUE						
12/	12/10/2023						
	OWNER NAME						
JARACZI	JARACZEWSKI STEPHEN						
	PARCEL ID						
VGLN603	VGLN603.						
AMOUNT							
DUE							
AMOUNT	0.00						
PAID	0.00						
Bal							
Due							

#### TOWN OF READSBORO **TAX YEAR**023-2024

3RI	PAYMENT DUE
03,	/10/2024
	OWNER NAME
JARACZE	WSKI STEPHEN
	PARCEL ID
VGLN60	3.
AMOUNT	
DUE	
AMOUNT	0.00
PAID	0.00
Bal	
Due	

<b>4</b> TH	PA	YME	T	DUE `			
05,	05/10/2024						
C	WNE	R N	AMI	C			
JARACZEW	SKI	STEP	HEN				
	PAR	CEL	II	)			
VGLN603.							
AMOUNT							
DUE							
AMOUNT				0.00			
PAID				0.00			
Bal							
Due							









## TOWN OF READSBORO

### PO BOX 187

## READSBORO VT 05350 clerk@readsborovt.org (802) 423-5405

Turn over to the new owner if you have sold this property.

 PARCEL ID
 BILL DATE
 TAX YEAR

 ALPS080.062
 07/18/2023
 2023-2024

TAXES UNPAID AFTER THE DUE DATE ARE DELINQUENT. MAXIMUM INTEREST AS ALLOWED BY LAW WILL BE CHARGED IN ADDITION TO A COLLECTORS FEE OF 8%. YOUR COOPERATION IS GREATLY APPRECIATED.

Description: LAND

Location: HEARTWELLVILLE VIEW DR

TAX BILL

JEBB FLYNN C.

22 POWDERHOUSE TERRACE SOMERVILLE MA 02144-0000 
 SPAN # 513-161-10756
 SCL CODE: 161

 TOTAL PARCEL ACRES
 1.00

FOR INCOME TAX PURPOSES

ASSESSED V	ALUE	NONHOMESTEAD
REAL	12,000	12,000
TOTAL TAXABLE VALUE	12,000	12,000
GRAND LIST VALUES	120.00	120.00
MUNICIPAL	カンセク	EDUCATION TAYES

	MUNICIPAL T	AXES							EDUCATI	ON TAX	ES		$\overline{}$
TAX RATE NAME	TAX RATE	x GRAND	LIST =	TAXES	TAX	RATE	NAME	T	AX RATE	x GR	AND LIST	=	TAXES
Municipal Local Agreement	1.0189 0.0103		20.00= 20.00=	122.23 1.24		OMESTE	AD EDU	CATION	1.439	1	x120.00	=	172.69
								erse side fo calculation					
						Payme	nts	TO	AL EDU	CATIO	N TAX		172.69
					1	09/	10/202	3 EDUCAT:	ON STA	TE PA	YMENT		
								EDUC	ATION N	ET TA	X DUE		
					2	12/	10/202	3		TAX S	UMMARY		
									Munic	ipal	+ Educa	ation	
				100 47	3	03/	10/202	4	TOT	AL TA	K		296.16
	TOTAL MUNI			123.47	_			TOTAL S	STATE E	AYMEN	т		
MU	JNICIPAL STAT				4	05/	10/202	4					
	MUNICIPAL NE	ET TAX D	UE					TOTAL	L NET 1	AX DU.	E		

#### DETACH THE STUBS BELOW AND RETURN WITH YOUR PAYMENT

## TOWN OF READSBORO TAX YEAR 023-2024

1ST PAYMENT DUE

09/10/2023

OWNER NAME

JEBB FLYNN C.

PARCEL ID

ALPS080.062

AMOUNT
DUE

AMOUNT
PAID

Bal

## TOWN OF READSBORO

**TAX YEAR** 023-2024

2NE	PAYMENT DUE						
12/10/2023							
	OWNER NAME						
JEBB FI	LYNN C.						
	PARCEL ID						
ALPS080	0.062						
AMOUNT							
DUE							
TRUOMA	0.00						
PAID							
Bal							
Due							

## TOWN OF READSBORO

**TAX YEAR**023-2024

`
DUE '
Æ
D
0.00
0.00

## **TOWN OF READSBORO TAX YEAR** 2023-2024

<b>4</b> TH	PAYN	ÆNT	DUE
05,	/10/2	024	
	WNER	NAM	C
JEBB FLY	NN C.		
	PARCE	EL II	)
ALPS080.	.062		
AMOUNT			
DUE			
AMOUNT			0.00
PAID			0.00
Bal			
Due			



Due







## TOWN OF READSBORO

## PO BOX 187

### READSBORO VT 05350 clerk@readsborovt.org (802) 423-5405

Turn over to the new owner if you have sold this property.

PARCEL ID	BILL DATE	TAX YEAR
T05X300.	07/18/2023	2023-2024

TAXES UNPAID AFTER THE DUE DATE ARE DELINQUENT. MAXIMUM INTEREST AS ALLOWED BY LAW WILL BE CHARGED IN ADDITION TO A COLLECTORS FEE OF 8%. YOUR COOPERATION IS GREATLY APPRECIATED.

Description: LAND & CAMP

TAX BILL

Location: 122 TH 5

JERARD SCOTT D
JERARD MICHELE L
27 BROOKSIDE AVENUE
WYNANTSKILL NY 12198

 SPAN # 513-161-10529
 SCL CODE: 161

 TOTAL PARCEL ACRES
 7.48

FOR INCOME TAX PURPOSES

		1011 11100111 1111 1 0111 0010
ASSESSED VA	LUE	NONHOMESTEAD
REAL	57,500	57,500
TOTAL TAXABLE VALUE	57,500	57,500
GRAND LIST VALUES	575.00	575.00

	MUNICIPAL TA	XES						El	UCATION	TAXE	s	
TAX RATE NAME		x GRAND	LIST =	TAXES	TAX	RATE	NAME		RATE		ND LIST	= TAXES
Municipal Local Agreement	1.0189 0.0103		75.00= 75.00=	585.84 5.92		OMESTE	AD EDU	JCATION	1.4391		x575.00=	827.4
								erse side for calculation				
						Payme	nts	TOTA	L EDUC	ATION	TAX	827.4
					1	09/	10/202		N STAT			
					2	12/	10/202	3	пV	X SU	MMARY	
									lunici	al +	Educat	tion
	TOTAL MUNI	CIPAL T	AX	591.76	3	03/	10/202	4	TOTA	L TAX		1,419.2
M	JNICIPAL STAT	E PAYME	NT		4	05/	10/202	TOTAL ST	ATE PA	YMENT		
	MUNICIPAL NE	T TAX D	UE					TOTAL	NET TA	X DUE		

#### DETACH THE STUBS BELOW AND RETURN WITH YOUR PAYMENT

## TOWN OF READSBORO TAX YEAR 023-2024

1ST	PAYMENT DUE
09/	10/2023
	OWNER NAME
JERARD	SCOTT D
	PARCEL ID
T05X300	
AMOUN	
DUE	
THUOMA	343.22
PAID	343.22
Bal	
Due	

## TOWN OF READSBORO TAX YEAR 023-2024

2NE	PAYMENT DUE
12/	10/2023
	OWNER NAME
JERARD	SCOTT D
	PARCEL ID
T05X300	).
AMOUNT	
DUE	
AMOUNT	0.00
PAID	0.00
Bal	
Due	

## TOWN OF READSBORO TAX YEAR023-2024

3RI	PAYMEN	T DUE
03,	/10/2024	
	OWNER N	AME
JERARD	SCOTT D	
	PARCEL	ID
T05X30	0.	
AMOUNT		
DUE		
AMOUNT		0.00
PAID		0.00
Bal		
Due		,

# TOWN OF READSBORO TAX YEAR 2023-2024

<b>4TH</b>	PAYMEN	T DUE				
05,	/10/202	4				
C	OWNER NAME					
JERARD	SCOTT D					
	PARCEL	ID				
T05X300.						
AMOUNT						
DUE						
AMOUNT		0.00				
PAID		0.00				
Bal						
Due						











## TOWN OF READSBORO

### PO BOX 187

### READSBORO VT 05350 clerk@readsborovt.org (802) 423-5405

Turn over to the new owner if you have sold this property.

 PARCEL ID
 BILL DATE
 TAX YEAR

 VTNL051.
 07/18/2023
 2023-2024

TAXES UNPAID AFTER THE DUE DATE ARE DELINQUENT. MAXIMUM INTEREST AS ALLOWED BY LAW WILL BE CHARGED IN ADDITION TO A COLLECTORS FEE OF 8%. YOUR COOPERATION IS GREATLY APPRECIATED.

Description: LAND & DWELLING

TAX BILL

Location: 363 TUNNEL ST

JILLSON MARTHA M

**BOX 193** 

READSBORO VT 05350

HOUSESITE TAX INFORMATION

SPAN # 513-161-10389 SCL CODE: 161

TOTAL PARCEL ACRES 0.07

HOUSESITE VALUE 91,600 HOUSESITE EDUCATION TAX 1,212.51

HOUSESITE MUNICIPAL TAX 942.73

HOUSESITE TOTAL TAX 2,155.24

GRAND LIST	VALUES													
	MUNICIPAL T	AXES						E	DUCA	TION	1 TAX	ES		
TAX RATE NAME	TAX RATE	x GRAND	LIST =	TAXES	TAX	RATE	NAME	TA	X RA	TE	x GR	AND L	IST =	TAXES
Municipal Local Agreement	1.0189 0.0103		16.00= 16.00=	933.30 9.43		STEAD	EDUCAT	ION	1.3	237		x916	5.00=	1,212.51
								erse side for calculation						
						Payme	ents	TOTA	AL E	DUC	ATIO	KAT N	3	1,212.51
					1	09/	10/2023	EDUCATION EDUCA!						
					2	12/	10/2023	_	_			UMMA		
				040.72	3	03/	10/2024				L TAX		ucati	on 2,155.24
	TOTAL MUN			942.73				TOTAL S	TATE	PA	YMEN	т		·
М	UNICIPAL STA				4	05/	10/2024	4						
	MUNICIPAL N	ET TAX D	UE					TOTAL	NET	TA	x DU	E		

#### DETACH THE STUBS BELOW AND RETURN WITH YOUR PAYMENT

TOWN OF READSBORO
TAX YEAR 023-2024

_		
1ST_	PAYMENT	DUE
09/1	L0/2023	
(	WNER NAM	Œ
JILLSON	MARTHA M	
]	PARCEL I	D
VTNL051.		
AMOUNT		
DUE		
TRUOMA		0.00
PAID		<b>0.00</b>
Bal		
Due		

TOWN OF READSBORO
TAX YEAR 023-2024

2ND	PAYMENT DUE
12/	10/2023
	OWNER NAME
JILLSON	MARTHA M
	PARCEL ID
VTNL051	
TRUDOMA	
DUE	
TRUDOMA	0.00
PAID	
Bal	
Due	

TOWN OF READSBORO
TAX YEAR023-2024

3RI	PAYMENT DUE							
03/10/2024								
	OWNER NAME							
JILLSON MARTHA M								
	PARCEL ID							
VTNL05	1.							
AMOUNT								
DUE								
AMOUNT	0.00							
PAID	0.00							
Bal								
Due								

( 4TH	PAYMENT	DUE							
05/10/2024									
OWNER NAME									
JILLSON	MARTHA M								
	PARCEL ID								
VTNL051									
AMOUNT									
DUE									
AMOUNT		0.00							
PAID		0.00							
Bal									
Due									









## TOWN OF READSBORO

#### PO BOX 187

### READSBORO VT 05350 clerk@readsborovt.org (802) 423-5405

Turn over to the new owner if you have sold this property.

2,134.08

PARCEL ID BILL DATE TAX YEAR VSCL217. 07/18/2023 2023-2024

TAXES UNPAID AFTER THE DUE DATE ARE DELINQUENT. MAXIMUM INTEREST AS ALLOWED BY LAW WILL BE CHARGED IN ADDITION TO A COLLECTORS FEE OF 8%. YOUR COOPERATION IS GREATLY APPRECIATED.

Description: LAND & DWELLING

TAX BILL

Location: 63 SCHOOL ST

JOHNSON BONNIE L

**BOX 266** 

READSBORO VT 05350

HOUSESITE TAX INFORMATION

SPAN # 513-161-10392 SCL CODE: 161

0.08 TOTAL PARCEL ACRES HOUSESITE VALUE 90,700

HOUSESITE EDUCATION TAX 1,200.60

HOUSESITE MUNICIPAL TAX 933.48 HOUSESITE TOTAL TAX

FOR INCOME TAX PURPOSES

	ASSESSED VALUE	2		HOMEST	<b>FEA</b> D			
REAL		90,700		90,700				
TOTAL TAXABLE	VALUE	90,700		90,700				
GRAND LIST	VALUES	907.00		907.00				
TAX RATE NAME	MUNICIPAL TAXE TAX RATE x	S GRAND LIST =	TAXES	TAX RATE NAME		UCATION TAX RATE x GR	ES AND LIST =	TAXES
Municipal Local Agreement	1.0189 0.0103	x907.00= x907.00=	924.14 9.34	HOMESTEAD EDUCA	ATION	1.3237	x907.00=	1,200.60
					everse side for te calculation i			
				Payments	TOTA	L EDUCATIO	N TAX	1,200.60
				1 09/10/20	323	N STATE PA ION NET TA		
				2 12/10/20			UMMARY + Educatio	on
	TOTAL MUNICI		933.48	3 03/10/20	024	TOTAL TAX	x	2,134.08
М	UNICIPAL STATE MUNICIPAL NET			4 05/10/20	024	NET TAX DU		

#### DETACH THE STUBS BELOW AND RETURN WITH YOUR PAYMENT

TOWN OF READSBORO TAX YEAR 023-2024

1ST PAYMENT DUE 09/10/2023 OWNER NAME JOHNSON BONNIE L PARCEL ID VSCL217. TUUOMA DUE TUUOMA 0.00 PAID Bal Due

TOWN OF READSBORO

**TAX YEAR** 023-2024

2ND PAYMENT DUE 12/10/2023 OWNER NAME JOHNSON BONNIE L PARCEL ID VSCL217. AMOUNT DUE THUUMA 0.00 PAID Bal Due

TOWN OF READSBORO **TAX YEAR**023-2024

3RD PAYMENT DUE 03/10/2024 OWNER NAME JOHNSON BONNIE L PARCEL ID VSCL217. AMOUNT DUE AMOUNT 0.00 PAID Bal Due

4TH	PAYME	ENT	DUE	
05.	/10/20	24		
C	WNER 1	NAME	1	
JOHNSON	BONNIE	L		
	PARCEI	L ID	١	
VSCL217.				
AMOUNT				
DUE				
AMOUNT			0.00	
PAID			0.00	
Bal				
Due			_	_









## TOWN OF READSBORO

## PO BOX 187

### READSBORO VT 05350 clerk@readsborovt.org (802) 423-5405

Turn over to the new owner if you have sold this property.

PARCEL ID BILL DATE TAX YEAR T14X520. 07/18/2023 2023-2024

TAXES UNPAID AFTER THE DUE DATE ARE DELINQUENT. MAXIMUM INTEREST AS ALLOWED BY LAW WILL BE CHARGED IN ADDITION TO A COLLECTORS FEE OF 8%. YOUR COOPERATION IS GREATLY APPRECIATED.

Description: LAND & CAMP Location: 2166 WEST HILL DR

TAX BILL

JOHNSON DAVID JOHNSON DEBRA 75 CHAROLAIS WAY BURLINGTON CT 06013 SPAN # 513-161-10896 SCL CODE: 161 TOTAL PARCEL ACRES 12.46

FOR INCOME TAX PURPOSES

ASSESSED V	ALUE	NONHOMESTEAD
REAL	92,200	92,200
TOTAL TAXABLE VALUE	92,200	92,200
GRAND LIST VALUES	922.00	922.00
MUNICIDAL	スクセク	PRICATION TAYES

	MUNICIPAL T	AXES						E	DUCATIO	N TAXE	ES	
TAX RATE NAME	TAX RATE	x GRAND	LIST =	TAXES	TAX	RATE	NAME	TAX	K RATE	x GRA	AND LIST :	= TAXES
Municipal	1.0189	x9	22.00=	939.41								
Local Agreement	0.0103	x9	22.00=	9.50	NONHO	MESTE	AD EDU	CATION	1.4391		x922.00=	1,326.85
								erse side for calculation				
						Payme	nts	TOTA	L EDU	CATION	TAX	1,326.85
					1	09/	10/202	3 EDUCATIO	N STA	re Pay	MENT	
								EDUCAT	ION NI	ET TA	C DUE	
					2	12/	10/202	3	11	AX SU	JMMARY	
								M	funici	pal +	- Educat	cion
	TOTAL MUNI	CTDAT M	13 V	948.91	3	03/	10/202	4	TOT	L TAX	3	2,275.76
м	UNICIPAL STA			J10 <b>.</b> J1				TOTAL ST	TATE P	AYMENT	r	
M					4	05/	10/202	TOTAL	NET T	V DITE	7	
	MUNICIPAL NE	T TAX D	OE					TOTAL	NET TA	an DOE	•	

#### DETACH THE STUBS BELOW AND RETURN WITH YOUR PAYMENT

#### TOWN OF READSBORO **TAX YEAR** 023-2024

		$\overline{}$						
1ST	PAYMENT	DUE						
09/	10/2023							
OWNER NAME								
JOHNSON	DAVID							
PARCEL ID								
T14X520.								
AMOUNT								
DUE								
TUNOMA		0.00						
PAID		0.00						
Bal								
Due		,						

#### TOWN OF READSBORO **TAX YEAR** 023-2024

2NE	PAYMENT DUE
12/	10/2023
	OWNER NAME
JOHNSON	N DAVID
	PARCEL ID
T14X520	).
AMOUNT	
DUE	
TRUOMA	0.00
PAID	0.00
Bal	_
Due	

#### TOWN OF READSBORO **TAX YEAR**023-2024

3RI	PAYMENT DUE								
03,	03/10/2024								
	OWNER NAME								
JOHNSON	DAVID								
	PARCEL ID								
T14X52	0.								
AMOUNT									
DUE									
AMOUNT	0.00								
PAID	0.00								
Bal									
Due									

4TH	I PAYMENT	DUE							
05/10/2024									
OWNER NAME									
JOHNSON	DAVID								
	PARCEL I	D							
T14X520									
AMOUNT									
DUE									
TRUOMA		0.00							
PAID		0.00							
Bal									
Due									







## TOWN OF READSBORO

### PO BOX 187

## READSBORO VT 05350 clerk@readsborovt.org (802) 423-5405

Turn over to the new owner if you have sold this property.

PARCEL ID BILL DATE TAX YEAR ALPS080.031 07/18/2023 2023-2024

TAXES UNPAID AFTER THE DUE DATE ARE DELINQUENT. MAXIMUM INTEREST AS ALLOWED BY LAW WILL BE CHARGED IN ADDITION TO A COLLECTORS FEE OF 8%. YOUR COOPERATION IS GREATLY APPRECIATED.

Description: LAND

Location: HEARTWELLVILLE VIEW DR

TAX BILL

JOHNSON GUNNAR JOHNSON EILEEN 51 BRADLEY ROAD MADISON CT 06443 SPAN # 513-161-10391 SCL CODE: 161 TOTAL PARCEL ACRES 1.20

FOR INCOME TAX PURPOSES

ASSESSED	VALUE	NONHOMESTEAD
REAL	12,400	12,400
TOTAL TAXABLE VALUE	12,400	12,400
GRAND LIST VALUES	124.00	124.00

	MUNICIPAL T	AXES		•					EDUCA	TION	TAXES	5	
TAX RATE NAME	TAX RATE	x GRAND	LIST =	TAXES	TAX :	RATE	NAME	7	TAX RAT	ľE :	k GRAI	ND LIST =	TAXES
Municipal Local Agreement	1.0189 0.0103		24.00= 24.00=	126.31 1.28		MESTE	AD EDU	CATION	1.4	391		x124.00=	178.45
								erse side f calculatio					
					1	Payme	nts	TO	TAL E	DUCA	TION	TAX	178.45
					1		10/2023		TION S				
					2	12/1	10/2023		ATION			MMARY	
									Muni	cip	al +	Education	
	TOTAL MUNI	CIPAL T	'AX	127.59	3	03/1	10/2024	4	T	DTAL	TAX		306.04
М	UNICIPAL STAT	TE PAYME	ENT		4	05/1	10/2024	TOTAL	STATE	PAY	MENT		
	MUNICIPAL NE	ET TAX D	UE			,	,		L NET	TAX	DUE		

#### DETACH THE STUBS BELOW AND RETURN WITH YOUR PAYMENT

#### TOWN OF READSBORO **TAX YEAR** 023-2024

1ST PAYMENT DUE 09/10/2023 OWNER NAME JOHNSON GUNNAR PARCEL ID ALPS080.031 **AMOUNT** DUE THUUNA 0.00 PAID

## TOWN OF READSBORO

**TAX YEAR** 023-2024

2NE	PAYMENT DUE
12/	10/2023
	OWNER NAME
JOHNSON	N GUNNAR
	PARCEL ID
ALPS080	0.031
AMOUNT	
DUE	
TRUOMA	0.00
PAID	0.00
Bal	
Due	

## TOWN OF READSBORO

**TAX YEAR**023-2024

3RI	PAYMEN	T DUE
03.	/10/2024	1
	OWNER N	IAME
JOHNSON	GUNNAR	
	PARCEL	ID
ALPS08	0.031	
AMOUNT		
DUE		
AMOUNT		0.00
PAID		0.00
Bal		
Due		

## TOWN OF READSBORO **TAX YEAR** 2023-2024

4TH	PAYMENT	r due `
05	/10/2024	
	WNER NA	ME
JOHNSON	GUNNAR	
	PARCEL 1	[D
ALPS080	.031	
AMOUNT		
DUE		
AMOUNT		0.00
PAID		0.00
Bal		
Due		
	•	



Bal Due





## TOWN OF READSBORO

## PO BOX 187

## READSBORO VT 05350 clerk@readsborovt.org (802) 423-5405

Turn over to the new owner if you have sold this property.

PARCEL ID	BILL DATE	TAX YEAR
T09X250.	07/18/2023	2023-2024

TAXES UNPAID AFTER THE DUE DATE ARE DELINQUENT. MAXIMUM INTEREST AS ALLOWED BY LAW WILL BE CHARGED IN ADDITION TO A COLLECTORS FEE OF 8%. YOUR COOPERATION IS GREATLY APPRECIATED.

Description: LAND

Location: BOSLEY HILL RD

TAX BILL

JOHNSON ROY ROBIN PO BOX 403

WEST DOVER VT 05356-0403

SPAN # 513-161-10393 SCL CODE: 161 TOTAL PARCEL ACRES 11.00

FOR INCOME TAX PURPOSES

ASSESSED V	ALUE		NONHOMESTEAD
REAL	41,400		41,400
TOTAL TAXABLE VALUE	41,400		41,400
	,		41,400
GRAND LIST VALUES	414.00		414.00
MUNICIPAL	TAXES	EI	DUCATION TAXES

MUNICIPAL TAXES						EDUCATION TAXES							$\overline{}$	
TAX RATE NAME		x GRAND	LIST =	TAXES	TAX	RATE	NAME			RATE			IST =	TAXES
Municipal Local Agreement	1.0189 0.0103		14.00= 14.00=	421.83 4.26	NONHO	OMESTE	AD EDU	JCATION		1.4391		x41	4.00=	595.79
								erse side calculati						
						Payme	nts			EDUC				595.79
					1	09/	10/202			I STAT				
					2	12/	10/202	:3			AX S			
					3	03/	10/202	4	Μυ		pal L TA		ucati	on 1,021.88
	TOTAL MUNIC			426.09				TOTAL	STA					1,021.00
M	UNICIPAL STAT: MUNICIPAL NE'				4	05/	10/202	4		ET TA				

#### DETACH THE STUBS BELOW AND RETURN WITH YOUR PAYMENT

#### TOWN OF READSBORO **TAX YEAR** 023-2024

_		
1ST	PAYMENT	DUE
09/	10/2023	
(	OWNER NAM	E
JOHNSON	ROY ROBIN	
	PARCEL II	)
T09X250.		
AMOUNT		
DUE		
TRUOMA		0.00
PAID		0.00
Bal		
Due		,

#### TOWN OF READSBORO TAX YEAR 023-2024

2NE	PAYMENT DUE
12/	10/2023
	OWNER NAME
JOHNSON	N ROY ROBIN
	PARCEL ID
T09X250	).
AMOUNT	
DUE	
TRUOMA	0.00
PAID	
Bal	_
Due	

#### TOWN OF READSBORO **TAX YEAR**023-2024

3RI	PAYMENT DUE
03,	/10/2024
	OWNER NAME
JOHNSON	ROY ROBIN
	PARCEL ID
T09X25	0.
AMOUNT	
DUE	
AMOUNT	0.00
PAID	0.00
Bal	_
Due	

<b>4</b> TH	P	AYMEN'	Г	DUE					
05	/10	/2024							
OWNER NAME									
JOHNSON	ROY	ROBIN							
	PAI	RCEL :	IE	)					
T09X250									
TRUOMA									
DUE									
THUUMA				0.00					
PAID				0.00					
Bal									
Due									









## TOWN OF READSBORO

## PO BOX 187

### READSBORO VT 05350 clerk@readsborovt.org (802) 423-5405

Turn over to the new owner if you have sold this property.

PARCEL ID BILL DATE | TAX YEAR T31X300. 07/18/2023 2023-2024

TAXES UNPAID AFTER THE DUE DATE ARE DELINQUENT. MAXIMUM INTEREST AS ALLOWED BY LAW WILL BE CHARGED IN ADDITION TO A COLLECTORS FEE OF 8%. YOUR COOPERATION IS GREATLY APPRECIATED.

Description: LAND & MHO

Location: 394 OLD COUNTY LANE

TAX BILL

JONES MARY MILLARD SARAH ALLEN 558 SKINNY RIDGE ROAD LYMAN NH 03585

SPAN # 513-161-10398 SCL CODE: 161 TOTAL PARCEL ACRES 65.00

FOR INCOME TAX PURPOSES

ASSESSED V	ALUE	NONHOMESTEAD
REAL	124,800	124,800
TOTAL TAXABLE VALUE	124,800	124,800
GRAND LIST VALUES	1,248.00	1,248.00
1#NITATE I		TOWARTON MANEE

	MUNICIPAL TAXES							EDU	JCATIC	N TAX	ES		$\overline{}$
TAX RATE NAME	TAX RATE	x GRAND	LIST =	TAXES	TAX	RATE	NAME	TAX	RATE	x GR	AND L	IST =	TAXES
Municipal Local Agreement	1.0189 0.0103		48.00= 48.00=	1,271.59 12.85		OMESTE	AD EDU	JCATION	1.4391		x1,248	.00=	1,796.00
								rerse side for e e calculation in					
						Payme	nts	TOTAL	EDU	CATIO	N TAX		1,796.00
					1	09/	10/202	EDUCATION EDUCATI					
					2	12/	10/202	:3	1	'AX S	UMMAE	RY	
								Μυ	ınici	pal	+ Edı	ıcati	lon
	TOTAL MUNI	CIPAL T	AX	1,284.44	3	03/	10/202	2.4	TOTA	AL TA	х		3,080.44
MU	NICIPAL STAT	E PAYME	NT		4	05/	10/202	TOTAL STA	ATE P	AYMEN	T		
	MUNICIPAL NE	TAX D	UE			557	10,202	TOTAL N	ET T	AX DU	E		

#### DETACH THE STUBS BELOW AND RETURN WITH YOUR PAYMENT

#### TOWN OF READSBORO **TAX YEAR** 023-2024

1ST	PAYMENT	DUE
09/	10/2023	
(	OWNER NAM	Œ
JONES MA	RY	
	PARCEL II	)
T31X300.		
AMOUNT		
DUE		
TUNOMA		0.00
PAID		0.00
Bal		
Due		)

#### TOWN OF READSBORO TAX YEAR 023-2024

2ND	PAYMENT DUE				
12/10/2023					
OWNER NAME					
JONES N	MARY				
PARCEL ID					
Т31Х300.					
AMOUNT					
DUE					
TRUOMA	0.00				
PAID					
Bal					
Due	)				

#### TOWN OF READSBORO **TAX YEAR**023-2024

3RI	PAYMENT DUE
03,	/10/2024
	OWNER NAME
JONES M	ARY
	PARCEL ID
T31X30	0.
AMOUNT	
DUE	
AMOUNT	0.00
PAID	0.00
Bal	
Due	

<b>4</b> TH	PAYMENT	DUE
05	/10/2024	
(	WNER NAM	C.
JONES MA	RY	
	PARCEL II	)
T31X300		
AMOUNT		
DUE		
AMOUNT		0.00
PAID		0.00
Bal		
Due		











## TOWN OF READSBORO

### PO BOX 187

### READSBORO VT 05350 clerk@readsborovt.org (802) 423-5405

Turn over to the new owner if you have sold this property.

PARCEL ID BILL DATE TAX YEAR T38X250. 07/18/2023 2023-2024

TAXES UNPAID AFTER THE DUE DATE ARE DELINQUENT. MAXIMUM INTEREST AS ALLOWED BY LAW WILL BE CHARGED IN ADDITION TO A COLLECTORS FEE OF 8%. YOUR COOPERATION IS GREATLY APPRECIATED.

Description: LAND & DWELLING Location: 17 WHITNEY DRIVE

TAX BILL

JUTRAS MARK E & MELISSA A 17 WHITNEY DR

READSBORO VT 05350

SPAN # 513-161-10399 SCL CODE: 161 TOTAL PARCEL ACRES 20.00 HOUSESITE VALUE 111,500 HOUSESITE EDUCATION TAX 1,475.93

HOUSESITE TAX INFORMATION

HOUSESITE MUNICIPAL TAX 1,147.56 HOUSESITE TOTAL TAX 2,623.49

FOR INCOME TAX PURPOSES

	HOMESTE	<b>A</b> D	
41,500	141,500		
	141,500		
415.00	1,415.00		
LIST = TAX	ES TAX RATE NAME	EDUCATION TAXES TAX RATE x GRAND LIST =	TAXES
		ON 1.3237 x1,415.00=	1,873.04
	Payments	TOTAL EDUCATION TAX	1,873.04
	1 09/10/2023	EDUCATION STATE PAYMENT EDUCATION NET TAX DUE	
	2 12/10/2023		on
1 454			3,329.36
		TOTAL STATE PAYMENT	
	05/10/2024	TOTAL NET TAX DUE	
	415.00= 1,44 415.00= 1	41,500 141,500  41,500 141,500  415.00 1,415.00  LIST = TAXES TAX RATE NAME  415.00= 1,441.75 415.00= 1,441.75 415.00= 1,441.75 14.57  See reve tax rate  Payments 1 09/10/2023 2 12/10/2023 3 03/10/2024  TAX 1,456.32 ENT 1,456.32	### ##################################

#### TOWN OF READSBORO **TAX YEAR** 023-2024

$\overline{}$								_
1ST	PA	ΥM	E	NT	D	UE		
09/:	10/	20	23	3				
		_		_	_			
·	NWC	ER	. 1	IAN	ME			
JUTRAS M	ARK	Ε	&	ME	LI	SSA	Α	
	PAR	CE	EL	I	D			
T38X250.								
AMOUNT								
DUE								
TUNOMA						Λ	0.0	
PAID						٠.	00	
Bal								
Due								,

#### TOWN OF READSBORO **TAX YEAR** 023-2024

PAYMENT DUE
10/2023
OWNER NAME
MARK E & MELISSA A
PARCEL ID
0.
0.00
0.00

#### TOWN OF READSBORO **TAX YEAR**023-2024

3RI	D PAYMENT DUE
03	/10/2024
	OWNER NAME
JUTRAS	MARK E & MELISSA A
	PARCEL ID
T38X25	0.
AMOUNT	
DUE	
TUUOMA	0.00
PAID	0.00
Bal	
Due	

<b>4</b> TH	PAYMENT DUE					
05,	05/10/2024					
C	OWNER NAME					
JUTRAS M	ARK E & MELISSA A					
	PARCEL ID					
T38X250.						
TRUOMA						
DUE						
TRUOMA	0.00					
PAID	0.00					
Bal						
Due						









## TOWN OF READSBORO

### PO BOX 187

### READSBORO VT 05350 clerk@readsborovt.org (802) 423-5405

Turn over to the new owner if you have sold this property.

PARCEL ID BILL DATE TAX YEAR ALPS010.037 07/18/2023 2023-2024

TAXES UNPAID AFTER THE DUE DATE ARE DELINQUENT. MAXIMUM INTEREST AS ALLOWED BY LAW WILL BE CHARGED IN ADDITION TO A COLLECTORS FEE OF 8%. YOUR COOPERATION IS GREATLY APPRECIATED.

Description: LAND & DWELLING Location: 133 MATTENBERG AVE

TAX BILL

KANE SHANNON M KANE BRYAN C. 14 CONWELL RD. MERIDEN CT 06451 SPAN # 513-161-10202 SCL CODE: 161 TOTAL PARCEL ACRES 2.20

FOR INCOME TAX PURPOSES

ASSESSED V	ALUE	NONHOMESTEAD
REAL	256,400	256,400
TOTAL TAXABLE VALUE	256,400	256,400
GRAND LIST VALUES	2,564.00	2,564.00
MUNICIPAL	TAXES	EDUCATION TAXES

$\succeq$	MUNICIPAL TZ	AYEC						ED.	UCATIO	<b>፲</b> ሞአሂ፫	<u> </u>		${} = \!$
TAX RATE NAME	TAX RATE	x GRAND	LIST =	TAXES	TAX	RATE	NAME		RATE		ND LIST	' = TA	XES
Municipal Local Agreement	1.0189 0.0103	•	64.00= 64.00=	2,612.46 26.41				JCATION	1.4391	х	2,564.00		
								erse side for calculation i					
						Payme		TOTA		ATION		3,689	9.85
					1	09/	10/202	EDUCATION EDUCAT					
					2	12/	10/202				MMARY		
					3	03/	10/202			pal + L TAX	Educa	ation 6,328	72
	TOTAL MUNI			2,638.87				TOTAL ST				0,320	
MC 	UNICIPAL STAT MUNICIPAL NE				4	05/	10/202	TOTAL					
			~_					30000	<b></b>				

#### DETACH THE STUBS BELOW AND RETURN WITH YOUR PAYMENT

#### TOWN OF READSBORO **TAX YEAR** 023-2024

1ST PAYMENT DUE 09/10/2023 OWNER NAME KANE SHANNON M PARCEL ID ALPS010.037 TUUOMA DUE THUUNA 0.00 PAID Bal Due

#### TOWN OF READSBORO **TAX YEAR** 023-2024

2NE	PAYMENT DUE			
12/	10/2023			
	OWNER NAME			
KANE SI	HANNON M			
	PARCEL ID			
ALPS010.037				
AMOUNT				
DUE				
TRUOMA	0.00			
PAID				
Bal				
Due				

#### TOWN OF READSBORO **TAX YEAR**023-2024

/10/2024
OWNER NAME
ANNON M
PARCEL ID
0.037
0.00
0.00
_

PAYME	NT DUE			
05/10/2024				
OWNER NAME				
NNON M				
PARCEL	ID			
.037				
	0.00			
	0.00			
	/10/202 DWNER N NNON M			











## TOWN OF READSBORO

## PO BOX 187

### READSBORO VT 05350 clerk@readsborovt.org (802) 423-5405

Turn over to the new owner if you have sold this property.

0.60

PARCEL ID BILL DATE TAX YEAR T14X330. 07/18/2023 2023-2024

TAXES UNPAID AFTER THE DUE DATE ARE DELINQUENT. MAXIMUM INTEREST AS ALLOWED BY LAW WILL BE CHARGED IN ADDITION TO A COLLECTORS FEE OF 8%. YOUR COOPERATION IS GREATLY APPRECIATED.

Description: LAND & DWELLING Location: 1291 WEST HILL DR

TAX BILL

SPAN # 513-161-10428 SCL CODE: 161 TOTAL PARCEL ACRES

KASHETA DAVID KASHETA KAREN 1287 MAIN STREET

SOUTH WINDSOR CT 06074

FOR INCOME TAX PURPOSES

1	ASSESSED VA	LUE				NONHOMESTEAD	
REAL		86 <b>,</b> 700				86,700	
TOTAL TAXABLE	VALUE	86,700				86,700	
GRAND LIST V	/ALUES	867.00				867.00	,
	MUNICIPAL T	AXES			EDUCATIO	N TAXES	
TAX RATE NAME	TAX RATE	x GRAND LIST =	TAXES	TAX RATE NAME	TAX RATE	x GRAND LIST =	TAXES
Municipal	1.0189	x867.00=	883.37				
Local Agreement	0.0103	x867.00=	8.93	NONHOMESTEAD EDUCATION	1.4391	x867.00=	1,247.70
				See reverse side	e for educati	ion	
				tay rate calcula	tion informat	tion	

Municipal	1.0189	x867.00 =	883.37						
Local Agreement	0.0103	x867.00=	8.93	NONHOMESTE	EAD EDUCA	rion 1.	4391	x867.00=	1,247.70
				-		se side for edu alculation info			
				Payme	ents	TOTAL E	EDUCATION	TAX	1,247.70
				1 09/	10/2023	EDUCATION S	STATE PAY	MENT	
						EDUCATION	N NET TAX	DUE	
				2 12/	10/2023		TAX SU	MMARY	
						Mun	icipal +	Educati	on
	TOTAL MUNICI	DAT MAY	892.30		10/2024	T	TOTAL TAX		2,140.00
MITIN	TOTAL MUNICIPAL STATE		072.30			TOTAL STATE	E PAYMENT	ı	
	UNICIPAL NET			4 05/	10/2024	TOTAL NET	TAX DUE		

MUNICIPAL NET TAX DUE

DETACH THE STUBS BELOW AND RETURN WITH YOUR PAYMENT

#### TOWN OF READSBORO **TAX YEAR** 023-2024

TOWN OF READSBORO **TAX YEAR** 023-2024

<b>1ST</b>	PAYMENT	Dī	JE
09/10/2023			
(	OWNER NA	ME	
KASHETA DAVID			
PARCEL ID			
T14X330.			
AMOUNT			
DUE			
DUE			0 00
DUE			0.00
DUE AMOUNT			0.00

2NE	PAYMENT DUE		
12/	10/2023		
	OWNER NAME		
KASHETA	A DAVID		
	PARCEL ID		
T14X330.			
AMOUNT			
DUE			
AMOUNT	0.00		
PAID	0.00		
Bal			
Due	<i></i>		

#### TOWN OF READSBORO **TAX YEAR**023-2024

3RI	PAYMENT DUE		
03,	/10/2024		
	OWNER NAME		
KASHETA	DAVID		
	PARCEL ID		
T14X330.			
AMOUNT			
DUE			
AMOUNT	0.00		
PAID	0.00		
Bal			
Due			

<b>4</b> TH	PAYMENT	DUE `	
05/10/2024			
C	WNER NAM	E	
KASHETA	DAVID		
	PARCEL II	D	
T14X330.			
TRUOMA			
DUE			
TRUOMA		0.00	
PAID		0.00	
Bal		•	
Due			









## TOWN OF READSBORO

### PO BOX 187

### READSBORO VT 05350 clerk@readsborovt.org (802) 423-5405

Turn over to the new owner if you have sold this property.

PARCEL ID	BILL DATE	TAX YEAR
ALPS080.027	07/18/2023	2023-2024

TAXES UNPAID AFTER THE DUE DATE ARE DELINQUENT. MAXIMUM INTEREST AS ALLOWED BY LAW WILL BE CHARGED IN ADDITION TO A COLLECTORS FEE OF 8%. YOUR COOPERATION IS GREATLY APPRECIATED.

Description: LAND & DWELLING

TAX BILL

Location: 644 HEARTWELLVILLE VIEW DR

KASHMAN FAMILY REVOCABLE TRUST 31 HAWTHORNE AVENUE WARWICK NY 10990-1716

TOTAL MUNICIPAL TAX

MUNICIPAL STATE PAYMENT

MUNICIPAL NET TAX DUE

SPAN # 513-161-10406 SCL CODE: 161 TOTAL PARCEL ACRES 3.20

FOR INCOME TAX PURPOSES

[	ASSESSED VA	LUE				NONHOMESTEAD	)
REAL		150,100				150,10	0
TOTAL TAXABLE	VALUE	150,100				150,10	0
GRAND LIST V	/ALUES	1,501.00				1,501.0	0
	MUNICIPAL T	AXES			EDUCAT:	ON TAXES	$\overline{}$
TAX RATE NAME	TAX RATE	x GRAND LIST =	TAXES	TAX RATE NAME	TAX RATE	x GRAND LIST =	TAXES
Municipal Local Agreement	1.0189 0.0103	x1,501.00= x1,501.00=	1,529.37 15.46	NONHOMESTEAD EDUCAT	TION 1.439	x1,501.00=	2,160.09
					e side for educa clculation inform		
				Payments 1 09/10/2023	TOTAL EDI	JCATION TAX	2,160.09
				05/10/2023		NET TAX DUE	
				2 12/10/2023		TAX SUMMARY	

#### DETACH THE STUBS BELOW AND RETURN WITH YOUR PAYMENT

1,544.83

#### TOWN OF READSBORO **TAX YEAR** 023-2024

$\overline{}$	_		
1ST	PAYMENT DUE		
09/10/2023			
	OWNER NAME		
KASHMAN	FAMILY REVOCABLE		
	PARCEL ID		
ALPS080.027			
MOUNT			
DUE			
TUUOMA	0.00		
PAID	0.00		
Bal			
Due			

#### TOWN OF READSBORO **TAX YEAR** 023-2024

2NE	PAYMENT DUE		
12/	10/2023		
	OWNER NAME		
KASHMAN	N FAMILY REVOCABLE		
	PARCEL ID		
ALPS080.027			
AMOUNT			
DUE			
TRUOMA	0.00		
PAID	0.00		
Bal			
Due			

#### TOWN OF READSBORO TAX YEAR023-2024

03/10/2024

05/10/2024

3RI	PAYMENT DUE
03,	/10/2024
	OWNER NAME
KASHMAN	FAMILY REVOCABLE
	PARCEL ID
ALPS08	0.027
AMOUNT	
DUE	
AMOUNT	0.00
PAID	0.00
Bal	
Due	

## TOWN OF READSBORO **TAX YEAR** 2023-2024

3,704.92

Municipal + Education

TOTAL TAX

TOTAL STATE PAYMENT

TOTAL NET TAX DUE

4TH	PAYME	NT DUE
05	/10/202	4
0	WNER N	AME
KASHMAN	FAMILY R	EVOCABLE
	PARCEL	ID
ALPS080	.027	
TRUOMA		
DUE		
AMOUNT		0.00
PAID		0.00
Bal		
Due		
	•	











## TOWN OF READSBORO

## PO BOX 187

## READSBORO VT 05350 clerk@readsborovt.org (802) 423-5405

Turn over to the new owner if you have sold this property.

PARCEL ID	BILL DATE	TAX YEAR
T37X250.	07/18/2023	2023-2024

TAXES UNPAID AFTER THE DUE DATE ARE DELINQUENT. MAXIMUM INTEREST AS ALLOWED BY LAW WILL BE CHARGED IN ADDITION TO A COLLECTORS FEE OF 8%. YOUR COOPERATION IS GREATLY APPRECIATED.

Description: LAND & DWELLING Location: 99 JOHNNY CAKE HILL LN

TAX BILL

SPAN # 513-161-10656

SCL CODE: 161

TOTAL PARCEL ACRES

23.00

KELLOGG MICHAEL R PO BOX 273 S. EGREMONT MA 01258

FOR INCOME TAX PURPOSES

ASSESSED	VALUE	NONHOMESTEAD
REAL	119,800	119,800
TOTAL TAXABLE VALUE	119,800	119,800
GRAND LIST VALUES	1,198.00	1,198.00

GRAND LIST	VALUES	-,-									_,	•
MUNICIPAL TAXES								E	DUCATIO	N TAXES	5	
TAX RATE NAME	TAX RATE	x GRAND	LIST =	TAXES	TAX	RATE	NAME	TA	X RATE	x GRAI	ND LIST =	TAXES
Municipal	1.0189	x1,1	98.00=	1,220.62								
Local Agreement	0.0103	x1,1	98.00=	12.34	NONHO	OMESTE	AD EDUC	ATION	1.4391	x.	1,198.00=	1,724.04
								rse side for calculation				
						Payme	nts	TOT	AL EDU	CATION	TAX	1,724.04
					1	09/	10/2023		ON STA			
					2	12/	10/2023		11	AX SU	MMARY	
								1	Munici	pal +	Educati	lon
	TOTAL MUN	TCTDAT III	13.7	1,232.96	3	03/	10/2024	-	TOTA	L TAX		2,957.00
				1,232.30	_			TOTAL S	TATE P	AYMENT		
M	UNICIPAL STA				4	05/	10/2024					
	MUNICIPAL N	ET TAX D	UE					TOTAL	NET T	AX DUE		

#### DETACH THE STUBS BELOW AND RETURN WITH YOUR PAYMENT

#### TOWN OF READSBORO **TAX YEAR** 023-2024

1ST	PAYMENT	DUE
09/2	10/2023	
(	OWNER NAM	Œ
KELLOGG	MICHAEL R	
	PARCEL II	)
T37X250.		
AMOUNT		
DUE		
AMOUNT		0.00
PAID		0.00
Bal		
Due		

#### TOWN OF READSBORO TAX YEAR 023-2024

2NE	PAYMENT DUE				
12/	10/2023				
	OWNER NAME				
KELLOGO	G MICHAEL R				
	PARCEL ID				
T37X250.					
AMOUNT					
DUE					
TRUOMA	0.00				
PAID	0.00				
Bal					
Due					

#### TOWN OF READSBORO **TAX YEAR**023-2024

3RI	PAYMENT DUE
03.	/10/2024
	OWNER NAME
KELLOGG	MICHAEL R
	PARCEL ID
T37X25	0.
AMOUNT	
DUE	
AMOUNT	0.00
PAID	0.00
Bal	
Due	

4TH	PAYMENT	DUE				
05	/10/2024					
	WNER NAM	E				
KELLOGG	MICHAEL R					
	PARCEL II	)				
T37X250	T37X250.					
TRUOMA						
DUE						
AMOUNT		0.00				
PAID		0.00				
Bal		•				
Due						









## TOWN OF READSBORO

## PO BOX 187

## READSBORO VT 05350 clerk@readsborovt.org (802) 423-5405

Turn over to the new owner if you have sold this property.

PARCEL ID	BILL DATE	TAX YEAR
T18X110.	07/18/2023	2023-2024

TAXES UNPAID AFTER THE DUE DATE ARE DELINQUENT. MAXIMUM INTEREST AS ALLOWED BY LAW WILL BE CHARGED IN ADDITION TO A COLLECTORS FEE OF 8%. YOUR COOPERATION IS GREATLY APPRECIATED.

Description: LAND & CAMP Location: 488 SMITH DRIVE

TAX BILL

KELLY BRIAN T
KELLY MARIE L.
5 SAYLES WAY
DUDLEY MA 01571

 SPAN # 513-161-10859
 SCL CODE: 161

 TOTAL PARCEL ACRES
 57.00

FOR INCOME TAX PURPOSES

ASSESSED	VALUE	NONHOMESTEAD
REAL	108,400	108,400
EXEMPTION		
LAND USE	49,000	49,000
TOTAL TAXABLE VALUE	59,400	59,400
GRAND LIST VALUES	594.00	594.00

Municipal 1.0189 x594.00= 605.21 Local Agreement 0.0103 x594.00= 605.21  See reverse side for education tax rate calculation information.    Payments   TOTAL EDUCATION TAX   854.88	( GRAND LIST	VALUES	334.00			,	991.00
Municipal   1.0189   x594.00		MUNICIPAL TA	XES			EDUCATION TAXES	
Local Agreement 0.0103 x594.00= 6.12 NONHOMESTEAD EDUCATION 1.4391 x594.00= 854.60  See reverse side for education tax rate calculation information.    Payments   TOTAL EDUCATION TAX   EDUCATION STATE PAYMENT   EDUCATION NET TAX DUE	TAX RATE NAME	TAX RATE 2	k GRAND LIST =	TAXES	TAX RATE NAME	TAX RATE x GRAND L	IST = TAXES
See reverse side for education tax rate calculation information.    Payments	Municipal	1.0189	x594.00=	605.21			
TOTAL MUNICIPAL TAX MUNICIPAL STATE PAYMENT  TOTAL MUNICIPAL STATE PAYMENT  MUNICIPAL STATE PAYMENT  TOTAL MUNICIPAL STATE PAYMENT  TOTAL MUNICIPAL STATE PAYMENT  TOTAL STATE PAYMENT  TOTAL STATE PAYMENT  TOTAL STATE PAYMENT  TOTAL STATE PAYMENT  TOTAL STATE PAYMENT  TOTAL STATE PAYMENT	Local Agreement	0.0103	x594.00=	6.12	NONHOMESTEAD EDUCA	TION 1.4391 x594	4.00= 854.83
1							
EDUCATION NET TAX DUE  2 12/10/2023 TAX SUMMARY  MUNICIPAL TAX MUNICIPAL STATE PAYMENT  EDUCATION NET TAX DUE  2 12/10/2023 TAX SUMMARY  Municipal + Education  TOTAL TAX 1,466.1					Payments	TOTAL EDUCATION TAX	854.83
2 12/10/2023 TAX SUMMARY  Municipal + Education  TOTAL MUNICIPAL TAX MUNICIPAL STATE PAYMENT  611.33 4 05/10/2024 TOTAL STATE PAYMENT  TOTAL STATE PAYMENT					1 09/10/2023	EDUCATION STATE PAYMENT	r
TOTAL MUNICIPAL TAX MUNICIPAL STATE PAYMENT  MUNICIPAL STATE PAYMENT  MUNICIPAL STATE PAYMENT  MUNICIPAL STATE PAYMENT  MUNICIPAL STATE PAYMENT  MUNICIPAL STATE PAYMENT						EDUCATION NET TAX DU	C
TOTAL MUNICIPAL TAX 611.33 03/10/2024 TOTAL TAX 1,466.1  MUNICIPAL STATE PAYMENT 4 05/10/2024 TOTAL STATE PAYMENT					2 12/10/2023	TAX SUMMA	RY
TOTAL MUNICIPAL TAX 611.33 MUNICIPAL STATE PAYMENT  4 05/10/2024 TOTAL TAX 1,466.1						Municipal + Ed	ucation
MUNICIPAL TAX MUNICIPAL STATE PAYMENT  TOTAL STATE PAYMENT  O5/10/2024						TOTAL TAX	1,466.16
MUNICIPAL STATE PAIMENT 4 05/10/2024				611.33		-	_,
MUNICIPAL NET TAX DUE TOTAL NET TAX DUE	l l	MUNICIPAL STATE	E PAYMENT		4 05/10/2024	TOTAL STATE PAIMENT	
		MUNICIPAL NET	TAX DUE			TOTAL NET TAX DUE	

#### DETACH THE STUBS BELOW AND RETURN WITH YOUR PAYMENT

## TOWN OF READSBORO TAX YEAR 023-2024

1ST	PAYMENT	DUE	
09/10/2023			
(	OWNER NAM	E	
KELLY BRIAN T			
PARCEL ID			
T18X110.			
AMOUNT			
DUE			
TUNOMA		0.00	
PAID		0.00	
Bal			
Due			

## TOWN OF READSBORO TAX YEAR 023-2024

2ND PAYMENT DUE

12/10/2023

OWNER NAME

KELLY BRIAN T

PARCEL ID

T18X110.

AMOUNT
DUE

AMOUNT
PAID

Bal

## TOWN OF READSBORO TAX YEAR023-2024

3RD PAYMENT DUE

03/10/2024

OWNER NAME

KELLY BRIAN T

PARCEL ID

T18X110.

AMOUNT
DUE

AMOUNT
PAID

Bal
Due

## **TOWN OF READSBORO TAX YEAR** 2023-2024

<b>4</b> TH	PAYMENT DUE		
05,	05/10/2024		
C	WNER NAME		
KELLY BR	IAN T		
	PARCEL ID		
T18X110.	T18X110.		
AMOUNT			
DUE			
AMOUNT	0.00		
PAID	0.00		
Bal			
Due			





Due





## TOWN OF READSBORO

### PO BOX 187

### READSBORO VT 05350 clerk@readsborovt.org (802) 423-5405

Turn over to the new owner if you have sold this property.

BILL DATE | TAX YEAR PARCEL ID T29X225. 07/18/2023 2023-2024

TAXES UNPAID AFTER THE DUE DATE ARE DELINQUENT. MAXIMUM INTEREST AS ALLOWED BY LAW WILL BE CHARGED IN ADDITION TO A COLLECTORS FEE OF 8%. YOUR COOPERATION IS GREATLY APPRECIATED.

Description: LAND & MHO Location: 3835 VT ROUTE 100

TAX BILL

KELLY HEATHER JEAN BATES MICHAEL T 3835 ROUTE 100 READSBORO VT 05350

HOUSESITE TAX INFORMATION SPAN # 513-161-10721 SCL CODE: 161 TOTAL PARCEL ACRES 7.60 HOUSESITE VALUE 194,100 HOUSESITE EDUCATION TAX 2,569.30 HOUSESITE MUNICIPAL TAX 1,997.68 HOUSESITE TOTAL TAX 4,566.98

FOR INCOME TAX PURPOSES

	ASSESSED VAI	LUE		HOMESTEA	AD
REAL		203,900		203,900	
TOTAL TAXABLE	E VALUE	203,900		203,900	
GRAND LIST	VALUES	2,039.00		2,039.00	
TAX RATE NAME	MUNICIPAL TA TAX RATE	XES x GRAND LIST =	TAXES	TAX RATE NAME	EDUCATION TAXES  TAX RATE x GRAND LIST = TAXES
Municipal Local Agreement	1.0189	x2,039.00= x2,039.00=		HOMESTEAD EDUCATION	
				Payments 1 09/10/2023	TOTAL EDUCATION TAX 2,699.02 EDUCATION STATE PAYMENT EDUCATION NET TAX DUE
	TOTAL MUNI	CIPAL TAX	2,098.54	2 12/10/2023 3 03/10/2024	TAX SUMMARY  Municipal + Education  TOTAL TAX 4,797.56
M	MUNICIPAL STAT			4 05/10/2024	TOTAL STATE PAYMENT TOTAL NET TAX DUE

#### TOWN OF READSBORO **TAX YEAR** 023-2024

1ST	PAYMENT DUE	
09/:	10/2023	
(	OWNER NAME	
KELLY HE	ATHER JEAN	
PARCEL ID		
T29X225.		
AMOUNT		
DUE		
AMOUNT	39.05	
PAID		
Bal		
Due		

#### TOWN OF READSBORO **TAX YEAR** 023-2024

2NE	PAYMENT DUE		
12/	12/10/2023		
	OWNER NAME		
KELLY F	HEATHER JEAN		
PARCEL ID			
T29X225.			
AMOUNT			
DUE			
TRUOMA	0.00		
PAID	0.00		
Bal			
D110			

#### TOWN OF READSBORO **TAX YEAR**023-2024

3RI	PAYMENT DUE
03.	/10/2024
	OWNER NAME
KELLY H	EATHER JEAN
	PARCEL ID
T29X22	5.
AMOUNT	
DUE	
TUUOMA	0.00
PAID	0.00
Bal	
Due	

4TH	PAYMENT DUE		
05,	/10/2024		
C	WNER NAME		
KELLY HE	ATHER JEAN		
PARCEL ID			
T29X225.			
THUUMA			
DUE			
TUUOMA	0.00		
PAID	0.00		
Bal			
Due			











## TOWN OF READSBORO

### PO BOX 187

### READSBORO VT 05350 clerk@readsborovt.org (802) 423-5405

Turn over to the new owner if you have sold this property.

PARCEL ID BILL DATE TAX YEAR T19X350. 07/18/2023 2023-2024

TAXES UNPAID AFTER THE DUE DATE ARE DELINQUENT. MAXIMUM INTEREST AS ALLOWED BY LAW WILL BE CHARGED IN ADDITION TO A COLLECTORS FEE OF 8%. YOUR COOPERATION IS GREATLY APPRECIATED.

Description: LAND & DWELLING Location: 602 WILEY MOUNTAIN DR

TAX BILL

KELLY JR JOHN E 603 WILEY MOUNTAIN DRIVE READSBORO VT 05350

HOUSESITE TAX INFORMATION SPAN # 513-161-10458 SCL CODE: 161 TOTAL PARCEL ACRES 32.74 HOUSESITE VALUE 252,700 HOUSESITE EDUCATION TAX 3,344.99 HOUSESITE MUNICIPAL TAX 2,600.79 HOUSESITE TOTAL TAX 5,945.78

FOR INCOME TAX PURPOSES

ASSESSED VALUE			HOMESTE	<b>A</b> D	
REAL		300,500		300,500	
TOTAL TAXABLE	VALUE	300,500		300,500	
GRAND LIST	VALUES	3,005.00		3,005.00	
TAX RATE NAME	MUNICIPAL TAX TAX RATE :	KES GRAND LIST =	TAXES	TAX RATE NAME	EDUCATION TAXES  TAX RATE * GRAND LIST = TAXES
Municipal Local Agreement	1.0189 0.0103	x3,005.00= x3,005.00=	3,061.77 30.95		
					erse side for education calculation information.
				Payments	TOTAL EDUCATION TAX 3,977.72
				1 09/10/2023	EDUCATION STATE PAYMENT EDUCATION NET TAX DUE
				2 12/10/2023	TAX SUMMARY Municipal + Education
	TOTAL MUNIC		3,092.72	3 03/10/2024	
M	UNICIPAL STATI MUNICIPAL NET			4 05/10/2024	TOTAL NET TAX DUE

#### TOWN OF READSBORO **TAX YEAR** 023-2024

1ST	PAYMENT	DUE
09/1	10/2023	
C	WNER NAM	Œ
KELLY JR	JOHN E	
]	PARCEL II	)
T19X350.		
TRUOMA		
DUE		
TRUOMA		0.00
PAID		0.00
Bal		
Due		

#### TOWN OF READSBORO **TAX YEAR** 023-2024

_					
2NI	PAYMENT	DUE			
12/	10/2023				
	OWNER NAI	ME			
KELLY .	KELLY JR JOHN E				
PARCEL ID					
T19X350.					
AMOUNT					
DUE					
TRUOMA		0.00			
PAID		0.00			
Bal		•			
Due					

#### TOWN OF READSBORO **TAX YEAR**023-2024

3RI	PAYMENT DUE		
03.	03/10/2024		
	OWNER NAME		
KELLY J	R JOHN E		
	PARCEL ID		
T19X35	0.		
AMOUNT			
DUE			
AMOUNT	0.00		
PAID	0.00		
Bal			
Due			

<b>4</b> TH	PAYMENT	DUE
05,	/10/2024	
C	WNER NAM	E
KELLY JR	JOHN E	
	PARCEL I	D
T19X350.	,	
AMOUNT		
DUE		
AMOUNT		0.00
PAID		0.00
Bal		
Due		









## TOWN OF READSBORO

## PO BOX 187

## READSBORO VT 05350 clerk@readsborovt.org (802) 423-5405

Turn over to the new owner if you have sold this property.

PARCEL ID BILL DATE | TAX YEAR ALPS010.035 07/18/2023 2023-2024

TAXES UNPAID AFTER THE DUE DATE ARE DELINQUENT. MAXIMUM INTEREST AS ALLOWED BY LAW WILL BE CHARGED IN ADDITION TO A COLLECTORS FEE OF 8%. YOUR COOPERATION IS GREATLY APPRECIATED.

Description: LAND

Location: MATTENBERG AVE

TAX BILL

KENNEY EDWARD D GARANZHA ALISA 37 SEABURY DRIVE WESTERLY RI 02891 SPAN # 513-161-10240 SCL CODE: 161 TOTAL PARCEL ACRES 1.00

FOR INCOME TAX PURPOSES

ASSESSED VA	ALUE	NONHOMESTEAD
REAL	12,000	12,000
TOTAL TAXABLE VALUE	12,000	12,000
GRAND LIST VALUES	120.00	120.00

	MUNICIPAL T	AXES							EDUCA	TION	TAXES		
TAX RATE NAME	TAX RATE	x GRAND	LIST =	TAXES	TAX	RATE	NAME	ı	TAX RAT	re x	GRAN	D LIST =	TAXES
Municipal Local Agreement	1.0189 0.0103		20.00=	122.23		OMESTE	אט בטוו	CATION	1.4	201		x120.00=	172.69
nocar Agreement	0.0103	X1	20.00-	1,21	IVOIVII	OFILD I L	AD EDO	CATION	1.4	391		X120.00-	1/2.03
						Se	ee reve	erse side :	for educ	cation	1		
						ta	k rate	calculation	on info	rmatio	on.		
						Payme	nts		OTAL E	DUCA	TION	TAX	172.69
					1		10/202	3 EDUCA!	TION S	TATE	PAYM	ENT	
					_	037			CATION	NET	TAX	DUE	
					2	12/	10/202	3		TΑ	K SUN	MARY	
									Muni	.cipa	al +	Education	
	MOMAT MANA	CIDAL E	13.0	123.47	3	03/	10/202	4	T	OTAL	TAX		296.16
	TOTAL MUNI			123.47				TOTAL	STATE	PAY	MENT		
M	UNICIPAL STAT				4	05/	10/202	4					
	MUNICIPAL NE	ET TAX D	UE					TOTA	AL NET	TAX	DÜE		

#### DETACH THE STUBS BELOW AND RETURN WITH YOUR PAYMENT

#### TOWN OF READSBORO **TAX YEAR** 023-2024

$\overline{}$		
1ST	PAYMENT	DUE
09/	10/2023	
(	OWNER NAM	Œ
KENNEY E	DWARD D	
	PARCEL II	)
ALPS010.	035	
TOUOMA		
DUE		
TUNOMA		0.00
PAID		0.00
Bal		_
Due		

## TOWN OF READSBORO

TAX YEAR 023-2024

2NE	PAYMENT DUE					
12/	12/10/2023					
	OWNER NAME					
KENNEY	EDWARD D					
	PARCEL ID					
ALPS010	0.035					
AMOUNT						
DUE						
AMOUNT	0.00					
PAID	<b>0.</b> 00					
Bal						
Due	<i></i>					

## TOWN OF READSBORO

TAX YEAR023-2024

PAYMENT DUE
/10/2024
OWNER NAME
EDWARD D
PARCEL ID
0.035
0.00
0.00

<b>4</b> TH	PAYME	NT	DUE '
05	/10/202	24	
0	WNER N	AM	2
KENNEY E	DWARD D		
	PARCEL	II	)
ALPS010	.035		
AMOUNT			
DUE			
AMOUNT			0.00
PAID			0.00
Bal			•
Due			









## TOWN OF READSBORO

## PO BOX 187

## READSBORO VT 05350 clerk@readsborovt.org (802) 423-5405

Turn over to the new owner if you have sold this property.

PARCEL ID	BILL DATE	TAX YEAR
ALPS010.034	07/18/2023	2023-2024

TAXES UNPAID AFTER THE DUE DATE ARE DELINQUENT. MAXIMUM INTEREST AS ALLOWED BY LAW WILL BE CHARGED IN ADDITION TO A COLLECTORS FEE OF 8%. YOUR COOPERATION IS GREATLY APPRECIATED.

Description: LAND & DWELLING Location: 250 MATTENBERG AVE

TAX BILL

KENNEY EDWARD JR 26 SOUTH GRAAD STREET WEST SUFFIELD CT 06093 

 SPAN # 513-161-10410
 SCL CODE: 161

 TOTAL PARCEL ACRES
 1.10

FOR INCOME TAX PURPOSES

ASSESSED V	ALUE				NONHOMESTEAD	
REAL	192,100				192,100	
TOTAL TAXABLE VALUE	192,100				192,100	
GRAND LIST VALUES	1,921.00				1,921.00	
MUNICIPAL 1	TAXES			ED	UCATION TAXES	$\overline{}$
TAX RATE NAME TAX RATE	x GRAND LIST =	TAXES	TAX RATE NAME	TAX	RATE x GRAND LIST = TA	XES

$\succeq$	MUNICIPAL TA	XES						121	UCATIO	TAXE.	s	
TAX RATE NAME	TAX RATE	x GRAND	LIST =	TAXES	TAX	RATE	NAME		RATE		ND LIST	= TAXES
Municipal Local Agreement	1.0189 0.0103		21.00= 21.00=	1,957.30 19.79		OMESTE.	AD EDU	JCATION	1.4391	х	1,921.00	= 2,764.5
								verse side for e calculation :				
						Payme	nts	TOTA	L EDUC	ATION	TAX	2,764.5
					1	09/	10/202	EDUCATION EDUCAT				
					2	12/	10/202	23	ı V	AX SU	MMARY	
									unici	pal +	Educa	tion
	TOTAL MUNI	CTPAT. T	AX	1,977.09	3	03/	10/202	2.4	TOTA	L TAX		4,741.6
M	UNICIPAL STAT			•	4	05/	10/202	TOTAL ST	ATE PA	YMENT	ı	
	MUNICIPAL NE	T TAX D	JE			037.	10/202	TOTAL	NET TA	X DUE		

#### DETACH THE STUBS BELOW AND RETURN WITH YOUR PAYMENT

## TOWN OF READSBORO TAX YEAR 023-2024

_		
<b>1ST</b>	PAYMENT DUE	`
09/1	10/2023	
	OWNER NAME	
KENNEY E	DWARD JR	
:	PARCEL ID	
ALPS010.	034	
AMOUNT		
DUE		
TOUOMA	0.00	
PAID	0.00	
Bal		_
Due		

## TOWN OF READSBORO TAX YEAR 023-2024

2NE	PAYMENT DUE
	10/2023
12/	10/2023
	OWNER NAME
KENNEY	EDWARD JR
	PARCEL ID
ALPS010	0.034
AMOUNT	
DUE	
AMOUNT	0.00
PAID	
Bal	
Due	

## TOWN OF READSBORO TAX YEAR023-2024

3RI	PAYMENT DUE
03.	/10/2024
	OWNER NAME
KENNEY	EDWARD JR
	PARCEL ID
ALPS01	0.034
AMOUNT	
DUE	
AMOUNT	0.00
PAID	0.00
Bal	
Due	

<b>4</b> TH	PAYMENT	DUE
05,	/10/2024	
C	WNER NAM	3
KENNEY E	DWARD JR	
	PARCEL II	)
ALPS010.	.034	
TRUOMA		
DUE		
TRUOMA		0.00
PAID		0.00
Bal		
Due		











## TOWN OF READSBORO

### PO BOX 187

## READSBORO VT 05350 clerk@readsborovt.org (802) 423-5405

Turn over to the new owner if you have sold this property.

1,190.01

PARCEL ID BILL DATE | TAX YEAR VMAN148. 07/18/2023 2023-2024

TAXES UNPAID AFTER THE DUE DATE ARE DELINQUENT. MAXIMUM INTEREST AS ALLOWED BY LAW WILL BE CHARGED IN ADDITION TO A COLLECTORS FEE OF 8%. YOUR COOPERATION IS GREATLY APPRECIATED.

Description: LAND & DWELLING

TAX BILL

Location: 7066 MAIN ST

KENNEY TRACY M ET AL 77 AUGUST SMITH ROAD PERU MA 01235

HOUSESITE TAX INFORMATION SPAN # 513-161-10739 SCL CODE: 161

TOTAL PARCEL ACRES 0.07 HOUSESITE VALUE 89,900 HOUSESITE EDUCATION TAX

HOUSESITE MUNICIPAL TAX 925.23 HOUSESITE TOTAL TAX 2,115.24

FOR INCOME TAX PURPOSES

ASSESSED	VALUE		HOMESTEA	D	
REAL	89,900		89,900		
TOTAL TAXABLE VALUE	89,900		89,900		
GRAND LIST VALUES	899.00		899.00		
MUNICIPA TAX RATE NAME TAX RA	AL TAXES ATE x GRAND LIST =	TAXES	TAX RATE NAME	EDUCATION TAXES TAX RATE x GRAND LIST =	TAXES
-	0189 x899.00= 0103 x899.00=	915.97 9.26	HOMESTEAD EDUCATIO	N 1.3237 x899.00=	1,190.01
				se side for education alculation information.	
			Payments	TOTAL EDUCATION TAX	1,190.01
			1 09/10/2023	EDUCATION STATE PAYMENT EDUCATION NET TAX DUE	
			2 12/10/2023	TAX SUMMARY Municipal + Education	n
	MUNICIPAL TAX	925.23	3 03/10/2024	TOTAL TAX TOTAL STATE PAYMENT	2,115.24
	STATE PAYMENT L NET TAX DUE		4 05/10/2024	TOTAL NET TAX DUE	

#### DETACH THE STUBS BELOW AND RETURN WITH YOUR PAYMENT

#### TOWN OF READSBORO **TAX YEAR** 023-2024

151	PAYMENT DUE
09/	10/2023
	OWNER NAME
KENNEY :	TRACY M ET AL
	PARCEL ID
VMAN148	•
AMOUN	<u> </u>
DUE	
TUUOMA	0.00
PAID	0.00
Bal	

## TOWN OF READSBORO

**TAX YEAR** 023-2024

2NE	PAYMENT DUE
12/	10/2023
	OWNER NAME
KENNEY	TRACY M ET AL
	PARCEL ID
VMAN148	3.
AMOUNT	
DUE	
TUUOMA	0.00
PAID	0.00
Bal	
Due	

#### TOWN OF READSBORO TAX YEAR023-2024

SRI 3RI	PAYMENT DUE	١
03.	/10/2024	-
	OWNER NAME	
KENNEY	TRACY M ET AL	
	PARCEL ID	
VMAN14	8.	
AMOUNT		
DUE		
AMOUNT	0.00	
PAID	0.00	
Bal		
Due		,

4TH	PA	YMEN	T	DUE		`
05	/10/	202	4			
C	WNE	R NA	ME	1		
KENNEY T	RACY	M EI	` A	L		
	PAR	CEL	ID	)		
VMAN148						
AMOUNT						
DUE						
AMOUNT				0.	$\cap$	
PAID				0.	00	
Bal						
Due						/











## TOWN OF READSBORO

## PO BOX 187

### READSBORO VT 05350 clerk@readsborovt.org (802) 423-5405

Turn over to the new owner if you have sold this property.

10.10

BILL DATE | TAX YEAR PARCEL ID DH0X00F. 07/18/2023 2023-2024

TAXES UNPAID AFTER THE DUE DATE ARE DELINQUENT. MAXIMUM INTEREST AS ALLOWED BY LAW WILL BE CHARGED IN ADDITION TO A COLLECTORS FEE OF 8%. YOUR COOPERATION IS GREATLY APPRECIATED.

Description: LAND & DWELLING Location: 1040 RUE MADELINE

TAX BILL

SPAN # 513-161-10375 SCL CODE: 161 TOTAL PARCEL ACRES

KENT STEVEN F 1040 RUE MADELINE

READSBORO VT 05350-0000

FOR INCOME TAX PURPOSES

ASSESSED VALUE			NONHOMESTEAD					
REAL		246,600					246,600	
TOTAL TAXABLE	VALUE	246,600					246,600	
GRAND LIST		2,466.00					2,466.00	
	MUNICIPAL T	AXES			ED	UCATIO	N TAXES	
TAX RATE NAME	TAX RATE	x GRAND LIST =	TAXES	TAX RATE NAME	TAX	RATE	x GRAND LIST =	TAXES
Municipal Local Agreement	1.0189 0.0103	x2,466.00= x2,466.00=	2,512.58 25.40	NONHOMESTEAD EDUCATION		1.4391	x2,466.00=	3,548.82
				See reverse side tax rate calculat				
				Payments	TOTA	L EDUC	ATION TAX	3,548.82

EDUCATION NET TAX DUE 12/10/2023 TAX SUMMARY Municipal + Education

2,537.98 TOTAL MUNICIPAL TAX MUNICIPAL STATE PAYMENT MUNICIPAL NET TAX DUE

05/10/2024

03/10/2024

09/10/2023

TOTAL TAX TOTAL STATE PAYMENT

EDUCATION STATE PAYMENT

TOTAL NET TAX DUE

#### DETACH THE STUBS BELOW AND RETURN WITH YOUR PAYMENT

TOWN OF READSBORO **TAX YEAR** 023-2024

TOWN OF READSBORO

**TAX YEAR** 023-2024

TOWN OF READSBORO TAX YEAR023-2024

TOWN OF READSBORO **TAX YEAR** 2023-2024 4TH PAYMENT DUE

6,086.80

1ST	PAYMENT	DUE
09/2	10/2023	
(	OWNER NAM	Æ
KENT STE	VEN F	
:	PARCEL I	)
DH0X00F.		
AMOUNT		
DUE		
AMOUNT		0.00
PAID		0.00
Bal		
Due		

2NE	PAYMENT DUE
12/	10/2023
	OWNER NAME
KENT ST	TEVEN F
	PARCEL ID
DH0X00E	₹.
AMOUNT	
DUE	
AMOUNT	0.00
PAID	0.00
Bal	
Due	

3RI	PAYMENT	DUE
03.	/10/2024	
	OWNER NAM	Æ
KENT ST	EVEN F	
	PARCEL I	D
DH0X00	F.	
AMOUNT		_
DUE		
TRUOMA		0.00
PAID		0.00
Bal		
Due		

		711.	1111	1 -	DOE
05,	/10	/2	02	4	
C	INW	ΞR	NZ	\ME	
KENT STE	VEN	F			
	PAI	RCE	EL	ID	
DH0X00F.					
AMOUNT					
DUE					
AMOUNT					0.00
PAID					0.00
Bal					
Due					









## TOWN OF READSBORO

#### PO BOX 187

### READSBORO VT 05350 clerk@readsborovt.org (802) 423-5405

Turn over to the new owner if you have sold this property.

PARCEL ID	BILL DATE	TAX YEAR
VSCL207.	07/18/2023	2023-2024

TAXES UNPAID AFTER THE DUE DATE ARE DELINQUENT. MAXIMUM INTEREST AS ALLOWED BY LAW WILL BE CHARGED IN ADDITION TO A COLLECTORS FEE OF 8%. YOUR COOPERATION IS GREATLY APPRECIATED.

SPAN # 513-161-10205

Description: LAND & DWELLING

TAX BILL

Location: 91 SCHOOL ST

SCL CODE: 161

TOTAL PARCEL ACRES

0.08

KESSLER CAPITAL MANAGEMENT, LLC

4300 SIGMA ROAD

SUITE 100

DALLAS TX. US 75224

FOR INCOME TAX PURPOSES

1	ASSESSED VA	ALUE				NONHOMESTEAD	
REAL		58,900				58,900	
TOTAL TAXABLE	VALUE	58,900				58,900	
GRAND LIST V	/ALUES	589.00				589.00	
	MUNICIPAL T	AXES			EDUCATIO	N TAXES	$\overline{}$
TAX RATE NAME	TAX RATE	x GRAND LIST =	TAXES	TAX RATE NAME	TAX RATE	x GRAND LIST =	TAXES
Municipal	1.0189	x589.00=	600.10				
Local Agreement	0.0103	x589.00=	6.07	NONHOMESTEAD EDUCATION	1.4391	x589.00=	847.63

MONICII ALL IAMED					EDUCATION TAMES					
TAX RATE NAME	TAX RATE	x GRAND LIST =	TAXES	TAX	RATE N	IAME	TAX RA	ATE x GI	RAND LIST =	TAXES
Municipal Local Agreement	1.0189 0.0103	x589.00= x589.00=	600.10 6.07		OMESTEAL	D EDUCA	TION 1.	4391	x589.00=	847.63
							se side for edu alculation info			
				1	Paymen	ts	TOTAL 1	EDUCATIO	N TAX	847.63
				1	09/10	)/2023	EDUCATION	STATE PA	AYMENT	
							EDUCATIO	N NET TA	XX DUE	
				2	12/10	)/2023		TAX S	UMMARY	
							Mun	icipal	+ Educati	.on
	MOMAT MINI	ICIPAL TAX	606.17	3	03/10	)/2024	7	TOTAL TA	х	1,453.80
м	UNICIPAL STA		000.17	_	/		TOTAL STAT	E PAYMEN	)T	
	MUNICIPAL NE			4	05/10	0/2024	TOTAL NE	TAX D	JE	
(	MONITOIPAL NE	II IIII DOE							_	)

DETACH THE STUBS BELOW AND RETURN WITH YOUR PAYMENT

#### TOWN OF READSBORO **TAX YEAR** 023-2024

1ST PAYMENT DUE 09/10/2023 OWNER NAME KESSLER CAPITAL PARCEL ID VSCL207.

TUUOMA DUE THUUNA 0.00 PAID Bal Due

## TOWN OF READSBORO

**TAX YEAR** 023-2024

2NE	PAYMENT DUE					
12/	12/10/2023					
	OWNER NAME					
KESSLEI	KESSLER CAPITAL					
	PARCEL ID					
VSCL207.						
AMOUNT						
DUE						
AMOUNT	0.00					
PAID						
Bal						
Due						

#### TOWN OF READSBORO **TAX YEAR**023-2024

3RD PAYMENT DUE 03/10/2024 OWNER NAME KESSLER CAPITAL PARCEL ID

VSCL207. AMOUNT DUE AMOUNT 0.00 PAID

### TOWN OF READSBORO **TAX YEAR** 2023-2024

<b>4TH</b>	PAYMENT	DUE				
05	05/10/2024					
	WNER NAM	<u>.</u>				
KESSLER	KESSLER CAPITAL					
	PARCEL ID					
VSCL207	VSCL207.					
AMOUNT						
DUE						
AMOUNT		0.00				
PAID		0.00				
Bal						
Due						





Bal

Due





## TOWN OF READSBORO

## PO BOX 187

## READSBORO VT 05350 clerk@readsborovt.org (802) 423-5405

Turn over to the new owner if you have sold this property.

PARCEL ID	BILL DATE	TAX YEAR
ALPS080.022	07/18/2023	2023-2024

TAXES UNPAID AFTER THE DUE DATE ARE DELINQUENT. MAXIMUM INTEREST AS ALLOWED BY LAW WILL BE CHARGED IN ADDITION TO A COLLECTORS FEE OF 8%. YOUR COOPERATION IS GREATLY APPRECIATED.

Description: LAND & DWELLING

TAX BILL

Location: 530 HEARTWELLVILLE VIEW DR

KILLIAN EDWARD JR
KILLIAN MICHELE
PO BOX 102
TRANQUIALTY NJ 07879

 SPAN # 513-161-10336
 SCL CODE: 161

 TOTAL PARCEL ACRES
 2.00

FOR INCOME TAX PURPOSES

		101(11/001111 11/11 10111 00110
ASSESSED V	ALUE	NONHOMESTEAD
REAL	314,900	314,900
TOTAL TAXABLE VALUE	314,900	314,900
GRAND LIST VALUES	3,149.00	3,149.00

( GRAND LIST	VALUES	• , .	143.00									_	, 110	• • •	
	MUNICIPAL T	AXES							ED	UCATIO	ON T	AXES			
TAX RATE NAME	TAX RATE	x GRAND	LIST =	TAXES	TAX	RATE	NAME		TAX	RATE	x	GRAND	LIST	=	TAXES
Municipal Local Agreement	1.0189 0.0103		149.00= 149.00=	3,208.52 32.43		OMESTE	AD EDU	CATION		1.4391		x3,	149.00	=	4,531.73
								erse side calculat							
						Payme	ents			L EDU					4,531.73
					1	09/	10/202	5		N STA					
					2	12/	10/202	3				SUM			1
					3	03/	10/202	4	Ų	unici	-		duca		
	TOTAL MUN	ICIPAL 7	TAX	3,240.95	-	007	,			TOTA					7,772.68
м	UNICIPAL STA	TE PAYM	ENT		4	05/	10/202	TOTA	L ST	ATE P	AYM	ENT			
	MUNICIPAL N	ET TAX I	DUE						TAL	NET T	AX I	DUE			

#### DETACH THE STUBS BELOW AND RETURN WITH YOUR PAYMENT

## TOWN OF READSBORO TAX YEAR 023-2024

		$\overline{}$				
1ST	PAYMENT	DUE				
09/	09/10/2023					
(	OWNER NAM	Œ				
KILLIAN EDWARD JR						
	PARCEL II	)				
ALPS080.022						
AMOUNT						
DUE						
TUUOMA		0.00				
PAID		0.00				
Bal						
Due		,				

## TOWN OF READSBORO TAX YEAR 023-2024

0375					
2NL	PAYMENT DUE				
12/	10/2023				
	OWNER NAME				
KILLIAN	KILLIAN EDWARD JR				
PARCEL ID					
ALPS080	ALPS080.022				
AMOUNT					
DUE					
TRUOMA	0.00				
PAID					
Bal	_				
Due					

## TOWN OF READSBORO TAX YEAR023-2024

3RI	PAYMENT DUE				
03,	03/10/2024				
	OWNER NAME				
KILLIAN	EDWARD JR				
	PARCEL ID				
ALPS08	ALPS080.022				
AMOUNT					
DUE					
AMOUNT	0.00				
PAID	0.00				
Bal	_				
Due					

4TH	PAYMENT	DUE				
05/10/2024						
C	WNER NAM	C.				
KILLIAN	EDWARD JR					
	PARCEL II	)				
ALPS080	.022					
AMOUNT						
DUE						
AMOUNT		0.00				
PAID		0.00				
Bal						
Due						









## TOWN OF READSBORO

## PO BOX 187

### READSBORO VT 05350 clerk@readsborovt.org (802) 423-5405

Turn over to the new owner if you have sold this property.

 PARCEL ID
 BILL DATE
 TAX YEAR

 T29X470.
 07/18/2023
 2023-2024

TAXES UNPAID AFTER THE DUE DATE ARE DELINQUENT. MAXIMUM INTEREST AS ALLOWED BY LAW WILL BE CHARGED IN ADDITION TO A COLLECTORS FEE OF 8%. YOUR COOPERATION IS GREATLY APPRECIATED.

Description: LAND & CAMP

TAX BILL

Location: 1341 BAILEY HILL RD

KIM PETER
CALADO CRISTINA M
692 JOHN CHRISTIAN DRIVE

BRIDGEWATER NJ 08807

 SPAN # 513-161-10482
 SCL CODE: 161

 TOTAL PARCEL ACRES
 7.04

FOR INCOME TAX PURPOSES

		TOTAL TRANSPORT TIME TOTAL OBER
ASSESSED V	ALUE	NONHOMESTEAD
REAL	85,400	85,400
TOTAL TAXABLE VALUE	85,400	85,400
GRAND LIST VALUES	854.00	854.00

	MUNICIPAL T	AXES						El	UCATIO	N TAXE	ES	
TAX RATE NAME	TAX RATE	x GRAND	LIST =	TAXES	TAX	RATE	NAME	TAX	RATE	x GRA	AND LIST =	TAXES
Municipal	1.0189	x8	54.00=	870.13								
Local Agreement	0.0103	x8	54.00=	8.80	NONHO	OMESTE	AD EDU	CATION	1.4391		x854.00=	1,228.99
								erse side for calculation				
						Payme	nts	TOTA	L EDU	CATION	TAX	1,228.99
					1	09/	10/202	3 EDUCATIO	N STA	TE PAY	MENT	
								EDUCAT	ION NI	ET TA	C DUE	
					2	12/	10/202	3	11	AX SU	JMMARY	
								M	unici	pal 4	- Educat	ion
	TOTAL MUNI	CTDAT TO	אי	878.93	3	03/	10/202	4	TOT	L TAX	3	2,107.92
м	UNICIPAL STAT			370.33	4			TOTAL ST	ATE P	AYMENT	r	
M	MUNICIPAL NE				-1	05/	10/202	TOTAL	NET T	אוזם א	7.	
	MONICIPAL NE	I IAA D	OE.					TOTAL	., 11	L. DUI	-	

#### DETACH THE STUBS BELOW AND RETURN WITH YOUR PAYMENT

## TOWN OF READSBORO TAX YEAR 023-2024

1ST	PAYMENT	DUE					
09/10/2023							
	OWNER NAME						
KIM PETE	R						
	PARCEL II	`					
	PARCEL II	<u>,                                      </u>					
T29X470.							
AMOUNT							
DUE							
TUUOMA		0.00					
PAID		0.00					
Bal							
Due							

## TOWN OF READSBORO TAX YEAR 023-2024

2ND PAYMENT DUE

12/10/2023

OWNER NAME

KIM PETER

PARCEL ID

T29X470.

AMOUNT
DUE

AMOUNT
PAID

Bal
Due

## TOWN OF READSBORO TAX YEAR023-2024

(3RI	PAYMENT DUE						
03.	03/10/2024						
OWNER NAME							
KIM PET	ER						
	PARCEL ID						
T29X47	0.						
AMOUNT							
DUE							
AMOUNT	0.00						
PAID	0.00						
Bal							
Due							

4TH	PAYMEN'	T DUE							
05/10/2024									
OWNER NAME									
KIM PETE	R								
	PARCEL :	ID							
T29X470.	•								
AMOUNT									
DUE									
AMOUNT		0.00							
PAID		0.00							
Bal									
Due									









## TOWN OF READSBORO

## PO BOX 187

## READSBORO VT 05350 clerk@readsborovt.org (802) 423-5405

Turn over to the new owner if you have sold this property.

14.34

PARCEL ID	BILL DATE	TAX YEAR
T19X300.	07/18/2023	2023-2024

TAXES UNPAID AFTER THE DUE DATE ARE DELINQUENT. MAXIMUM INTEREST AS ALLOWED BY LAW WILL BE CHARGED IN ADDITION TO A COLLECTORS FEE OF 8%. YOUR COOPERATION IS GREATLY APPRECIATED.

Description: LAND

Location: WILEY MOUNTAIN DR

TAX BILL

KING BRUCE PO BOX 153

READSBORO VT 05350

SPAN # 513-161-10501 SCL CODE: 161 TOTAL PARCEL ACRES

FOR INCOME TAX PURPOSES

ASSESSED V	ALUE	NONHOMESTEAD
REAL	46,100	46,100
TOTAL TAXABLE VALUE	46,100	46,100
GRAND LIST VALUES	461.00	461.00

						EDU	JCATIO	N TAX	ES					
TAX RATE NAME	TAX RATE	x GRAND	LIST =	TAXES	TAX	RATE	NAME		TAX	RATE	x GR	AND L	IST =	TAXES
Municipal Local Agreement	1.0189 0.0103		51.00= 51.00=	469.70 4.75		OMESTE	AD EDU	JCATION		1.4391		x461	.00=	663.43
								erse side calculati						
						Payme	nts	Т	OTAL	EDUC	CATIO	N TAX	3	663.43
					1	09/	10/202			STAT			=	
					2	12/	10/202	3				UMMA		
					3	03/	10/202	1	Μt				ucati	
	TOTAL MUNI	CIPAL T	AX	474.45	-	037	10/202	7		TOTA	L TA	K		1,137.88
ΣM	UNICIPAL STAT	CE PAYME	NT		4	05/	10/202	TOTAL	STA	TE P	AYMEN	T		
	MUNICIPAL NE	TAX DU	JE					TOT	AL N	ET T	X DU	E		

#### DETACH THE STUBS BELOW AND RETURN WITH YOUR PAYMENT

#### TOWN OF READSBORO TAX YEAR 023-2024

1ST PAYMENT DUE 09/10/2023 OWNER NAME KING BRUCE PARCEL ID T19X300. **AMOUNT** DUE THUUNA 43.08 PAID Bal Due

#### TOWN OF READSBORO **TAX YEAR** 023-2024

2ND PAYMENT DUE 12/10/2023 OWNER NAME KING BRUCE PARCEL ID T19X300. AMOUNT DUE THUUMA 0.00 PAID Bal Due

#### TOWN OF READSBORO **TAX YEAR**023-2024

3RD PAYMENT DUE 03/10/2024 OWNER NAME KING BRUCE PARCEL ID T19X300. AMOUNT DUE AMOUNT 0.00 PAID Bal Due

<b>4</b> TH	PAYMENT	DUE						
05/10/2024								
	OWNER NAME							
KING BRU	CE							
	PARCEL II	)						
T19X300.	,							
TRUOMA								
DUE								
AMOUNT		0.00						
PAID		0.00						
Bal								
Due								











## TOWN OF READSBORO

### PO BOX 187

### READSBORO VT 05350 clerk@readsborovt.org (802) 423-5405

Turn over to the new owner if you have sold this property.

 PARCEL ID
 BILL DATE
 TAX YEAR

 ALPS010.147
 07/18/2023
 2023-2024

TAXES UNPAID AFTER THE DUE DATE ARE DELINQUENT. MAXIMUM INTEREST AS ALLOWED BY LAW WILL BE CHARGED IN ADDITION TO A COLLECTORS FEE OF 8%. YOUR COOPERATION IS GREATLY APPRECIATED.

Description: LAND Location: OBERDORF RD

TAX BILL

KITSELMAN ALFRED W III KITSELMAN MICHAEL, MARCHETTI KRISTEN

23 OLD ORCHARD ROAD RIVERSIDE CT 06878

 SPAN # 513-161-10416
 SCL CODE: 161

 TOTAL PARCEL ACRES
 1.00

FOR INCOME TAX PURPOSES

ASSESSED VA	LUE	NONHOMESTEAD
REAL	10,800	10,800
TOTAL TAXABLE VALUE	10,800	10,800
GRAND LIST VALUES	108.00	108.00
MUNICIPAL TA	AXES	EDUCATION TAXES
		#3.17.50 #3.17.53.#5 #3.17.50 #3.17.50 #3.17.50 #3.17.50 #3.17.50 #3.17.50 #3.17.50 #3.17.50 #3.17.50 #3.17.50

MUNICIPAL TAXES								I	DUCATIO	N TAXE	S	$\overline{}$
TAX RATE NAME	TAX RATE	x GRAND	LIST =	TAXES	TAX	RATE	NAME		X RATE		AND LIST =	TAXES
Municipal Local Agreement	1.0189 0.0103		08.00= 08.00=	110.03 1.11		OMESTE	AD EDU	CATION	1.4391		x108.00=	155.42
								erse side fo calculation				
						Payme	nts	TOT	AL EDU	CATION	TAX	155.42
					1	09/	10/202		ON STA			
					2	12/	10/202	3	Į.	'AX SU	JMMARY	
									Munici	pal +	- Education	n
	TOTAL MUNI	СТРАТ, Т	AX	111.14	3	03/	10/202	4	TOT	L TAX	:	266.56
MU	JNICIPAL STAT				4	05/	10/202	TOTAL S	TATE P	AYMENT	ŗ	
	MUNICIPAL NE	TAX D	UE			037	10/202		NET T	AX DUE	2	

#### DETACH THE STUBS BELOW AND RETURN WITH YOUR PAYMENT

## TOWN OF READSBORO TAX YEAR 023-2024

1ST PAYMENT DUE

09/10/2023

OWNER NAME

KITSELMAN ALFRED W III

PARCEL ID

ALPS010.147

AMOUNT
DUE

AMOUNT
PAID

Bal

## TOWN OF READSBORO TAX YEAR 023-2024

2ND PAYMENT DUE

12/10/2023

OWNER NAME

KITSELMAN ALFRED W III

PARCEL ID

ALPS010.147

AMOUNT
DUE

AMOUNT
PAID

Bal
Due

## TOWN OF READSBORO TAX YEAR023-2024

O3/10/2024

OWNER NAME

KITSELMAN ALFRED W III

PARCEL ID

ALPS010.147

AMOUNT
DUE

AMOUNT
PAID

Bal
Due


## TOWN OF READSBORO TAX YEAR 2023-2024

( 4TH	PAYMENT DUE						
05,	05/10/2024						
C	WNER NAME						
KITSELMA	KITSELMAN ALFRED W III						
	PARCEL ID						
ALPS010.	.147						
AMOUNT							
DUE							
AMOUNT	0.00						
PAID	0.00						
Bal							
Due							



Due







# TOWN OF READSBORO

## PO BOX 187

### READSBORO VT 05350 clerk@readsborovt.org (802) 423-5405

Turn over to the new owner if you have sold this property.

PARCEL ID BILL DATE | TAX YEAR VMAN129. 07/18/2023 2023-2024

TAXES UNPAID AFTER THE DUE DATE ARE DELINQUENT. MAXIMUM INTEREST AS ALLOWED BY LAW WILL BE CHARGED IN ADDITION TO A COLLECTORS FEE OF 8%. YOUR COOPERATION IS GREATLY APPRECIATED.

Description: LAND & DWELLING

TAX BILL

Location: 6975 MAIN ST

KNAPP **JAMES** R PO BOX 51

W WARDSBORO VT 05360-0051

SCL CODE: 161 SPAN # 513-161-10275 TOTAL PARCEL ACRES 14.10

FOR INCOME TAX PURPOSES

ASSESSED V	ALUE	NONHOMESTEAD
REAL	51,400	51,400
-	<del></del>	
TOTAL TAXABLE VALUE	51,400	51,400
GRAND LIST VALUES	514.00	514.00
MUNITOTRAL	TA VEC	EDUCATION TAYES

MUNICIPAL TAXES						EDUCATION TAXES	=
TAX RATE NAME		GRAND LIST =	TAXES	TAX RATE	NAME		XES
Municipal Local Agreement	1.0189 0.0103	x514.00= x514.00=	523.69 5.29	NONHOMEST	EAD EDU	DUCATION 1.4391 x514.00= 739	39.70
						everse side for education ce calculation information.	
				Paym	ents	TOTAL EDUCATION TAX 739	9.70
				1 09,	/10/202	EDUCATION STATE PAYMENT EDUCATION NET TAX DUE	
				2 12,	10/202		
				3 03	10/202	Municipal + Education	
	TOTAL MUNICI	IPAL TAX	528.98		,	TOTAL TAX 1,268	. 68
	NICIPAL STATE			4 05,	10/202		
	MUNICIPAL NET	TAX DUE				TOTAL NET TAX DUE	

#### DETACH THE STUBS BELOW AND RETURN WITH YOUR PAYMENT

### TOWN OF READSBORO TAX YEAR 023-2024

1ST PAYMENT DUE 09/10/2023 OWNER NAME KNAPP JAMES R PARCEL ID VMAN129. TUUOMA DUE THUUMA 0.00 PAID Bal Due

# TOWN OF READSBORO

TAX YEAR 023-2024

2ND	PAYME	NT	DUE
12/	10/202	3	
	OWNER I	NAM	E
KNAPP	JAMES	R	
	PARCEI	. II	
VMAN129	).		
TRUDOMA			
DUE			
TRUDOMA			0.00
PAID			0.00
Bal			
Due			

### TOWN OF READSBORO TAX YEAR023-2024


3RD PAYMENT DUE 03/10/2024 OWNER NAME KNAPP JAMES PARCEL ID VMAN129. AMOUNT DUE AMOUNT 0.00 PAID Bal

### TOWN OF READSBORO **TAX YEAR** 2023-2024

<b>4TH</b>	PAYN	ÆNT.	DUE
05	/10/2	024	
	WNER	NAM	E
KNAPP	JAMES	R	
	PARCE	EL II	)
VMAN129			
AMOUNT			
DUE			
AMOUNT			0.00
PAID			0.00
Bal			
Due			







Due



# TOWN OF READSBORO

# PO BOX 187

### READSBORO VT 05350 clerk@readsborovt.org (802) 423-5405

Turn over to the new owner if you have sold this property.

PARCEL ID	BILL DATE	TAX YEAR
DH0X006.	07/18/2023	2023-2024

TAXES UNPAID AFTER THE DUE DATE ARE DELINQUENT. MAXIMUM INTEREST AS ALLOWED BY LAW WILL BE CHARGED IN ADDITION TO A COLLECTORS FEE OF 8%. YOUR COOPERATION IS GREATLY APPRECIATED.

Description: LAND Location: RUE MADELINE

TAX BILL

KOBLIN GERALD & RUTH 214 JEWETT RD

UPPER NYACK NY 10960

SPAN # 513-161-10418 SCL CODE: 161 TOTAL PARCEL ACRES 1.00

FOR INCOME TAX PURPOSES

ASSE	ESSED VALUE		NONHOMESTEAD				
REAL	12,000		12,000				
TOTAL TAXABLE VAL	UE 12,000		12,000				
GRAND LIST VALU	JES 120.00		120.00				
MU	NICIPAL TAXES		EDUCATION TAXES				
TAX RATE NAME	TAX RATE x GRAND LIST =	TAXES TAX RATE NAME	TAX RATE $x$ GRAND LIST = TAXES				

$\succ$	MUNICIPAL TAX	7.5		l e			पान	UCATION	πανπ:	ς	
TAX RATE NAME		GRAND LIS	T = TAXES	TAX	RATE	NAME		RATE		ND LIST =	TAXES
Municipal Local Agreement	1.0189 0.0103	x120.0 x120.0			)MESTE	AD EDU	JCATION	1.4391		x120.00=	172.69
							verse side for e calculation i				
				1	Payme	<b>nts</b>		L EDUC			172.69
					037	20,202	EDUCAT	ION NE	T TAX	DUE	
				2	12/	10/202				MMARY	
				3	03/1	10/202			al + L TAX	Education	296.16
	TOTAL MUNICI		123.47				TOTAL ST				290.10
	NICIPAL STATE MUNICIPAL NET			4	05/1	10/202	TOTAL				

#### DETACH THE STUBS BELOW AND RETURN WITH YOUR PAYMENT

### TOWN OF READSBORO **TAX YEAR** 023-2024

1ST	PAYMENT DUE
09/1	10/2023
(	OWNER NAME
KOBLIN G	ERALD & RUTH
:	PARCEL ID
рнохооб.	
AMOUNT	
DUE	
AMOUNT	0.00
PAID	<b>0.00</b>
Bal	
Due	)

### TOWN OF READSBORO **TAX YEAR** 023-2024

2NE	PAYMENT DUE
12/	10/2023
	OWNER NAME
KOBLIN	GERALD & RUTH
	PARCEL ID
DH0X00	5.
AMOUNT	
DUE	
AMOUNT	0.00
PAID	
Bal	
Due	

### TOWN OF READSBORO **TAX YEAR**023-2024

3RI	PAYMENT DUE						
03/10/2024							
	OWNER NAME						
KOBLIN	GERALD & RUTH						
	PARCEL ID						
DH0X00	6.						
AMOUNT							
DUE							
AMOUNT	0.00						
PAID	0.00						
Bal							
Due							

<b>4</b> TH	PAYMENT DUE							
05/10/2024								
0	WNER NAME							
KOBLIN G	ERALD & RUTH							
	PARCEL ID							
DH0X006.	,							
TRUOMA								
DUE								
TUUOMA	0.00							
PAID	0.00							
Bal								
Due								











# TOWN OF READSBORO

### PO BOX 187

### READSBORO VT 05350 clerk@readsborovt.org (802) 423-5405

Turn over to the new owner if you have sold this property.

PARCEL ID BILL DATE TAX YEAR T01X875. 07/18/2023 2023-2024

TAXES UNPAID AFTER THE DUE DATE ARE DELINQUENT. MAXIMUM INTEREST AS ALLOWED BY LAW WILL BE CHARGED IN ADDITION TO A COLLECTORS FEE OF 8%. YOUR COOPERATION IS GREATLY APPRECIATED.

Description: LAND & MHO Location: 1531 VT ROUTE 100

TAX BILL

KOGUT JAMIE D 1531 VT ROUTE 100 READSBORO VT 05350

HOUSESITE TAX INFORMATION SPAN # 513-161-10176 SCL CODE: 161 TOTAL PARCEL ACRES 21.22 HOUSESITE VALUE 229,100 HOUSESITE EDUCATION TAX 3,032.60 HOUSESITE MUNICIPAL TAX 2,357.90 HOUSESITE TOTAL TAX 5,390.50

FOR INCOME TAX PURPOSES

					- TOK INCOME TAX TOKEOBER	<del>'</del>
	ASSESSED VAL	·UE		HOMESTEA	ND	
REAL		260,800		260,800		
TOTAL TAXABLE	VALUE	260,800		260,800		
GRAND LIST	VALUES	2,608.00		2,608.00		
	MUNICIPAL TAX	XES			EDUCATION TAXES	
TAX RATE NAME	TAX RATE 2	k GRAND LIST =	TAXES	TAX RATE NAME	TAX RATE x GRAND LIST =	TAXES
Municipal Local Agreement	1.0189 0.0103	x2,608.00= x2,608.00=	2,657.29 26.86	HOMESTEAD EDUCATION	ON 1.3237 x2,608.00=	3,452.21
					ese side for education calculation information.	
				Payments	TOTAL EDUCATION TAX	3,452.21
				1 09/10/2023	EDUCATION STATE PAYMENT EDUCATION NET TAX DUE	
				2 12/10/2023	TAX SUMMARY Municipal + Educati	ion
				3 03/10/2024	TOTAL TAX	6,136.36
	TOTAL MUNIC		2,684.15		TOTAL STATE PAYMENT	0,130.30
М	UNICIPAL STATE			4 05/10/2024		
	MUNICIPAL NET	TAX DUE			TOTAL NET TAX DUE	
	DET	ארט שטע כשוועכ ו	BELOW AND	PETTION WITH VO	IID DAVMENT	

### TOWN OF READSBORO **TAX YEAR** 023-2024

$\overline{}$	
1ST	PAYMENT DUE
09/2	10/2023
(	OWNER NAME
KOGUT JA	MIE D
:	PARCEL ID
r01x875.	
AMOUNT	
DUE	
TRUOMA	0.00
PAID	0.00
Bal	
Due	

### TOWN OF READSBORO **TAX YEAR** 023-2024

2NE	PAYMENT DUE
12/	10/2023
	OWNER NAME
KOGUT	JAMIE D
	PARCEL ID
T01X875	5.
AMOUNT	
DUE	
TRUOMA	0.00
PAID	
Bal	
Due	

### TOWN OF READSBORO **TAX YEAR**023-2024

3RI	PAYMENT DUE
03.	/10/2024
	OWNER NAME
KOGUT J	AMIE D
	PARCEL ID
T01X87	5.
AMOUNT	
DUE	
AMOUNT	0.00
PAID	0.00
Bal	
Due	

<b>4</b> TH	PAYMENT	DUE					
05/10/2024							
C	WNER NAM	E					
KOGUT JA	MIE D						
	PARCEL II	)					
T01X875.							
AMOUNT							
DUE							
TUUOMA		0.00					
PAID		0.00					
Bal							
Due							









# TOWN OF READSBORO

### PO BOX 187

### READSBORO VT 05350 clerk@readsborovt.org (802) 423-5405

Turn over to the new owner if you have sold this property.

PARCEL ID BILL DATE TAX YEAR T10X100. 07/18/2023 2023-2024

TAXES UNPAID AFTER THE DUE DATE ARE DELINQUENT. MAXIMUM INTEREST AS ALLOWED BY LAW WILL BE CHARGED IN ADDITION TO A COLLECTORS FEE OF 8%. YOUR COOPERATION IS GREATLY APPRECIATED.

Description: LAND & DWELLING Location: 219 JOHN BIRCH DR

TAX BILL

KOLKEBECK DAVID OBERLY MARY L 219 JOHN BIRCH DRIVE READSBORO VT 05350

HOUSESITE TAX INFORMATION SPAN # 513-161-10514 SCL CODE: 161 151.20 TOTAL PARCEL ACRES HOUSESITE VALUE 274,800 HOUSESITE EDUCATION TAX 3,637.53 HOUSESITE MUNICIPAL TAX 2,828.24 HOUSESITE TOTAL TAX 6,465.77

					FOR INCOME	TAX PURPOSES	
1	ASSESSED V	ALUE		HOMESTEAD			
REAL		385,400		385,400			
EXEMPTION							
LAND USE	-	81 <b>,</b> 600		81,600			
TOTAL TAXABLE	VALUE	303,800		303,800			
GRAND LIST V	/ALUES	3,038.00		3,038.00			
	MUNICIPAL 1	TAXES			EDUCATIO	N TAXES	
TAX RATE NAME	TAX RATE	x GRAND LIST =	TAXES	TAX RATE NAME	TAX RATE	x GRAND LIST =	TAXES
Municipal Local Agreement	1.0189	•	3,095.39 31.29	HOMESTEAD EDUCATION	1.3237	x3,038.00=	4,021.40

MUNICIPAL TAXES								EDUCATION TAXES
TAX RATE NAME	TAX RATE	x GRAND	LIST =	TAXES	TAX 1	RATE	NAME	TAX RATE x GRAND LIST = TAXES
Municipal Local Agreement	1.0189 0.0103	•	38.00= 38.00=	3,095.39 31.29		TEAD	EDUCATIO	ON 1.3237 x3,038.00= 4,021.40
								rse side for education calculation information.
					I	ayme	ents	TOTAL EDUCATION TAX 4,021.40
					1	09/	10/2023	EDUCATION STATE PAYMENT
								EDUCATION NET TAX DUE
					2	12/	10/2023	TAX SUMMARY
								Municipal + Education
	momar agrara	CTDAT M	3.7	3,126.68	3	03/	10/2024	TOTAL TAX 7,148.08
	TOTAL MUNI 'UNICIPAL STA			3,120.00	4			TOTAL STATE PAYMENT
M	MUNICIPAL NE				4	05/	10/2024	TOTAL NET TAX DUE
	MONICIPAL NE	II IAA D	011					

#### DETACH THE STUBS BELOW AND RETURN WITH YOUR PAYMENT

### TOWN OF READSBORO **TAX YEAR** 023-2024

1ST	PAYMENT DUE
09/1	10/2023
	OWNER NAME
KOLKEBEC	K DAVID
	PARCEL ID
T10X100.	
AMOUNT	
DUE	
TUUOMA	0.00
PAID	0.00
Bal	
Due	

# TOWN OF READSBORO

TAX YEAR 023-2024

2NE	PAYMENT DUE
12/	10/2023
	OWNER NAME
KOLKEBE	ECK DAVID
	PARCEL ID
T10X100	).
AMOUNT	
DUE	
TRUOMA	0.00
PAID	
Bal	
Due	

# TOWN OF READSBORO

TAX YEAR023-2024 3RD PAYMENT DUE 03/10/2024 OWNER NAME KOLKEBECK DAVID PARCEL ID T10X100. AMOUNT DUE AMOUNT 0.00 PAID Bal

### TOWN OF READSBORO **TAX YEAR** 2023-2024

<b>4</b> TH	PAYMENT	DUE
05	/10/2024	
	WNER NAM	E
KOLKEBEC	K DAVID	
	PARCEL II	)
T10X100	•	
TRUOMA		
DUE		
TRUOMA		0.00
PAID		0.00
Bal		•
Due		







Due





# TOWN OF READSBORO

### PO BOX 187

### READSBORO VT 05350 clerk@readsborovt.org (802) 423-5405

Turn over to the new owner if you have sold this property.

 PARCEL ID
 BILL DATE
 TAX YEAR

 ALPS010.053
 07/18/2023
 2023-2024

TAXES UNPAID AFTER THE DUE DATE ARE DELINQUENT. MAXIMUM INTEREST AS ALLOWED BY LAW WILL BE CHARGED IN ADDITION TO A COLLECTORS FEE OF 8%. YOUR COOPERATION IS GREATLY APPRECIATED.

Description: LAND

Location: ALPENDORF AVE

TAX BILL

KOSA IRENE

6504 BLACK HORSE PIKE UNIT 102 EGG HARBOR TOWNSHIP NJ 08234 

 SPAN # 513-161-10423
 SCL CODE: 161

 TOTAL PARCEL ACRES
 1.10

FOR INCOME TAX PURPOSES

ASSESSED V	ALUE	NONHOMESTEAD
REAL	12,200	12,200
TOTAL TAXABLE VALUE	12,200	12,200
GRAND LIST VALUES	122.00	122.00
(#11777517 #	31797	MATTOR METOLS MATTER

$\succeq$	VIIVITATENT MI	VEO						757	TTO A DITO	T MASS	~	$\longrightarrow$
MUNICIPAL TAXES									DUCATIO			
TAX RATE NAME	TAX RATE	x GRAND	LIST =	TAXES	TAX	RATE	NAME	TAX	RATE	x GRA	ND LIST =	TAXES
Municipal	1.0189	x1:	22.00=	124.29								
Local Agreement	0.0103	x1:	22.00=	1.26	NONH	OMESTE	AD EDU	JCATION	1.4391		x122.00=	175.57
								erse side for calculation				
						Payme	nts	TOTA	L EDUC	ATION	TAX	175.57
					1	09/	10/202	3 EDUCATIO	N STAT	E PAY	MENT	
						,	,		ION NE	T TAX	DUE	
					2	12/	10/202	:3	Į.	AX SU	MMARY	
								M	unici	pal +	Education	
				105 55	3	03/	10/202	4	TOTA	L TAX		301.12
	TOTAL MUNI			125.55				TOTAL ST	מם שידעי	VMENT	1	
M	UNICIPAL STAT	E PAYME	NT		4	05/	10/202	4				
	MUNICIPAL NE	TAX D	UE					TOTAL	NET TA	X DUE	1	

#### DETACH THE STUBS BELOW AND RETURN WITH YOUR PAYMENT

# TOWN OF READSBORO TAX YEAR 023-2024

1ST PAYMENT DUE

09/10/2023

OWNER NAME

KOSA IRENE

PARCEL ID

ALPS010.053

AMOUNT
DUE

AMOUNT
PAID

Bal

# TOWN OF READSBORO

**TAX YEAR** 023-2024

2NE	PAYMENT DUE							
12/	12/10/2023							
	OWNER NAME							
KOSA II	RENE							
	PARCEL ID							
ALPS010	0.053							
AMOUNT								
DUE								
TRUOMA	0.00							
PAID	0.00							
Bal								
Due								

# TOWN OF READSBORO

**TAX YEAR**023-2024

3RI	D PAYMENT DUE	`
03.	/10/2024	
	OWNER NAME	
KOSA IR	RENE	
	PARCEL ID	
ALPS01	0.053	
AMOUNT		-
DUE		
AMOUNT	0.00	_
PAID	0.00	
Bal		_
Due		)
_		

# **TOWN OF READSBORO TAX YEAR** 2023-2024

<b>4</b> TH	PAYMENT DUE
05.	/10/2024
C	WNER NAME
KOSA IRE	NE
	PARCEL ID
ALPS010.	.053
THUUMA	
DUE	
TUUOMA	0.00
PAID	0.00
Bal	
Due	



Due







# TOWN OF READSBORO

### PO BOX 187

### READSBORO VT 05350 clerk@readsborovt.org (802) 423-5405

Turn over to the new owner if you have sold this property.

BILL DATE	TAX YEAR
07/18/2023	2023-2024
	<b>BILL DATE</b> 07/18/2023

TAXES UNPAID AFTER THE DUE DATE ARE DELINQUENT. MAXIMUM INTEREST AS ALLOWED BY LAW WILL BE CHARGED IN ADDITION TO A COLLECTORS FEE OF 8%. YOUR COOPERATION IS GREATLY APPRECIATED.

Description: LAND

Location: FREEZING HOLE DR

TAX BILL

KOSSI JOSEPH JR 261 WOODROW AVE

BRIDGEPORT CT 06606-3939

SPAN # 513-161-10424 SCL CODE: 161 TOTAL PARCEL ACRES 10.10

FOR INCOME TAX PURPOSES

ASSESSED V	ALUE	NONHOMESTEAD
REAL	37,600	37,600
TOTAL TAXABLE VALUE	37,600	37,600
GRAND LIST VALUES	376.00	376.00
MINITOTRAL	TAYEC	EDUCATION TAYES

	MUNICIPAL T	AXES							EDUCATION	ON TAX	ES	
TAX RATE NAME	TAX RATE	x GRAND	LIST =	TAXES	TAX	RATE	NAME	T#	X RATE	x GR	AND LIST =	TAXES
Municipal Local Agreement	1.0189 0.0103		76.00= 76.00=	383.11 3.87		OMESTE	AD EDU	CATION	1.4391		x376.00=	541.10
						-		erse side fo calculation				
						Payme	nts	TOT	AL EDU	CATIO	N TAX	541.10
					1		10/202		ON STA			
					2	12/	10/202				UMMARY + Education	1
	TOTAL MUNI	CIPAL T	'AX	386.98	3	03/	10/202	4	TOT	AL TA	х	928.08
M	UNICIPAL STAT MUNICIPAL NE				4	05/	10/202		NET T			

#### DETACH THE STUBS BELOW AND RETURN WITH YOUR PAYMENT

### TOWN OF READSBORO **TAX YEAR** 023-2024

_	
<b>1ST</b>	PAYMENT DUE
09/1	10/2023
	OWNER NAME
KOSSI JO	SEPH JR
	PARCEL ID
T26X100.	
AMOUNT	
DUE	
TOUOMA	0.00
PAID	0.00
Bal	
Due	

# TOWN OF READSBORO

**TAX YEAR** 023-2024

2NE	PAYMENT DUE
12/	10/2023
	OWNER NAME
KOSSI d	JOSEPH JR
	PARCEL ID
T26X100	0.
AMOUNT	
DUE	
TUUOMA	0.00
PAID	0.00
Bal	
Due	

### TOWN OF READSBORO **TAX YEAR**023-2024

3RD PAYMENT DUE 03/10/2024 OWNER NAME KOSSI JOSEPH JR PARCEL ID T26X100. AMOUNT DUE AMOUNT 0.00 PAID Bal Due

<b>4</b> TH	PAYMEN	T DUE
05,	/10/202	4
C	WNER NA	ME
KOSSI JO	SEPH JR	
	PARCEL	ID
T26X100.		•
AMOUNT		
DUE		
AMOUNT		0.00
PAID		0.00
Bal	·	
Due		







# TOWN OF READSBORO

### PO BOX 187

### READSBORO VT 05350 clerk@readsborovt.org (802) 423-5405

Turn over to the new owner if you have sold this property.

PARCEL ID	BILL DATE	TAX YEAR
ALPS010.023	07/18/2023	2023-2024

TAXES UNPAID AFTER THE DUE DATE ARE DELINQUENT. MAXIMUM INTEREST AS ALLOWED BY LAW WILL BE CHARGED IN ADDITION TO A COLLECTORS FEE OF 8%. YOUR COOPERATION IS GREATLY APPRECIATED.

Description: LAND & DWELLING Location: 191 MATTENBERG AVE

TAX BILL

KRAFFT ARTHUR & JUDITH 191 MATTENBERG AVE A-52 READSBORO VT 05350

HOUSESITE TAX INFORMATION SPAN # 513-161-10425 SCL CODE: 161 TOTAL PARCEL ACRES 3.10 HOUSESITE VALUE 322,100 HOUSESITE EDUCATION TAX 4,263.64 HOUSESITE MUNICIPAL TAX 3,315.05 HOUSESITE TOTAL TAX 7,578.69

FOR INCOME TAX PURPOSES

AS	SESSED VAI	LUE		HOMESTE	AD .	
REAL		324,900		324,900		
TOTAL TAXABLE V	ALUE	324,900		324,900		
GRAND LIST VA	LUES	3,249.00		3,249.00		
TAX RATE NAME	MUNICIPAL TA TAX RATE	XES x GRAND LIST =	TAXES	TAX RATE NAME	EDUCATION TAXES TAX RATE x GRAND LIST =	TAXES
Municipal Local Agreement	1.0189 0.0103	x3,249.00= x3,249.00=	3,310.38 33.46	HOMESTEAD EDUCATI	ON 1.3237 x3,249.00=	4,300.70
					rse side for education calculation information.	
				Payments	TOTAL EDUCATION TAX	4,300.70
				1 09/10/2023	EDUCATION STATE PAYMENT EDUCATION NET TAX DUE	
				2 12/10/2023	TAX SUMMARY	
PENALTY FOR LATE FILED HOMESTEAD DECLARATION.	.0300	x4,300.70=	129.02		Municipal + Education	n
	TOTAL MUNIC	CIPAL TAX	3,601.88	3 03/10/2024	TOTAL TAX	7,773.56
	CIPAL STAT UNICIPAL NE			4 05/10/2024	TOTAL STATE PAYMENT TOTAL NET TAX DUE	

#### DETACH THE STUBS BELOW AND RETURN WITH YOUR PAYMENT

### TOWN OF READSBORO **TAX YEAR** 023-2024

1ST	PAYMENT DUE	
09/1	10/2023	
(	OWNER NAME	
KRAFFT A	RTHUR & JUDITH	
:	PARCEL ID	
ALPS010.023		
AMOUNT		
DUE		
TUNOMA	0.00	
PAID	0.00	
Bal		
Due		

### TOWN OF READSBORO **TAX YEAR** 023-2024

2NE	PAYMENT DUE
12/	10/2023
	OWNER NAME
KRAFFT	ARTHUR & JUDITH
	PARCEL ID
ALPS010	0.023
AMOUNT	
DUE	
TRUOMA	0.00
PAID	
Bal	
Due	

### TOWN OF READSBORO **TAX YEAR**023-2024

3RI	PAYMENT DUE					
03/10/2024						
	OWNER NAME					
KRAFFT	ARTHUR & JUDITH					
	PARCEL ID					
ALPS01	0.023					
AMOUNT						
DUE						
AMOUNT	0.00					
PAID	0.00					
Bal						
Due						

<b>4</b> TH	PAYMENT DUE						
05/10/2024							
C	WNER NAME						
KRAFFT A	RTHUR & JUDITH						
	PARCEL ID						
ALPS010.	.023						
AMOUNT							
DUE							
TRUOMA	0.00						
PAID	0.00						
Bal							
Due							











# TOWN OF READSBORO

## PO BOX 187

### READSBORO VT 05350 clerk@readsborovt.org (802) 423-5405

Turn over to the new owner if you have sold this property.

PARCEL ID	BILL DATE	TAX YEAR
T29X550.	07/18/2023	2023-2024

TAXES UNPAID AFTER THE DUE DATE ARE DELINQUENT. MAXIMUM INTEREST AS ALLOWED BY LAW WILL BE CHARGED IN ADDITION TO A COLLECTORS FEE OF 8%. YOUR COOPERATION IS GREATLY APPRECIATED.

Description: LAND & DWELLING Location: 1368 BAILEY HILL RD

TAX BILL

SPAN # 513-161-10117 SCL CODE: 161 TOTAL PARCEL ACRES 26.84

KRAWIEC ROBERT DYSON GWENDOLYN 4 AVON DRIVE

SANDWICH MA 02563-0000

FOR INCOME TAX PURPOSES

		1011 111001111 11111 10111 00110
ASSESSED V	ALUE	NONHOMESTEAD
REAL	295,100	295,100
TOTAL TAXABLE VALUE	295,100	295,100
GRAND LIST VALUES	2,951.00	2,951.00
MINITOTOAT	<b>ポスプログ</b>	EDUCATION TAVES

	MUNICIPAL T	AXES						E	UCATIO	N TAXE	S	$\overline{}$
TAX RATE NAME	TAX RATE	x GRAND	LIST =	TAXES	TAX	RATE	NAME	TAX	RATE	x GRA	ND LIST =	TAXES
Municipal Local Agreement	1.0189 0.0103		51.00= 51.00=	3,006.74 30.40		OMESTE.	AD EDU	JCATION	1.4391	2	x2,951.00=	4,246.78
								erse side for calculation :				
						Payme	nts	TOTA	L EDUC	CATION	TAX	4,246.78
					1	09/	10/202	EDUCATIO EDUCAT				
					2	12/	10/202	3	T	AX SU	MMARY	
									unici	pal +	- Educat	ion
	TOTAL MUNI	СТРАТ. Т	'ΑΧ	3,037.14	3	03/	10/202	14	TOTA	L TAX		7,283.92
м	UNICIPAL STAT			.,	4	05/	10/202	TOTAL ST	ATE PA	YMENT	!	
	MUNICIPAL NE	TAX D	UE			037.	10/202	TOTAL	NET T	X DUE	1	

#### DETACH THE STUBS BELOW AND RETURN WITH YOUR PAYMENT

### TOWN OF READSBORO **TAX YEAR** 023-2024

1ST	PAYMENT	DUE
09/1	10/2023	
(	OWNER NAM	Æ
KRAWIEC	ROBERT	
	PARCEL I	D
r29X550.		
AMOUNT		
DUE		
MOUNT		0.00
PAID		0.00
Bal		
Due		

### TOWN OF READSBORO TAX YEAR 023-2024

2NE	PAYMENT	DUE
12/	10/2023	
	OWNER NA	ME
KRAWIE	C ROBERT	
	PARCEL :	ID
T29X550	).	
AMOUNT		
DUE		
TOUNT		0.00
PAID		<b>0.00</b>
Bal		_
Due		)

### TOWN OF READSBORO **TAX YEAR**023-2024

( 3RI	PAYMENT DUE
03.	/10/2024
	OWNER NAME
KRAWIEC	ROBERT
	PARCEL ID
T29X55	0.
AMOUNT	
DUE	
AMOUNT	0.00
PAID	0.00
Bal	
Due	
	,

<b>4</b> TH	PAYME	NT	DUE	)
05	/10/202	24		
C	OWNER N	AM	C	
KRAWIEC	ROBERT			
	PARCEL	II	)	
T29X550				
TRUOMA				
DUE				
AMOUNT			0.00	
PAID			0.00	
Bal				
Due				









# TOWN OF READSBORO

## PO BOX 187

### READSBORO VT 05350 clerk@readsborovt.org (802) 423-5405

Turn over to the new owner if you have sold this property.

PARCEL ID BILL DATE TAX YEAR ALPS010.041 07/18/2023 2023-2024

TAXES UNPAID AFTER THE DUE DATE ARE DELINQUENT. MAXIMUM INTEREST AS ALLOWED BY LAW WILL BE CHARGED IN ADDITION TO A COLLECTORS FEE OF 8%. YOUR COOPERATION IS GREATLY APPRECIATED.

Description: LAND & DWELLING Location: 57 MATTENBERG AVE

TAX BILL

KROCHKO MARK KROCHKO KARY 28 BISHOP AVENUE SOUTHINGTON CT 06489 SPAN # 513-161-10214 SCL CODE: 161 TOTAL PARCEL ACRES 2.20

FOR INCOME TAX PURPOSES

ASSESSED V	<b>VALUE</b>		NONHOMESTEAD
REAL	141,000		141,000
TOTAL TAXABLE VALUE	141,000		141,000
GRAND LIST VALUES	1,410.00		1,410.00
MUNICIPAL	TAXES	E	DUCATION TAXES

	MUNICIPAL T	AXES			EDUCATION TAXES										
TAX RATE NAME	TAX RATE	x GRAND	LIST =	TAXES	TAX	RATE	NAME	т	'ΑΧ	RATE	x	GRAN	D LIS	T =	TAXES
Municipal Local Agreement	1.0189 0.0103		10.00=	1,436.63 14.52		OMESTE	AD EDU	JCATION		1.4391	<u>.</u>	x1	,410.0	0=	2,029.13
								erse side f calculatio				1.			
						Payme	nts	TO	TAI	EDU	CAT	ION	TAX		2,029.13
					1	09/1	10/202	3 EDUCAT EDUC							
					2	12/1	10/202	3	_				MARY		
	TOTAL MUNI	CIDAL M	<b>.</b>	1,451.15	3	03/1	10/202	4	Νt	TOT.	-		Eauc	atio	ը 3,480.28
M	TOTAL MUNI UNICIPAL STA			1,451.15	4	05/1	10/202	TOTAL	STA	TE P	AYM	ENT			
	MUNICIPAL NE				-	05/1	10/202	TOTA	LN	ET T	AX	DUE			

#### DETACH THE STUBS BELOW AND RETURN WITH YOUR PAYMENT

### TOWN OF READSBORO **TAX YEAR** 023-2024

1ST	PAYMENT	DUE
09/1	10/2023	
	OWNER NAM	Œ
KROCHKO	MARK	
1	PARCEL II	)
ALPS010.	041	
AMOUNT		
DUE		
TRUOMA		0.00
PAID		0.00
Bal		
Due		

### TOWN OF READSBORO **TAX YEAR** 023-2024

PAYMENT DUE
10/2023
OWNER NAME
) MARK
PARCEL ID
0.041
0.00

### TOWN OF READSBORO **TAX YEAR**023-2024

3RI	PAYMENT DUE
03.	/10/2024
	OWNER NAME
KROCHKO	MARK
	PARCEL ID
ALPS01	0.041
AMOUNT	
DUE	
AMOUNT	0.00
PAID	0.00
Bal	
Due	

<b>4</b> TH	PAYMENT	DUE			
05/10/2024					
C	WNER NAM	E			
KROCHKO	MARK				
	PARCEL I	D			
ALPS010.	.041				
AMOUNT					
DUE					
TUUOMA		0.00			
PAID		0.00			
Bal					
Due					







# TOWN OF READSBORO

# PO BOX 187

### READSBORO VT 05350 clerk@readsborovt.org (802) 423-5405

Turn over to the new owner if you have sold this property.

PARCEL ID	BILL DATE	TAX YEAR
T16X700.	07/18/2023	2023-2024

TAXES UNPAID AFTER THE DUE DATE ARE DELINQUENT. MAXIMUM INTEREST AS ALLOWED BY LAW WILL BE CHARGED IN ADDITION TO A COLLECTORS FEE OF 8%. YOUR COOPERATION IS GREATLY APPRECIATED.

Description: LAND & DWELLING Location: 915 SHIPPEE HILL RD

TAX BILL

KUHAR MARK 110 TUCKAHOE DRIVE SHELTON CT 06484

ASSESSED VALUE

TOTAL MUNICIPAL TAX

MUNICIPAL STATE PAYMENT

MUNICIPAL NET TAX DUE

SPAN # 513-161-10841 SCL CODE: 161 TOTAL PARCEL ACRES 3.00

FOR INCOME TAX PURPOSES

NONHOMESTEAD

_ <b>-</b>							
REAL		138,200				138,200	)
TOTAL TAXABLE	VALUE	138,200				138,200	)
GRAND LIST V	<b>VALUES</b>	1,382.00				1,382.00	)
	MUNICIPAL TAX	KES			EDUCATIO	ON TAXES	
TAX RATE NAME	TAX RATE >	k GRAND LIST =	TAXES	TAX RATE NAME	TAX RATE	x GRAND LIST =	TAXES
Municipal Local Agreement	1.0189 0.0103	x1,382.00= x1,382.00=	1,408.09 14.23	NONHOMESTEAD EDUCATION	ON 1.4391	x1,382.00=	1,988.84
					side for educat culation informa		
				Payments	TOTAL EDU	CATION TAX	1,988.84
				1 09/10/2023 <b>E</b>	DUCATION STA EDUCATION N		
				2 12/10/2023		TAX SUMMARY	

#### DETACH THE STUBS BELOW AND RETURN WITH YOUR PAYMENT

1,422.32

### TOWN OF READSBORO **TAX YEAR** 023-2024

1ST	PAYMENT	DUE				
09/2	09/10/2023					
(	OWNER NAM	Æ				
KUHAR	MARK					
	PARCEL II	)				
T16X700.						
AMOUNT						
DUE						
TUNOMA		0.00				
PAID		0.00				
Bal						
Due						

### TOWN OF READSBORO **TAX YEAR** 023-2024

2NE	PAYMENT	DUE
12/	10/2023	
	OWNER NA	ME
KUHAR	MARK	
	PARCEL I	.D
T16X700	).	
AMOUNT		
DUE		
AMOUNT		0.00
PAID		
Bal		
Due		

### TOWN OF READSBORO **TAX YEAR**023-2024

03/10/2024

05/10/2024

3RI	PAYMENT DUE				
03/10/2024					
	OWNER NAME				
KUHAR	MARK				
	PARCEL ID				
T16X70	0.				
AMOUNT					
DUE					
AMOUNT	0.00				
PAID	0.00				
Bal					
Due					

### TOWN OF READSBORO **TAX YEAR** 2023-2024

3,411.16

Municipal + Education

TOTAL TAX

TOTAL STATE PAYMENT

TOTAL NET TAX DUE

<b>4</b> TH	PAYM	ENT	DUE	
05	/10/20	24		
	WNER I	NAMI	E	
KUHAR	MARK			
	PARCE	L II	)	
T16X700				
AMOUNT				
DUE				
AMOUNT			0.00	
PAID			0.00	
Bal				
Due				









# TOWN OF READSBORO

# PO BOX 187

### READSBORO VT 05350 clerk@readsborovt.org (802) 423-5405

Turn over to the new owner if you have sold this property.

PARCEL ID	BILL DATE	TAX YEAR
T30X300.	07/18/2023	2023-2024

TAXES UNPAID AFTER THE DUE DATE ARE DELINQUENT. MAXIMUM INTEREST AS ALLOWED BY LAW WILL BE CHARGED IN ADDITION TO A COLLECTORS FEE OF 8%. YOUR COOPERATION IS GREATLY APPRECIATED.

Description: LAND & DWELLING Location: 1455 BRANCH HILL RD

TAX BILL

KUPFER PAUL KUPFER KAREN 443 MURDOCK AVE MERIDEN CT 06450 SPAN # 513-161-10268 SCL CODE: 161 TOTAL PARCEL ACRES 50.00

FOR INCOME TAX PURPOSES

ASSESSED V	/ALUE	NONHOMESTEAD
REAL	242,000	242,000
TOTAL TAXABLE VALUE	242,000	242,000
GRAND LIST VALUES	2,420.00	2,420.00

GRAND LIST	VALUES	2,420.00				2,420	.00
	MUNICIPAL T	AXES			EDUCAT	ION TAXES	
TAX RATE NAME	TAX RATE	x GRAND LIST =	TAXES	TAX RATE NAME	TAX RAT	E x GRAND LIST	= TAXES
Municipal	1.0189	x2,420.00=	2,465.73				
Local Agreement	0.0103	x2,420.00=	24.93	NONHOMESTEAD EDUCA	TION 1.43	91 x2,420.00	3,482.62
					se side for educ alculation infor		
				Payments	TOTAL EI	UCATION TAX	3,482.62
				1 09/10/2023	EDUCATION ST		
					EDUCATION	NET TAX DUE	
				2 12/10/2023		TAX SUMMARY	
					Muni	cipal + Educa	tion
	MOMAT MINI	ICIPAL TAX	2,490.66	3 03/10/2024	TC	TAL TAX	5,973.28
1	MUNICIPAL STA		2,450.00		TOTAL STATE	PAYMENT	
•	MUNICIPAL N			4 05/10/2024	TOTAL NET	TAX DUE	
	MONTOTPAL II	EI IIII DOE					

#### DETACH THE STUBS BELOW AND RETURN WITH YOUR PAYMENT

### TOWN OF READSBORO **TAX YEAR** 023-2024

1ST	PAYMENT	DUE
09/1	10/2023	
(	OWNER NAM	Œ
KUPFER P	AUL	
:	PARCEL II	)
T30X300.		
AMOUNT		
DUE		
TUNOMA		0.00
PAID		
Bal		
Due		

### TOWN OF READSBORO **TAX YEAR** 023-2024

		_
2NE	PAYMENT DUE	
12/	/10/2023	
	OWNER NAME	
KUPFER	PAUL	
	PARCEL ID	
T30X300	0.	
AMOUNT		
DUE		
AMOUNT	0.00	า
PAID	0.00	
Bal		
Due		

### TOWN OF READSBORO **TAX YEAR**023-2024

024 R NAME
NAME
EL ID
0.00
0.00

<b>4</b> TH	PAYMENT DUE
05,	/10/2024
C	WNER NAME
KUPFER P	AUL
	PARCEL ID
T30X300.	•
TRUOMA	
DUE	
TUUOMA	0.00
PAID	0.00
Bal	
Due	









# TOWN OF READSBORO

# PO BOX 187

READSBORO VT 05350 clerk@readsborovt.org (802) 423-5405

Turn over to the new owner if you have sold this property.

PARCEL ID BILL DATE TAX YEAR T04X490. 07/18/2023 2023-2024

TAXES UNPAID AFTER THE DUE DATE ARE DELINQUENT. MAXIMUM INTEREST AS ALLOWED BY LAW WILL BE CHARGED IN ADDITION TO A COLLECTORS FEE OF 8%. YOUR COOPERATION IS GREATLY APPRECIATED.

Description: LAND

Location: HOWE POND RD

TAX BILL

LACAVA VICTORIA 32 SUMMIT AVE QUINCY MA 02170 SPAN # 513-161-10207 SCL CODE: 161 TOTAL PARCEL ACRES 32.00

FOR INCOME TAX PURPOSES

NONHOMESTEAD

[	ASSESSED VALUI	2				NON	HOMESTEAD	
REAL		70,800					70,800	)
TOTAL TAXABLE	VALUE	70,800					70,800	)
GRAND LIST	VALUES	708.00					708.00	)
TAX RATE NAME	MUNICIPAL TAXE TAX RATE × 0	S GRAND LIST =	TAXES	TAX RATE NAME		CATION TAX	ES AND LIST =	TAXES
Municipal Local Agreement	1.0189 0.0103	x708.00= x708.00=	721.35 7.29	NONHOMESTEAD EDUC	ATION	1.4391	x708.00=	1,018.88
					rse side for e calculation in			
				Payments	TOTAL	EDUCATIO	N TAX	1,018.88
				1 09/10/2023		STATE PA		
				2 12/10/2023			UMMARY	
				3 03/10/2024		nicipal TOTAL TA	+ Education	on 1,747.52
	TOTAL MUNICI		728.64		TOTAL STA	TE PAYMEN		1,747.52
M	UNICIPAL STATE			4 05/10/2024		ET TAX DU		
	MUNICIPAL NET '	TAA DUE		I	I TOTAL I	IEI IMA DU	E-	

#### DETACH THE STUBS BELOW AND RETURN WITH YOUR PAYMENT

### TOWN OF READSBORO **TAX YEAR** 023-2024

1ST	PAYMENT DUE
09/1	10/2023
(	OWNER NAME
LACAVA V	ICTORIA
	PARCEL ID
T04X490.	
AMOUNT	
DUE	
THUOMA	0.00
PAID	
Bal	
Due	)

### TOWN OF READSBORO **TAX YEAR** 023-2024

2NE	PAYMENT	DUE
12/	10/2023	
	OWNER NAM	Œ
LACAVA	VICTORIA	
	PARCEL I	D
T04X490	).	
AMOUNT		
DUE		
TRUOMA		0.00
PAID		0.00
Bal		
Due		

### TOWN OF READSBORO TAX YEAR023-2024

3RI	PAYMENT DUE
03,	/10/2024
	OWNER NAME
LACAVA	VICTORIA
	PARCEL ID
T04X49	0.
AMOUNT	
DUE	
AMOUNT	0.00
PAID	0.00
Bal	
Due	

<b>4</b> TH	PAYMENT	DUE `
05,	/10/2024	
C	WNER NAM	ME
LACAVA V	ICTORIA	
	PARCEL 1	ID
T04X490.		
TRUOMA		
DUE		
TRUOMA		0.00
PAID		0.00
Bal		
Due		









# TOWN OF READSBORO

### PO BOX 187

### READSBORO VT 05350 clerk@readsborovt.org (802) 423-5405

Turn over to the new owner if you have sold this property.

 PARCEL ID
 BILL DATE
 TAX YEAR

 VJRV101.
 07/18/2023
 2023-2024

TAXES UNPAID AFTER THE DUE DATE ARE DELINQUENT. MAXIMUM INTEREST AS ALLOWED BY LAW WILL BE CHARGED IN ADDITION TO A COLLECTORS FEE OF 8%. YOUR COOPERATION IS GREATLY APPRECIATED.

Description: LAND & DWELLING Location: 28 GRINKA FARM DR

TAX BILL

LAFLAMME JOHN JR. 28 GRINKA FARM DRIVE READSBORO VT 05350 HOUSESITE TAX INFORMATION
SPAN # 513-161-10638 SCL CODE: 161
TOTAL PARCEL ACRES 0.49
HOUSESITE VALUE 64,500
HOUSESITE EDUCATION TAX 853.79
HOUSESITE MUNICIPAL TAX 663.83
HOUSESITE TOTAL TAX 1,517.62

FOR INCOME TAX PURPOSES

	ASSESSED V	ALUE		HOMESTE	<b>Z</b> D	NONHOMESTEAL	)
REAL		139,900		92,500		47,40	0
TOTAL TAXABLE	E VALUE	139,900		92 <b>,</b> 500		47,40	0
GRAND LIST	VALUES	1,399.00		925.00		474.0	0
	MUNICIPAL T	AXES			EDUCATION	ON TAXES	$\overline{}$
TAX RATE NAME	TAX RATE	x GRAND LIST =	TAXES	TAX RATE NAME	TAX RATE	x GRAND LIST =	TAXES
Municipal Local Agreement	1.0189 0.0103	x1,399.00= x1,399.00=	•	HOMESTEAD EDUCATION NONHOMESTEAD EDUCATION			1,224.42 682.13
					rse side for educat calculation informa		
				Payments	TOTAL EDU	CATION TAX	1,906.55
				1 09/10/2023	EDUCATION STA EDUCATION N		
				2 12/10/2023	_	'AX SUMMARY pal + Educati	on
			1 420 05	3 03/10/2024	-	AL TAX	3,346.40
		ICIPAL TAX	1,439.85		TOTAL STATE P	AYMENT	,
P	MUNICIPAL STA			4 05/10/2024	TOTAL NET T		
1	MUNICIPAL N	ET TAX DUE		l	TOTAL NET T	AA DUE	

#### DETACH THE STUBS BELOW AND RETURN WITH YOUR PAYMENT

TOWN OF READSBORO
TAX YEAR 023-2024

1ST	PAYMENT	DUE
09/1	10/2023	
(	WNER NAM	Œ
LAFLAMME	JOHN JR.	
]	PARCEL II	)
VJRV101.		
AMOUNT		
DUE		
THUOMA		0.00
PAID		0.00
Bal		
Due		

TOWN OF READSBORO
TAX YEAR 023-2024

2NE	PAYMENT DUE
12/	10/2023
	OWNER NAME
LAFLAM	ME JOHN JR.
	PARCEL ID
VJRV101	1.
AMOUNT	
DUE	
AMOUNT	0.00
PAID	
Bal	
Due	

TOWN OF READSBORO
TAX YEAR023-2024

3RI	PAYMENT DUE
03,	/10/2024
	OWNER NAME
LAFLAMM	E JOHN JR.
	PARCEL ID
VJRV10	1.
AMOUNT	
DUE	
AMOUNT	0.00
PAID	0.00
Bal	
Due	

( 4TH	PAYMEN	T DUE
05,	/10/2024	
C	WNER NA	ME
LAFLAMME	JOHN JR.	
	PARCEL	ID
VJRV101.		
AMOUNT		
DUE		
AMOUNT		0.00
PAID		0.00
Bal	·	
Due		









123008494

# TOWN OF READSBORO

### PO BOX 187

### READSBORO VT 05350 clerk@readsborovt.org (802) 423-5405

Turn over to the new owner if you have sold this property.

 PARCEL ID
 BILL DATE
 TAX YEAR

 T17X300.
 07/18/2023
 2023-2024

TAXES UNPAID AFTER THE DUE DATE ARE DELINQUENT. MAXIMUM INTEREST AS ALLOWED BY LAW WILL BE CHARGED IN ADDITION TO A COLLECTORS FEE OF 8%. YOUR COOPERATION IS GREATLY APPRECIATED.

Description: LAND & CAMP Location: 225 HOWE POND RD

TAX BILL

 SPAN # 513-161-10430
 SCL CODE: 161

 TOTAL PARCEL ACRES
 54.56

LAFLEUR ERNEST & HARVEY
LAFLEUR ARTHUR, CAROL LAFLEUR, TRUSTEE
19 ATHERTON ROAD
GILL MA 01354

FOR INCOME TAX PURPOSES

ASSESSED V	ALUE	NONHOMESTEAD
REAL	146,200	146,200
TOTAL TAXABLE VALUE	146,200	146,200
GRAND LIST VALUES	1,462.00	1,462.00
TANTE CARREST		TRUCKSTON MANUAC

( GRAND LIST	VALUES	-,										-	.,	• • •		
	MUNICIPAL T	AXES							ED	JCATI	I NC	AXES				=
TAX RATE NAME	TAX RATE	x GRAND LIS	ST =	TAXES	TAX	RATE N	IAME		TAX	RATE	x	GRANI	LIST	=	TA	XES
Municipal Local Agreement	1.0189 0.0103	x1,462.0 x1,462.0		1,489.62 15.06		MESTEAI	D EDUCA	TION		1.4391	Ļ	x1,	462.00	=	2,10	3.96
								se side alculat:								
					- 1	Paymen	ts	T	'OTAI	EDU	CAT	ION 1	'AX		2,103	3.96
					1	09/10	0/2023	EDUCA EDU				PAYMI TAX I				
					2	12/10	0/2023					SUM			_	
						/	. /		Mι	ınic	lpa.	L + 1	Educa	tio	n	
	TOTAL MIIN	CIPAL TAX		1,504.68	3	03/10	0/2024			TOT	AL '	TAX			3,608	. 64
N	MUNICIPAL STA			1,001.00	Δ	05/10	2 / 2 2 2 4	TOTAL	ST	ATE P	AYM	ENT				
-	MUNICIPAL NE				1	05/10	0/2024	TOT	'AL 1	ET T	AX	DUE				
								1								

#### DETACH THE STUBS BELOW AND RETURN WITH YOUR PAYMENT

# TOWN OF READSBORO TAX YEAR 023-2024

1ST PAYMENT DUE 2N
09/10/2023 12

09/.	10/202	23
(	OWNER	NAME
LAFLEUR	ERNEST	% HARVEY
	PARCE	L ID
T17X300.		_
AMOUNT		
DUE		
TUNOMA		0.00
PAID		0.00
Bal		
Due		

# TOWN OF READSBORO

TAX YEAR 023-2024

2NE	PAYMENT DUE
12/	10/2023
	OWNER NAME
LAFLEUR	R ERNEST & HARVEY
	PARCEL ID
T17X300	).
AMOUNT	
DUE	
TRUOMA	0.00
PAID	0.00
Bal	
Due	

# TOWN OF READSBORO TAX YEAR023-2024

3RD PAYMENT DUE

03/10/2024

OWNER NAME

LAFLEUR ERNEST & HARVEY

PARCEL ID

T17X300.

AMOUNT DUE

AMOUNT DUE

AMOUNT PAID

Bal
Due

<b>4</b> TH	PAYMENT DUE							
05/10/2024								
	WNER NAME							
LAFLEUR	ERNEST & HARVEY							
	PARCEL ID							
T17X300	•							
AMOUNT								
DUE								
AMOUNT	0.00							
PAID	0.00							
Bal								
Due								









# TOWN OF READSBORO

### PO BOX 187

### READSBORO VT 05350 clerk@readsborovt.org (802) 423-5405

Turn over to the new owner if you have sold this property.

PARCEL ID BILL DATE TAX YEAR VTNL053. 07/18/2023 2023-2024

TAXES UNPAID AFTER THE DUE DATE ARE DELINQUENT. MAXIMUM INTEREST AS ALLOWED BY LAW WILL BE CHARGED IN ADDITION TO A COLLECTORS FEE OF 8%. YOUR COOPERATION IS GREATLY APPRECIATED.

Description: LAND & DWELLING

TAX BILL

Location: 351 TUNNEL ST

LAFO NICKI L SPRAGUE

LAFO TAYLOR M 351 TUNNEL ST

READSBORO VT 05350

HOUSESITE TAX INFORMATION

SPAN # 513-161-10743 SCL CODE: 161

1.00 TOTAL PARCEL ACRES

HOUSESITE VALUE 143,600 HOUSESITE EDUCATION TAX

1,900.83 HOUSESITE MUNICIPAL TAX 1,477.93

HOUSESITE TOTAL TAX 3,378.76

FOR INCOME TAX PURPOSES HOMESTEAD ASSESSED VALUE REAL 143,600 143,600 TOTAL TAXABLE VALUE 143,600 143,600 1,436.00 1,436.00 GRAND LIST VALUES

MUNICIPAL TAXES								EDUCATION TAXES
TAX RATE NAME	TAX RATE	x GRAND	LIST =	TAXES	TAX	RATE	NAME	TAX RATE x GRAND LIST = TAXES
Municipal Local Agreement	1.0189 0.0103		436.00= 436.00=	1,463.14 14.79		STEAD	EDUCAT	TION 1.3237 x1,436.00= 1,900.83
								verse side for education e calculation information.
						Payme	nts	TOTAL EDUCATION TAX 1,900.83
					1	09/	10/2023	EDUCATION STATE PAYMENT EDUCATION NET TAX DUE
					2	12/	10/2023	TAX SUMMARY
								Municipal + Education
	TOTAL MUNI	CTPAT.	TAX	1,477.93	3	03/	10/2024	TOTAL TAX 3,378.76
м	UNICIPAL STAT			,	4	05/	10/2024	TOTAL STATE PAYMENT
	MUNICIPAL NE	TAX	DUE		-	037	10/202	TOTAL NET TAX DUE

#### DETACH THE STUBS BELOW AND RETURN WITH YOUR PAYMENT

TOWN OF READSBORO TAX YEAR 023-2024

DAMMENT DITE
PAYMENT DUE
10/2023
OWNER NAME
KI L SPRAGUE
PARCEL ID
0.00
0.00

TOWN OF READSBORO **TAX YEAR** 023-2024

2ND PAYMENT DUE

12/10/2023									
OWNER NAME									
LAFO N	ICKI	L	SPRAC	GUE					
	PAR	CE	L ID						
VTNL053	VTNL053.								
AMOUNT									
DUE									
TRUOMA				0.00					
PAID				0.00					
Bal			•						
Due					,				

TOWN OF READSBORO TAX YEAR023-2024

3RI	D PAYMENT DUE
03,	/10/2024
	OWNER NAME
LAFO NI	CKI L SPRAGUE
	PARCEL ID
VTNL05	3.
AMOUNT	
DUE	
AMOUNT	0.00
PAID	0.00
Bal	
Due	

4TH	P	AY	MEI	T	DUE			
05/10/2024								
C	NW	ER	N.	AM!	C			
LAFO NIC	ΚI	L	SP	RAG	UE			
	PA	RC:	EL	II	)			
VTNL053.								
AMOUNT								
DUE								
AMOUNT					0.0	Λ		
PAID					0.0	U		
Bal								
Due								









# TOWN OF READSBORO

### PO BOX 187

### READSBORO VT 05350 clerk@readsborovt.org (802) 423-5405

Turn over to the new owner if you have sold this property.

 PARCEL ID
 BILL DATE
 TAX YEAR

 VEMN507.
 07/18/2023
 2023-2024

216 BRANCH ST

TAXES UNPAID AFTER THE DUE DATE ARE DELINQUENT. MAXIMUM INTEREST AS ALLOWED BY LAW WILL BE CHARGED IN ADDITION TO A COLLECTORS FEE OF 8%. YOUR COOPERATION IS GREATLY APPRECIATED.

Description: LAND & DWELLING Location: 77 EAST MAIN ST

TAX BILL

LAFOUNTAIN CHRISTOPHER J

BENNINGTON VT 05201

 SPAN # 513-161-10054
 SCL CODE: 161

 TOTAL PARCEL ACRES
 0.30

HOUSESITE TAX INFORMATION

HOUSESITE VALUE 107,500
HOUSESITE EDUCATION TAX 1,422.98

HOUSESITE MUNICIPAL TAX 1,106.38 HOUSESITE TOTAL TAX 2,529.36

FOR INCOME TAX PURPOSES

	ASSESSED VA	LUE		HOMES	TEAD		
REAL		107,500		107,500			
TOTAL TAXABLE	Z VALUE	107,500		107,500			
GRAND LIST	VALUES	1,075.00		1,075.00			
TAX RATE NAME	MUNICIPAL T	AXES x GRAND LIST =	TAXES	TAX RATE NAM		ON TAXES x GRAND LIST =	TAXES
Municipal Local Agreement	1.0189 0.0103	x1,075.00= x1,075.00=	1,095.31 11.07	HOMESTEAD EDUC	PATION 1.323	7 x1,075.00=	1,422.98
					everse side for educat te calculation informa		
				Payments	TOTAL EDU	CATION TAX	1,422.98
				1 09/10/2	023 EDUCATION STA		
				2 12/10/2		TAX SUMMARY ipal + Educati	on
	TOTAL MUNI		1,106.38	3 03/10/2	024	AL TAX	2,529.36
M	MUNICIPAL STA:			4 05/10/2	TOTAL NET 1		

#### DETACH THE STUBS BELOW AND RETURN WITH YOUR PAYMENT

# TOWN OF READSBORO TAX YEAR 023-2024

1ST	PAYMENT DUE
09/2	10/2023
(	OWNER NAME
LAFOUNTA	IN CHRISTOPHER J
	PARCEL ID
VEMN507.	
AMOUNT	
DUE	
THUOMA	0.00
PAID	0.00
Bal	
Due	

# TOWN OF READSBORO TAX YEAR 023-2024

2ND PAYMENT DUE
12/10/2023

12/10/2023										
OWNER NAME										
LAFOUN	TAIN CHRISTOPHER J									
	PARCEL ID									
VEMN50	7.									
AMOUNT										
DUE										
TRUDOMA	0.00									
PAID	0.00									
Bal										
Due	_									
	-									

# TOWN OF READSBORO TAX YEAR023-2024

3RI	PAYMENT DUE							
03,	/10/2024							
	OWNER NAME							
LAFOUNT	AIN CHRISTOPHER J							
	PARCEL ID							
VEMN50	VEMN507.							
AMOUNT								
DUE								
AMOUNT	0.00							
PAID	0.00							
Bal								
Due								

<b>4</b> TH	PAYMENT DUE								
05/10/2024									
OWNER NAME									
LAFOUNTA	IN CHRISTOPHER J								
	PARCEL ID								
VEMN507.									
AMOUNT									
DUE									
AMOUNT	0.00								
PAID	0.00								
Bal									
Due									









# TOWN OF READSBORO

# PO BOX 187

### READSBORO VT 05350 clerk@readsborovt.org (802) 423-5405

Turn over to the new owner if you have sold this property.

 PARCEL ID
 BILL DATE
 TAX YEAR

 T14X320.
 07/18/2023
 2023-2024

TAXES UNPAID AFTER THE DUE DATE ARE DELINQUENT. MAXIMUM INTEREST AS ALLOWED BY LAW WILL BE CHARGED IN ADDITION TO A COLLECTORS FEE OF 8%. YOUR COOPERATION IS GREATLY APPRECIATED.

Description: LAND & CAMP Location: 3153 WEST HILL DR

TAX BILL

LAJEUNESSE RICHARD J 798 GRATTAN STREET CHICOPEE MA 01020

ASSESSED VALUE

 SPAN # 513-161-10432
 SCL CODE: 161

 TOTAL PARCEL ACRES
 38.50

FOR INCOME TAX PURPOSES

NONHOMESTEAD

REAL		145,000						145,00	0
TOTAL TAXABL	E VALUE	145,000						145,00	0
GRAND LIST	VALUES	1,450.00						1,450.0	0
TAX RATE NAME	MUNICIPAL T TAX RATE	AXES x GRAND LIST =	TAXES	TAX 1	RATE NAME		EDUCATION TAX RATE	N TAXES x GRAND LIST =	TAXES
Municipal Local Agreement	1.0189 0.0103	x1,450.00= x1,450.00=	1,477.40 14.94		MESTEAD EDUCA	TION	1.4391	x1,450.00=	2,086.70
							for educat:		
				E	Payments	T T	OTAL EDU	CATION TAX	2,086.70
				1	09/10/2023			TE PAYMENT ET TAX DUE	
				2	12/10/2023			AX SUMMARY pal + Educati	on
	TOTAL MINI	CIPAL TAX	1,492.34	3	03/10/2024			L TAX	3,579.04
	MUNICIPAL STA		1, 192.91	4	05/10/2024	TOTAL	STATE P	AYMENT	
	MUNICIPAL NE	ET TAX DUE				TOT	AL NET T	AX DUE	

#### DETACH THE STUBS BELOW AND RETURN WITH YOUR PAYMENT

# TOWN OF READSBORO TAX YEAR 023-2024

1ST	PAYMENT	DUE							
09/10/2023									
(	OWNER NAM	E							
LAJEUNES	SE RICHARD	J							
	PARCEL II	)							
T14X320.									
AMOUNT									
DUE									
AMOUNT		0.00							
PAID		0.00							
Bal									
Due									

# TOWN OF READSBORO TAX YEAR 023-2024

2NI	PAYMENT DUE							
12/	10/2023							
	OWNER NAME							
LAJEUNESSE RICHARD J								
	PARCEL ID							
T14X320.								
AMOUNT								
DUE								
AMOUNT	0.00							
PAID	0.00							
Bal								
Due	)							

# TOWN OF READSBORO TAX YEAR023-2024

3RI	PAYMENT DUE
03,	/10/2024
	OWNER NAME
LAJEUNE	SSE RICHARD J
	PARCEL ID
T14X32	0.
AMOUNT	
DUE	
AMOUNT	0.00
PAID	0.00
Bal	
Due	

4TH	PAYMENT DUE
05	/10/2024
	WNER NAME
LAJEUNES	SE RICHARD J
	PARCEL ID
T14X320	•
AMOUNT	
DUE	
AMOUNT	0.00
PAID	0.00
Bal	
Due	









# TOWN OF READSBORO

## PO BOX 187

### READSBORO VT 05350 clerk@readsborovt.org (802) 423-5405

Turn over to the new owner if you have sold this property.

PARCEL ID BILL DATE TAX YEAR ALPS020.170A 07/18/2023 2023-2024

TAXES UNPAID AFTER THE DUE DATE ARE DELINQUENT. MAXIMUM INTEREST AS ALLOWED BY LAW WILL BE CHARGED IN ADDITION TO A COLLECTORS FEE OF 8%. YOUR COOPERATION IS GREATLY APPRECIATED.

Description: LAND Location: OBERDORF RD

TAX BILL

LAKE COMO PROPERTIES LLC

BOX 443

BENNINGTON VT 05201

SPAN # 513-161-10586 SCL CODE: 161 TOTAL PARCEL ACRES 1.00

FOR INCOME TAX PURPOSES

ASSESSED VA	LUE	NONHOMESTEAD
REAL	12,000	12,000
TOTAL TAXABLE VALUE	12,000	12,000
GRAND LIST VALUES	120.00	120.00
MUNICIPAL T	AXES	EDUCATION TAXES

MUNICIPAL TAXES							EDUCATION TAXES								
TAX RATE NAME	TAX RATE	x GRAND	LIST =	TAXES	TAX	RATE	NAME	TA	X RATE	x GR	AND LIS	T =	TAXES		
Municipal	1.0189	x1	20.00=	122.23											
Local Agreement	0.0103	x1	20.00=	1.24	NONHO	OMESTE	AD EDU	CATION	1.4391	_	x120.0	0=	172.69		
						-		erse side for calculation							
						Payme	nts	TOT	AL EDU	CATIO	N TAX		172.69		
					1	09/	10/202	3 EDUCATION	ON STA	TE PA	YMENT				
								EDUCA	TION N	ET TA	X DUE				
					2	12/	10/202	3		'AX S	UMMARY	4			
									Munic:	ipal ·	+ Educ	ation			
	TOTAL MUNI	CTDAT TO	אי	123.47	3	03/	10/202	4	TOT	AL TA	x		296.16		
м	UNICIPAL STAT			123.17	4	0.5.7	10/000	TOTAL S	TATE P	AYMEN	T				
14	MUNICIPAL NE				7	05/	10/202		NET T	AX DU	E				
	MONITOIPAL NE	II IAN D	-0-1					101112							

#### DETACH THE STUBS BELOW AND RETURN WITH YOUR PAYMENT

### TOWN OF READSBORO **TAX YEAR** 023-2024

1ST	PAYMENT DUE		
09/1	10/2023		
	OWNER NAME		
LAKE COM	O PROPERTIES LLC		
:	PARCEL ID		
ALPS020.170A			
AMOUNT			
DUE			
TUOMA	74.04		
PAID	74.04		
Bal			
Due			

### TOWN OF READSBORO TAX YEAR 023-2024

2NE	PAYMENT DUE			
12/	12/10/2023			
	OWNER NAME			
LAKE CO	OMO PROPERTIES LLC			
	PARCEL ID			
ALPS020.170A				
AMOUNT				
DUE				
AMOUNT	74.04			
PAID	7 1 • 0 1			
Bal				
Due				

### TOWN OF READSBORO **TAX YEAR**023-2024

3RI	PAYMENT DUE
03,	/10/2024
	OWNER NAME
LAKE CO	MO PROPERTIES LLC
	PARCEL ID
ALPS02	0.170A
AMOUNT	
DUE	
AMOUNT	66.78
PAID	00.70
Bal	
Due	

<b>4</b> TH	PAYMENT DUE
05,	/10/2024
C	WNER NAME
LAKE COM	O PROPERTIES LLC
	PARCEL ID
ALPS020.	.170A
TRUOMA	
DUE	
AMOUNT	0.00
PAID	0.00
Bal	
Due	









# TOWN OF READSBORO

### PO BOX 187

### READSBORO VT 05350 clerk@readsborovt.org (802) 423-5405

Turn over to the new owner if you have sold this property.

PARCEL ID	BILL DATE	TAX YEAR
ALPS020.231	07/18/2023	2023-2024

TAXES UNPAID AFTER THE DUE DATE ARE DELINQUENT. MAXIMUM INTEREST AS ALLOWED BY LAW WILL BE CHARGED IN ADDITION TO A COLLECTORS FEE OF 8%. YOUR COOPERATION IS GREATLY APPRECIATED.

Description: LAND

Location: ALPENWALD LANE

TAX BILL

LAKE COMO PROPERTIES LLC

PO BOX 443

BENNINGTON VT 05201

 SPAN # 513-161-10515
 SCL CODE: 161

 TOTAL PARCEL ACRES
 1.70

FOR INCOME TAX PURPOSES

ASSESSED V	<b>VALUE</b>	NONHOMESTEAD
REAL	13,400	13,400
TOTAL TAXABLE VALUE	13,400	13,400
GRAND LIST VALUES	134.00	134.00

VALUES	134.00				134.00
MUNICIPAL T	AXES			EDUCATION TAXES	
TAX RATE	x GRAND LIST =	TAXES	TAX RATE NAME	TAX RATE x GRAN	D LIST = TAXES
1.0189 0.0103	x134.00= x134.00=			TION 1.4391	x134.00= 192.84
			Payments	TOTAL EDUCATION	<b>TAX</b> 192.84
			1 09/10/2023	EDUCATION STATE PAYM EDUCATION NET TAX	
			2 12/10/2023	TAX SUM	
			3 03/10/2024		Education 330.72
TOTAL MUN	ICIPAL TAX	137.88		-	330.72
MUNICIPAL STA	TE PAYMENT		4 05/10/2024	TOTAL STATE PAYMENT	
MUNICIPAL N	ET TAX DUE			TOTAL NET TAX DUE	
	MUNICIPAL T TAX RATE  1.0189 0.0103  TOTAL MUN MUNICIPAL STA	MUNICIPAL TAXES TAX RATE x GRAND LIST =  1.0189 x134.00=	MUNICIPAL TAXES TAX RATE * GRAND LIST = TAXES  1.0189	MUNICIPAL TAXES  TAX RATE x GRAND LIST = TAXES  1.0189 x134.00= 136.50 0.0103 x134.00= 1.38 NONHOMESTEAD EDUCA  See reversitax rate companies and selection of the companies and selection	MUNICIPAL TAXES TAX RATE x GRAND LIST = TAXES  1.0189 x134.00= 136.50 0.0103 x134.00= 1.38 NONHOMESTEAD EDUCATION 1.4391  See reverse side for education tax rate calculation information.  Payments 1 09/10/2023 EDUCATION NET TAX 2 12/10/2023 TAX SUNMUNICIPAL TAX TOTAL MUNICIPAL TAX 137.88  137.88  137.88  137.88  137.88  137.88  137.88

#### DETACH THE STUBS BELOW AND RETURN WITH YOUR PAYMENT

# TOWN OF READSBORO TAX YEAR 023-2024

1ST PAYMENT DUE

09/10/2023

OWNER NAME

LAKE COMO PROPERTIES LLC

PARCEL ID

ALPS020.231

AMOUNT
DUE

AMOUNT
PAID

Bal

# TOWN OF READSBORO

**TAX YEAR** 023-2024

2NE	PAYMENT DUE		
12/	10/2023		
	OWNER NAME		
LAKE CO	OMO PROPERTIES LLC		
	PARCEL ID		
ALPS020.231			
AMOUNT			
DUE			
AMOUNT	82.68		
PAID	02:00		
Bal			
Due	,		

# TOWN OF READSBORO TAX YEAR023-2024

3RD PAYMENT DUE

03/10/2024

OWNER NAME

LAKE COMO PROPERTIES LLC

PARCEL ID

ALPS020.231

AMOUNT
DUE

AMOUNT
PAID

Bal
Due

# **TOWN OF READSBORO TAX YEAR** 2023-2024

<b>4</b> TH	PAYMENT DUE
05,	/10/2024
C	WNER NAME
LAKE COM	O PROPERTIES LLC
	PARCEL ID
ALPS020.	.231
TRUOMA	
DUE	
AMOUNT	0.00
PAID	0.00
Bal	
Due	



Due







1230014

# TOWN OF READSBORO

### PO BOX 187

### READSBORO VT 05350 clerk@readsborovt.org (802) 423-5405

Turn over to the new owner if you have sold this property.

 PARCEL ID
 BILL DATE
 TAX YEAR

 ALPS010.052
 07/18/2023
 2023-2024

TAXES UNPAID AFTER THE DUE DATE ARE DELINQUENT. MAXIMUM INTEREST AS ALLOWED BY LAW WILL BE CHARGED IN ADDITION TO A COLLECTORS FEE OF 8%. YOUR COOPERATION IS GREATLY APPRECIATED.

Description: LAND

Location: ALPENDORF AVE

TAX BILL

LANE BRUCE R. LANE MARY T.

16 MONDOR WHITE ROAD CASCO ME 04015-0000

 SPAN # 513-161-10435
 SCL CODE: 161

 TOTAL PARCEL ACRES
 1.10

FOR INCOME TAX PURPOSES

		101( )	INCOID IIM I OILI ODDO
ASSESSED VALUE	i 1		NONHOMESTEAD
REAL	12,200		12,200
TOTAL TAXABLE VALUE	12,200		12,200
			· ·
GRAND LIST VALUES	122.00		122.00

MUNICIPAL TAXES						]	EDUCATION	ON TAXI	ES			
TAX RATE NAME	TAX RATE	x GRAND	LIST =	TAXES	TAX	RATE	NAME	T?	X RATE	x GRZ	AND LIST =	TAXES
Municipal Local Agreement	1.0189 0.0103		22.00= 22.00=	124.29 1.26		OMESTE	AD EDU	CATION	1.4391	-	x122.00=	175.5
								erse side fo calculation				
						Payme	nts	TOI	AL EDU	CATION	TAX	175.5
					1	09/	10/202	3 EDUCATI	ON STA	TE PA	YMENT	
								EDUCA	TION N	ET TAX	K DUE	
					2	12/	10/202	3	į	'AX S	JMMARY	
									Munici	pal -	+ Educat	ion
				105 55	3	03/	10/202	4	TOT	AL TAX	ζ	301.1
	TOTAL MUNI			125.55	_			TOTAL S	TATE P	AYMEN'	r	
MC	UNICIPAL STAT				4	05/	10/202	4	NET T			
	MUNICIPAL NE	T TAX D	UE					TOTAL	NET T	AX DUI	<u>.</u>	

#### DETACH THE STUBS BELOW AND RETURN WITH YOUR PAYMENT

# TOWN OF READSBORO TAX YEAR 023-2024

100	DAMMENIII DITE		
IST	PAYMENT DUE		
09/10/2023			
(	OWNER NAME		
LANE BRU	CE R.		
	PARCEL ID		
ALPS010.052			
AMOUNT			
DUE			
TUNOMA	47.09		
PAID	47.09		
Bal			
Due			

# TOWN OF READSBORO

TAX YEAR 023-2024

2NE	PAYMENT DUE					
12/	10/2023					
	OWNER NAME					
LANE B	RUCE R.					
	PARCEL ID					
ALPS010.052						
AMOUNT						
DUE						
TRUOMA	0.00					
PAID	0:00					
Bal						
Due						

# TOWN OF READSBORO TAX YEAR023-2024

O3/10/2024

OWNER NAME

LANE BRUCE R.

PARCEL ID

ALPS010.052

AMOUNT
DUE

AMOUNT
PAID

Bal
Due

4TH	PAY	MEN	ΙΤ	DUE `				
05	/10/2	202	4					
OWNER NAME								
LANE BRU	CE R.							
	PARC	EL	ID	)				
ALPS010	.052							
TRUOMA								
DUE								
AMOUNT				0.00				
PAID				0.00				
Bal				•				
Due								









123000444

# TOWN OF READSBORO

### PO BOX 187

### READSBORO VT 05350 clerk@readsborovt.org (802) 423-5405

Turn over to the new owner if you have sold this property.

PARCEL ID BILL DATE TAX YEAR ALPS010.083 07/18/2023 2023-2024

TAXES UNPAID AFTER THE DUE DATE ARE DELINQUENT. MAXIMUM INTEREST AS ALLOWED BY LAW WILL BE CHARGED IN ADDITION TO A COLLECTORS FEE OF 8%. YOUR COOPERATION IS GREATLY APPRECIATED.

Description: LAND & DWELLING Location: 631 OBERDORF RD

TAX BILL

LANE, JESSE L 631 OBERDORF ROAD READSBORO VT 05350

HOUSESITE TAX INFORMATION SPAN # 513-161-10319 SCL CODE: 161 TOTAL PARCEL ACRES 1.00 HOUSESITE VALUE 132,800 HOUSESITE EDUCATION TAX 1,757.87 HOUSESITE MUNICIPAL TAX 1,366.77 HOUSESITE TOTAL TAX 3,124.64

FOR INCOME TAX PURPOSES

					TON INCOME	THE TORTOBER	
	ASSESSED VAL	UE		HOMESTEA	D		
REAL		132,800		132,800			
TOTAL TAXABLE	VALUE	132,800		132,800			
GRAND LIST	VALUES	1,328.00		1,328.00			
	MUNICIPAL TA	XES			EDUCATION	TAXES	$\overline{}$
TAX RATE NAME	TAX RATE	k GRAND LIST =	TAXES	TAX RATE NAME	TAX RATE	x GRAND LIST =	TAXES
Municipal Local Agreement	1.0189 0.0103	x1,328.00= x1,328.00=	1,353.09 13.68	HOMESTEAD EDUCATION	DN 1.3237	x1,328.00=	1,757.87
					se side for education alculation informat		
				Payments	TOTAL EDUC	ATION TAX	1,757.87
				1 09/10/2023	EDUCATION STAT		
				09/10/2023	EDUCATION NE		
				2 12/10/2023	IV:	X SUMMARY	
						al + Educati	on
				3 03/10/2024		TAX	3,124.64
	TOTAL MUNIC	CIPAL TAX	1,366.77				3,124.04
М	UNICIPAL STATE	E PAYMENT		4 05/10/2024	TOTAL STATE PA	YMENT	
	MUNICIPAL NET	TAX DUE			TOTAL NET TA	K DUE	
	DET	י ארט דעד פייוופפ	BELOW AND	PETTION WITH VO	IID DAVMENT		

### TOWN OF READSBORO **TAX YEAR** 023-2024

$\overline{}$		$\overline{}$						
1ST	PAYMENT	DUE `						
09/10/2023								
OWNER NAME								
LANE, JE	SSE L							
:	PARCEL II	)						
ALPS010.083								
AMOUNT								
DUE								
TUNOMA		0.00						
PAID		0.00						
Bal								
Due		,						

### TOWN OF READSBORO TAX YEAR 023-2024

2NE	PAYMENT	DUE						
12/	10/2023							
OWNER NAME								
LANE,	JESSE L							
	PARCEL I	D						
ALPS010.083								
AMOUNT								
DUE								
AMOUNT		0.00						
PAID								
Bal								
Due		)						

### TOWN OF READSBORO **TAX YEAR**023-2024

3RI	PAYMENT DUE							
03/10/2024								
	OWNER NAME							
LANE, J	ESSE L							
	PARCEL ID							
ALPS01	0.083							
AMOUNT								
DUE								
AMOUNT	0.00							
PAID	0.00							
Bal								
Due								
Due								

<b>4</b> TH	PAYMENT DUE								
05/10/2024									
O	OWNER NAME								
LANE, JE	SSE L								
	PARCEL ID								
ALPS010.	.083								
TRUOMA									
DUE									
AMOUNT	0.00								
PAID	0.00								
Bal									
Due									











# TOWN OF READSBORO

### PO BOX 187

### READSBORO VT 05350 clerk@readsborovt.org (802) 423-5405

Turn over to the new owner if you have sold this property.

 PARCEL ID
 BILL DATE
 TAX YEAR

 T14X210.
 07/18/2023
 2023-2024

TAXES UNPAID AFTER THE DUE DATE ARE DELINQUENT. MAXIMUM INTEREST AS ALLOWED BY LAW WILL BE CHARGED IN ADDITION TO A COLLECTORS FEE OF 8%. YOUR COOPERATION IS GREATLY APPRECIATED.

Description: LAND & CAMP Location: 1149 WEST HILL DR

TAX BILL

 SPAN # 513-161-10439
 SCL CODE: 161

 TOTAL PARCEL ACRES
 307.95

LANG JOHN A. FAMILY TRUST
NIELSEN JEAN TRUSTEE
8 MONTCLAIR STREET
PORT JEFFERSON ST NY 11776

FOR INCOME TAX PURPOSES

ASSESSED	VALUE	NONHOMESTEAD
REAL	344,800	344,800
EXEMPTION		
LAND USE	169,100	169 <b>,</b> 100
TOTAL TAXABLE VALUE	175,700	175,700
GRAND LIST VALUES	1,757.00	1,757.00

GRAND LIST	VALUES		, , , , , , , ,									± /	, 5 , • 0	0
	MUNICIPAL	TAXES							ED	UCATIO	N TA	ŒS		
TAX RATE NAME	TAX RAT	E x GRAN	D LIST =	TAXES	TAX	RATE	NAME		TAX	RATE	хGI	RAND L	LIST =	TAXE
Municipal Local Agreement	1.018		,757.00= ,757.00=	1,790.20 18.10		OMESTE	AD EDU	CATION		1.4391		x1,75	7.00=	2,528.
								erse side calculat						
						Payme	nts	一 :	TOTA:	L EDU	CATIO	N TAX	x	2,528.
					1	09/	10/2023			N STAI				
					2	12/	10/2023	3	M			UMMA + Ed	RY lucati	on
	TOTAL MU	JNICIPAL	TAX	1,808.30	3	03/	10/2024	4	•••		AL TA		ucuc	4,336.8
1	MUNICIPAL ST	TATE PAY	MENT		4	05/	10/2024	TOTA	L ST	ATE P	AYME	1T		
	MUNICIPAL	NET TAX	DUE			337	10,202	l l	TAL :	NET T	AX DU	JΕ		

#### DETACH THE STUBS BELOW AND RETURN WITH YOUR PAYMENT

# TOWN OF READSBORO TAX YEAR 023-2024

O9/10/2023

OWNER NAME

LANG JOHN A. FAMILY TRUST

PARCEL ID

T14X210.

AMOUNT
DUE

AMOUNT

0.00

# TOWN OF READSBORO TAX YEAR 023-2024

2ND PAYMENT DUE

12/10/2023

OWNER NAME

LANG JOHN A. FAMILY

PARCEL ID

T14X210.

AMOUNT
DUE

AMOUNT
PAID

Bal
Due

# TOWN OF READSBORO TAX YEAR023-2024

3RD PAYMENT DUE

03/10/2024

OWNER NAME

LANG JOHN A. FAMILY TRUST

PARCEL ID

T14X210.

AMOUNT
DUE

AMOUNT
PAID

Bal
Due

# **TOWN OF READSBORO TAX YEAR** 2023-2024

4TH	PAY	MENT DUE								
05/10/2024										
OWNER NAME										
LANG JOH	N A.	FAMILY TRUST								
	PARC	CEL ID								
T14X210.										
AMOUNT										
DUE										
AMOUNT		0.00								
PAID		0.00								
Bal										
Due		_								



PAID

Bal

Due









# TOWN OF READSBORO

# PO BOX 187

### READSBORO VT 05350 clerk@readsborovt.org (802) 423-5405

Turn over to the new owner if you have sold this property.

PARCEL ID BILL DATE TAX YEAR T29X650. 07/18/2023 2023-2024

TAXES UNPAID AFTER THE DUE DATE ARE DELINQUENT. MAXIMUM INTEREST AS ALLOWED BY LAW WILL BE CHARGED IN ADDITION TO A COLLECTORS FEE OF 8%. YOUR COOPERATION IS GREATLY APPRECIATED.

Description: LAND & CAMP Location: 2180 KING HILL RD

TAX BILL

LANGE WARREN & NILS 75 WOODRUFF RD CLINTON MA 01510

SPAN # 513-161-10440 SCL CODE: 161 TOTAL PARCEL ACRES 1.00

FOR INCOME TAX PURPOSES

ASSESSED VA	LUE	NONHOMESTEAD
REAL	39,300	39,300
TOTAL TAXABLE VALUE	39,300	39,300
GRAND LIST VALUES	393.00	393.00
MUNICIPAL T	AXES	EDUCATION TAXES

MUNICIPAL TAXES							EDUCATION TAXES							
TAX RATE NAME	TAX RATE	x GRAND	LIST =	TAXES	TAX	RATE	NAME		TAX	RATE	x GR	AND L	IST =	TAXES
Municipal Local Agreement	1.0189 0.0103		93.00= 93.00=	400.42		OMESTE	AD EDU	JCATION		1.4391		x393	3.00=	565.57
								erse side calculat						
						Payme	nts	<b>—</b> :	COTAI	EDUC	CATIO	N TAX	3	565.57
					1	09/	10/202	J		N STAT			=	
					2	12/	10/202	3		11	AX S	UMMAI	RY	
									Mι	ınici	pal	+ Edi	ucation	
	TOTAL MUNI	СТРАТ. Т	ΔΥ	404.47	3	03/	10/202	4		TOTA	L TA	K		970.04
M	UNICIPAL STAT			101.17	4	05/	10/202	TOTA	L ST	ATE PA	YMEN	T		
	MUNICIPAL NE	TAX D	JE		-	037	10/202		ral 1	NET TA	X DU	E		

#### DETACH THE STUBS BELOW AND RETURN WITH YOUR PAYMENT

### TOWN OF READSBORO **TAX YEAR** 023-2024

_			
1ST	PAYMENT DUE		
09/	10/2023		
(	OWNER NAME		
LANGE WA	RREN & NILS		
	PARCEL ID		
T29X650.			
AMOUNT			
DUE			
TUNOMA	0.00		
PAID	0:00		
Bal			
Due			

### TOWN OF READSBORO **TAX YEAR** 023-2024

2NI	PAYMENT DUE		
12/	10/2023		
	OWNER NAME		
LANGE V	WARREN & NILS		
	PARCEL ID		
T29X650.			
AMOUNT			
DUE			
TRUOMA	0.00		
PAID	0.00		
Bal			
Due			

#### TOWN OF READSBORO **TAX YEAR**023-2024

( 3RI	PAYMENT DUE
03.	/10/2024
	OWNER NAME
LANGE W	ARREN & NILS
	PARCEL ID
T29X65	0.
AMOUNT	
DUE	
AMOUNT	0.00
PAID	0.00
Bal	
Due	

<b>4</b> TH	PAYMENT DUE		
05,	/10/2024		
C	WNER NAME		
LANGE WA	RREN & NILS		
	PARCEL ID		
T29X650.			
AMOUNT			
DUE			
AMOUNT	0.00		
PAID	0.00		
Bal			
Due			











# TOWN OF READSBORO

### PO BOX 187

### READSBORO VT 05350 clerk@readsborovt.org (802) 423-5405

Turn over to the new owner if you have sold this property.

PARCEL ID BILL DATE TAX YEAR T14X730. 07/18/2023 2023-2024

TAXES UNPAID AFTER THE DUE DATE ARE DELINQUENT. MAXIMUM INTEREST AS ALLOWED BY LAW WILL BE CHARGED IN ADDITION TO A COLLECTORS FEE OF 8%. YOUR COOPERATION IS GREATLY APPRECIATED.

Description: LAND Location: WEST HILL DR

TAX BILL

LAVERY CHRISTOPHER ET AL 3 FRANKLIN CT

TOTAL MUNICIPAL TAX

MUNICIPAL STATE PAYMENT

MUNICIPAL NET TAX DUE

NEWTON CT 06470

ASSESSED VALUE

SCL CODE: 161 SPAN # 513-161-10444 TOTAL PARCEL ACRES 47.46

FOR INCOME TAX PURPOSES

TOTAL TAX

TOTAL STATE PAYMENT

TOTAL NET TAX DUE

NONHOMESTEAD

REAL		69 <b>,</b> 300				69,300	
TOTAL TAXABLE	VALUE	69,300				69,300	
GRAND LIST	VALUES	693.00				693.00	
	MUNICIPAL T				EDUCATION		
TAX RATE NAME	TAX RATE	x GRAND LIST =	TAXES	TAX RATE NAME	TAX RATE	k GRAND LIST =	TAXES
Municipal Local Agreement	1.0189 0.0103	x693.00= x693.00=	706.08 7.14	NONHOMESTEAD EDUCA	ATION 1.4391	x693.00=	997.30
					se side for education		
				Payments	TOTAL EDUCA	TION TAX	997.30
				1 09/10/2023	EDUCATION STATE EDUCATION NET		
				2 12/10/2023		X SUMMARY al + Education	
				3 03/10/2024	MOMAT.		<b>≐</b> 1 710 F0

#### DETACH THE STUBS BELOW AND RETURN WITH YOUR PAYMENT

713.22

### TOWN OF READSBORO TAX YEAR 023-2024

1ST PAYMENT DUE 09/10/2023 OWNER NAME LAVERY CHRISTOPHER ET AL PARCEL ID T14X730. TUUOMA DUE THUUMA 0.00 PAID Bal

### TOWN OF READSBORO **TAX YEAR** 023-2024

2ND PAYMENT DUE 12/10/2023 OWNER NAME LAVERY CHRISTOPHER ET AL PARCEL ID T14X730. AMOUNT DUE THUUMA 0.00 PAID Bal Due

### TOWN OF READSBORO **TAX YEAR**023-2024

05/10/2024

( 3RI	PAYMENT DUE
03	/10/2024
	OWNER NAME
LAVERY	CHRISTOPHER ET AL
	PARCEL ID
T14X73	0.
AMOUNT	
DUE	
AMOUNT	0.00
PAID	0.00
Bal	
Due	

### TOWN OF READSBORO **TAX YEAR** 2023-2024

1,710.52

<b>4</b> TH	PAYMENT DUE				
05/10/2024					
C	WNER NAME				
LAVERY C	HRISTOPHER ET AL				
	PARCEL ID				
T14X730.	•				
TRUOMA					
DUE					
TRUOMA	0.00				
PAID	0.00				
Bal					
Due					



Due







# TOWN OF READSBORO

### PO BOX 187

### READSBORO VT 05350 clerk@readsborovt.org (802) 423-5405

Turn over to the new owner if you have sold this property.

PARCEL ID	BILL DATE	TAX YEAR
T32X500.01	07/18/2023	2023-2024
	07/10/2023	2025 202

TAXES UNPAID AFTER THE DUE DATE ARE DELINQUENT. MAXIMUM INTEREST AS ALLOWED BY LAW WILL BE CHARGED IN ADDITION TO A COLLECTORS FEE OF 8%. YOUR COOPERATION IS GREATLY APPRECIATED.

Description: LAND Location: DAUBNEY DR

TAX BILL

SPAN # 513-161-10989

SCL CODE: 161

TOTAL PARCEL ACRES

32.28

LAVORE LANCE LAVORE JENNIFER, WALLACE COLLIGAN 175 BURNHAM ROAD

AVON CT 06001

FOR INCOME TAX PURPOSES

ASSESSED	VALUE		NONHOMESTEAD
REAL	37,500		37,500
TOTAL TAXABLE VALUE	37,500		37,500
GRAND LIST VALUES	375.00		375.00
MUNICIPA	AL TAXES		EDUCATION TAXES
TAX RATE NAME TAX RA	TE x GRAND LIST =	TAXES TAX RATE NAME	TAX RATE $x$ GRAND LIST = TAXES

MUNICIPAL TAXES									EDU	JCATIO	N TAX	ES		
TAX RATE NAME	TAX RATE	x GRAND	LIST =	TAXES	TAX	RATE	NAME		TAX	RATE	x GR	AND L	IST =	TAXES
Municipal Local Agreement	1.0189 0.0103		75.00= 75.00=	382.08 3.86		OMESTE	AD EDU	JCATION		1.4391		x375	5.00=	539.66
								erse side calculat						
						Payme	nts		TOTAL	EDUC	CATIO	N TAX	ζ.	539.66
					1	09/	10/202	J		N STA!			<del>_</del>	
					2	12/	10/202	3		11	AX S	UMMA	RY	
									Mτ	ınici	pal	+ Ed	ucation	
	TOTAL MUNI	CTDAT. TO	ΔΥ	385.94	3	03/	10/202	4		TOTA	L TA	X		925.60
M	JNICIPAL STAT			200.31	4	05/	10/202	TOTA	L STA	ATE PA	AYMEN	T		
	MUNICIPAL NE	TAX D	UE			037	10/202		TAL N	ET T	X DU	E		

#### DETACH THE STUBS BELOW AND RETURN WITH YOUR PAYMENT

### TOWN OF READSBORO **TAX YEAR** 023-2024

1ST PAYMENT DUE 09/10/2023 OWNER NAME LAVORE LANCE PARCEL ID T32X500.01 TUUOMA DUE THUUMA 0.00 PAID Bal

# TOWN OF READSBORO

**TAX YEAR** 023-2024

2NE	PAYMENT DUE		
12/	10/2023		
	OWNER NAME		
LAVORE	LANCE		
	PARCEL ID		
T32X500.01			
AMOUNT			
DUE			
TRUOMA	0.00		
PAID	<b>0.</b> 00		
Bal			
Due	<i></i>		

### TOWN OF READSBORO **TAX YEAR**023-2024

3RD PAYMENT DUE 03/10/2024 OWNER NAME LAVORE LANCE PARCEL ID T32X500.01

TRUOMA	
DUE	
TUUOM	0.00
PAID	0.00
Bal	

### TOWN OF READSBORO **TAX YEAR** 2023-2024

<b>4</b> TH	PAYMENT	DUE			
05/10/2024					
C	WNER NAME	C			
LAVORE L	ANCE				
	PARCEL ID				
T32X500.	T32X500.01				
AMOUNT					
DUE					
AMOUNT		0.00			
PAID		0.00			
Bal					
Due					



Due







Due

# TOWN OF READSBORO

### PO BOX 187

### READSBORO VT 05350 clerk@readsborovt.org (802) 423-5405

Turn over to the new owner if you have sold this property.

PARCEL ID BILL DATE TAX YEAR T23X770. 07/18/2023 2023-2024

TAXES UNPAID AFTER THE DUE DATE ARE DELINQUENT. MAXIMUM INTEREST AS ALLOWED BY LAW WILL BE CHARGED IN ADDITION TO A COLLECTORS FEE OF 8%. YOUR COOPERATION IS GREATLY APPRECIATED.

Description: LAND & DWELLING Location: 1771 KING HILL RD

TAX BILL

LECOURS NORBERT & JOAN 1771 KING HILL RD READSBORO VT 05350

HOUSESITE TAX INFORMATION SPAN # 513-161-10448 SCL CODE: 161 TOTAL PARCEL ACRES 8.00 HOUSESITE VALUE 120,100 HOUSESITE EDUCATION TAX 1,589.76 HOUSESITE MUNICIPAL TAX 1,236.07 HOUSESITE TOTAL TAX 2,825.83

FOR INCOME TAX PURPOSES

ESSED VAL	JE		HOMESTEA	AD	
	132,100		132,100		
.UE	132,100		132,100		
JES	1,321.00		1,321.00		
		TAXES	TAX RATE NAME	EDUCATION TAXES TAX RATE x GRAND LIST =	TAXES
1.0189 0.0103	x1,321.00= x1,321.00=	1,345.94 13.61	HOMESTEAD EDUCATION	ON 1.3237 x1,321.00=	1,748.61
			tax rate c		1,748.61
			1 09/10/2023	EDUCATION STATE PAYMENT EDUCATION NET TAX DUE	
			, ., .		n
IPAL STATE	PAYMENT	1,359.55	3 03/10/2024 4 05/10/2024	TOTAL TAX  TOTAL STATE PAYMENT  TOTAL NET TAX DUE	3,108.16
	JES INICIPAL TAX TAX RATE x  1.0189 0.0103	132,100  LUE 132,100  JES 1,321.00  INICIPAL TAXES  TAX RATE x GRAND LIST =  1.0189 x1,321.00=	132,100  LUE 132,100  JES 1,321.00  INICIPAL TAXES  TAX RATE × GRAND LIST = TAXES  1.0189 ×1,321.00= 1,345.94 0.0103 ×1,321.00= 13.61  OTAL MUNICIPAL TAX  IPAL STATE PAYMENT  1,359.55	132,100  132,100  132,100  132,100  132,100  1,321.00  1,321.00  INICIPAL TAXES  TAX RATE × GRAND LIST = TAXES  1.0189	132,100  132,100  132,100  132,100  1,321.00  1,321.00  1,321.00  1,321.00  1,321.00  1,321.00  1,321.00  1,321.00  1,321.00  1,321.00  1,321.00=  1,345.94  1,346.94  1,346.94  1,346.94  1,346.94  1,346.94  1,346.94  1,346.94

TOWN OF READSBORO **TAX YEAR** 023-2024

1ST	PAYMENT DUE			
09/10/2023				
(	OWNER NAME			
LECOURS	NORBERT & JOAN			
	PARCEL ID			
T23X770.				
AMOUNT				
DUE				
AMOUNT	0.00			
PAID	0.00			
Bal				
Due	,			

TOWN OF READSBORO **TAX YEAR** 023-2024

2ND	PAYMENT DUE
12/	10/2023
	OWNER NAME
LECOURS	NORBERT & JOAN
	PARCEL ID
T23X770	).
AMOUNT	
DUE	
AMOUNT	0.00
PAID	0.00
Bal	
Due	

TOWN OF READSBORO **TAX YEAR**023-2024

(3RI	PAYMENT DUE				
03,	03/10/2024				
	OWNER NAME				
LECOURS	NORBERT & JOAN				
	PARCEL ID				
T23X77	0.				
AMOUNT					
DUE					
AMOUNT	0.00				
PAID	0.00				
Bal					
Due					

( 4TH	PAYMENT DUE			
05/10/2024				
C	WNER NAME			
LECOURS	NORBERT & JOAN			
	PARCEL ID			
T23X770.				
AMOUNT				
DUE				
AMOUNT	0.00			
PAID	0.00			
Bal				
Due				











# TOWN OF READSBORO

### PO BOX 187

### READSBORO VT 05350 clerk@readsborovt.org (802) 423-5405

Turn over to the new owner if you have sold this property.

 PARCEL ID
 BILL DATE
 TAX YEAR

 T30X150.
 07/18/2023
 2023-2024

TAXES UNPAID AFTER THE DUE DATE ARE DELINQUENT. MAXIMUM INTEREST AS ALLOWED BY LAW WILL BE CHARGED IN ADDITION TO A COLLECTORS FEE OF 8%. YOUR COOPERATION IS GREATLY APPRECIATED.

Description: LAND & DWELLING Location: 1202 BRANCH HILL RD

TAX BILL

LEMAIRE SCOTT A.
LEMAIRE TINA L.
1202 BRANCH HILL ROAD

READSBORO VT 05350

TOTAL MUNICIPAL TAX

MUNICIPAL STATE PAYMENT

MUNICIPAL NET TAX DUE

SPAN # 513-161-10842 SCL CODE: 161

TOTAL PARCEL ACRES 21.50

HOUSESITE VALUE 409,100

HOUSESITE EDUCATION TAX 5,415.26

HOUSESITE MUNICIPAL TAX 4,210.46

HOUSESITE TOTAL TAX 9,625.72

HOUSESITE TAX INFORMATION

					FOR II	NCOME	TAX PURPOSES	
	ASSESSED VA	LUE		HOMESTEAL	)			
REAL		433,200		433,200				
TOTAL TAXABLE	VALUE	433,200		433,200				
GRAND LIST	VALUES	4,332.00		4,332.00				
	MUNICIPAL T	AXES			ED	UCATIO	N TAXES	
TAX RATE NAME	TAX RATE	x GRAND LIST =	TAXES	TAX RATE NAME	TAX	RATE	x GRAND LIST =	TAXES
Municipal Local Agreement	1.0189 0.0103	x4,332.00= x4,332.00=	4,413.87 44.62	HOMESTEAD EDUCATION	N	1.3237	x4,332.00=	5,734.27
					se side for alculation i			
				Payments	TOTA	L EDUC	ATION TAX	5,734.27
				1 09/10/2023	EDUCATIO	N STAT	E PAYMENT	

#### DETACH THE STUBS BELOW AND RETURN WITH YOUR PAYMENT

# TOWN OF READSBORO TAX YEAR 023-2024

1ST	PAYMENT	DUE
09/	10/2023	
(	OWNER NAM	Œ
LEMAIRE	SCOTT A.	
	PARCEL II	)
T30X150.		
AMOUNT		
DUE		
TUNOMA		0.00
PAID		0.00
Bal		
Due		

# TOWN OF READSBORO TAX YEAR 023-2024

2NE	PAYMENT DUE				
12/10/2023					
	OWNER NAME				
LEMAIRE	E SCOTT A.				
	PARCEL ID				
T30X150.					
AMOUNT					
DUE					
AMOUNT	0.00				
PAID					
Bal	_				
Due					

# TOWN OF READSBORO TAX YEAR023-2024

3RI	PAYMENT	DUE
03,	/10/2024	
	OWNER NAM	Æ
LEMAIRE	SCOTT A.	
	PARCEL I	D
T30X15	0.	
AMOUNT		
DUE		
AMOUNT		0.00
PAID		0.00
Bal		
Due		

<b>4</b> TH	PAYMENT DUE				
05,	05/10/2024				
C	WNER NAME				
LEMAIRE	SCOTT A.				
	PARCEL ID				
T30X150.	•				
AMOUNT					
DUE					
AMOUNT	0.00				
PAID	0.00				
Bal					
Due					









# TOWN OF READSBORO

### PO BOX 187

### READSBORO VT 05350 clerk@readsborovt.org (802) 423-5405

Turn over to the new owner if you have sold this property.

608.26

PARCEL ID	BILL DATE	TAX YEAR
VMAN118.	07/18/2023	2023-2024

TAXES UNPAID AFTER THE DUE DATE ARE DELINQUENT. MAXIMUM INTEREST AS ALLOWED BY LAW WILL BE CHARGED IN ADDITION TO A COLLECTORS FEE OF 8%. YOUR COOPERATION IS GREATLY APPRECIATED.

Description: LAND & DWELLING

TAX BILL

Location: 6954 MAIN ST

LEQUIER KENNETH WILLIAMS III

ANGUS MARY PO BOX 99

READSBORO VT 05350

HOUSESITE TAX INFORMATION

SPAN # 513-161-10453 SCL CODE: 161

0.11 TOTAL PARCEL ACRES HOUSESITE VALUE 59,100

HOUSESITE EDUCATION TAX 782.31 HOUSESITE MUNICIPAL TAX

HOUSESITE TOTAL TAX 1,390.57

FOR INCOME TAX PURPOSES

		NO 1	INCOME IAA PURPOSES
ASSESSED V	ALUE	HOMESTEAD	NONHOMESTEAD
REAL	134,100	59,100	75,000
TOTAL TAXABLE VALUE	134,100	59,100	75,000
GRAND LIST VALUES	1,341.00	591.00	750.00
GRAND LIST VALUES	<u> </u>		750.00

MUNICIPAL TAXES									ED	UCATIO	N TAX	ES		$\overline{}$
TAX RATE NAME	TAX RATE	x GRAND	LIST =	TAXES	TAX	RATE	NAME			RATE			IST =	TAXES
Municipal Local Agreement	1.0189 0.0103		41.00= 41.00=	1,366.35 13.81				'ION CATION		1.3237 1.4391			1.00= 0.00=	782.31 1,079.33
								erse side calculat						
					1	Payme			TOTA	L EDUC	CATIO			1,861.64
					1	097	10/202	J		ION NI				
					2	12/	10/202	3	M		AX S		RY ucati	an.
	TOTAL MUNI	CIPAL T	AX	1,380.16	3	03/	10/202	4			L TA		ucacı	3,241.80
M	UNICIPAL STAT MUNICIPAL NE				4	05/	10/202	4		ATE PA				

#### DETACH THE STUBS BELOW AND RETURN WITH YOUR PAYMENT

### TOWN OF READSBORO **TAX YEAR** 023-2024

$\overline{}$	
1ST	PAYMENT DUE
09/	10/2023
(	OWNER NAME
LEQUIER	KENNETH WILLIAMS
	PARCEL ID
VMAN118.	
AMOUNT	
DUE	
THUOMA	0.00
PAID	0.00
Bal	
Due	

# TOWN OF READSBORO

**TAX YEAR** 023-2024

2NE	PAYMENT DUE
12/	10/2023
	OWNER NAME
LEQUIE	R KENNETH WILLIAMS
	PARCEL ID
VMAN118	3.
AMOUNT	
DUE	
AMOUNT	0.00
PAID	0.00
Bal	
Due	

### TOWN OF READSBORO **TAX YEAR**023-2024

3RD PAYMENT DUE 03/10/2024 OWNER NAME LEQUIER KENNETH WILLIAMS PARCEL ID VMAN118. AMOUNT DUE AMOUNT 0.00 PAID Bal Due

<b>4</b> TH	PAYMENT DUE
05.	/10/2024
C	WNER NAME
LEQUIER	KENNETH WILLIAMS
	PARCEL ID
VMAN118.	,
AMOUNT	
DUE	
AMOUNT	0.00
PAID	0.00
Bal	
Due	
_	









# TOWN OF READSBORO

### PO BOX 187

### READSBORO VT 05350 clerk@readsborovt.org (802) 423-5405

Turn over to the new owner if you have sold this property.

PARCEL ID BILL DATE TAX YEAR T14X470. 07/18/2023 2023-2024

TAXES UNPAID AFTER THE DUE DATE ARE DELINQUENT. MAXIMUM INTEREST AS ALLOWED BY LAW WILL BE CHARGED IN ADDITION TO A COLLECTORS FEE OF 8%. YOUR COOPERATION IS GREATLY APPRECIATED.

Description: LAND & DWELLING Location: 2455 WEST HILL DR

TAX BILL

LESCARBEAU PAUL J 18 MAPLE ST ADAMS MA 01220

HOUSESITE TAX INFORMATION SPAN # 513-161-10502 SCL CODE: 161 TOTAL PARCEL ACRES 2.70 HOUSESITE VALUE 155,700 HOUSESITE EDUCATION TAX 2,061.00 HOUSESITE MUNICIPAL TAX 1,602.46 HOUSESITE TOTAL TAX 3,663.46

FOR INCOME TAX PURPOSES

	ASSESSED VA	LUE		HOMESTEA	AD	
REAL		157,500		157,500		
TOTAL TAXABLI	E VALUE	157,500		157,500		
GRAND LIST		1,575.00		1,575.00		
TAX RATE NAME	MUNICIPAL TAX	XES x GRAND LIST =	TAXES	TAX RATE NAME	EDUCATION TAXES  TAX RATE * GRAND LIST = TAX	ES
Municipal Local Agreement	1.0189 0.0103	x1,575.00= x1,575.00=	1,604.75 16.22	HOMESTEAD EDUCATION	ON 1.3237 x1,575.00= 2,084	.83
					rse side for education calculation information.	
				Payments	TOTAL EDUCATION TAX 2,084.	.83
				1 09/10/2023	EDUCATION STATE PAYMENT EDUCATION NET TAX DUE	
				2 12/10/2023	TAX SUMMARY Municipal + Education	
	TOTAL MUNI	CIPAL TAX	1,620.97	3 03/10/2024	TOTAL TAX 3,705.	80
1	MUNICIPAL STAT MUNICIPAL NE			4 05/10/2024	TOTAL STATE PAYMENT TOTAL NET TAX DUE	

#### DETACH THE STUBS BELOW AND RETURN WITH YOUR PAYMENT

### TOWN OF READSBORO **TAX YEAR** 023-2024

								_	
1ST	P	YM	ΈN	ΙΤ	D	UE		_	
09/1	10/	20	23						
(	OWNER NAME								
LESCARBE	AU	ΡĮ	AUL	J					
	PAI	RCE	EL	II	)				
T14X470.									
AMOUNT									
DUE									
TUUOMA						Λ	0.0		
PAID						٠.	00		
Bal									
Due									

### TOWN OF READSBORO **TAX YEAR** 023-2024

2NE	PAYMENT DUE								
12/10/2023									
OWNER NAME									
LESCARBEAU PAUL J									
PARCEL ID									
T14X470.									
AMOUNT									
DUE									
AMOUNT	0.00								
PAID									
Bal									
Due									

### TOWN OF READSBORO **TAX YEAR**023-2024

3RI	PAYMENT DUE
03.	/10/2024
	OWNER NAME
LESCARB	EAU PAUL J
	PARCEL ID
T14X47	0.
AMOUNT	
DUE	
AMOUNT	0.00
PAID	0.00
Bal	
Due	
·	

4TH	P	AYMEN	ΙΤ	DUE					
05/10/2024									
OWNER NAME									
LESCARBEAU PAUL J									
	PA	RCEL	II	)					
T14X470.									
THUUMA									
DUE									
TUOMA				0.00					
PAID				0.00					
Bal									
Due									











# TOWN OF READSBORO

# PO BOX 187

### READSBORO VT 05350 clerk@readsborovt.org (802) 423-5405

Turn over to the new owner if you have sold this property.

 PARCEL ID
 BILL DATE
 TAX YEAR

 ALPS06A.091
 07/18/2023
 2023-2024

TAXES UNPAID AFTER THE DUE DATE ARE DELINQUENT. MAXIMUM INTEREST AS ALLOWED BY LAW WILL BE CHARGED IN ADDITION TO A COLLECTORS FEE OF 8%. YOUR COOPERATION IS GREATLY APPRECIATED.

Description: LAND

Location: ALPENDORF AVE

TAX BILL

LETOURNEAU LINDA 572 COTIUT RD

MARSTONS MILLS MA 02648

SPAN # 513-161-10454 SCL CODE: 161 TOTAL PARCEL ACRES 5.20

FOR INCOME TAX PURPOSES

ASSESSED V	ALUE	NONHOMESTEAD
REAL	17,200	17,200
TOTAL TAXABLE VALUE	17,200	17,200
GRAND LIST VALUES	172.00	172.00

MUNICIPAL TAXES									EDUCA	TION	TAXE	S	
TAX RATE NAME	TAX RATE	x GRAND	LIST =	TAXES	TAX	RATE	NAME	T.	AX RA	TE :	K GRAI	ND LIST =	TAXES
Municipal	1.0189	x1	72.00=	175.22									
Local Agreement	0.0103	x1	72.00=	1.77	NONHO	MESTE	AD EDU	CATION	1.4	391		x172.00=	247.53
								erse side fo calculation					
					-	Payme	nts	TO:	ral e	DUCA	TION	TAX	247.53
					1	09/	10/202	3 EDUCAT	ION S	TATE	PAY	MENT	
								EDUC	ATION	NET	TAX	DUE	
					2	12/	10/202	3		TΑ	X SU	MMARY	
									Muni	cip	al +	Education	
	TOTAL MUNI	CTDAT TO	אי	176.99	3	03/	10/202	4	T	OTAL	TAX		424.52
м	UNICIPAL STAT			1,0.33	4	/		TOTAL	STATE	PAY	MENT		
M	MUNICIPAL NE				4	05/	10/202		L NET	אבידי י	DUE		
	MONICIPAL NE	II IAA D	OE					10111	- 4				

#### DETACH THE STUBS BELOW AND RETURN WITH YOUR PAYMENT

# TOWN OF READSBORO TAX YEAR 023-2024

1ST	PAYMENT	DUE				
09/1	10/2023					
(	OWNER NAME					
LETOURNE	AU LINDA					
	PARCEL ID					
ALPS06A.091						
AMOUNT						
DUE						
AMOUNT		0.00				
PAID						
Bal						
Due		)				

# TOWN OF READSBORO TAX YEAR 023-2024

2NE	PAYMENT DUE			
12/	10/2023			
	OWNER NAME			
LETOUR	NEAU LINDA			
	PARCEL ID			
ALPS06A.091				
AMOUNT				
DUE				
TRUOMA	0.00			
PAID				
Bal				
Due				

# TOWN OF READSBORO TAX YEAR023-2024

3RI	PAYMENT DUE			
03/10/2024				
OWNER NAME				
LETOURN	EAU LINDA			
	PARCEL ID			
ALPS06	ALPS06A.091			
AMOUNT				
DUE				
AMOUNT	0.00			
PAID	0.00			
Bal				
Due				

4TH	E	AYME	ΙT	DUE	
05	/1	0/202	4		
C	(WC	NER N	AM)	C	
LETOURNE	AU	LINDA			
	PA	ARCEL	II	)	
ALPS06A	.09	1			
AMOUNT					
DUE					
AMOUNT				0.0	<u></u>
PAID				0.0	0
Bal					
Due					









# TOWN OF READSBORO

# PO BOX 187

### READSBORO VT 05350 clerk@readsborovt.org (802) 423-5405

Turn over to the new owner if you have sold this property.

PARCEL ID	BILL DATE	TAX YEAR
T14X450.10	07/18/2023	2023-2024

TAXES UNPAID AFTER THE DUE DATE ARE DELINQUENT. MAXIMUM INTEREST AS ALLOWED BY LAW WILL BE CHARGED IN ADDITION TO A COLLECTORS FEE OF 8%. YOUR COOPERATION IS GREATLY APPRECIATED.

Description: LAND Location: WEST HILL DR

TAX BILL

LEWIS MICHAEL J. 16 ROCKWELL ST. WINSTED CT 06098

SPAN # 513-161-10564 SCL CODE: 161 TOTAL PARCEL ACRES 22.00

FOR INCOME TAX PURPOSES

ASSESSED VA	LUE	NONHOMESTEAD		
REAL	46,200	46,200		
TOTAL TAXABLE VALUE	46,200	46,200		
TOTAL TAMBLE VALUE	40,200	40,200		
GRAND LIST VALUES	462.00	462.00		
MUNICIPAL T	AXES	EDUCATION TAXES		

( GRAND HIST	VALUES										
	MUNICIPAL T	AXES					E	DUCATIO	N TAXE:	S	
TAX RATE NAME	TAX RATE	x GRAND	LIST =	TAXES	TAX RA	TE NAME	TA	X RATE	x GRA	ND LIST =	TAXES
Municipal	1.0189	x46	62.00=	470.70							
Local Agreement	0.0103	x46	62.00=	4.76	NONHOME	STEAD EDUC	ATION	1.4391		x462.00 =	664.86
							rse side for calculation				
					Pa	yments	TOT	AL EDUC	CATION	TAX	664.86
					1	09/10/2023	EDUCATI	ON STAT	E PAY	MENT	
							EDUCA	TION NE	TAX	DUE	
					2	12/10/2023		17	AX SU	MMARY	
								Munici	pal +	Educati	on
				475 46		03/10/2024	•	TOTA	L TAX		1,140.32
	TOTAL MUN			475.46			TOTAL S	татк ра	YMENT		
	MUNICIPAL STA	TE PAYME	NT		4	05/10/2024					
	MUNICIPAL N	ET TAX D	UE				TOTAL	NET TA	X DUE		

#### DETACH THE STUBS BELOW AND RETURN WITH YOUR PAYMENT

### TOWN OF READSBORO **TAX YEAR** 023-2024

<b>1ST</b>	PAYMENT DUE				
09/	10/2023				
	OWNER NAME				
LEWIS	MICHAEL J.				
	PARCEL ID				
T14X450.	10				
AMOUNT					
DUE					
TRUOMA	0.00				
PAID	0.00				
Bal					
Due					

### TOWN OF READSBORO **TAX YEAR** 023-2024

PAYMENT DUE				
12/10/2023				
OWNER NAME				
MICHAEL J.				
PARCEL ID				
T14X450.10				
0.00				
0.00				

### TOWN OF READSBORO **TAX YEAR**023-2024

0
0
)

		$\overline{}$				
<b>4TH</b>	PAYMENT	DUE `				
05	05/10/2024					
	OWNER NAME					
LEWIS	MICHAEL J.					
	PARCEL II	)				
T14X450	T14X450.10					
AMOUNT						
DUE						
AMOUNT		0.00				
PAID		0.00				
Bal						
Due						







# TOWN OF READSBORO

# PO BOX 187

### READSBORO VT 05350 clerk@readsborovt.org (802) 423-5405

Turn over to the new owner if you have sold this property.

PARCEL ID	BILL DATE	TAX YEAR
T16X550.	07/18/2023	2023-2024

TAXES UNPAID AFTER THE DUE DATE ARE DELINQUENT. MAXIMUM INTEREST AS ALLOWED BY LAW WILL BE CHARGED IN ADDITION TO A COLLECTORS FEE OF 8%. YOUR COOPERATION IS GREATLY APPRECIATED.

Description: LAND & DWELLING Location: 644 SHIPPEE HILL RD

TAX BILL

LIMBERG LLC

598 SHIPPEE HILL ROAD READSBORO VT 05350

 SPAN # 513-161-10526
 SCL CODE: 161

 TOTAL PARCEL ACRES
 2.00

FOR INCOME TAX PURPOSES

ASSESSED VA	LUE	NONHOMESTEAD
REAL	56,700	56,700
TOTAL TAXABLE VALUE	56,700	56,700
GRAND LIST VALUES	567.00	567.00
MUNICIPAL T	AXES	EDUCATION TAXES

$\succeq$	MUNICIPAL TZ	XES							DUCATIO	N TAXI	.s		$\longrightarrow$
TAX RATE NAME	TAX RATE	x GRAND	LIST =	TAXES	TAX	RATE	NAME		X RATE		AND LIS	T =	TAXES
Municipal Local Agreement	1.0189 0.0103		67.00= 67.00=	577.71 5.84	NONHO	OMESTE	AD EDU	JCATION	1.4391		x567.0	0=	815.97
								erse side fo calculation					
						Payme	nts	TOT	AL EDU	CATION	TAX		815.97
					1	09/	10/202		ON STA				
					2	12/	10/202	:3	ı	'AX SU	JMMARY		
					_		/		Munici	.pal -	- Educ	ation	
	TOTAL MUNI	CIPAL T	AX	583.55	3	03/	10/202	.4	TOTA	AL TAX	:	1	.,399.52
M	UNICIPAL STAT	E PAYME	NT		4	05/	10/202	TOTAL S	TATE P.	AYMEN'	ľ		
	MUNICIPAL NE	T TAX D	UE					TOTAL	NET T	AX DUI	E		

#### DETACH THE STUBS BELOW AND RETURN WITH YOUR PAYMENT

# TOWN OF READSBORO TAX YEAR 023-2024

1ST	PAYMENT	DUE
09/1	10/2023	
	WNER NAM	Œ
LIMBERG	LLC	
]	PARCEL II	)
T16X550.		
TRUOMA		
DUE		
TRUOMA		0.00
PAID		0.00
Bal		
Due		

# TOWN OF READSBORO TAX YEAR 023-2024

2NE	PAYM	ENT	DUE				
12/	12/10/2023						
	OWNER	NAM	Œ				
LIMBER	G LLC						
	PARCE	LI	D				
T16X550.							
AMOUNT							
DUE							
AMOUNT	•		0.00				
PAID			0.00				
Bal							
Due							

# TOWN OF READSBORO TAX YEAR023-2024

3RI	PAYMENT DUE
03,	/10/2024
	OWNER NAME
LIMBERG	LLC
	PARCEL ID
T16X55	0.
AMOUNT	
DUE	
AMOUNT	0.00
PAID	0.00
Bal	
Due	

# TOWN OF READSBORO TAX YEAR 2023-2024

<b>4</b> TH	PAYM	ENT	DUE '
05,	/10/20	24	
C	WNER I	NAM	E
LIMBERG	LLC		
	PARCE	LII	D
T16X550.	,		
AMOUNT			
DUE			
AMOUNT			0.00
PAID			0.00
Bal	·		•
Due			











# TOWN OF READSBORO

### PO BOX 187

### READSBORO VT 05350 clerk@readsborovt.org (802) 423-5405

Turn over to the new owner if you have sold this property.

PARCEL ID BILL DATE TAX YEAR T14X670. 07/18/2023 2023-2024

TAXES UNPAID AFTER THE DUE DATE ARE DELINQUENT. MAXIMUM INTEREST AS ALLOWED BY LAW WILL BE CHARGED IN ADDITION TO A COLLECTORS FEE OF 8%. YOUR COOPERATION IS GREATLY APPRECIATED.

Description: LAND & DWELLING

TAX BILL

Location: 384 TURNER RD

LIND RICHARD J JR 6910 108TH ST APT 7L FOREST HILLS NY 11375 HOUSESITE TAX INFORMATION

SPAN # 513-161-10036 SCL CODE: 161

TOTAL PARCEL ACRES 67.00 HOUSESITE VALUE 217,100

HOUSESITE EDUCATION TAX 2,873.75 HOUSESITE MUNICIPAL TAX 2,234.39

HOUSESITE TOTAL TAX 5,108.14

FOR INCOME TAX PURPOSES

	ASSESSED VAI	LUE		HOMESTE	AD	
REAL		299,100		299,100		
TOTAL TAXABLE	VALUE	299,100		299,100		
GRAND LIST	VALUES	2,991.00		2,991.00		
TAX RATE NAME	MUNICIPAL TA TAX RATE	XES x GRAND LIST =	TAXES	TAX RATE NAME	EDUCATION TAXES  TAX RATE x GRAND LIST =	TAXES
-	1.0189 0.0103	x2,991.00= x2,991.00=	3,047.52 30.81	HOMESTEAD EDUCATI	ON 1.3237 x2,991.00=	3,959.19
					rse side for education calculation information.	
				Payments	TOTAL EDUCATION TAX	3,959.19
				1 09/10/2023	EDUCATION STATE PAYMENT EDUCATION NET TAX DUE	
				2 12/10/2023	TAX SUMMARY Municipal + Education	a
	TOTAL MUNI	CIPAL TAX	3,078.33	3 03/10/2024	TOTAL TAX	7,037.52
м	UNICIPAL STAT MUNICIPAL NE			4 05/10/2024	TOTAL STATE PAYMENT TOTAL NET TAX DUE	

#### DETACH THE STUBS BELOW AND RETURN WITH YOUR PAYMENT

### TOWN OF READSBORO **TAX YEAR** 023-2024

$\overline{}$				
1ST	PAYMENT DUE			
09/	10/2023			
(	OWNER NAME			
LIND RI	CHARD J JR			
	PARCEL ID			
T14X670.				
AMOUNT				
DUE				
THUUMA	0.00			
PAID	0:00			
Bal				
Due				

### TOWN OF READSBORO **TAX YEAR** 023-2024

2ND	PAYM	ENT	DUE		
12/10/2023					
(	OWNER	NAN	Æ.		
LIND R	ICHARD	J J	R		
	PARCE	LI	D		
r14X670					

AMOUNT	
DUE	
TUNOMA	0.00
PAID	0.00
Bal	
Due	

### TOWN OF READSBORO **TAX YEAR**023-2024

$\overline{}$	
( 3RI	PAYMENT DUE
03,	/10/2024
	OWNER NAME
LIND R	ICHARD J JR
	PARCEL ID
T14X67	0.
AMOUNT	
DUE	
AMOUNT	0.00
PAID	0.00
Bal	
Due	

( 4TH	PAYMENT DUE					
05	05/10/2024					
	WNER NAME					
LIND RI	CHARD J JR					
	PARCEL ID					
T14X670	,					
AMOUNT						
DUE						
AMOUNT	0.00					
PAID	0.00					
Bal						
Due						









# TOWN OF READSBORO

### PO BOX 187 READSBORO VT 05350

clerk@readsborovt.org (802) 423-5405

Turn over to the new owner if you have sold this property.

PARCEL ID BILL DATE | TAX YEAR VMAN100. 07/18/2023 2023-2024

TAXES UNPAID AFTER THE DUE DATE ARE DELINQUENT. MAXIMUM INTEREST AS ALLOWED BY LAW WILL BE CHARGED IN ADDITION TO A COLLECTORS FEE OF 8%. YOUR COOPERATION IS GREATLY APPRECIATED.

Description: PARK & PAVILION Location: 292 BRANCH HILL RD

TAX BILL

LIONS CLUB P.O. BOX 9

READSBORO VT 05350

SPAN # 513-161-10463 SCL CODE: 161 TOTAL PARCEL ACRES 342.00

FOR INCOME TAX PURPOSES

ASSESSED VALUE	NONHOMESTEAD
REAL 389,400	389,400
<b>EXEMPTION</b> CONTRACT 389,400	389,400
TOTAL TAXABLE VALUE 0	0
GRAND LIST VALUES 0.00	0.00
MUNICIPAL TAXES	EDUCATION TAXES
TAX RATE NAME TAX RATE x GRAND LIST = TAXE	S TAX RATE NAME TAX RATE x GRAND LIST = TAXES
	See reverse side for education tax rate calculation information.
	Payments
	1 09/10/2023 EDUCATION STATE PAYMENT
	2 12/10/2023 TAX SUMMARY Municipal + Education
TOTAL MUNICIPAL TAX 0.	3 03/10/2024 TOTAL TAX 0.00
MUNICIPAL STATE PAYMENT	4 05/10/2024 TOTAL STATE PAYMENT
MUNICIPAL NET TAX DUE	TOTAL NET TAX DUE

#### DETACH THE STUBS BELOW AND RETURN WITH YOUR PAYMENT

### TOWN OF READSBORO **TAX YEAR** 023-2024

1ST PAYMENT DUE 09/10/2023 OWNER NAME LIONS CLUB PARCEL ID VMAN100. TUUOMA DUE THUUNA 0.00 PAID Bal Due

### TOWN OF READSBORO **TAX YEAR** 023-2024

2NI	PAYMENT DUE
	<del>-</del>
12/	10/2023
	OWNER NAME
LIONS (	CLUB
	PARCEL ID
VMAN10	).
AMOUNT	
DUE	
TUNOMA	0.00
PAID	
Bal	
Due	

#### TOWN OF READSBORO **TAX YEAR**023-2024

3RI	PAYMENT DUE
03.	/10/2024
	OWNER NAME
LIONS C	LUB
	PARCEL ID
VMAN10	0.
AMOUNT	
DUE	
AMOUNT	0.00
PAID	0.00
Bal	
Due	
Bal	

<b>4</b> TH	I PAYMEN	T DUE
05.	/10/2024	4
C	OWNER NA	ME
LIONS CL	UB	
	PARCEL	ID
VMAN100.		
AMOUNT		
DUE		
AMOUNT		0.00
PAID		0.00
Bal		
Due		











# TOWN OF READSBORO

# PO BOX 187

### READSBORO VT 05350 clerk@readsborovt.org (802) 423-5405

Turn over to the new owner if you have sold this property.

 PARCEL ID
 BILL DATE
 TAX YEAR

 T10X250.
 07/18/2023
 2023-2024

TAXES UNPAID AFTER THE DUE DATE ARE DELINQUENT. MAXIMUM INTEREST AS ALLOWED BY LAW WILL BE CHARGED IN ADDITION TO A COLLECTORS FEE OF 8%. YOUR COOPERATION IS GREATLY APPRECIATED.

Description: LAND & CAMP Location: 326 JOHN BIRCH DR

TAX BILL

LIPCSEY MICHAEL L. 9 TOWN HIGHWAY 5 READSBORO VT 05350 

 SPAN # 513-161-10229
 SCL CODE: 161

 TOTAL PARCEL ACRES
 12.80

FOR INCOME TAX PURPOSES

	ASSESSED VA	LUE				NONHOMESTEAD	Ì
REAL		63,600				63,600	
TOTAL TAXABLE	VALUE	63,600				63 <b>,</b> 600	
GRAND LIST	VALUES	636.00				636.00	
	MUNICIPAL T	AXES			EDUCATIO	N TAXES	
TAX RATE NAME	TAX RATE	x GRAND LIST =	TAXES	TAX RATE NAME	TAX RATE	x GRAND LIST =	TAXES
Municipal	1.0189	x636.00=	648.02				
Local Agreement	0.0103	x636.00=	6.55	NONHOMESTEAD EDUCATION	1.4391	x636.00=	915.27

	MUNICIPAL T.	AXES							ED	UCATI	ON	TAXES	3			
TAX RATE NAME	TAX RATE	x GRAND	LIST =	TAXES	TAX	RATE	NAME		TAX	RATE	ж	GRAI	ND L	IST =	T	AXES
Municipal Local Agreement	1.0189 0.0103		36.00= 36.00=	648.02 6.55		OMESTE	AD EDU	JCATION		1.439	1		x636	5.00=	9	15.27
								erse sid calcula								
						Payme	ents		TOTA	L EDU	JCA'	TION	TAX	:	91	5.27
					1	09/	10/202	.5	CATIO							
					2	12/	10/202	:3	M			SUI		RY ucatio	on	
	TOTAL MUNI	CIPAL T	'AX	654.57	3	03/	10/202			TOI	'AL	TAX			1,56	9.84
м	UNICIPAL STA: MUNICIPAL NE				4	05/	10/202	2.4	AL ST.							

#### DETACH THE STUBS BELOW AND RETURN WITH YOUR PAYMENT

# TOWN OF READSBORO TAX YEAR 023-2024

1ST	PAYMENT DUE
09/1	10/2023
(	OWNER NAME
LIPCSEY	MICHAEL L.
]	PARCEL ID
T10X250.	
AMOUNT	
DUE	
TRUOMA	0.00
PAID	0.00
Bal	
Due	

# TOWN OF READSBORO TAX YEAR 023-2024

PAYMENT DUE
10/2023
OWNER NAME
Y MICHAEL L.
PARCEL ID
).
0.00
<b>0.</b> 00

# TOWN OF READSBORO TAX YEAR023-2024

3RI	PAYMENT DUE
03.	/10/2024
	OWNER NAME
LIPCSEY	MICHAEL L.
	PARCEL ID
T10X25	0.
AMOUNT	
DUE	
AMOUNT	0.00
PAID	0.00
Bal	
Due	

4TH	PAYMEN	1T	DUE	
05	/10/202	4		
C	WNER N	ΔMI	C	
LIPCSEY	MICHAEL	L.		
	PARCEL	II	)	
T10X250				
AMOUNT				
DUE				
AMOUNT			0.00	
PAID			0.00	
Bal				
Due				









# TOWN OF READSBORO

### PO BOX 187

### READSBORO VT 05350 clerk@readsborovt.org (802) 423-5405

Turn over to the new owner if you have sold this property.

BILL DATE | TAX YEAR PARCEL ID T05X200. 07/18/2023 2023-2024

TAXES UNPAID AFTER THE DUE DATE ARE DELINQUENT. MAXIMUM INTEREST AS ALLOWED BY LAW WILL BE CHARGED IN ADDITION TO A COLLECTORS FEE OF 8%. YOUR COOPERATION IS GREATLY APPRECIATED.

Description: LAND & DWELLING

TAX BILL

Location: 9 TH 5

LIPCSEY MICHAEL 9 TOWN HIGHWAY 5 READSBORO VT 05350 HOUSESITE TAX INFORMATION

SPAN # 513-161-10740 SCL CODE: 161

5.90 TOTAL PARCEL ACRES HOUSESITE VALUE 116,900

HOUSESITE EDUCATION TAX 1,547.41

HOUSESITE MUNICIPAL TAX 1,203.13 HOUSESITE TOTAL TAX 2,750.54

FOR INCOME TAX PURPOSES

ASS	SESSED VAL	UE		HOMESTEA	ND.		
REAL		123,700		123,700			
TOTAL TAXABLE VA	LUE	123,700		123,700			
GRAND LIST VAL	UES	1,237.00		1,237.00			
TAX RATE NAME	UNICIPAL TAX TAX RATE 2	KES GRAND LIST =	TAXES	TAX RATE NAME	EDU TAX I	CATION TAXES RATE x GRAND LIST	= TAXES
Municipal Local Agreement	1.0189 0.0103	x1,237.00= x1,237.00=	1,260.36 12.74	HOMESTEAD EDUCATIO	DN 1	.3237 x1,237.00=	1,637.42
					ese side for eccalculation in		
				Payments 1 09/10/2023	EDUCATION	EDUCATION TAX STATE PAYMENT ON NET TAX DUE	1,637.42
				2 12/10/2023	Mu	TAX SUMMARY nicipal + Educa	tion
MUNI	TOTAL MUNIC	PAYMENT	1,273.10	3 03/10/2024 4 05/10/2024		TOTAL TAX TE PAYMENT ET TAX DUE	2,910.52

### TOWN OF READSBORO TAX YEAR 023-2024

1ST PAYMENT DUE 09/10/2023 OWNER NAME LIPCSEY MICHAEL PARCEL ID T05X200. TUUOMA DUE THUUNA 0.00 PAID Bal Due

# TOWN OF READSBORO

TAX YEAR 023-2024

2NE	PAYMENT DUE
12/	10/2023
	OWNER NAME
LIPCSEY	MICHAEL
	PARCEL ID
T05X200	).
TRUDOMA	
DUE	
TRUOMA	0.00
PAID	
Bal	
Due	

### TOWN OF READSBORO **TAX YEAR**023-2024

3RD PAYMENT DUE 03/10/2024 OWNER NAME LIPCSEY MICHAEL PARCEL ID T05X200. AMOUNT DUE AMOUNT 0.00 PAID Bal Due

4TH	I PAYMEN	IT DU	E `
05/10/2024			
OWNER NAME			
LIPCSEY	MICHAEL		
PARCEL ID			
T05X200.			
AMOUNT			
DUE			
AMOUNT		Λ	.00
PAID		0	•00
Bal			
Due			









### TOWN OF READSBORO

### PO BOX 187

### READSBORO VT 05350 clerk@readsborovt.org (802) 423-5405

Turn over to the new owner if you have sold this property.

PARCEL ID	BILL DATE	TAX YEAR
T18X260.8	07/18/2023	2023-2024

TAXES UNPAID AFTER THE DUE DATE ARE DELINQUENT. MAXIMUM INTEREST AS ALLOWED BY LAW WILL BE CHARGED IN ADDITION TO A COLLECTORS FEE OF 8%. YOUR COOPERATION IS GREATLY APPRECIATED.

Description: LAND & DWELLING Location: 438 SMITH DRIVE

TAX BILL

LOCKERY KEITH A
LOCKERY ROBIN E
137 BEACON ST
NEWINGTON CT 06111

 SPAN # 513-161-10912
 SCL CODE: 161

 TOTAL PARCEL ACRES
 11.23

FOR INCOME TAX PURPOSES

ASSESSED V	ALUE	NONHOMESTEAD
REAL	336,100	336,100
TOTAL TAXABLE VALUE	336,100	336,100
GRAND LIST VALUES	3,361.00	3,361.00
INTITATOR	M3.17 G	TOTAL TOTAL

	MUNICIPAL T	AVEC						יי	UCATIO	ለ ጥአያው		
TAX RATE NAME	TAX RATE	x GRAND	LIST =	TAXES	TAX	RATE	NAME		RATE		, ID LIST	= TAXES
Municipal Local Agreement	1.0189 0.0103		61.00= 61.00=	3,424.52 34.62		OMESTE	AD EDU	JCATION	1.4391	x3	3,361.00=	4,836.82
								erse side for calculation				
						Payme	nts	TOTA	L EDUC	ATION	TAX	4,836.82
					1	09/	10/202	BDUCATION EDUCAT				
					2	12/	10/202	3	11,	AX SUI	MMARY	
									lunici	pal +	Educa	tion
	TOTAL MUNI	CIPAL T	AX	3,459.14	3	03/	10/202	4	TOTA	L TAX		8,295.96
М	UNICIPAL STAT	TE PAYME	NT		4	05/	10/202	TOTAL ST	ATE PA	YMENT		
	MUNICIPAL NE	TAX D	UE					TOTAL	NET TA	X DUE		

#### DETACH THE STUBS BELOW AND RETURN WITH YOUR PAYMENT

# TOWN OF READSBORO TAX YEAR 023-2024

$\overline{}$		$\overline{}$
1ST	PAYMENT	DUE `
09/	10/2023	
(	OWNER NAM	Œ
LOCKERY	KEITH A	
	PARCEL II	)
T18X260.	8	
AMOUNT		
DUE		
AMOUNT		0.00
PAID		0.00
Bal		
Due		

# TOWN OF READSBORO TAX YEAR 023-2024

2NI	PAYMENT DUE							
12/	12/10/2023							
	OWNER NAME							
LOCKER	Y KEITH A							
	PARCEL ID							
T18X260	T18X260.8							
AMOUNT								
DUE								
TRUDOMA	0.00							
PAID	0.00							
Bal								
Due								

# TOWN OF READSBORO TAX YEAR023-2024

10/0004		
10/2024		
OWNER N	MA	E
KEITH A		
PARCEL	II	)
.8		
		0.00
		0.00
	KEITH A	PARCEL II

<b>4</b> TH	PAYMENT	DUE `						
05/10/2024								
C	WNER NAM	Œ						
LOCKERY	KEITH A							
	PARCEL I	D						
T18X260.	. 8							
AMOUNT								
DUE								
TRUOMA		0.00						
PAID		0.00						
Bal	·	•						
Due								











## TOWN OF READSBORO

### PO BOX 187

### READSBORO VT 05350 clerk@readsborovt.org (802) 423-5405

Turn over to the new owner if you have sold this property.

 PARCEL ID
 BILL DATE
 TAX YEAR

 T30X370.
 07/18/2023
 2023-2024

TAXES UNPAID AFTER THE DUE DATE ARE DELINQUENT. MAXIMUM INTEREST AS ALLOWED BY LAW WILL BE CHARGED IN ADDITION TO A COLLECTORS FEE OF 8%. YOUR COOPERATION IS GREATLY APPRECIATED.

Description: LAND & DWELLING Location: 944 BRANCH HILL RD

TAX BILL

LOGAN THOMAS
LOGAN LYNN
44 RANDALL ROAD
SHOREHAM NY 11786

 SPAN # 513-161-10223
 SCL CODE: 161

 TOTAL PARCEL ACRES
 21.10

FOR INCOME TAX PURPOSES

ASSESSED V	ALUE	NONHOMESTEAD
REAL	294,400	294,400
TOTAL TAXABLE VALUE	294,400	294,400
GRAND LIST VALUES	2,944.00	2,944.00
MINICIPAL	<b>ガス ひた</b> で	EDUCANTON MAYER

	MUNICIPAL T	AXES						ED	UCATIO	N TAX	ES		$\overline{}$
TAX RATE NAME	TAX RATE	x GRAND	LIST =	TAXES	TAX	RATE	NAME	TAX	RATE	x GR	AND LIS	ST =	TAXES
Municipal Local Agreement	1.0189 0.0103		44.00= 44.00=	2,999.61 30.32	NONH	OMESTE	AD EDU	UCATION	1.4391		x2,944.	00=	4,236.71
								verse side for ee calculation i					
						Payme	nts	TOTAL	EDU	CATIO	N TAX		4,236.71
					1	09/	10/202	EDUCATION EDUCATION					
					2	12/	10/202	23	Į.	'AX S	UMMAR	Y	
								Μι	ınici	pal	+ Edu	cati	on
	TOTAL MUNI	CIPAL T	'AX	3,029.93	3	03/	10/202			AL TA			7,266.64
М	UNICIPAL STAT MUNICIPAL NE				4	05/	10/202	TOTAL STA					

#### DETACH THE STUBS BELOW AND RETURN WITH YOUR PAYMENT

# TOWN OF READSBORO TAX YEAR 023-2024

_	
<b>1ST</b>	PAYMENT DUE
09/2	10/2023
(	OWNER NAME
LOGAN TH	OMAS
:	PARCEL ID
T30X370.	
AMOUNT	
DUE	
TOUOMA	0.00
PAID	0.00
Bal	
Due	

# TOWN OF READSBORO TAX YEAR 023-2024

PAYMENT DUE						
10/2023						
OWNER NAME						
LOGAN THOMAS						
PARCEL ID						
).						
0.00						
)						

# TOWN OF READSBORO TAX YEAR023-2024

3RI	PAYMENT DUE							
03,	03/10/2024							
	OWNER NAME							
LOGAN T	HOMAS							
	PARCEL ID							
T30X37	0.							
AMOUNT								
DUE								
AMOUNT	0.00							
PAID	0.00							
Bal								
Due								

<b>4</b> TH	PAYMENT	DUE '				
05/10/2024						
C	WNER NAM	Æ				
LOGAN TH	OMAS					
	PARCEL 1	D				
T30X370.	,					
AMOUNT						
DUE						
AMOUNT		0.00				
PAID		0.00				
Bal						
Due						









### TOWN OF READSBORO

#### PO BOX 187

#### READSBORO VT 05350 clerk@readsborovt.org (802) 423-5405

Turn over to the new owner if you have sold this property.

 PARCEL ID
 BILL DATE
 TAX YEAR

 T18X501.
 07/18/2023
 2023-2024

TAXES UNPAID AFTER THE DUE DATE ARE DELINQUENT. MAXIMUM INTEREST AS ALLOWED BY LAW WILL BE CHARGED IN ADDITION TO A COLLECTORS FEE OF 8%. YOUR COOPERATION IS GREATLY APPRECIATED.

Description: LAND Location: SMITH DRIVE

TAX BILL

LOHMANN ERIK LOHMANN LISA 209 WILLIAMS ROAD WALLINGFORD CT 06492 
 SPAN # 513-161-11005
 SCL CODE: 161

 TOTAL PARCEL ACRES
 111.30

FOR INCOME TAX PURPOSES

ASSESSED	VALUE	NONHOMESTEAD
REAL	169,000	169,000
EXEMPTION		
LAND USE	148,900	148 <b>,</b> 900
TOTAL TAXABLE VALUE	20,100	20,100
GRAND LIST VALUES	201.00	201.00

( GRAND LIST	VALUES	202.00			201.00	
	MUNICIPAL T	AXES			EDUCATION TAXES	
TAX RATE NAME	TAX RATE	x GRAND LIST =	TAXES	TAX RATE NAME	TAX RATE x GRAND LIST =	TAXES
Municipal	1.0189	x201.00=	204.79			
Local Agreement	0.0103	x201.00=	2.07	NONHOMESTEAD EDUCAT	TION 1.4391 x201.00=	289.26
					se side for education alculation information.	
				Payments	TOTAL EDUCATION TAX	289.26
				1 09/10/2023	EDUCATION STATE PAYMENT	
					EDUCATION NET TAX DUE	
				2 12/10/2023	TAX SUMMARY	
					Municipal + Education	
			206.86	3 03/10/2024	TOTAL TAX	496.12
		ICIPAL TAX	200.00		TOTAL STATE PAYMENT	
M	UNICIPAL STA			4 05/10/2024		
	MUNICIPAL NE	ET TAX DÜE			TOTAL NET TAX DUE	

#### DETACH THE STUBS BELOW AND RETURN WITH YOUR PAYMENT

# TOWN OF READSBORO TAX YEAR 023-2024

1ST	PAYMEN	T	DUE
09/1	10/2023		
(	OWNER N	AΜ	E
LOHMANN	ERIK		
:	PARCEL	II	)
T18X501.			
AMOUNT			
DUE			
TUOMA			0.00
PAID			0.00
Bal			
Due			

# TOWN OF READSBORO TAX YEAR 023-2024

2NE	PAYMENT	DUE		
12/	10/2023			
	OWNER NAM	Æ		
LOHMANI	N ERIK			
	PARCEL I	D		
T18X501.				
AMOUNT				
DUE				
TUNOMA		0.00		
PAID		0.00		
Bal				

# TOWN OF READSBORO TAX YEAR023-2024

PAYMENT DUE					
03/10/2024					
OWNER NAME					
ERIK					
PARCEL ID					
1.					
0.00					
0.00					

# **TOWN OF READSBORO TAX YEAR** 2023-2024

4TH	PAYMENT	DUE `			
05/10/2024					
C	WNER NAM	C.			
LOHMANN	ERIK				
	PARCEL II	)			
T18X501					
AMOUNT					
DUE					
AMOUNT		0.00			
PAID		0.00			
Bal					
Due					





Due





123006213

## TOWN OF READSBORO

#### PO BOX 187

#### READSBORO VT 05350 clerk@readsborovt.org (802) 423-5405

Turn over to the new owner if you have sold this property.

BILL DATE | TAX YEAR PARCEL ID T08X250. 07/18/2023 2023-2024

TAXES UNPAID AFTER THE DUE DATE ARE DELINQUENT. MAXIMUM INTEREST AS ALLOWED BY LAW WILL BE CHARGED IN ADDITION TO A COLLECTORS FEE OF 8%. YOUR COOPERATION IS GREATLY APPRECIATED.

Description: LAND & DWELLING

TAX BILL

Location: 291 ROSS RD

LONG, BETTE A 291 ROSS ROAD READSBORO VT 05350

HOUSESITE TAX INFORMATION SPAN # 513-161-10477 SCL CODE: 161 TOTAL PARCEL ACRES 10.19 HOUSESITE VALUE 146,800 HOUSESITE EDUCATION TAX 1,943.19 HOUSESITE MUNICIPAL TAX 1,510.87 HOUSESITE TOTAL TAX 3,454.06

FOR INCOME TAX PURPOSES

AS	SESSED V	ALUE		HOMESTEA	.D			
REAL		163,100		163,100				
TOTAL TAXABLE V		163,100		163,100				
GRAND LIST VA		1,631.00		1,631.00				
TAX RATE NAME	MUNICIPAL T	PAXES  ** GRAND LIST =	TAXES	TAX RATE NAME		UCATION RATE x	TAXES GRAND LIST =	TAXES
Municipal Local Agreement	1.0189 0.0103	x1,631.00= x1,631.00=	1,661.80 16.80		se side for			2,158.95
				Payments 1 09/10/2023	EDUCATION	L EDUCAT	TION TAX	2,158.95
PENALTY FOR LATE FILED HOMESTEAD DECLARATION.		x2,158.95=	64.77	2 12/10/2023 3 03/10/2024	Mı	unicipa	SUMMARY al + Education	
	CIPAL STA	ICIPAL TAX TE PAYMENT ET TAX DUE	1,808.14	4 05/10/2024	TOTAL STA	TOTAL ATE PAYI	MENT	3,902.32

#### DETACH THE STUBS BELOW AND RETURN WITH YOUR PAYMENT

TOWN OF READSBORO **TAX YEAR** 023-2024

1ST	PAY	MEN'	r D	UE
09/2	L0/2	023		
(	OWNE	R NA	ME	
LONG, BE	TTE	A		
	PARC	EL :	ID	
T08X250.				
AMOUNT				
DUE				
TUNOMA				0.00
PAID				0.00
Bal				
Due				

TOWN OF READSBORO **TAX YEAR** 023-2024

2NE	PAYMENT DUE					
12/	12/10/2023					
	OWNER NAME					
LONG, H	BETTE A					
	PARCEL ID					
T08X250.						
AMOUNT						
DUE						
AMOUNT	0.00					
PAID						
Bal						
Due	)					

TOWN OF READSBORO **TAX YEAR**023-2024

			1 1	DUE		
03,	03/10/2024					
	OWNE	ER N	ΑN	Æ		
LONG, B	ETTE	Α				
	PAR	CEL	I	D		
T08X25	٥.					
AMOUNT						
DUE						
AMOUNT				0.00		
PAID				0.00		
Bal						
Due						

<b>4</b> TH	PAYMENT	DUE				
05,	05/10/2024					
C	WNER NAM	3				
LONG, BE	TTE A					
	PARCEL II	)				
T08X250.	•					
AMOUNT						
DUE						
AMOUNT		0.00				
PAID		0.00				
Bal						
Due						









### TOWN OF READSBORO

## PO BOX 187

#### READSBORO VT 05350 clerk@readsborovt.org (802) 423-5405

Turn over to the new owner if you have sold this property.

 PARCEL ID
 BILL DATE
 TAX YEAR

 T11X550.
 07/18/2023
 2023-2024

TAXES UNPAID AFTER THE DUE DATE ARE DELINQUENT. MAXIMUM INTEREST AS ALLOWED BY LAW WILL BE CHARGED IN ADDITION TO A COLLECTORS FEE OF 8%. YOUR COOPERATION IS GREATLY APPRECIATED.

Description: LAND

Location: BOSLEY HILL RD

TAX BILL

LONGLEY MITCHELL A
40 ROWAYTON WOODS DRIVE
NORWALK CT 06854

 SPAN # 513-161-10466
 SCL CODE: 161

 TOTAL PARCEL ACRES
 10.00

FOR INCOME TAX PURPOSES

Ţ.	ASSESSED V	ALUE				NONHOMESTEAD	
REAL		40,400				40,400	
TOTAL TAXABLE	VALUE	40,400				40,400	
GRAND LIST V	ALUES	404.00				404.00	
	MUNICIPAL T	TAXES			EDUCATIO	N TAXES	$\overline{}$
TAX RATE NAME	TAX RATE	x GRAND LIST =	TAXES	TAX RATE NAME	TAX RATE	x GRAND LIST =	TAXES
Municipal	1.0189	x404.00=	411.64			·	

MUNICIPAL TAXES								ED.	UCATIO	N TA	XES	3		
TAX RATE NAME	TAX RATE	x GRAND	LIST =	TAXES	TAX	RATE	NAME		TAX	RATE	жG	RAN	ID LIST =	TAXES
Municipal Local Agreement	1.0189 0.0103		04.00= 04.00=	411.64 4.16		OMESTE	AD EDU	CATION		1.4391			x404.00=	581.4
								erse side calculat:						
						Payme	nts	T	'OTAI	EDU	CATI	ON	TAX	581.4
					1	09/	10/202			N STA				
					2	12/	10/202	3	Μt				MMARY Education	on.
	TOTAL MUNI	CIPAL T	AX	415.80	3	03/	10/202			TOTA	AL T	ΑX		997.2
MΩ	UNICIPAL STAT	re payme	NT		4	05/	10/202	TOTAL	ST	ATE P	AYME	INT		
	MUNICIPAL NE	ET TAX D	UE					TOT	'AL I	NET T	AX D	UE		

#### DETACH THE STUBS BELOW AND RETURN WITH YOUR PAYMENT

# TOWN OF READSBORO TAX YEAR 023-2024

1ST	PAYMENT DUE							
09/2	09/10/2023							
(	OWNER NAME							
LONGLEY	MITCHELL A							
:	PARCEL ID							
T11X550.								
AMOUNT								
DUE								
TOUOMA	0.00							
PAID	0.00							
Bal								
Due								

# TOWN OF READSBORO TAX YEAR 023-2024

2NE	PAYMENT DUE
12/	10/2023
	OWNER NAME
LONGLE	MITCHELL A
	PARCEL ID
T11X550	).
AMOUNT	
DUE	
TUUOMA	0.00
PAID	
Bal	
Due	

# TOWN OF READSBORO TAX YEAR023-2024

3RI	PAYMENT DUE							
03,	/10/2024							
	OWNER NAME							
LONGLEY	MITCHELL A							
	PARCEL ID							
T11X55	0.							
AMOUNT								
DUE								
AMOUNT	0.00							
PAID	0.00							
Bal								
Due								

<b>4</b> TH	PAYMENT	DUE `
05.	/10/2024	
C	WNER NAM	<u>c</u>
LONGLEY	MITCHELL A	
	PARCEL II	)
T11X550.		
AMOUNT		
DUE		
AMOUNT		0.00
PAID		0.00
Bal		
Due		









## TOWN OF READSBORO

### PO BOX 187

### READSBORO VT 05350 clerk@readsborovt.org (802) 423-5405

Turn over to the new owner if you have sold this property.

 PARCEL ID
 BILL DATE
 TAX YEAR

 07/18/2023
 2023-2024

TAXES UNPAID AFTER THE DUE DATE ARE DELINQUENT. MAXIMUM INTEREST AS ALLOWED BY LAW WILL BE CHARGED IN ADDITION TO A COLLECTORS FEE OF 8%. YOUR COOPERATION IS GREATLY APPRECIATED.

Description: LAND & DWELLING Location: 1464 BOSLEY HILL RD

TAX BILL

LORDITCH ZACHARY D. 1464 BOSLEY HILL ROAD READSBORO VT 05350

MUNICIPAL NET TAX DUE

ASSESSED VALUE

 SPAN # 513-161-10449
 SCL CODE: 161

 TOTAL PARCEL ACRES
 10.50

FOR INCOME TAX PURPOSES

NONHOMESTEAD

REAL		260,300					260,300	)
TOTAL TAXABLE	-	260,300					260,300	
	MUNICIPAL T	AXES				JCATION T	AXES	<del></del>
TAX RATE NAME Municipal	1.0189	x GRAND LIST = x2,603.00=	2,652.17	TAX RATE NAME	TAX	RATE x	GRAND LIST =	TAXES
Local Agreement	0.0103	x2,603.00=		NONHOMESTEAD EDUC	ATION	1.4391	x2,603.00=	3,745.98
					rse side for c calculation i			
				Payments	TOTAL	EDUCAT	ION TAX	3,745.98
				1 09/10/2023	EDUCATION EDUCATI	N STATE :		
				2 12/10/2023			SUMMARY	
			2 670 00	3 03/10/2024	<u>IX0</u>	nicipa. TOTAL !	l + Educatio	on 6,424.96
мт	TOTAL MUNI UNICIPAL STAT		2,678.98		TOTAL STA	ATE PAYM	ENT	•
M	OHICIEAD SIA	E EATHENI		4 05/10/2024				

#### DETACH THE STUBS BELOW AND RETURN WITH YOUR PAYMENT

# TOWN OF READSBORO TAX YEAR 023-2024

1ST	PAYMENT DUE
09/1	10/2023
(	OWNER NAME
LORDITCH	ZACHARY D.
1	PARCEL ID
T14X070.	
AMOUNT	
DUE	
TRUOMA	0.00
PAID	0.00
Bal	
Due	

# TOWN OF READSBORO TAX YEAR 023-2024

2NE	P.	AYMEN	ΙΤ	DUE	_			
12/10/2023								
	OMI	ER N	AΜ	Œ				
LORDITO	СН	ZACHA	RY	D.				
	PA	RCEL	I	D				
T14X070	٠.							
AMOUNT								
DUE								
TRUOMA				0.00				
PAID				0.00				
Bal		•		•				
Due					J			

# TOWN OF READSBORO TAX YEAR023-2024

TOTAL NET TAX DUE

3RI	PAYMENT DUE						
03,	/10/2024						
	OWNER NAME						
LORDITC	H ZACHARY D.						
	PARCEL ID						
T14X07	T14X070.						
AMOUNT							
DUE							
AMOUNT	0.00						
PAID	0.00						
Bal							
Due							

# TOWN OF READSBORO TAX YEAR 2023-2024

4TH	PAYMENT DUE						
05,	/10/2024						
C	WNER NAME						
LORDITCH	ZACHARY D.						
	PARCEL ID						
T14X070.							
AMOUNT							
DUE							
AMOUNT	0.00						
PAID	0.00						
Bal							
Due							









### TOWN OF READSBORO

### PO BOX 187

### READSBORO VT 05350 clerk@readsborovt.org (802) 423-5405

Turn over to the new owner if you have sold this property.

PARCEL ID	BILL DATE	TAX YEAR
T23X630.	07/18/2023	2023-2024

TAXES UNPAID AFTER THE DUE DATE ARE DELINQUENT. MAXIMUM INTEREST AS ALLOWED BY LAW WILL BE CHARGED IN ADDITION TO A COLLECTORS FEE OF 8%. YOUR COOPERATION IS GREATLY APPRECIATED.

Description: LAND Location: KING HILL RD

TAX BILL

LOUSTAUNA LAWRENCE 347 FLAT HILL RD NORWALK CT 06854

TOTAL MUNICIPAL TAX

MUNICIPAL STATE PAYMENT

MUNICIPAL NET TAX DUE

SCL CODE: 161 SPAN # 513-161-10616 22.00 TOTAL PARCEL ACRES

FOR INCOME TAX PURPOSES

EDUCATION NET TAX DUE

TOTAL STATE PAYMENT

TOTAL NET TAX DUE

TOTAL TAX

TAX SUMMARY Municipal + Education

[	ASSESSED VA	LUE				NONHOMESTEAD	
REAL		56,800				56,800	
TOTAL TAXABLE	-	56,800				56,800	
GRAND LIST V		568.00				568.00	
TAX RATE NAME	MUNICIPAL T TAX RATE	AXES x GRAND LIST =	TAXES	TAX RATE NAME	EDUCATIO TAX RATE	N TAXES x GRAND LIST =	TAXES
Municipal Local Agreement	1.0189 0.0103	x568.00= x568.00=	578.74 5.85	NONHOMESTEAD EDUCATION	1.4391	x568.00=	817.41
				See reverse sid tax rate calcula			
						CATION TAX FE PAYMENT	817.41

#### DETACH THE STUBS BELOW AND RETURN WITH YOUR PAYMENT

584.59

#### TOWN OF READSBORO TAX YEAR 023-2024

1ST PAYMENT DUE 09/10/2023 OWNER NAME LOUSTAUNA LAWRENCE PARCEL ID T23X630. TUUOMA

DUE

THUUMA

PAID

Bal

Due

#### TOWN OF READSBORO **TAX YEAR** 023-2024

2ND PAYMENT DUE 12/10/2023 OWNER NAME LOUSTAUNA LAWRENCE PARCEL ID T23X630. AMOUNT DUE THUUMA 0.00 PAID Bal Due

#### TOWN OF READSBORO **TAX YEAR**023-2024

09/10/2023

12/10/2023

03/10/2024

05/10/2024

3RD PAYMENT DUE 03/10/2024 OWNER NAME LOUSTAUNA LAWRENCE PARCEL ID T23X630. AMOUNT DUE AMOUNT 0.00 PAID Bal Due

#### TOWN OF READSBORO **TAX YEAR** 2023-2024

1,402.00

<b>4</b> TH	PAYMENT DUE		
05,	/10/2024		
C	WNER NAME		
LOUSTAUN	A LAWRENCE		
	PARCEL ID		
T23X630.			
AMOUNT			
DUE			
AMOUNT	0.00		
PAID	0.00		
Bal			
Due			



0.00









## TOWN OF READSBORO

#### PO BOX 187

#### READSBORO VT 05350 clerk@readsborovt.org (802) 423-5405

Turn over to the new owner if you have sold this property.

 PARCEL ID
 BILL DATE
 TAX YEAR

 T14X550.
 07/18/2023
 2023-2024

TAXES UNPAID AFTER THE DUE DATE ARE DELINQUENT. MAXIMUM INTEREST AS ALLOWED BY LAW WILL BE CHARGED IN ADDITION TO A COLLECTORS FEE OF 8%. YOUR COOPERATION IS GREATLY APPRECIATED.

Description: LAND & DWELLING Location: 2800 WEST HILL DR

TAX BILL

LOVELL AMY 2800 WEST HILL DRIVE

READSBORO VT 05350

HOUSESITE TAX INFORMATION
SPAN # 513-161-10665 SCL CODE: 161
TOTAL PARCEL ACRES 27.93
HOUSESITE VALUE 280,800
HOUSESITE EDUCATION TAX 3,716.95
HOUSESITE MUNICIPAL TAX 2,889.99
HOUSESITE TOTAL TAX 6,606.94

FOR INCOME TAX PURPOSES

ASSESSED VALUE				HOMESTEA	D	
REAL		332,200		332,200		
TOTAL TAXABLE	VALUE	332,200		332,200		
GRAND LIST		3,322.00		3,322.00		
TAX RATE NAME	MUNICIPAL TA	KES k GRAND LIST =	TAXES	TAX RATE NAME	EDUCATION TAXES  TAX RATE x GRAND LIST =	TAXES
Municipal Local Agreement	1.0189 0.0103	x3,322.00= x3,322.00=	3,384.77 34.22	HOMESTEAD EDUCATIO	N 1.3237 x3,322.00=	4,397.33
					se side for education alculation information.	
				Payments	TOTAL EDUCATION TAX	4,397.33
				1 09/10/2023	EDUCATION STATE PAYMENT EDUCATION NET TAX DUE	
				2 12/10/2023	TAX SUMMARY	_
	TOTAL MUNIC	CIPAL TAX	3,418.99	3 03/10/2024	Municipal + Education TOTAL TAX	7,816.32
м	UNICIPAL STATI	E PAYMENT		4 05/10/2024	TOTAL STATE PAYMENT TOTAL NET TAX DUE	

#### DETACH THE STUBS BELOW AND RETURN WITH YOUR PAYMENT

# TOWN OF READSBORO TAX YEAR 023-2024

$\overline{}$		
1ST	PAYMENT	DUE
09/	10/2023	
	OWNER NAM	Œ
LOVELL	AMY	
	PARCEL II	)
T14X550.		
NUOMA		
DUE		
TUUOMA		0.00
PAID		0.00
Bal		
Due		

# TOWN OF READSBORO TAX YEAR 023-2024

2NE	PAYMENT DUE
12/	10/2023
	OWNER NAME
LOVELL	AMY
	PARCEL ID
T14X550	).
AMOUNT	
DUE	
TRUOMA	0.00
PAID	0.00
Bal	
Due	

# TOWN OF READSBORO TAX YEAR023-2024

3RI	PAYMENT DUE		
03,	/10/2024		
	OWNER NAME		
LOVELL	AMY		
	PARCEL ID		
T14X55	T14X550.		
AMOUNT			
DUE			
AMOUNT	0.00		
PAID	0.00		
Bal			
Due			

<b>4</b> TH	I PAYMENT DUE			
05	05/10/2024			
	WNER NAME			
LOVELL	AMY			
	PARCEL ID			
T14X550	T14X550.			
TRUOMA				
DUE				
AMOUNT	0.00			
PAID	0.00			
Bal				
рат				









## TOWN OF READSBORO

#### PO BOX 187

#### READSBORO VT 05350 clerk@readsborovt.org (802) 423-5405

Turn over to the new owner if you have sold this property.

PARCEL ID BILL DATE TAX YEAR ALPS080.056 07/18/2023 2023-2024

TAXES UNPAID AFTER THE DUE DATE ARE DELINQUENT. MAXIMUM INTEREST AS ALLOWED BY LAW WILL BE CHARGED IN ADDITION TO A COLLECTORS FEE OF 8%. YOUR COOPERATION IS GREATLY APPRECIATED.

Description: LAND & DWELLING

TAX BILL

Location: 925 HEARTWELLVILLE VIEW DR

LOVETERE DANIEL F

925 HARTWELLVILLE VIEW DR A 22

READSBORO VT 05350

SPAN # 513-161-10337 SCL CODE: 161 TOTAL PARCEL ACRES 2.00

FOR INCOME TAX PURPOSES

ASSESSED	VALUE				NONHOMESTEAD	
REAL	175 <b>,</b> 900				175,900	
TOTAL TAXABLE VALUE	175,900				175 000	
TOTAL TAXABLE VALUE	175,900				175,900	
GRAND LIST VALUES	1,759.00				1,759.00	
MUNICIPAL	TAXES			El	DUCATION TAXES	$\overline{}$
TAX RATE NAME TAX RAT	E x GRAND LIST =	TAXES	TAX RATE NAME	ΨΔЗ	CRATE & GRAND LIST =	TAXES

	MINITOTENT III	3 V II O						191	TTO A M T O	37 m332m/		$\overline{}$
<b>,</b>	MUNICIPAL T								DUCATIO			
TAX RATE NAME	TAX RATE	x GRAND	LIST =	TAXES	TAX	RATE	NAME	TAX	RATE	x GRAI	ND LIST =	TAXES
Municipal	1.0189	x1.75	59.00=	1,792.22								
Local Agreement	0.0103		59.00=			OMESTE.	AD EDU	JCATION	1.4391	x ·	1,759.00=	2,531.38
-											,	,
						_						
								erse side for				
						ta	x rate	calculation	informat	ion.		
						Payme	nts	TOTA	L EDUC	CATION	TAX	2,531.38
					1	09/	10/202	EDUCATIO	N STAT	CE PAYI	MENT	
								EDUCAT	ION NE	TAX	DUE	
					_							
					2	12/	10/202	23	11	AX SU	MMARY	
								M	lunici	pal +	Educat	ion
					3	03/:	10/202			L TAX		4,341.72
	TOTAL MUNI	CIPAL T	AX	1,810.34					TOTA	TT TAX		4,341.72
M	UNICIPAL STAT	TE PAYME	NT		4	05/	10/202	TOTAL ST	TATE PA	AYMENT		
					1	05/.	10/202					
•	MUNICIPAL NE	TAX D	UE					TOTAL	NET TA	X DUE		

#### DETACH THE STUBS BELOW AND RETURN WITH YOUR PAYMENT

#### TOWN OF READSBORO **TAX YEAR** 023-2024

1ST	PAYMENT	DUE		
09/1	10/2023			
(	OWNER NAM	Æ		
LOVETERE	DANIEL F			
1	PARCEL I	D		
ALPS080.056				
AMOUNT				
DUE				
AMOUNT		0.00		
PAID		<b>0.00</b>		
Bal				
Due				

# TOWN OF READSBORO

**TAX YEAR** 023-2024

_				
2NE	PAYMENT DUE			
12/	10/2023			
	OWNER NAME			
LOVETER	RE DANIEL F			
	PARCEL ID			
ALPS080	ALPS080.056			
AMOUNT				
DUE				
TRUOMA	0.00			
PAID	0.00			
Bal				
Due				

# TOWN OF READSBORO

**TAX YEAR**023-2024

3RI	PAYMENT DUE
03.	/10/2024
	OWNER NAME
LOVETER	E DANIEL F
	PARCEL ID
ALPS08	0.056
AMOUNT	
DUE	
AMOUNT	0.00
PAID	0.00
Bal	
Due	

<b>4</b> TH	PAYMENT DUE							
05/10/2024								
C	WNER NAME							
LOVETERE	DANIEL F							
	PARCEL ID							
ALPS080.	.056							
AMOUNT								
DUE								
AMOUNT	0.00							
PAID	0.00							
Bal								
Due								







## TOWN OF READSBORO

### PO BOX 187

#### READSBORO VT 05350 clerk@readsborovt.org (802) 423-5405

Turn over to the new owner if you have sold this property.

PARCEL ID BILL DATE TAX YEAR T18X220. 07/18/2023 2023-2024

TAXES UNPAID AFTER THE DUE DATE ARE DELINQUENT. MAXIMUM INTEREST AS ALLOWED BY LAW WILL BE CHARGED IN ADDITION TO A COLLECTORS FEE OF 8%. YOUR COOPERATION IS GREATLY APPRECIATED.

Description: LAND & DWELLING Location: 561 SMITH DRIVE

TAX BILL

LT SMITH, LLC 209 WILLIAMS ROAD WALLINGFORD CT 06492 SPAN # 513-161-10269 SCL CODE: 161 TOTAL PARCEL ACRES 12.03

FOR INCOME TAX PURPOSES

ASSESSED V	VALUE	NONHOMESTEAD
REAL	312,300	312,300
TOTAL TAXABLE VALUE	312,300	312,300
GRAND LIST VALUES	3,123.00	3,123.00
MUNICIPAL	TAXES	EDUCATION TAXES
mau name 1111/m — mau nam	- CD333D T.TCM	#3.000 #3.00

$\succeq$	MUNICIPAL TZ	YES							ED	UCATIO	ידי ואו	AYES			=
TAX RATE NAME	TAX RATE	x GRAND	LIST =	TAXES	TAX	RATE	NAME			RATE			LIST	= TA	XES
Municipal Local Agreement	1.0189 0.0103		23.00= 23.00=	3,182.00 32.17		OMESTE	AD EDI	JCATION		1.4391		x3,	123.00=	4,49	4.31
								verse side e calculat							
						Payme	nts		TOTA	L EDUC	CAT:	ION 1	rax xan	4,494	4.31
					1	09/	10/202			N STA: ION NI					
					2	12/	10/202	23	M				MARY Educai	tion	
	TOTAL MUNI	CIPAL T	AX	3,214.17	3	03/	10/202			TOTA	AL I	ľAX	<u>-aaca</u>	7,708	. 48
M	UNICIPAL STAT MUNICIPAL NE				4	05/	10/202	2.4		ATE PA					

#### DETACH THE STUBS BELOW AND RETURN WITH YOUR PAYMENT

#### TOWN OF READSBORO **TAX YEAR** 023-2024

1ST	PAYMENT	DUE
09/1	10/2023	
(	OWNER NAM	Æ
LT SMITH	, LLC	
1	PARCEL II	)
T18X220.		
AMOUNT		
DUE		
TUONA		0.00
PAID		0.00
Bal		
Due		

#### TOWN OF READSBORO **TAX YEAR** 023-2024

2NE	PAYMENT DUE								
12/	12/10/2023								
	OWNER NAME								
LT SMIT	TH, LLC								
	PARCEL ID								
T18X220	).								
AMOUNT									
DUE									
AMOUNT	0.00								
PAID									
Bal									
Due									

#### TOWN OF READSBORO **TAX YEAR**023-2024

3RI	PAYMENT DUE						
03/10/2024							
	OWNER NAME						
LT SMIT	H, LLC						
	PARCEL ID						
T18X22	0.						
AMOUNT							
DUE							
AMOUNT	0.00						
PAID	0.00						
Bal							
Due							
	<u> </u>						

<b>4</b> TH	PAYMENT DUE						
05/10/2024							
	WNER NAME						
LT SMITH	LT SMITH, LLC						
	PARCEL ID						
T18X220	•						
AMOUNT							
DUE							
AMOUNT	0.00						
PAID	0.00						
Bal							
Due							









### TOWN OF READSBORO

#### PO BOX 187

#### READSBORO VT 05350 clerk@readsborovt.org (802) 423-5405

Turn over to the new owner if you have sold this property.

PARCEL ID BILL DATE TAX YEAR T14X450.04 07/18/2023 2023-2024

TAXES UNPAID AFTER THE DUE DATE ARE DELINQUENT. MAXIMUM INTEREST AS ALLOWED BY LAW WILL BE CHARGED IN ADDITION TO A COLLECTORS FEE OF 8%. YOUR COOPERATION IS GREATLY APPRECIATED.

Description: LAND & DWELLING Location: 1987 WEST HILL DR

TAX BILL

LUCKE DONALD J 12 FOX HILL TERRACE ANSONIA CT 06401

TOTAL MUNICIPAL TAX

MUNICIPAL STATE PAYMENT

MUNICIPAL NET TAX DUE

SPAN # 513-161-10472 SCL CODE: 161 TOTAL PARCEL ACRES 22.00

FOR INCOME TAX PURPOSES

EDUCATION NET TAX DUE

TOTAL STATE PAYMENT

TOTAL NET TAX DUE

TOTAL TAX

TAX SUMMARY Municipal + Education

A	SSESSED VA	LUE					NONHOMESTEAD	
REAL		144,200					144,200	
TOTAL TAXABLE	VALUE	144,200					144,200	
GRAND LIST V	ALUES	1,442.00					1,442.00	
	MUNICIPAL T	AXES			ED	UCATION	TAXES	$\overline{}$
TAX RATE NAME	TAX RATE	x GRAND LIST =	TAXES	TAX RATE NAME	TAX	RATE	x GRAND LIST =	TAXES
Municipal Local Agreement	1.0189 0.0103	x1,442.00= x1,442.00=	1,469.25 14.85	NONHOMESTEAD EDUCA	TION	1.4391	x1,442.00=	2,075.18
					se side for alculation i			
				Payments	_		ATION TAX	2,075.18
				1 09/10/2023	EDUCATIO	N STAT	E PAYMENT	

#### DETACH THE STUBS BELOW AND RETURN WITH YOUR PAYMENT

1,484.10

#### TOWN OF READSBORO **TAX YEAR** 023-2024

$\overline{}$		$\overline{}$						
1ST	PAYMENT	DUE						
09/1	09/10/2023							
	OWNER NAM	E						
LUCKE DONALD J								
	PARCEL II	)						
T14X450.04								
AMOUNT								
DUE								
THUOMA		0.00						
PAID		0.00						
Bal								
Due								

#### TOWN OF READSBORO TAX YEAR 023-2024

2NE	PAYM	ENT	DUE				
12/	10/20	23					
	OWNER	NAM	Œ				
LUCKE I	DONALD	J					
	PARCE	LI	D				
T14X450	T14X450.04						
AMOUNT							
DUE							
TRUOMA			0.00				
PAID			0.00				
Bal							
Due							

#### TOWN OF READSBORO TAX YEAR023-2024

12/10/2023

03/10/2024

05/10/2024

(3RI	PAYMENT DUE						
03/10/2024							
	OWNER NAME						
LUCKE D	ONALD J						
	PARCEL ID						
T14X45	0.04						
AMOUNT							
DUE							
AMOUNT	0.00						
PAID	0.00						
Bal							
Due							

#### TOWN OF READSBORO **TAX YEAR** 2023-2024

3,559.28

<b>4</b> TH	PAY	ME	1T	DUE				
05,	05/10/2024							
C	WNE	R NZ	AMI	E				
LUCKE DO	NALD	J						
	PARC	EL	II	)				
T14X450.	.04							
AMOUNT								
DUE								
AMOUNT				0.00				
PAID				0.00				
Bal								
Due								









# TOWN OF READSBORO

#### PO BOX 187

#### READSBORO VT 05350 clerk@readsborovt.org (802) 423-5405

Turn over to the new owner if you have sold this property.

PARCEL ID BILL DATE TAX YEAR T19X400. 07/18/2023 2023-2024

TAXES UNPAID AFTER THE DUE DATE ARE DELINQUENT. MAXIMUM INTEREST AS ALLOWED BY LAW WILL BE CHARGED IN ADDITION TO A COLLECTORS FEE OF 8%. YOUR COOPERATION IS GREATLY APPRECIATED.

Description: LAND & DWELLING Location: 639 WILEY MOUNTAIN DR

TAX BILL

LUSCIER TAMMY J PO BOX 72

READSBORO VT 05350

HOUSESITE TAX INFORMATION SPAN # 513-161-10475 SCL CODE: 161 TOTAL PARCEL ACRES 13.63 HOUSESITE VALUE 176,500 HOUSESITE EDUCATION TAX 2,336.33 HOUSESITE MUNICIPAL TAX 1,816.54 HOUSESITE TOTAL TAX 4,152.87

FOR INCOME TAX PURPOSES

VALUE		HOMESTEA	ND		`
192,300		192,300			
192,300		192,300			
1,923.00		1,923.00			
	TAXES	TAX RATE NAME			TAXES
•	1,959.31 19.81	HOMESTEAD EDUCATION	DN 1.3	237 x1,923.00=	2,545.48
		Payments	TOTAL E	DUCATION TAX	2,545.48
		1 09/10/2023			
		2 12/10/2023	Muni	TAX SUMMARY cipal + Educati	on
UNICIPAL TAX	1,979.12	3 03/10/2024	T	OTAL TAX	4,524.60
		4 05/10/2024			
	192,300 1,923.00 L TAXES TE x GRAND LIST = 189 x1,923.00=	192,300  1,923.00  1,923.00  L TAXES TE x GRAND LIST = TAXES  189 x1,923.00= 1,959.31 103 x1,923.00= 19.81  GUNICIPAL TAX  STATE PAYMENT  1,979.12	192,300 192,300 192,300 1,923.00 1,923.00 1,923.00 1,923.00  TAXES TE × GRAND LIST = TAXES 189	192,300 192,300 1,923.00 1,923.00 1,923.00  L TAXES TE x GRAND LIST = TAXES 189 x1,923.00= 1,959.31 HOMESTEAD EDUCATION 1.3 x1,923.00= 19.81  See reverse side for eductax rate calculation information in formation in the second content of the	192,300  192,300  1,923.00  1,923.00  1,923.00  1,923.00  1,923.00  1,923.00  1,923.00  1,923.00  1,923.00  1,923.00  1,923.00  1,923.00  1,923.00  1,923.00  1,923.00  1,923.00  1,923.00  1,923.00  1,959.31  HOMESTEAD EDUCATION  1.3237 x1,923.00=  See reverse side for education tax rate calculation information.  Fayments  1 09/10/2023  FAX SUMMARY  MUNICIPAL TAX  1,979.12  3 03/10/2024  TOTAL EDUCATION NET TAX DUE  2 12/10/2023  TAX SUMMARY  MUNICIPAL TAX  TOTAL TAX  TOTAL TAX  TOTAL TAX  TOTAL TAX  TOTAL TAX  TOTAL TAX  TOTAL TAX  TOTAL TAX  TOTAL TAX  TOTAL TAX  TOTAL STATE PAYMENT

#### TOWN OF READSBORO **TAX YEAR** 023-2024

1ST	PAYMENT	DUE
09/1	10/2023	
(	OWNER NAM	Œ
LUSCIER	TAMMY J	
	PARCEL II	)
T19X400.		
AMOUNT		
DUE		
TUNOMA		0.00
PAID		0.00
Bal		
Due		

#### TOWN OF READSBORO **TAX YEAR** 023-2024

				_
2NE	PAYM	ENT	DUE	
12/	10/20	23		
	OWNER	NAM	Œ	
LUSCIE	R TAMMY	J		
	PARCE	LI	D	
T19X400	٥.			
AMOUNT				
DUE				
TUUOMA			0.0	n
PAID			0.0	
Bal				
Due				

#### TOWN OF READSBORO **TAX YEAR**023-2024

3RI	PAYMENT DUE
03.	/10/2024
	OWNER NAME
LUSCIER	TAMMY J
	PARCEL ID
T19X40	0.
AMOUNT	
DUE	
AMOUNT	0.00
PAID	0.00
Bal	
Due	

<b>4</b> TH	PAYMEN'	r due
05.	/10/2024	
C	WNER NA	ME
LUSCIER	TAMMY J	
	PARCEL :	ID
T19X400.		
AMOUNT		
DUE		
AMOUNT		0.00
PAID		0.00
Bal		
Due		,





## TOWN OF READSBORO

### PO BOX 187

#### READSBORO VT 05350 clerk@readsborovt.org (802) 423-5405

Turn over to the new owner if you have sold this property.

PARCEL ID	BILL DATE	TAX YEAR
T06X200.	07/18/2023	2023-2024

TAXES UNPAID AFTER THE DUE DATE ARE DELINQUENT. MAXIMUM INTEREST AS ALLOWED BY LAW WILL BE CHARGED IN ADDITION TO A COLLECTORS FEE OF 8%. YOUR COOPERATION IS GREATLY APPRECIATED.

Description: LAND & DWELLING

TAX BILL

Location: 359 CASE LANE

MACBRIEN RICHARD SEIPP KIM E

4 SPRINGWOOD CIRCLE 4D HYDE PARK NY 12538

 SPAN # 513-161-10478
 SCL CODE: 161

 TOTAL PARCEL ACRES
 1.30

FOR INCOME TAX PURPOSES

ASSESSED VA	LUE	NONHOMESTEAD
REAL	63,800	63,800
TOTAL TAXABLE VALUE	63,800	63,800
GRAND LIST VALUES	638.00	638.00

$\succeq$	MUNICIPAL TA	AXES							EDUCAT	TON	TAXES	3		$\longrightarrow$
TAX RATE NAME	TAX RATE	x GRAND	LIST =	TAXES	TAX	RATE	NAME		AX RAT			ND LIS	ST =	TAXES
Municipal Local Agreement	1.0189 0.0103		38.00= 38.00=	650.04 6.57		OMESTE	AD EDU	CATION	1.43	91		x638.	00=	918.15
								erse side fo calculation						
						Payme	nts	TO	AL ED	UCA'	TION	TAX		918.15
					1	09/	10/202		ON ST					
					2	12/	10/202	3		T/AX	K SU	MMAR	Y	
					2	02/	10/202	4	Muni	cipa	al +	Edu	catio	n
	TOTAL MUNI	CIPAL T	AX	656.61	3	03/	10/202				TAX			1,574.76
M	UNICIPAL STAT				4	05/	10/202							
	MUNICIPAL NE	T TAX D	UE					TOTAL	NET	TAX	DUE			,

#### DETACH THE STUBS BELOW AND RETURN WITH YOUR PAYMENT

# TOWN OF READSBORO TAX YEAR 023-2024

1ST	PAYMENT	DUE
09/1	.0/2023	
C	WNER NAM	Œ
MACBRIEN	RICHARD	
I	PARCEL II	)
T06X200.		
AMOUNT		
DUE		
TRUOMA		0.00
PAID		0.00
Bal		
Due		

# TOWN OF READSBORO TAX YEAR 023-2024

2ND	PAYMENT DUE
12/	10/2023
	OWNER NAME
MACBRIE	EN RICHARD
	PARCEL ID
T06X200	).
AMOUNT	
DUE	
TRUOMA	0.00
PAID	
Bal	
Due	

# TOWN OF READSBORO TAX YEAR023-2024

3RI	PAYMENT DUE
03,	/10/2024
	OWNER NAME
MACBRIE	N RICHARD
	PARCEL ID
T06X20	0.
AMOUNT	
DUE	
AMOUNT	0.00
PAID	0.00
Bal	
Due	

ر









122004414

# TOWN OF READSBORO

#### PO BOX 187

#### READSBORO VT 05350 clerk@readsborovt.org (802) 423-5405

Turn over to the new owner if you have sold this property.

PARCEL ID BILL DATE TAX YEAR T01X880. 07/18/2023 2023-2024

TAXES UNPAID AFTER THE DUE DATE ARE DELINQUENT. MAXIMUM INTEREST AS ALLOWED BY LAW WILL BE CHARGED IN ADDITION TO A COLLECTORS FEE OF 8%. YOUR COOPERATION IS GREATLY APPRECIATED.

Description: LAND & DWELLING Location: 141 WILLIAMS RD

TAX BILL

MACOLINI JOHN P 141 WILLIAMS ROAD READSBORO VT 05350

HOUSESITE TAX INFORMATION SPAN # 513-161-10460 SCL CODE: 161 TOTAL PARCEL ACRES 1.62 HOUSESITE VALUE 83,700 HOUSESITE EDUCATION TAX 1,107.94 HOUSESITE MUNICIPAL TAX 861.42 HOUSESITE TOTAL TAX 1,969.36

FOR INCOME TAX PURPOSES

ASSESSED VALUE				HOMESTEA	D			
REAL		83 <b>,</b> 700		83,700				
TOTAL TAXABLE	VALUE	83,700		83,700				
GRAND LIST	VALUES	837.00		837.00				
TAX RATE NAME	MUNICIPAL TAX TAX RATE x	ES GRAND LIST =	TAXES	TAX RATE NAME	EDU TAX	CATION RATE :	TAXES x GRAND LIST =	TAXES
Municipal Local Agreement	1.0189 0.0103	x837.00= x837.00=	852.80 8.62	HOMESTEAD EDUCATION	DN 1	1.3237	x837.00=	1,107.94
					se side for e alculation in			
				Payments	TOTAL	EDUCA	TION TAX	1,107.94
				1 09/10/2023	EDUCATION EDUCATI		PAYMENT TAX DUE	
				2 12/10/2023	Mu		X SUMMARY al + Educati	on
			861.42	3 03/10/2024		TOTAL		1,969.36
мт	TOTAL MUNIC UNICIPAL STATE		001.42	4 05/10/2024	TOTAL STA	TE PAY	MENT	
	MUNICIPAL NET			4 05/10/2024	TOTAL N	ET TAX	DUE	
	DETA	CH THE STIES BE	TIOW AND	DETILON WITH VO	ID DAVMENT			

#### TOWN OF READSBORO **TAX YEAR** 023-2024

1ST	PAYMENT	DUE
09/1	10/2023	
(	OWNER NAM	Æ
MACOLINI	JOHN P	
1	PARCEL II	)
T01X880.		
AMOUNT		
DUE		
TRUOMA		0.00
PAID		0.00
Bal		
Due		

#### TOWN OF READSBORO **TAX YEAR** 023-2024

$\overline{}$	$\overline{}$			
2NE	PAYMENT DUE			
12/	10/2023			
	OWNER NAME			
MACOLI	NI JOHN P			
	PARCEL ID			
T01X880.				
AMOUNT				
DUE				
AMOUNT	0.00			
PAID	0:00			
Bal				
Due				

#### TOWN OF READSBORO **TAX YEAR**023-2024

3RI	PAYMENT DUE
	/10/2024
	OWNER NAME
MACOLIN	I JOHN P
	PARCEL ID
T01X88	0.
AMOUNT	
DUE	
AMOUNT	0.00
PAID	0.00
Bal	
Due	

<b>4</b> TH	PAYMENT DUE
05,	/10/2024
C	WNER NAME
MACOLINI	JOHN P
	PARCEL ID
T01X880.	,
TRUOMA	
DUE	
AMOUNT	0.00
PAID	0.00
Bal	
Due	









## TOWN OF READSBORO

#### PO BOX 187

#### READSBORO VT 05350 clerk@readsborovt.org (802) 423-5405

Turn over to the new owner if you have sold this property.

BILL DATE | TAX YEAR PARCEL ID ALPS010.017 07/18/2023 2023-2024

TAXES UNPAID AFTER THE DUE DATE ARE DELINQUENT. MAXIMUM INTEREST AS ALLOWED BY LAW WILL BE CHARGED IN ADDITION TO A COLLECTORS FEE OF 8%. YOUR COOPERATION IS GREATLY APPRECIATED.

Description: LAND & DWELLING Location: 388 LEBENSDORF LANE

TAX BILL

MAGNUSSEN JOHN 388 LEBENSDORF LN READSBORO VT 05350

HOUSESITE TAX INFORMATION SPAN # 513-161-10485 SCL CODE: 161 1.00 TOTAL PARCEL ACRES HOUSESITE VALUE 184,300 HOUSESITE EDUCATION TAX 2,439.58 HOUSESITE MUNICIPAL TAX 1,896.82 HOUSESITE TOTAL TAX 4,336.40

FOR INCOME TAX PURPOSES

ASSESSED VALUE				HOMESTEA	ND.		
REAL		184,300		184,300			
TOTAL TAXABLE VA	ALUE	184,300		184,300			
GRAND LIST VAI	LUES	1,843.00		1,843.00			
TAX RATE NAME	MUNICIPAL TAX TAX RATE >	KES GRAND LIST =	TAXES	TAX RATE NAME	EDU TAX 1	CATION TAXES RATE x GRAND LIS	T = TAXES
Municipal Local Agreement	1.0189 0.0103	x1,843.00= x1,843.00=	1,877.84 18.98	HOMESTEAD EDUCATION	DN 1	3237 x1,843.0	0= 2,439.58
				tax rate c	ese side for e calculation in	formation.	
				Payments 1 09/10/2023	EDUCATION	EDUCATION TAX STATE PAYMENT ON NET TAX DUE	2,439.58
				2 12/10/2023	Mu	TAX SUMMARY nicipal + Educ	
MUNI	TOTAL MUNIC	PAYMENT	1,896.82	3 03/10/2024 4 05/10/2024		TOTAL TAX TE PAYMENT ET TAX DUE	4,336.40

#### TOWN OF READSBORO TAX YEAR 023-2024

		$\overline{}$			
1ST	PAYMENT	DUE			
09/	09/10/2023				
(	OWNER NAM	E			
MAGNUSSE	N JOHN				
	PARCEL II	)			
ALPS010.017					
AMOUNT					
DUE					
TUNOMA		0.00			
PAID		0.00			
Bal					
Due					

#### TOWN OF READSBORO **TAX YEAR** 023-2024

2ND PAYMENT DUE 12/10/2023 OWNER NAME MAGNUSSEN JOHN PARCEL ID ALPS010.017 AMOUNT DUE THUUMA 0.00 PAID Bal

#### TOWN OF READSBORO **TAX YEAR**023-2024

PAYMENT DUE				
03/10/2024				
OWNER NAME				
EN JOHN				
PARCEL ID				
ALPS010.017				
0.00				
0.00				

#### TOWN OF READSBORO **TAX YEAR** 2023-2024

<b>4</b> TH	PAYMENT DUE
05,	/10/2024
O	WNER NAME
MAGNUSSE	N JOHN
	PARCEL ID
ALPS010.	.017
AMOUNT	
DUE	
AMOUNT	0.00
PAID	0.00
Bal	
Due	





Due







# TOWN OF READSBORO

#### PO BOX 187

### READSBORO VT 05350 clerk@readsborovt.org (802) 423-5405

Turn over to the new owner if you have sold this property.

PARCEL ID	BILL DATE	TAX YEAR
VTNL810.	07/18/2023	2023-2024

TAXES UNPAID AFTER THE DUE DATE ARE DELINQUENT. MAXIMUM INTEREST AS ALLOWED BY LAW WILL BE CHARGED IN ADDITION TO A COLLECTORS FEE OF 8%. YOUR COOPERATION IS GREATLY APPRECIATED.

SPAN # 513-161-10642

Description: LAND Location: TUNNEL ST

TAX BILL

MAHARANA ENTERPRISES LLC 7130 PELICAN ISLAND DRIVE TAMPA FL 33634 TOTAL PARCEL ACRES

SCL CODE: 161

75.00

FOR INCOME TAX PURPOSES

ASSESSED VALU	2				NONHOMESTEAL	)
	79 <b>,</b> 900				79,90	0
	79,900					
				HOUGA		<del></del>
		TAXES	TAX RATE NAME			TAXES
1.0189 0.0103	x799.00= x799.00=	814.09 8.23	NONHOMESTEAD EDUC	ATION 1.43	391 x799.00=	1,149.84
			Payments	TOTAL EI	DUCATION TAX	1,149.84
			1 09/10/2023			
			2 12/10/2023	Muni	TAX SUMMARY cipal + Educati	on
TOTAL MUNICI	PAL TAX	822.32	3 03/10/2024	TC	TAL TAX	1,972.16
			4 05/10/2024			
	VALUE  VALUES  MUNICIPAL TAXE TAX RATE x 0  1.0189 0.0103	VALUE 79,900  VALUES 799.00  MUNICIPAL TAXES  TAX RATE x GRAND LIST =  1.0189 x799.00=	79,900  VALUE 79,900  VALUES 799.00  MUNICIPAL TAXES TAX RATE x GRAND LIST = TAXES  1.0189 x799.00= 814.09 0.0103 x799.00= 8.23  TOTAL MUNICIPAL TAX 822.32  NICIPAL STATE PAYMENT	79,900  VALUE 799.00  MUNICIPAL TAXES TAX RATE x GRAND LIST = TAXES 1.0189 x799.00= 814.09 0.0103 x799.00= 8.23 NONHOMESTEAD EDUC See reve tax rate  Payments 1 09/10/2023 2 12/10/2023 TOTAL MUNICIPAL TAX 822.32 NICIPAL STATE PAYMENT 822.32	VALUE 79,900  VALUES 799.00  MUNICIPAL TAXES TAX RATE × GRAND LIST = TAXES TAX RATE NAME TAX RAT  1.0189 ×799.00= 814.09 0.0103 ×799.00= 8.23 NONHOMESTEAD EDUCATION 1.43  See reverse side for eductax rate calculation infor  Payments TOTAL EI 1 09/10/2023 EDUCATION SEEDUCATION 2 12/10/2023  TOTAL MUNICIPAL TAX NICIPAL STATE PAYMENT 822.32  NONHOMESTEAD EDUCATION 5.20 EDUCATION 5.	79,900  79,900  79,900  79,900  79,900  79,900  79,900  79,900  79,900  79,900  79,900  79,900  79,900  79,900  79,900  79,900  814.09  1.0189

#### DETACH THE STUBS BELOW AND RETURN WITH YOUR PAYMENT

# TOWN OF READSBORO TAX YEAR 023-2024

1ST	PAYMENT DUE			
09/1	.0/2023			
C	WNER NAME			
MAHARANA	ENTERPRISES LLC			
]	PARCEL ID			
VTNL810.				
AMOUNT				
DUE				
AMOUNT	0.00			
PAID	0.00			
Bal				
Due				

# TOWN OF READSBORO

TAX YEAR 023-2024

2ND	PAYMENT DUE			
12/10/2023				
1	OWNER NAME			
MAHARAN	IA ENTERPRISES LLC			
	PARCEL ID			
VTNL810	).			
AMOUNT				
DUE				
TUOMA	0.00			
PAID	<b>0.00</b>			
Bal				
Due				

# TOWN OF READSBORO TAX YEAR023-2024

3RD PAYMENT DUE

03/10/2024

OWNER NAME

MAHARANA ENTERPRISES LLC

PARCEL ID

VTNL810.

AMOUNT
DUE

AMOUNT
PAID

Bal
Due

<b>4</b> TH	PAYMENT DUE			
05,	05/10/2024			
C	WNER NAME			
MAHARANA	ENTERPRISES LLC			
	PARCEL ID			
VTNL810.	,			
AMOUNT				
DUE				
AMOUNT	0.00			
PAID	0.00			
Bal				
Due				









123009583

## TOWN OF READSBORO

### PO BOX 187

READSBORO VT 05350 clerk@readsborovt.org (802) 423-5405 Turn over to the new owner if you have sold this property.

 PARCEL ID
 BILL DATE
 TAX YEAR

 DH0X00K.
 07/18/2023
 2023-2024

TAXES UNPAID AFTER THE DUE DATE ARE DELINQUENT. MAXIMUM INTEREST AS ALLOWED BY LAW WILL BE CHARGED IN ADDITION TO A COLLECTORS FEE OF 8%. YOUR COOPERATION IS GREATLY APPRECIATED.

Description: LAND

Location: RUE MADELINE

TAX BILL

MAKEN GEORGE 111 7 NORTH ROAD CHATHAM MA 02633 
 SPAN # 513-161-10296
 SCL CODE: 161

 TOTAL PARCEL ACRES
 10.80

FOR INCOME TAX PURPOSES

ASSESSED VA	LUE	NONHOMESTEAD
REAL	41,800	41,800
TOTAL TAXABLE VALUE	41,800	41,800
GRAND LIST VALUES	418.00	418.00
MUNICIPAL T	AXES	EDUCATION TAXES

( GRAND LIST	VALUES				110.0	_
	MUNICIPAL TAX	ES			EDUCATION TAXES	
TAX RATE NAME	TAX RATE x	GRAND LIST =	TAXES	TAX RATE NAME	TAX RATE x GRAND LIST =	TAXES
Municipal	1.0189	x418.00=	425.87			
Local Agreement	0.0103	x418.00=	4.31	NONHOMESTEAD EDUCAT	TION 1.4391 x418.00=	601.54
					e side for education lculation information.	
				Payments	TOTAL EDUCATION TAX	601.54
				1 09/10/2023	EDUCATION STATE PAYMENT	
					EDUCATION NET TAX DUE	
				2 12/10/2023	TAX SUMMARY	
					Municipal + Educati	on
			420 10	3 03/10/2024	TOTAL TAX	1,031.72
_	TOTAL MUNICI		430.18		TOTAL STATE PAYMENT	
N	MUNICIPAL STATE	PAYMENT		4 05/10/2024		
	MUNICIPAL NET	TAX DUE			TOTAL NET TAX DUE	
				1		,

#### DETACH THE STUBS BELOW AND RETURN WITH YOUR PAYMENT

# TOWN OF READSBORO TAX YEAR 023-2024

1ST	PAYMENT	DUE
09/1	10/2023	
(	OWNER NAM	Œ
MAKEN GE	ORGE 111	
:	PARCEL II	<u> </u>
DH0X00K.		
AMOUNT		
DUE		
TUNOMA		0.00
PAID		0.00
Bal		
Due		

# TOWN OF READSBORO TAX YEAR 023-2024

2ND PAYMENT DUE

12/10/2023

OWNER NAME

MAKEN GEORGE 111

PARCEL ID

DH0X00K.

AMOUNT
DUE

AMOUNT
PAID

Bal
Due

# TOWN OF READSBORO TAX YEAR023-2024

3RI	PAYMENT DUE
03,	/10/2024
	OWNER NAME
MAKEN G	EORGE 111
	PARCEL ID
DH0X00	К.
AMOUNT	
DUE	
AMOUNT	0.00
PAID	0.00
Bal	
Due	

<b>4</b> TH	PAYMEN	T DUE
05,	/10/202	4
C	WNER NA	AME
MAKEN GE	ORGE 111	
	PARCEL	ID
DH0X00K.	,	
THUUMA		
DUE		
AMOUNT		0.00
PAID		0.00
Bal	·	
Due		









123002573

# TOWN OF READSBORO

#### PO BOX 187

### READSBORO VT 05350 clerk@readsborovt.org (802) 423-5405

Turn over to the new owner if you have sold this property.

PARCEL ID BILL DATE TAX YEAR T03X120. 07/18/2023 2023-2024

TAXES UNPAID AFTER THE DUE DATE ARE DELINQUENT. MAXIMUM INTEREST AS ALLOWED BY LAW WILL BE CHARGED IN ADDITION TO A COLLECTORS FEE OF 8%. YOUR COOPERATION IS GREATLY APPRECIATED.

Description: LAND & DWELLING Location: 192 VT ROUTE 8

TAX BILL

MALACHUK ERIC MALACHUK MICHELE 192 VT ROUTE 8 READSBORO VT 05350

HOUSESITE TAX INFORMATION SPAN # 513-161-10487 SCL CODE: 161 TOTAL PARCEL ACRES 6.10 HOUSESITE VALUE 232,400 HOUSESITE EDUCATION TAX 3,076.28 HOUSESITE MUNICIPAL TAX 2,391.86 HOUSESITE TOTAL TAX 5,468.14

FOR INCOME TAX PURPOSES

	ASSESSED VA	LUE		HOMESTEA	D			
REAL		237,500		237,500				
TOTAL TAXABLE	VALUE	237,500		237,500				
GRAND LIST	VALUES	2,375.00		2,375.00				
TAX RATE NAME	MUNICIPAL TAX RATE	AXES x GRAND LIST =	TAXES	TAX RATE NAME	EDU TAX 1	CATION RATE 2	TAXES  K GRAND LIST =	TAXES
Municipal Local Agreement	1.0189 0.0103	x2,375.00= x2,375.00=	2,419.87 24.46	HOMESTEAD EDUCATIO	N 1	.3237	x2,375.00=	3,143.79
					se side for e alculation in			
				Payments			TION TAX	3,143.79
				1 09/10/2023	EDUCATION EDUCATION		TAX DUE	
				2 12/10/2023	Mu		X SUMMARY al + Educati	on
	TOTAL MUNI	CIDAL MAY	2,444.33	3 03/10/2024		TOTAL		5,588.12
м	TOTAL MUNI UNICIPAL STAT		2, 111.33	4 05/10/2024	TOTAL STA	TE PAY	MENT	
	MUNICIPAL NE			- 03/10/2024	TOTAL N	ET TAX	DUE	
	DE	TACH THE STIES I	BELOW AND	DETIIDN WITH VO	ID DAVMENT			

#### TOWN OF READSBORO **TAX YEAR** 023-2024

1ST	PAYMENT	DUE
09/1	10/2023	
(	WNER NAM	Æ
MALACHUK	ERIC	
1	PARCEL II	)
T03X120.		
AMOUNT		
DUE		
TUOMA		0.00
PAID		0.00
Bal		
Due		

#### TOWN OF READSBORO **TAX YEAR** 023-2024

2NIC	PAYMENT DUE
ZIIL	FAIRENI DUE
12/	10/2023
	OWNER NAME
MALACHU	JK ERIC
	PARCEL ID
T03X120	).
AMOUNT	
DUE	
TRUOMA	0.00
PAID	0.00
Bal	
Due	

#### TOWN OF READSBORO **TAX YEAR**023-2024

3RI	PAYMENT DUE
03.	/10/2024
	OWNER NAME
MALACHU	K ERIC
	PARCEL ID
T03X12	0.
AMOUNT	
DUE	
AMOUNT	0.00
PAID	0.00
Bal	
Due	

<b>4</b> TH	PAYMENT DUE
05,	/10/2024
C	WNER NAME
MALACHUK	ERIC
	PARCEL ID
T03X120.	,
TRUOMA	
DUE	
AMOUNT	0.00
PAID	0.00
Bal	
Due	









# TOWN OF READSBORO

#### PO BOX 187

#### READSBORO VT 05350 clerk@readsborovt.org (802) 423-5405

Turn over to the new owner if you have sold this property.

BILL DATE | TAX YEAR PARCEL ID T14X450.01 07/18/2023 2023-2024

TAXES UNPAID AFTER THE DUE DATE ARE DELINQUENT. MAXIMUM INTEREST AS ALLOWED BY LAW WILL BE CHARGED IN ADDITION TO A COLLECTORS FEE OF 8%. YOUR COOPERATION IS GREATLY APPRECIATED.

Description: LAND & DWELLING Location: 2301 WEST HILL DR

TAX BILL

MARCHEGIANI ANDREW D 2301 WEST HILL DRIVE READSBORO VT 05350

HOUSESITE TAX INFORMATION SPAN # 513-161-10058 SCL CODE: 161 TOTAL PARCEL ACRES 23.90 HOUSESITE VALUE 257,800 HOUSESITE EDUCATION TAX 3,412.50 HOUSESITE MUNICIPAL TAX 2,653.28 HOUSESITE TOTAL TAX 6,065.78

FOR INCOME TAX PURPOSES

ASSESSED VALUE			HOMESTEA	AD.		
REAL		284,400		284,400		
TOTAL TAXABLE	. VALUE	284,400		284,400		
GRAND LIST	VALUES	2,844.00		2,844.00		
TAX RATE NAME	MUNICIPAL TA TAX RATE	XES x GRAND LIST =	TAXES	TAX RATE NAME	EDUCATION TAXES TAX RATE ** GRAND LIST =	TAXES
Municipal Local Agreement	1.0189 0.0103	x2,844.00= x2,844.00=		HOMESTEAD EDUCATION		3,764.60
				Payments	TOTAL EDUCATION TAX	3,764.60
				1 09/10/2023	EDUCATION STATE PAYMENT EDUCATION NET TAX DUE	
				2 12/10/2023	TAX SUMMARY Municipal + Education	on
M	TOTAL MUNICIPAL STAT	E PAYMENT	2,927.04	3 03/10/2024 4 05/10/2024	TOTAL TAX  TOTAL STATE PAYMENT  TOTAL NET TAX DUE	6,691.64

#### TOWN OF READSBORO **TAX YEAR** 023-2024

$\overline{}$			$\overline{}$			
1ST PAYMENT DUE						
09/10/2023						
OWNER NAME						
MARCHEGI	ANI	ANDREW	D			
	PAR	CEL ID				
T14X450.01						
AMOUNT						
DUE						
AMOUNT 0.00						
PAID			<b>0.</b> 00			
Bal						
Due						

#### TOWN OF READSBORO **TAX YEAR** 023-2024

$\overline{}$						
2NE	2ND PAYMENT DUE					
12/10/2023						
	OWNER NAME					
MARCHEO	GIANI ANDREW D					
PARCEL ID						
T14X450.01						
AMOUNT						
DUE						
TRUOMA	0.00					
PAID	0.00					
Bal						
Due /						

#### TOWN OF READSBORO **TAX YEAR**023-2024

3RI	PAYMENT DUE					
03/10/2024						
OWNER NAME						
MARCHEG	IANI ANDREW D					
	PARCEL ID					
T14X450.01						
AMOUNT						
DUE						
AMOUNT	0.00					
PAID	0.00					
Bal						
Due						

<b>4</b> TH	PA	YME	1T	DUE	: `
05/10/2024					
O	WNE	R N	<b>AME</b>	:	
MARCHEGI	ANI	ANDI	REW	D	
	PAR	CEL	ID	)	
T14X450.01					
TRUOMA					
DUE					
AMOUNT				0	0.0
PAID				٠.	00
Bal					
Due					









## TOWN OF READSBORO

### PO BOX 187

#### READSBORO VT 05350 clerk@readsborovt.org (802) 423-5405

Turn over to the new owner if you have sold this property.

1,908.20

PARCEL ID BILL DATE TAX YEAR VJRV103. 07/18/2023 2023-2024

TAXES UNPAID AFTER THE DUE DATE ARE DELINQUENT. MAXIMUM INTEREST AS ALLOWED BY LAW WILL BE CHARGED IN ADDITION TO A COLLECTORS FEE OF 8%. YOUR COOPERATION IS GREATLY APPRECIATED.

Description: LAND & DWELLING Location: 42 GRINKA FARM DR

TAX BILL

MARCHEGIANI BRADLEY C/O MARCHEGIANI TULLIO PO BOX 161

READSBORO VT 05350

SPAN # 513-161-10499 SCL CODE: 161 TOTAL PARCEL ACRES 0.39 HOUSESITE VALUE 81,100

HOUSESITE TAX INFORMATION

HOUSESITE EDUCATION TAX 1,073.52 HOUSESITE MUNICIPAL TAX 834.68 HOUSESITE TOTAL TAX

FOR INCOME TAX PURPOSES

### TOTAL TAXABLE VALUE ### 81,100 ### 81,10	
GRAND LIST VALUES 811.00 811.00  MUNICIPAL TAXES TAX RATE NAME TAX RATE x GRAND LIST = TAXES TAX RATE NAME TAX RATE x GRAND LIST =  Municipal 1.0189 x811.00= 826.33 HOMESTEAD EDUCATION 1.3237 x811.00=	
MUNICIPAL TAXES TAX RATE NAME TAX RATE x GRAND LIST = TAXES TAX RATE NAME  Municipal  1.0189 x811.00= 826.33 HOMESTEAD EDUCATION 1.3237 x811.00=	
TAX RATE NAME TAX RATE x GRAND LIST = TAXES TAX RATE NAME TAX RATE x GRAND LIST =  Municipal 1.0189 x811.00= 826.33 HOMESTEAD EDUCATION 1.3237 x811.00=	
Municipal 1.0189 x811.00= 826.33 HOMESTEAD EDUCATION 1.3237 x811.00=	
1020	TAXES
· · · · · · · · · · · · · · · · · · ·	1,073.52
See reverse side for education tax rate calculation information.	
Payments TOTAL EDUCATION TAX	1,073.52
1 09/10/2023 EDUCATION STATE PAYMENT EDUCATION NET TAX DUE	
2 12/10/2023 TAX SUMMARY Municipal + Educat	ion
3 03/10/2024 TOTAL TAX	1,908.20
TOTAL MUNICIPAL TAX 834.68	_,,,,,,,,
MUNICIPAL STATE PAIMENT 4 05/10/2024	
MUNICIPAL NET TAX DUE TOTAL NET TAX DUE	

#### TOWN OF READSBORO **TAX YEAR** 023-2024

$\overline{}$						
1ST PAYMENT DUE						
09/10/2023						
(	OWNER NAME					
MARCHEGIANI BRADLEY						
PARCEL ID						
VJRV103.						
AMOUNT						
DUE						
AMOUNT 0.00						
PAID	0.00					
Bal						
Due						

TOWN OF READSBORO **TAX YEAR** 023-2024

2NE	PAYMENT DUE						
12/10/2023							
	OWNER NAME						
MARCHEGIANI BRADLEY							
PARCEL ID							
VJRV103.							
AMOUNT							
DUE							
AMOUNT	0.00						
PAID							
Bal	_						
Due							

TOWN OF READSBORO **TAX YEAR**023-2024

3RI	PAYMENT DUE				
03/10/2024					
OWNER NAME					
MARCHEG	IANI BRADLEY				
	PARCEL ID				
VJRV103.					
AMOUNT					
DUE					
AMOUNT	0.00				
PAID	0.00				
Bal					
Due					

<b>4</b> TH	P	AYME	T	DUE		
05/10/2024						
C	WN:	ER N	AM)	2		
MARCHEGI	ANI	BRAD:	LEY	-		
	PAI	RCEL	II	)		
VJRV103.	VJRV103.					
AMOUNT						
DUE						
AMOUNT				0.00		
PAID				0.00		
Bal						
Due						









## TOWN OF READSBORO

### PO BOX 187

### READSBORO VT 05350 clerk@readsborovt.org (802) 423-5405

Turn over to the new owner if you have sold this property.

PARCEL ID	BILL DATE	TAX YEAR
VJRV103.01	07/18/2023	2023-2024

TAXES UNPAID AFTER THE DUE DATE ARE DELINQUENT. MAXIMUM INTEREST AS ALLOWED BY LAW WILL BE CHARGED IN ADDITION TO A COLLECTORS FEE OF 8%. YOUR COOPERATION IS GREATLY APPRECIATED.

Description: LAND Location: ECCHER LANE

TAX BILL

MARCHEGIANI BRADLEY C/O MARCHEGIANI TULLIO

PO BOX 161

READSBORO VT 05350

SPAN # 513-161-10500 SCL CODE: 161 TOTAL PARCEL ACRES 0.50

FOR INCOME TAX PURPOSES

ASSESSED VA	LUE	NONHOMESTEAD		
REAL	12,000		12,000	
TOTAL TAXABLE VALUE	12,000		12,000	
GRAND LIST VALUES	120.00		120.00	
MUNICIPAL TA	AXES	E	DUCATION TAXES	

MUNICIPAL TAXES									EDUCATI	ON TAX	ES		$\overline{}$
TAX RATE NAME	TAX RATE	x GRAND	LIST =	TAXES	TAX	RATE	NAME	T	AX RATE	x GR	AND LIST	=	TAXES
Municipal Local Agreement	1.0189 0.0103		20.00= 20.00=	122.23 1.24		OMESTE	AD EDU	CATION	1.439	1	x120.00	=	172.69
								erse side fo calculation					
						Payme	nts	TO	AL EDU	CATIO	N TAX		172.69
					1	09/	10/202	3 EDUCAT:	ON STA	TE PA	YMENT		
								EDUC	ATION N	ET TA	X DUE		
					2	12/	10/202	3		TAX S	UMMARY		
									Munic	ipal	+ Educa	ation	
				100 47	3	03/	10/202	4	TOT	AL TA	K		296.16
	TOTAL MUNI			123.47	_			TOTAL S	STATE E	AYMEN	т		
MU	JNICIPAL STAT				4	05/	10/202	4					
	MUNICIPAL NE	ET TAX D	UE					TOTAL	L NET 1	AX DU.	E		

#### DETACH THE STUBS BELOW AND RETURN WITH YOUR PAYMENT

#### TOWN OF READSBORO **TAX YEAR** 023-2024

100	PAYMENT DUE			
151	PAIMENI DUE			
09/	10/2023			
(	OWNER NAME			
MARCHEGIANI BRADLEY				
PARCEL ID				
VJRV103.01				
AMOUNT				
DUE				
AMOUNT	0.00			
PAID	0.00			
Bal				
Due				

#### TOWN OF READSBORO **TAX YEAR** 023-2024

2NE	PAYMENT DUE					
12/	12/10/2023					
	OWNER NAME					
MARCHE	GIANI BRADLEY					
PARCEL ID						
VJRV103.01						
AMOUNT						
DUE						
AMOUNT	0.00					
PAID						
Bal						
Due	/					

#### TOWN OF READSBORO **TAX YEAR**023-2024

3RI	PAYMENT DUE
03,	/10/2024
	OWNER NAME
MARCHEG	IANI BRADLEY
	PARCEL ID
VJRV10	3.01
AMOUNT	
DUE	
AMOUNT	0.00
PAID	0.00
Bal	
Due	

4TH	I P	YME	NT	DUE	`
05	/10	/20	24		
C	INWC	ER N	IAMI	C	
MARCHEGI	ANI	BRAI	DLEY		
	PAF	RCEI	, II	)	
VJRV103	.01				
AMOUNT					
DUE					
AMOUNT				0.	0.0
PAID				0.	00
Bal					
Due					











### TOWN OF READSBORO

## PO BOX 187

#### READSBORO VT 05350 clerk@readsborovt.org (802) 423-5405

Turn over to the new owner if you have sold this property.

PARCEL ID	BILL DATE	TAX YEAR
VMAN161.	07/18/2023	2023-2024

TAXES UNPAID AFTER THE DUE DATE ARE DELINQUENT. MAXIMUM INTEREST AS ALLOWED BY LAW WILL BE CHARGED IN ADDITION TO A COLLECTORS FEE OF 8%. YOUR COOPERATION IS GREATLY APPRECIATED.

Description: LAND & DWELLING & RESTURANT

Location: 7077 MAIN ST

TAX BILL

MARCHEGIANI BRIAN SCOTT , CASEY T. P.O.BOX 132 HALIFAX VT 05358 

 SPAN # 513-161-10265
 SCL CODE: 161

 TOTAL PARCEL ACRES
 0.30

FOR INCOME TAX PURPOSES

		TOTAL TIMEOTIES TITLE TOTAL OBEING	
ASSESSED VALU	JE	NONHOMESTEAD	
REAL	361,800	361,800	
TOTAL TAXABLE VALUE	361,800	361,800	
GRAND LIST VALUES	3,618.00	3,618.00	

$\succeq$	MUNICIPAL T	VEC			_			77.1	OUCATIO	NT MAVEC		
TAX RATE NAME	TAX RATE	x GRAND	LIST =	TAXES	TAX	RATE	NAME		RATE		ND LIST	= TAXES
Municipal Local Agreement	1.0189	x3,61	18.00= 18.00=	3,686.35				JCATION	1.4391		3,618.00	
								verse side for e calculation				
						Payme	nts	TOTA		CATION		5,206.6
					1	09/	10/202		ON STAT			
					2	12/	10/202	:3	11	AX SUI	MMARY	
					3	03/	10/202		unici		Educa	
	TOTAL MUNI	CIPAL T	AX	3,723.62						L TAX		8,930.2
Μ	UNICIPAL STAT	E PAYME	NT		4	05/	10/202	TOTAL SI	ATE P	AYMENT		
	MUNICIPAL NE	TAX D	UE					TOTAL	NET TA	X DUE		

#### DETACH THE STUBS BELOW AND RETURN WITH YOUR PAYMENT

# TOWN OF READSBORO TAX YEAR 023-2024

1ST	PAYMENT DUE				
09/1	10/2023				
(	OWNER NAME				
MARCHEGI	ANI BRIAN				
:	PARCEL ID				
VMAN161.					
AMOUNT					
DUE					
TUNOMA	0.00				
PAID	0.00				
Bal					
Due					

# TOWN OF READSBORO TAX YEAR 023-2024

2NE	PAYMENT DUE					
12/	12/10/2023					
	OWNER NAME					
MARCHEO	GIANI BRIAN					
	PARCEL ID					
VMAN161	1.					
AMOUNT						
DUE						
AMOUNT	0.00					
PAID	0:00					
Bal						
Due						

# TOWN OF READSBORO TAX YEAR023-2024

3RI	PAYMENT DUE
03.	/10/2024
	OWNER NAME
MARCHEG	IANI BRIAN
	PARCEL ID
VMAN16	1.
AMOUNT	
DUE	
AMOUNT	0.00
PAID	0.00
Bal	
Due	
<u></u>	

<b>4</b> TH	PAYMENT	DUE				
05/10/2024						
C	WNER NAM	₫.				
MARCHEGI	ANI BRIAN					
	PARCEL II	)				
VMAN161.						
TRUOMA						
DUE						
TUUOMA		0.00				
PAID		0.00				
Bal						
Due						









## TOWN OF READSBORO

#### PO BOX 187

#### READSBORO VT 05350 clerk@readsborovt.org (802) 423-5405

Turn over to the new owner if you have sold this property.

PARCEL ID	BILL DATE	TAX YEAR
VWHT200.	07/18/2023	2023-2024

TAXES UNPAID AFTER THE DUE DATE ARE DELINQUENT. MAXIMUM INTEREST AS ALLOWED BY LAW WILL BE CHARGED IN ADDITION TO A COLLECTORS FEE OF 8%. YOUR COOPERATION IS GREATLY APPRECIATED.

Description: LAND & DWELLING Location: 7698 VT ROUTE 100

TAX BILL

MARCHEGIANI CARL AND CAROL 7698 VT ROUTE 100

READSBORO VT 05350

HOUSESITE TAX INFORMATION SPAN # 513-161-10492 SCL CODE: 161 8.20 TOTAL PARCEL ACRES HOUSESITE VALUE 116,900 HOUSESITE EDUCATION TAX 1,547.41 HOUSESITE MUNICIPAL TAX 1,203.13 HOUSESITE TOTAL TAX 2,750.54

FOR INCOME TAX PURPOSES

Municipal 1.0189 x1,293.00= 1,317.42 HOMESTEAD EDUCATION 1.3237 x1,293.00= 1,711 Local Agreement 0.0103 x1,293.00= 13.32  See reverse side for education tax rate calculation information.	Z.	SSESSED VA	LUE		HOMESTEA	D			
GRAND LIST VALUES  1,293.00  1,293.00  1,293.00  MUNICIPAL TAXES TAX RATE NAME  TAX RATE x GRAND LIST = TAXES  Municipal Local Agreement  1.0189 x1,293.00= 1,317.42 Local Agreement  1.0189 x1,293.00= 1,317.42 Local Agreement  1.317.42 HOMESTEAD EDUCATION 1.3237 x1,293.00= 1,711  See reverse side for education tax rate calculation information.  Payments 1 09/10/2023 EDUCATION STATE PAYMENT	REAL		129,300		129,300				
MUNICIPAL TAXES TAX RATE NAME  TAX RATE × GRAND LIST = TAXES  Municipal Local Agreement  1.0189	TOTAL TAXABLE	VALUE			-				
TAX RATE NAME         TAX RATE x GRAND LIST = TAXES         TAX RATE NAME         TAX RATE x GRAND LIST = TAXES           Municipal Local Agreement         1.0189 x1,293.00= x1,293.00= 1,317.42 13.32         HOMESTEAD EDUCATION         1.3237 x1,293.00= 1,711           See reverse side for education tax rate calculation information.         TOTAL EDUCATION TAX 1,711         1,711           Payments 1 09/10/2023         EDUCATION STATE PAYMENT         1,711	GRAND LIST V	ALUES	1,293.00		1,293.00				
Local Agreement 0.0103 x1,293.00= 13.32  See reverse side for education tax rate calculation information.  Payments 1 09/10/2023 EDUCATION STATE PAYMENT	TAX RATE NAME			TAXES	TAX RATE NAME				TAXES
Payments  1 09/10/2023 EDUCATION STATE PAYMENT	-		•	•		N	1.3237	x1,293.00=	1,711.54
1 09/10/2023 EDUCATION STATE PAYMENT									
1 03/10/2023									1,711.54
					09/10/2023				
2 12/10/2023 TAX SUMMARY Municipal + Education					2 12/10/2023	M			an an
3 03/10/2024		MOMAT MINIT	CIDAL MAY	1 330 74	3 03/10/2024				3,042.28
MUNICIPAL STATE PAYMENT  1,330.74  4 05/10/2024  TOTAL STATE PAYMENT	MU			1,330.74	4 05/10/2024	TOTAL STA	TE PAY	MENT	
MUNICIPAL NET TAX DUE TOTAL NET TAX DUE	1	MUNICIPAL NE	T TAX DUE		33/10/2021	TOTAL N	ET TAX	DUE	

#### TOWN OF READSBORO **TAX YEAR** 023-2024

$\overline{}$	
1ST_	PAYMENT DUE
09/1	10/2023
(	OWNER NAME
MARCHEGI	ANI CARL AND CAROL
:	PARCEL ID
VWHT200.	
AMOUNT	
DUE	
AMOUNT	0.00
PAID	0.00
Bal	
Due	

# TOWN OF READSBORO

TAX YEAR 023-2024

2NE	PAYMENT DUE
12/	10/2023
	OWNER NAME
MARCHEO	GIANI CARL AND
	PARCEL ID
VWHT200	).
AMOUNT	
DUE	
AMOUNT	0.00
PAID	0.00
Bal	
Due	

#### TOWN OF READSBORO TAX YEAR023-2024

3RD PAYMENT DUE 03/10/2024 OWNER NAME MARCHEGIANI CARL AND CAROL PARCEL ID VWHT200. AMOUNT DUE AMOUNT 0.00 PAID Bal Due

<b>4</b> TH	PAYMENT DUE					
05/10/2024						
C	WNER NAME					
MARCHEGI	ANI CARL AND CAROL					
	PARCEL ID					
VWHT200.						
TRUOMA						
DUE						
TUUOMA	0.00					
PAID	0.00					
Bal						
Due						











## TOWN OF READSBORO

#### PO BOX 187

### READSBORO VT 05350 clerk@readsborovt.org (802) 423-5405

Turn over to the new owner if you have sold this property.

BILL DATE | TAX YEAR PARCEL ID T18X225. 07/18/2023 2023-2024

TAXES UNPAID AFTER THE DUE DATE ARE DELINQUENT. MAXIMUM INTEREST AS ALLOWED BY LAW WILL BE CHARGED IN ADDITION TO A COLLECTORS FEE OF 8%. YOUR COOPERATION IS GREATLY APPRECIATED.

Description: LAND & DWELLING Location: 238 SMITH DRIVE

TAX BILL

MARCHEGIANI DALE 238 SMITH DR

READSBORO VT 05350

HOUSESITE TAX INFORMATION SPAN # 513-161-10493 SCL CODE: 161 12.04 TOTAL PARCEL ACRES HOUSESITE VALUE 204,400 HOUSESITE EDUCATION TAX 2,705.64 HOUSESITE MUNICIPAL TAX 2,103.68 HOUSESITE TOTAL TAX 4,809.32

FOR INCOME TAX PURPOSES

The state of the s	ASSESSED VAL	UE		HOMESTEA	D			
REAL		220,900		220,900				
TOTAL TAXABLE	VALUE	220,900		220,900				
GRAND LIST V	ALUES	2,209.00		2,209.00				
TAX RATE NAME	MUNICIPAL TAX TAX RATE 2	KES GRAND LIST =	TAXES	TAX RATE NAME	EDU TAX 1	CATION RATE x	TAXES GRAND LIST =	TAXES
Municipal Local Agreement	1.0189 0.0103	x2,209.00= x2,209.00=	2,250.72 22.75		N 1	.3237	x2,209.00=	2,924.05
					TOTAL EDUCATION	EDUCA:	on. TION TAX	2,924.05
				2 12/10/2023	Mu		K SUMMARY al + Educati	on
_	TOTAL MUNIC NICIPAL STATE MUNICIPAL NET	PAYMENT	2,273.47	3 03/10/2024 4 05/10/2024	TOTAL STA		MENT	5,197.52

#### TOWN OF READSBORO TAX YEAR 023-2024

1ST	PAYMENT	DUE
09/1	10/2023	
(	OWNER NAM	Œ
MARCHEGI.	ANI DALE	
1	PARCEL II	)
T18X225.		
AMOUNT		
DUE		
TUONA		0.00
PAID		0.00
Bal		
Due		

#### TOWN OF READSBORO **TAX YEAR** 023-2024

2ND PAYMENT DUE 12/10/2023 OWNER NAME MARCHEGIANI DALE PARCEL ID T18X225. AMOUNT DUE TRUOMA 0.00 PAID Bal Due

#### TOWN OF READSBORO **TAX YEAR**023-2024

3RD PAYMENT DUE 03/10/2024 OWNER NAME MARCHEGIANI DALE PARCEL ID T18X225. AMOUNT DUE AMOUNT 0.00 PAID Bal Due

<b>4</b> TH	PAYMEN	T DUE
05.	/10/202	4
C	WNER NA	ME
MARCHEGI	ANI DALE	
	PARCEL	ID
T18X225.		
AMOUNT		
DUE		
AMOUNT		0.00
PAID		0.00
Bal		
Due		,











### TOWN OF READSBORO

### PO BOX 187

#### READSBORO VT 05350 clerk@readsborovt.org (802) 423-5405

Turn over to the new owner if you have sold this property.

PARCEL ID	BILL DATE	TAX YEAR
T37X410.	07/18/2023	2023-2024

TAXES UNPAID AFTER THE DUE DATE ARE DELINQUENT. MAXIMUM INTEREST AS ALLOWED BY LAW WILL BE CHARGED IN ADDITION TO A COLLECTORS FEE OF 8%. YOUR COOPERATION IS GREATLY APPRECIATED.

Description: LAND & CAMP

TAX BILL

Location: 440 JOHNNY CAKE HILL LN

MARCHEGIANI DALE
COLFORD MARK
238 SMITH DRIVE
READSBORO VT 05350

 SPAN # 513-161-10494
 SCL CODE: 161

 TOTAL PARCEL ACRES
 13.60

FOR INCOME TAX PURPOSES

ASSESSED VAI	LUE	NONHOMESTEAD
REAL	57,000	57,000
TOTAL TAXABLE VALUE	57,000	57,000
GRAND LIST VALUES	570.00	570.00

MUNICIPAL TAXES								E	DUCATI	ON TA	XES		
TAX RATE NAME	TAX RATE	x GRAND	LIST =	TAXES	TAX	RATE	NAME	TA	X RATE	жG	RAND	LIST =	TAXES
Municipal	1.0189		70.00=	580.76									
Local Agreement	0.0103	x5	70.00=	5.87	NONHO	OMESTE	AD EDU	CATION	1.439	1	x5	70.00=	820.29
								erse side fo calculation					
						Payme	nts	TOT	AL EDU	CATI	ON TA	AX	820.29
					1	09/	10/202	3 EDUCATI	ON STA	ATE P	AYMEI	NT	
								EDUCA	TION 1	ET T	AX D	UE	
					2	12/	10/202	3		TAX	SUMM	ARY	
									Munic	ipal	+ E	ducati	on
	TOTAL MUNI	CTDAT m	17 V	586.63	3	03/	10/202	4	TOT	AL T	AX		1,406.92
м	UNICIPAL STAT			300.03	1			TOTAL S	TATE I	AYME	NT		
M	MUNICIPAL NE				4	05/	10/202		NET T	ם אבי	IIE.		
	MONICIPAL NE	II IAA D	UE					IOIAL		D	<b>-</b>		

#### DETACH THE STUBS BELOW AND RETURN WITH YOUR PAYMENT

# TOWN OF READSBORO TAX YEAR 023-2024

1ST_	PAYMENT	DUE
09/1	10/2023	
(	OWNER NAM	ΙE
MARCHEGI	ANI DALE	•
	PARCEL II	)
r37x410.		
AMOUNT		
DUE		
TUUOMA		0.00
PAID		0.00
Bal		
Due		

# TOWN OF READSBORO TAX YEAR 023-2024

2NE	PAYMENT DUE
12/	10/2023
	OWNER NAME
MARCHE	GIANI DALE
	PARCEL ID
T37X410	).
AMOUNT	
DUE	
AMOUNT	0.00
PAID	0.00
Bal	
Due	

# TOWN OF READSBORO TAX YEAR023-2024

3RI	PAYMENT DUE
03.	/10/2024
	OWNER NAME
MARCHEG	IANI DALE
	PARCEL ID
T37X41	0.
AMOUNT	
DUE	
AMOUNT	0.00
PAID	0.00
Bal	
Due	

<b>4</b> TH	P	AYME	T	DUE
05,	/10	/202	4	
C	MN.	ER N	AMI	E
MARCHEGI	ANI	DALE		
	PAI	RCEL	II	)
T37X410.	,			
AMOUNT				
DUE				
AMOUNT				0.00
PAID				0.00
Bal		•		•
Due				









## TOWN OF READSBORO

#### PO BOX 187

#### READSBORO VT 05350 clerk@readsborovt.org (802) 423-5405

Turn over to the new owner if you have sold this property.

PARCEL ID	BILL DATE	TAX YEAR
VRVR303.	07/18/2023	2023-2024

TAXES UNPAID AFTER THE DUE DATE ARE DELINQUENT. MAXIMUM INTEREST AS ALLOWED BY LAW WILL BE CHARGED IN ADDITION TO A COLLECTORS FEE OF 8%. YOUR COOPERATION IS GREATLY APPRECIATED.

Description: LAND & DWELLING Location: 177 PHELPS LANE

TAX BILL

MARCHEGIANI DAVID & NORMAJEAN

PO BOX 294

READSBORO VT 05350

SPAN # 513-161-10495 SCL CODE: 161 1.00 TOTAL PARCEL ACRES HOUSESITE VALUE 138,300 HOUSESITE EDUCATION TAX 1,830.68 HOUSESITE MUNICIPAL TAX

HOUSESITE TAX INFORMATION

1,423.36 HOUSESITE TOTAL TAX 3,254.04

FOR INCOME TAX PURPOSES

ASSESSED VALUE				HOMESTEA	D	
REAL		138,300		138,300		
TOTAL TAXABLE	VALUE	138,300		138,300		
GRAND LIST	VALUES	1,383.00		1,383.00		
TAX RATE NAME	MUNICIPAL TA TAX RATE	XES x GRAND LIST =	TAXES	TAX RATE NAME	EDUCATION TAXES TAX RATE x GRAND LIST =	TAXES
Municipal 1.018 Local Agreement 0.010		x1,383.00= x1,383.00=	1,409.12 14.24	See rever	2N 1.3237 x1,383.00=  use side for education realculation information.	1,830.68
				Payments 1 09/10/2023 2 12/10/2023	TOTAL EDUCATION TAX  EDUCATION STATE PAYMENT  EDUCATION NET TAX DUE  TAX SUMMARY  Municipal + Education	1,830.68
м	TOTAL MUNI UNICIPAL STAT MUNICIPAL NE	E PAYMENT	1,423.36	3 03/10/2024 4 05/10/2024	TOTAL TAX TOTAL STATE PAYMENT TOTAL NET TAX DUE	3,254.04

#### DETACH THE STUBS BELOW AND RETURN WITH YOUR PAYMENT

TOWN OF READSBORO TAX YEAR 023-2024

1ST PAYMENT DUE 09/10/2023 OWNER NAME MARCHEGIANI DAVID & PARCEL ID VRVR303. TUUOMA DUE TUUOMA 0.00 PAID Bal

TOWN OF READSBORO

**TAX YEAR** 023-2024

2ND PAYMENT DUE 12/10/2023 OWNER NAME MARCHEGIANI DAVID & PARCEL ID VRVR303. AMOUNT DUE THUUMA 0.00 PAID Bal Due

TOWN OF READSBORO **TAX YEAR**023-2024

3RD PAYMENT DUE 03/10/2024 OWNER NAME MARCHEGIANI DAVID & PARCEL ID VRVR303. AMOUNT DUE AMOUNT 0.00 PAID Bal Due

TOWN OF READSBORO **TAX YEAR** 2023-2024

<b>4</b> TH	PAYM	ENT :	DUE	`
05.	/10/20	24		
C	WNER	NAME		
MARCHEGI	ANI DAV	'ID &		
	PARCE	L ID		
VRVR303.				
AMOUNT				
DUE				
AMOUNT			0.00	
PAID			0.00	
Bal		•		
Due				ر



Due







### TOWN OF READSBORO

### PO BOX 187

### READSBORO VT 05350 clerk@readsborovt.org (802) 423-5405

Turn over to the new owner if you have sold this property.

PARCEL ID	BILL DATE	TAX YEAR
T01X610.	07/18/2023	2023-2024
(		

TAXES UNPAID AFTER THE DUE DATE ARE DELINQUENT. MAXIMUM INTEREST AS ALLOWED BY LAW WILL BE CHARGED IN ADDITION TO A COLLECTORS FEE OF 8%. YOUR COOPERATION IS GREATLY APPRECIATED.

Description: LAND & CAMP Location: 3417 VT ROUTE 100

TAX BILL

SPAN # 513-161-10496 SCL CODE: 161 TOTAL PARCEL ACRES 41.09

MARCHEGIANI DENIS & CARL MARCHEGIANI DALE & LEIGH

P.O.BOX 62

READSBORO VT 05350

FOR INCOME TAX PURPOSES

ASSESSED	VALUE	NONHOMESTEAD
REAL	177,400	177,400
EXEMPTION		
LAND USE	30,100	30,100
TOTAL TAXABLE VALUE	147,300	147,300
GRAND LIST VALUES	1,473.00	1,473.00

GKAND LIST	VALUES	-,									_,	,
	MUNICIPAL T	AXES						E	DUCATIO	N TAXE	S	
TAX RATE NAME	TAX RATE	x GRAND	LIST =	TAXES	TAX	RATE	NAME	TA	K RATE	x GRA	ND LIST =	TAXES
Municipal	1.0189	x1,4	73.00=	1,500.84								
Local Agreement	0.0103	x1,4	73.00=	15.17	NONHO	OMESTE	AD EDUCA	ATION	1.4391	X	1,473.00=	2,119.79
								se side for alculation				
						Payme	nts	TOTA	AL EDUC	CATION	TAX	2,119.79
					1	09/1	0/2023	EDUCATIO				
								EDUCA:	CION NI	ET TAX	DUE	
					2	12/1	.0/2023		11	AX SU	MMARY	
								I.	Munici	pal +	Educat	ion
				1 516 01	3	03/1	0/2024	-	TOT	L TAX		3,635.80
_	TOTAL MUN			1,516.01				TOTAL S	ראידע סי	VMFNT		
1	MUNICIPAL STA	TE PAYME	INT		4	05/1	0/2024					
	MUNICIPAL N	ET TAX D	UE					TOTAL	NET T	AX DUE	1	
					1			1				,

#### DETACH THE STUBS BELOW AND RETURN WITH YOUR PAYMENT

# TOWN OF READSBORO

**TAX YEAR** 023-2024

1ST	PAYMENT DUE
09/1	10/2023
(	OWNER NAME
MARCHEGI	ANI DENIS & CARL
	PARCEL ID
T01X610.	
AMOUNT	
DUE	
TUNOMA	0.00
PAID	0.00
Bal	
Due	)

# TOWN OF READSBORO

**TAX YEAR** 023-2024

2NE	PAYMENT DUE
12/	10/2023
	OWNER NAME
MARCHE	GIANI DENIS & CARL
	PARCEL ID
T01X610	).
AMOUNT	
DUE	
TUUOMA	0.00
PAID	0.00
Bal	
Due	

# TOWN OF READSBORO

**TAX YEAR**023-2024

3RI	PAYMENT DUE
03,	/10/2024
	OWNER NAME
MARCHEG	IANI DENIS & CARL
	PARCEL ID
T01X61	0.
AMOUNT	
DUE	
AMOUNT	0.00
PAID	0.00
Bal	
Due	

<b>4</b> TH	PAYMENT DUE					
05.	05/10/2024					
C	WNER NAME					
MARCHEGI	ANI DENIS & CARL					
	PARCEL ID					
T01X610.						
TRUOMA						
DUE						
TUUOMA	0.00					
PAID	0.00					
Bal						
Due						









## TOWN OF READSBORO

#### PO BOX 187

#### READSBORO VT 05350 clerk@readsborovt.org (802) 423-5405

Turn over to the new owner if you have sold this property.

PARCEL ID BILL DATE TAX YEAR VTNL011. 07/18/2023 2023-2024

TAXES UNPAID AFTER THE DUE DATE ARE DELINQUENT. MAXIMUM INTEREST AS ALLOWED BY LAW WILL BE CHARGED IN ADDITION TO A COLLECTORS FEE OF 8%. YOUR COOPERATION IS GREATLY APPRECIATED.

Description: LAND & DWELLING

TAX BILL

Location: 17 TUNNEL ST

MARCHEGIANI DENIS J MARCHEGIANI DIANE

P.O.BOX 62

READSBORO VT 05350

TOTAL MUNICIPAL TAX

MUNICIPAL STATE PAYMENT

MUNICIPAL NET TAX DUE

HOUSESITE TAX INFORMATION

SPAN # 513-161-10497 SCL CODE: 161

0.27 TOTAL PARCEL ACRES

HOUSESITE VALUE 134,000

HOUSESITE EDUCATION TAX 1,773.76 HOUSESITE MUNICIPAL TAX 1,379.13

HOUSESITE TOTAL TAX 3,152.89

FOR INCOME TAX PURPOSES

					r OR I	NCOME	IAX PURPUSES	
1	ASSESSED VA	LUE		HOMESTEAD	)		NONHOMESTEAD	
REAL		167,300		134,000			33,300	
TOTAL TAXABLE	VALUE	167,300		134,000			33,300	
GRAND LIST V	/ALUES	1,673.00		1,340.00			333.00	
	MUNICIPAL T.	AXES		i	E	UCATIO	N TAXES	$\overline{}$
TAX RATE NAME	TAX RATE	x GRAND LIST =	TAXES	TAX RATE NAME	TAX	RATE	x GRAND LIST =	TAXES
Municipal Local Agreement	1.0189 0.0103	x1,673.00= x1,673.00=		HOMESTEAD EDUCATION NONHOMESTEAD EDUCAT		1.3237 1.4391	x1,340.00= x333.00=	1,773.76 479.22
				See revers tax rate ca	e side for			
				Payments	_		CATION TAX	2,252.98
				1 09/10/2023			T TAX DUE	

#### DETACH THE STUBS BELOW AND RETURN WITH YOUR PAYMENT

1,721.82

TOWN OF READSBORO **TAX YEAR** 023-2024

1ST	PAYMENT DUE
09/1	10/2023
(	OWNER NAME
MARCHEGI.	ANI DENIS J
1	PARCEL ID
VTNL011.	
AMOUNT	
DUE	
AMOUNT	0.00
PAID	0.00
Bal	
Due	J

TOWN OF READSBORO

**TAX YEAR** 023-2024

2ND PAYMENT DUE 12/10/2023 OWNER NAME MARCHEGIANI DENIS J PARCEL ID VTNL011.

AMOUNT	
DUE	
TUUOMA	0.00
PAID	0.00
Bal	

Due

TOWN OF READSBORO **TAX YEAR**023-2024

12/10/2023

03/10/2024

05/10/2024

3RI	PAYMENT DUE	١
03.	/10/2024	
	OWNER NAME	
MARCHEG	JIANI DENIS J	
	PARCEL ID	
VTNL01	1.	
AMOUNT		
DUE		
AMOUNT	0.00	
PAID	0.00	
Bal		
Due		,
	· · · · · · · · · · · · · · · · · · ·	

TOWN OF READSBORO **TAX YEAR** 2023-2024

3,974.80

TAX SUMMARY Municipal + Education

TOTAL TAX

TOTAL STATE PAYMENT

TOTAL NET TAX DUE

( 4TH	PAYMENT DUE
05	/10/2024
C	WNER NAME
MARCHEGI	ANI DENIS J
	PARCEL ID
VTNL011	•
AMOUNT	
DUE	
AMOUNT	0.00
PAID	0.00
Bal	
Dua	









## TOWN OF READSBORO

#### PO BOX 187

#### READSBORO VT 05350 clerk@readsborovt.org (802) 423-5405

Turn over to the new owner if you have sold this property.

PARCEL ID	BILL DATE	TAX YEAR
T01X370.	07/18/2023	2023-2024

TAXES UNPAID AFTER THE DUE DATE ARE DELINQUENT. MAXIMUM INTEREST AS ALLOWED BY LAW WILL BE CHARGED IN ADDITION TO A COLLECTORS FEE OF 8%. YOUR COOPERATION IS GREATLY APPRECIATED.

Description: LAND

Location: VT ROUTE 100

TAX BILL

MARCHEGIANI DENIS J. MARCHEGIANI DIANE P.O.BOX 62

READSBORO VT 05350

SPAN # 513-161-10020 TOTAL PARCEL ACRES

SCL CODE: 161

303.85

FOR INCOME TAX PURPOSES

ASSESSED VA	LUE	NONHOMESTEAD
REAL	241,200	241,200
EXEMPTION		
LAND USE -	_ 186,300	186,300
TOTAL TAXABLE VALUE	54,900	54,900
GRAND LIST VALUES	549.00	549.00

$\succeq$	MUNICIPAL TA	YES							EDI	CATIO	ι πανι	<u>'S</u>		
TAX RATE NAME		x GRAND	LIST =	TAXES	TAX	RATE	NAME			RATE			IST =	TAXES
Municipal Local Agreement	1.0189 0.0103		49.00= 49.00=	559.36 5.65		OMESTE	AD EDU	JCATION		1.4391		x54	9.00=	790.07
								erse side calculati						
						Payme	nts		OTAL	EDUC	ATION	TA	ĸ	790.07
					1	09/	10/202			STAT				
					2	12/	10/202	3		Į Į	AX SU	JMMA	RY	
					2	02/	10/000	4	Mu	nici	pal 4	- Ed	ucati	on
	TOTAL MUNI	CIPAL T	AX	565.01	3	03/	10/202				L TAX			1,355.08
тм	UNICIPAL STAT	E PAYME	NT		4	05/	10/202							
	MUNICIPAL NE	T TAX D	UE					TOT	AL N	ET TA	X DUE	:		

#### DETACH THE STUBS BELOW AND RETURN WITH YOUR PAYMENT

#### TOWN OF READSBORO **TAX YEAR** 023-2024

1ST PAYMENT DUE 09/10/2023 OWNER NAME MARCHEGIANI DENIS J. PARCEL ID T01X370. **T**MOUNT DUE THUUMA 0.00 PAID

# TOWN OF READSBORO

**TAX YEAR** 023-2024

2NE	PAYMENT DUE				
12/10/2023					
	OWNER NAME				
MARCHEGIANI DENIS J.					
	PARCEL ID				
T01X370.					
AMOUNT					
DUE					
AMOUNT	0.00				
PAID					
Bal					
Due					

# TOWN OF READSBORO

**TAX YEAR**023-2024

3RI	PAYMENT DUE
03.	/10/2024
	OWNER NAME
MARCHEG	IANI DENIS J.
	PARCEL ID
T01X37	0.
AMOUNT	
DUE	
AMOUNT	0.00
PAID	0.00
Bal	
Due	

#### TOWN OF READSBORO **TAX YEAR** 2023-2024

4TH	PAYMENT DUE				
05/10/2024					
	WNER NAME				
MARCHEGI	ANI DENIS J.				
	PARCEL ID				
T01X370	,				
AMOUNT					
DUE					
AMOUNT	0.00				
PAID	0.00				
Bal					
Due					



Bal Due







# TOWN OF READSBORO

#### PO BOX 187

#### READSBORO VT 05350 clerk@readsborovt.org (802) 423-5405

Turn over to the new owner if you have sold this property.

PARCEL ID BILL DATE TAX YEAR T14X570. 07/18/2023 2023-2024

TAXES UNPAID AFTER THE DUE DATE ARE DELINQUENT. MAXIMUM INTEREST AS ALLOWED BY LAW WILL BE CHARGED IN ADDITION TO A COLLECTORS FEE OF 8%. YOUR COOPERATION IS GREATLY APPRECIATED.

Description: LAND & DWELLING Location: 2406 WEST HILL DR

TAX BILL

MARECHAL ROBERT PO BOX 1642

WILMINGTON VT 05363

HOUSESITE TAX INFORMATION SPAN # 513-161-10181 SCL CODE: 161 TOTAL PARCEL ACRES 10.49 HOUSESITE VALUE 167,500 HOUSESITE EDUCATION TAX 2,217.20 HOUSESITE MUNICIPAL TAX 1,723.91 HOUSESITE TOTAL TAX 3,941.11

FOR INCOME TAX PURPOSES

ASSESSED VALUE			HOMESTEA	AD.	
	184,200		184,200		
VALUE	184,200		184,200		
VALUES	1,842.00		1,842.00		
				EDUCATION TAXES	TAXES
1.0189	x1,842.00= x1,842.00=		HOMESTEAD EDUCATION	ON 1.3237 x1,842.00=	2,438.26
			Payments	TOTAL EDUCATION TAX	2,438.26
			1 09/10/2023	EDUCATION STATE PAYMENT EDUCATION NET TAX DUE	
			2 12/10/2023	TAX SUMMARY Municipal + Educati	on
UNICIPAL STATI	E PAYMENT	1,895.78	3 03/10/2024 4 05/10/2024	TOTAL TAX TOTAL STATE PAYMENT	4,334.04
	VALUES  MUNICIPAL TA  TAX RATE :  1.0189 0.0103	184,200  VALUE 184,200  VALUES 1,842.00  MUNICIPAL TAXES TAX RATE x GRAND LIST =  1.0189 x1,842.00=	TOTAL MUNICIPAL TAX  TOTAL MUNICIPAL TAX  TOTAL MUNICIPAL TAX  TOTAL MUNICIPAL TAX  1,895.78	184,200  184,200  184,200  184,200  184,200  1,842.00  1,842.00  1,842.00  1,842.00  1,842.00  1,842.00  1,876.81 HOMESTEAD EDUCATION  1,876.81 1,8	184,200  VALUES  1,842.00  MUNICIPAL TAXES  TAX RATE

TOWN OF READSBORO **TAX YEAR** 023-2024

1ST	PAYMENT	DUE
09/1	.0/2023	
0	WNER NAM	E
MARECHAL	ROBERT	
]	PARCEL II	)
T14X570.		
AMOUNT		
DUE		
THUUMA		0.00
PAID		0.00
Bal		
Due		

TOWN OF READSBORO

**TAX YEAR** 023-2024

2NE	PAYMENT DUE
12/	10/2023
	OWNER NAME
MARECHA	AL ROBERT
	PARCEL ID
T14X570	).
AMOUNT	
DUE	
TRUOMA	0.00
PAID	0.00
Bal	
Due	

TOWN OF READSBORO **TAX YEAR**023-2024

(3RI	PAYMENT DUE
03,	/10/2024
	OWNER NAME
MARECHA	L ROBERT
	PARCEL ID
T14X57	0.
AMOUNT	
DUE	
AMOUNT	0.00
PAID	0.00
Bal	
Due	

4TH	PAYMENT	DUE		
05/10/2024				
C	WNER NAM	E		
MARECHAL	ROBERT			
	PARCEL I	D		
T14X570.	,			
AMOUNT				
DUE				
AMOUNT		0.00		
PAID		0.00		
Bal				
Due				











## TOWN OF READSBORO

#### PO BOX 187

#### READSBORO VT 05350 clerk@readsborovt.org (802) 423-5405

Turn over to the new owner if you have sold this property.

PARCEL ID BILL DATE TAX YEAR T16X450. 07/18/2023 2023-2024

TAXES UNPAID AFTER THE DUE DATE ARE DELINQUENT. MAXIMUM INTEREST AS ALLOWED BY LAW WILL BE CHARGED IN ADDITION TO A COLLECTORS FEE OF 8%. YOUR COOPERATION IS GREATLY APPRECIATED.

Description: LAND & DWELLING Location: 478 SHIPPEE HILL RD

TAX BILL

MARKS CAROL 478 SHIPPEE RD READSBORO VT 05350

HOUSESITE TAX INFORMATION SPAN # 513-161-10504 SCL CODE: 161 TOTAL PARCEL ACRES 5.39 HOUSESITE VALUE 202,100 HOUSESITE EDUCATION TAX 2,675.20 HOUSESITE MUNICIPAL TAX 2,080.01 HOUSESITE TOTAL TAX 4,755.21

FOR INCOME TAX PURPOSES

ASSESSED VALUE				HOMEST	<b>PEA</b> D			
REAL		210,600		210,600				
TOTAL TAXABLE VA	LUE	210,600		210,600				
GRAND LIST VAL	JES	2,106.00		2,106.00				
TAX RATE NAME	NICIPAL TA TAX RATE	XES x GRAND LIST =	TAXES	TAX RATE NAMI	E	EDUCATION TAX RATE	TAXES x GRAND LIST =	TAXES
-		x2,106.00= x2,106.00=	2,145.80 21.69	HOMESTEAD EDUCA	ATION	1.3237	x2,106.00=	2,787.71
						for educatio		
				Payments	7	TOTAL EDUCA	TION TAX	2,787.71
				1 09/10/20	323	ATION STATE JCATION NET		
				2 12/10/20	023		X SUMMARY al + Educati	on
Т	OTAL MUNI	CIPAL TAX	2,167.49	3 03/10/20		TOTAL	TAX	4,955.20
	IPAL STAT			4 05/10/20	024	L STATE PAY FAL NET TAX		

#### TOWN OF READSBORO **TAX YEAR** 023-2024

_					
1ST	1ST PAYMENT DUE				
09/10/2023					
(	OWNER NAME				
MARKS CA	ROL				
	PARCEL ID				
T16X450.					
AMOUNT					
DUE					
TUNOMA	0.00				
PAID	0.00				
Bal					
Due					

#### TOWN OF READSBORO **TAX YEAR** 023-2024

2NE	PAYMENT DU	E			
12/	12/10/2023				
	OWNER NAME				
MARKS (	CAROL				
	PARCEL ID				
T16X450.					
AMOUNT					
DUE					
TUUOMA	0	.00			
PAID	O				
Bal					
Due					

#### TOWN OF READSBORO **TAX YEAR**023-2024

	D PAYMENT DUE /10/2024 OWNER NAME
MARKS C	OWNER NAME
MARKS C	
	CAROL
	PARCEL ID
T16X45	0.
AMOUNT	
DUE	
AMOUNT	0.00
PAID	0.00
Bal	
Due	
DUE AMOUNT PAID Bal	0.00

4TH	PAYMENT DUE			
05/10/2024				
C	WNER NAME			
MARKS CA	ROL			
	PARCEL ID			
T16X450.	,			
AMOUNT				
DUE				
AMOUNT	0.00			
PAID	0.00			
Bal				
Due				







## TOWN OF READSBORO

### PO BOX 187

### READSBORO VT 05350 clerk@readsborovt.org (802) 423-5405

Turn over to the new owner if you have sold this property.

PARCEL ID	BILL DATE	TAX YEAR
VSCL205.	07/18/2023	2023-2024

TAXES UNPAID AFTER THE DUE DATE ARE DELINQUENT. MAXIMUM INTEREST AS ALLOWED BY LAW WILL BE CHARGED IN ADDITION TO A COLLECTORS FEE OF 8%. YOUR COOPERATION IS GREATLY APPRECIATED.

Description: LAND & DWELLING

TAX BILL

Location: 97 SCHOOL ST

MARONI KAREN C 1 LARCH ROAD ACTON MA 01720

SPAN # 513-161-10505 SCL CODE: 161 TOTAL PARCEL ACRES 0.08

FOR INCOME TAX PURPOSES

ASSESSED V	/ALUE		NONHOMESTEAD		
REAL	87 <b>,</b> 300		87,300		
	07.200		0.5.000		
TOTAL TAXABLE VALUE	87,300		87,300		
GRAND LIST VALUES	873.00		873.00		
MUNICIPAL	TAXES		EDUCATION TAXES		
יימע סמידי אומאדי יימע סמידי	V CDAND T.TOT -	אסער דאע סאיד אאשר איז אדע א	TAY DATE - CDAND LICT - TAYED		

	MUNICIPAL TA	<b>ਪ</b> ਜ਼ਰ						T01	UCATION	mave	-	$\overline{}$
						D3.00	37334E					
TAX RATE NAME	TAX RATE	X GRAND	LIST =	TAXES	TAX	RATE	NAME	TAX	RATE	X GRA	ND LIST	= TAXES
Municipal	1.0189	x87	73.00=	889.48								
Local Agreement	0.0103	x87	73.00=	8.99	NONH	OMESTE	AD EDU	JCATION	1.4391		x873.00=	1,256.33
								verse side for e calculation :				
						Payme	nts	TOTA	L EDUC	ATION	TAX	1,256.33
					1		10/202	EDUCATIO	N STAT	E PAY	MENT	
					_	037	10/202	.5	ION NE			
					2	12/	10/202	23	11/2	X SU	MMARY	
								M	unicip	al +	Educa	tion
					3	03/	10/202	2.4	TOTAL	L TAX		2,154.80
	TOTAL MUNI	CIPAL T	AX	898.47								=, == : : :
M	UNICIPAL STAT	E PAYME	NT		4	05/	10/202	TOTAL ST	ATE PA	XWENT.	•	
	MUNICIPAL NE	T TAX D	UE					TOTAL	NET TA	X DUE		

#### DETACH THE STUBS BELOW AND RETURN WITH YOUR PAYMENT

#### TOWN OF READSBORO **TAX YEAR** 023-2024

1ST PAYMENT DUE 09/10/2023 OWNER NAME MARONI KAREN C PARCEL ID VSCL205. TUUOMA DUE THUUMA 0.00 PAID Bal Due

# TOWN OF READSBORO

**TAX YEAR** 023-2024

2NE	PAYME	NT DU	E
12/	10/202	3	
	OWNER	NAME	
MARONI	KAREN	С	
	PARCEI	ID	
VSCL205	5.		
AMOUNT			
DUE			
AMOUNT		0	.00
PAID			
Bal			
Due			

# TOWN OF READSBORO

**TAX YEAR**023-2024

3RI	PAYM	ENT	DUE
03,	/10/20	24	
	OWNER	NAN	Æ.
MARONI	KAREN	С	
	PARCE	LI	D
VSCL20	5.		
AMOUNT			
DUE			
AMOUNT			0.00
PAID			0.00
Bal	·		
Due			

4TE	PAYN	ÆNT	DUE
05	/10/2	024	
C	WNER	NAM	C.
MARONI	KAREN	С	
	PARCE	EL II	)
VSCL205	•		
AMOUNT			
DUE			
THUOMA			0.00
PAID			0.00
Bal			
Due			







## TOWN OF READSBORO

### PO BOX 187

### READSBORO VT 05350 clerk@readsborovt.org (802) 423-5405

Turn over to the new owner if you have sold this property.

 PARCEL ID
 BILL DATE
 TAX YEAR

 VTNL066.
 07/18/2023
 2023-2024

TAXES UNPAID AFTER THE DUE DATE ARE DELINQUENT. MAXIMUM INTEREST AS ALLOWED BY LAW WILL BE CHARGED IN ADDITION TO A COLLECTORS FEE OF 8%. YOUR COOPERATION IS GREATLY APPRECIATED.

Description: LAND & DWELLING

TAX BILL

Location: 496 TUNNEL ST

MARONI KAREN 1 LARCH RD ACTON MA 01720 SPAN # 513-161-10805 SCL CODE: 161
TOTAL PARCEL ACRES 0.25

FOR INCOME TAX PURPOSES

	ASSESSE	D VALUE					NONHOMESTEAD	
REAL		100,800					100,800	
TOTAL TAXABLE	VALUE	100,800					100,800	
GRAND LIST	VALUES	1,008.00					1,008.00	,
	MUNICIE	PAL TAXES			El	UCATIO	N TAXES	
TAX RATE NAME	TAX R	RATE x GRAND LIST =	TAXES	TAX RATE NAME	TAX	RATE	x GRAND LIST =	TAXES

$\succeq$	MUNICIPAL TA	AVEC						רוש	UCATIO	<b>፲</b> ሞአሂ፫	c	
TAX RATE NAME	TAX RATE	x GRAND	T.TST =	TAXES	тλΥ	RATE	NAME		RATE		ND LIST	= TAXE
Municipal Local Agreement	1.0189 0.0103	x1,00	08.00=	1,027.05				JCATION	1.4391		1,008.00	
								erse side for calculation i				
						Payme	ents	TOTA		ATION		1,450.
					1	09/	10/202	EDUCATIO EDUCAT				
					2	12/	10/202				MMARY	
					3	03/	10/202				Educa	
	TOTAL MUNI	CIPAL T	AX	1,037.43	5	037	10/202			L TAX		2,488.0
Μ	UNICIPAL STAT				4	05/	10/202					
	MUNICIPAL NE	T TAX D	UE					TOTAL	NET TA	X DUE		

#### DETACH THE STUBS BELOW AND RETURN WITH YOUR PAYMENT

# TOWN OF READSBORO TAX YEAR 023-2024

1ST PAYMENT DUE
09/10/2023

OWNER NAME
MARONI KAREN

PARCEL ID
VINL066.

AMOUNT
DUE
AMOUNT
PAID
Bal

# TOWN OF READSBORO

TAX YEAR 023-2024

2NE	PAYMENT	DUE
12/	10/2023	
	OWNER NAM	E
MARONI	KAREN	
	PARCEL II	D
VTNL06	5.	
AMOUNT		
DUE		
AMOUNT		0.00
PAID		0.00
Bal		
Due		

# TOWN OF READSBORO TAX YEAR023-2024

3RD PAYMENT DUE

03/10/2024

OWNER NAME

MARONI KAREN

PARCEL ID

VINLO66.

AMOUNT
DUE

AMOUNT
PAID

Bal
Due

# **TOWN OF READSBORO TAX YEAR** 2023-2024

<b>4</b> TH	PAY	MENT	DUE	
05	/10/2	024		
C	WNER	NAM	E	
MARONI K	AREN			
	PARCI	EL I	D	
VTNL066				
AMOUNT				
DUE				
AMOUNT			0.0	<u></u>
PAID			0.0	0
Bal				
Due				



Due







## TOWN OF READSBORO

#### PO BOX 187

#### READSBORO VT 05350 clerk@readsborovt.org (802) 423-5405

Turn over to the new owner if you have sold this property.

1,725.96

PARCEL ID BILL DATE TAX YEAR VMAN121. 07/18/2023 2023-2024

TAXES UNPAID AFTER THE DUE DATE ARE DELINQUENT. MAXIMUM INTEREST AS ALLOWED BY LAW WILL BE CHARGED IN ADDITION TO A COLLECTORS FEE OF 8%. YOUR COOPERATION IS GREATLY APPRECIATED.

Description: LAND & DWELLING

TAX BILL

Location: 6951 MAIN ST

MARONI THOMAS MARONI MARGARET BOX 265

READSBORO VT 05350

HOUSESITE TAX INFORMATION

SPAN # 513-161-10508 SCL CODE: 161

0.20 TOTAL PARCEL ACRES HOUSESITE VALUE 167,700

HOUSESITE EDUCATION TAX 2,219.84 HOUSESITE MUNICIPAL TAX

HOUSESITE TOTAL TAX 3,945.80

FOR INCOME TAX PURPOSES HOMESTEAD ASSESSED VALUE REAL 167,700 167,700 167,700 TOTAL TAXABLE VALUE 167,700 1,677.00 1,677.00 GRAND LIST VALUES

	MUNICIPAL T	AXES						EDUC	CATIO	N TAXE	S		$\overline{}$
TAX RATE NAME	TAX RATE	x GRAND	LIST =	TAXES	TAX	RATE	NAME	TAX F	RATE	x GRA	ND L	IST =	TAXES
Municipal Local Agreement	1.0189 0.0103		77.00= 77.00=	1,708.69 17.27		STEAD	EDUCAT	CION 1	.3237	2	k1,677	7.00=	2,219.84
								erse side for ed calculation in					
						Payme	nts	TOTAL	EDUC	ATION	TAX	ζ	2,219.84
					1	09/	10/202	EDUCATION EDUCATION				_	
					2	12/	10/202			AX SU		RY ucati	on
	TOTAL MUNI	CIPAL T	AX	1,725.96	3	03/	10/202	4	TOTA	L TAX			3,945.80
М	UNICIPAL STAT MUNICIPAL NE				4	05/	10/202	TOTAL STATE					

#### DETACH THE STUBS BELOW AND RETURN WITH YOUR PAYMENT

TOWN OF READSBORO **TAX YEAR** 023-2024

<b>1ST</b>	PAYMENT	DUE				
09/10/2023						
(	OWNER NAM	Œ				
MARONI T	HOMAS					
	PARCEL II	)				
VMAN121.						
AMOUNT						
DUE						
TRUOMA		0.00				
PAID		<b>0.00</b>				
Bal						
Due						

TOWN OF READSBORO

**TAX YEAR** 023-2024

2ND	PAYMENT DUE
12/	10/2023
	OWNER NAME
MARONI	THOMAS
	PARCEL ID
VMAN121	1.
AMOUNT	
DUE	
TRUOMA	0.00
PAID	
Bal	
Due	

TOWN OF READSBORO TAX YEAR023-2024

( 3RI	PAYMENT DUE					
03.	03/10/2024					
	OWNER NAME					
MARONI	THOMAS					
	PARCEL ID					
VMAN12	1.					
AMOUNT						
DUE						
AMOUNT	0.00					
PAID	0.00					
Bal						
Due						

<b>4TH</b>	PAYME	NT	DUE					
05/10/2024								
C	WNER N	AMI	Ē.					
MARONI T	HOMAS							
	PARCEL	II	)					
VMAN121.								
AMOUNT								
DUE								
AMOUNT			0.00					
PAID			0.00					
Bal								
Due								







## TOWN OF READSBORO

### PO BOX 187

### READSBORO VT 05350 clerk@readsborovt.org (802) 423-5405

Turn over to the new owner if you have sold this property.

BILL DATE | TAX YEAR PARCEL ID T03X290. 07/18/2023 2023-2024

TAXES UNPAID AFTER THE DUE DATE ARE DELINQUENT. MAXIMUM INTEREST AS ALLOWED BY LAW WILL BE CHARGED IN ADDITION TO A COLLECTORS FEE OF 8%. YOUR COOPERATION IS GREATLY APPRECIATED.

Description: LAND Location: VT ROUTE 8

TAX BILL

MARSLENDER ROBERT A III OLSZEWSKI CHRISTINE M 6530 BRITANNIA PLACE CUMMING GA 30040

SCL CODE: 161 SPAN # 513-161-10510 TOTAL PARCEL ACRES 31.00

FOR INCOME TAX PURPOSES

ASSESSED VA	LUE	NONHOMESTEAD
REAL	65,100	65,100
TOTAL TAXABLE VALUE	65,100	65,100
GRAND LIST VALUES	651.00	651.00
MUNICIPAL T	AXES	EDUCATION TAXES

MUNICIPAL TAXES						EDUCATION TAXES						$\overline{}$		
TAX RATE NAME		x GRAND	LIST =	TAXES	TAX	RATE	NAME	T		RATE			IST =	TAXES
Municipal Local Agreement	1.0189 0.0103		51.00= 51.00=	663.28 6.71		OMESTE	AD EDU	JCATION	1	.4391		x651	.00=	936.85
								rerse side f e calculatio						
						Payme	nts	то	TAL	EDUC	ATION	TAX	<b>C</b>	936.85
					1	09/	10/202				E PAY			
					2	12/	10/202	13		ıψ	AX SU	JMMAI	RY	
					2		/	_	Mu	nici	pal -	- Ed	ucati	on
	TOTAL MUNIC	CIPAL TA	AX	669.99	3	03/	10/202	2.4		TOTA	L TAX	:		1,606.84
MU	NICIPAL STAT	E PAYMEI	NT		4	05/	10/202	TOTAL	STA!	TE PA	YMEN			
	MUNICIPAL NET	TAX DU	JE					TOTA	L NI	ET TA	X DUE			

#### DETACH THE STUBS BELOW AND RETURN WITH YOUR PAYMENT

#### TOWN OF READSBORO TAX YEAR 023-2024

1ST PAYMENT DUE 09/10/2023 OWNER NAME MARSLENDER ROBERT A III PARCEL ID T03X290. TUUOMA DUE THUUMA 0.00 PAID Bal Due

#### TOWN OF READSBORO **TAX YEAR** 023-2024

2ND PAYMENT DUE 12/10/2023 OWNER NAME MARSLENDER ROBERT A III PARCEL ID T03X290. AMOUNT DUE THUUMA 0.00 PAID Bal Due

#### TOWN OF READSBORO **TAX YEAR**023-2024

3RD PAYMENT DUE 03/10/2024 OWNER NAME MARSLENDER ROBERT A III PARCEL ID T03X290. AMOUNT DUE AMOUNT 0.00 PAID Bal Due

05/10/2024								
WNER NAME	C							
R ROBERT A	III							
PARCEL ID								
•	0.00							
	0.00							
	WNER NAME R ROBERT A							











## TOWN OF READSBORO

### PO BOX 187

### READSBORO VT 05350 clerk@readsborovt.org (802) 423-5405

Turn over to the new owner if you have sold this property.

PARCEL ID BILL DATE TAX YEAR VTNL027. 07/18/2023 2023-2024

TAXES UNPAID AFTER THE DUE DATE ARE DELINQUENT. MAXIMUM INTEREST AS ALLOWED BY LAW WILL BE CHARGED IN ADDITION TO A COLLECTORS FEE OF 8%. YOUR COOPERATION IS GREATLY APPRECIATED.

Description: LAND & DWELLING

TAX BILL

Location: 195 TUNNEL ST

MARSTON CHAD E MARSTON KATHRYN A 68 W BERLIN RD BOLTON MA 01740

SPAN # 513-161-10547 SCL CODE: 161 TOTAL PARCEL ACRES 0.32

FOR INCOME TAX PURPOSES

ASSESSED V	ALUE				NONHOMESTEAD	
REAL	78 <b>,</b> 600				78 <b>,</b> 600	
TOTAL TAXABLE VALUE	78,600				70, 600	
TOTAL TAXABLE VALUE	78,600				78,600	
GRAND LIST VALUES	786.00				786.00	
MUNICIPAL	TAXES			EDU	CATION TAXES	$\overline{}$
ГАХ ВАТЕ МАМЕ ТАХ ВАТЕ	x GRAND LIST =	TAXES	TAX RATE NAME	ТΔХ	RATE & GRAND LIST =	TAXES

MUNICIPAL TAXES									ED	JCATIO	N TAX	ES		$\overline{}$
TAX RATE NAME	TAX RATE	x GRAND	LIST =	TAXES	TAX	RATE	NAME		TAX	RATE	x GR	AND LIST	г = та	AXES
Municipal Local Agreement	1.0189 0.0103		36.00= 36.00=	800.85 8.10		OMESTE	AD EDU	JCATION		1.4391		x786.00	0= 1,1	31.13
								erse side calculat:						
						Payme	nts	— т	'OTAI	EDUC	CATIO	N TAX	1,13	31.13
					1	09/	10/202			N STAT				
					2	12/	10/202	3	Μī			UMMARY + Educ		
	TOTAL MUNI	CIPAL T	AX	808.95	3	03/	10/202	4			L TAX		1,94	0.08
м	UNICIPAL STAT	E PAYME	NT		4	05/	10/202	TOTAL	ST	ATE PA	YYMEN	T		
	MUNICIPAL NE	TAX D	JE					1	'AL I	NET TA	X DU	E		

#### DETACH THE STUBS BELOW AND RETURN WITH YOUR PAYMENT

#### TOWN OF READSBORO TAX YEAR 023-2024

1ST PAYMENT DUE 09/10/2023 OWNER NAME MARSTON CHAD E PARCEL ID VTNL027. TUUOMA DUE THUUMA 5.03 PAID Bal Due

# TOWN OF READSBORO

TAX YEAR 023-2024

2NE	PAYMENT DUE								
12/10/2023									
	OWNER NAME								
MARSTON	N CHAD E								
	PARCEL ID								
VTNL027	7.								
AMOUNT									
DUE									
AMOUNT	0.00								
PAID	0.00								
Bal	_								
Due									

#### TOWN OF READSBORO **TAX YEAR**023-2024

3RD PAYMENT DUE 03/10/2024 OWNER NAME MARSTON CHAD E PARCEL ID VTNL027. AMOUNT DUE AMOUNT 0.00

# PAID Bal Due

<b>4</b> TH	PAYMENT	DUE							
05/10/2024									
C	WNER NAM	Æ							
MARSTON	CHAD E								
	PARCEL 1	D							
VTNL027.	VTNL027.								
TRUOMA									
DUE									
TUUOMA		0.00							
PAID		0.00							
Bal									
Due									









# TOWN OF READSBORO

### PO BOX 187

### READSBORO VT 05350 clerk@readsborovt.org (802) 423-5405

Turn over to the new owner if you have sold this property.

PARCEL ID	BILL DATE	TAX YEAR
T03X150.	07/18/2023	2023-2024

TAXES UNPAID AFTER THE DUE DATE ARE DELINQUENT. MAXIMUM INTEREST AS ALLOWED BY LAW WILL BE CHARGED IN ADDITION TO A COLLECTORS FEE OF 8%. YOUR COOPERATION IS GREATLY APPRECIATED.

Description: LAND Location: VT ROUTE 8

TAX BILL

MARX M. OTTO TRUST U/A NANCY T EDDY TRUSTEE

PO BOX 425

WEST CHESTERFIELD NH 03466

SPAN # 513-161-10511 SCL CODE: 161 10.10 TOTAL PARCEL ACRES

FOR INCOME TAX PURPOSES

		1011 11100111 1111 1 0111 0011
ASSESSED VA	LUE	NONHOMESTEAD
REAL	37,600	37,600
TOTAL TAXABLE VALUE	37,600	37,600
GRAND LIST VALUES	376.00	376.00

Municipal 1.0189 x376.00= 383.11 Local Agreement 0.0103 x376.00= 3.87    NonHomeStead Education   1.4391 x376.00= 5.4   See reverse side for education   1.4391 tax rate calculation information.     Payments   TOTAL EDUCATION TAX   54     1 09/10/2023   EDUCATION NET TAX DUE   2 12/10/2023   TAX SUMMARY		MUNICIPAL TAXE	ES	•			EDUC	CATION	TAXES		
Local Agreement 0.0103 x376.00= 3.87 NONHOMESTEAD EDUCATION 1.4391 x376.00= 5.00  See reverse side for education tax rate calculation information.  Payments TOTAL EDUCATION TAX 54  1 09/10/2023 EDUCATION STATE PAYMENT EDUCATION NET TAX DUE  2 12/10/2023 TAX SUMMARY	TAX RATE NAME	TAX RATE x	GRAND LIST =	TAXES	TAX RAT	E NAME	TAX F	RATE x	GRAND	LIST =	TAXES
Payments 1 09/10/2023 EDUCATION TAX 54 EDUCATION STATE PAYMENT EDUCATION NET TAX DUE 2 12/10/2023 TAX SUMMARY	•					read edu	CATION 1	.4391	x	376.00=	541.10
1					,						
1					Pay	nents	TOTAL	EDUCA	TION T	'AX	541.10
2 12/10/2023 <b>TAX SUMMARY</b>							3 EDUCATION	STATE	PAYME	NT	
							EDUCATIO	ON NET	TAX D	UE	
					2 1	2/10/202	3	TAX	SUMN	MARY	
Municipal + Education							Mur	nicipa	al + E	Education	
TOTAL MUNICIPAL TAX 386.98 3 03/10/2024 TOTAL TAX 928		TOTAL MINICI	רסאד שאע	386 98	0	3/10/202	4	TOTAL	TAX		928.08
TOTAL STATE PAYMENT	1			300.30			TOTAL STAT	TE PAYI	MENT		
MUNICIPAL STATE PAIMENT  MUNICIPAL NET TAX DUE  TOTAL NET TAX DUE	•				] ();	0/10/202		ET TAX	DUE		

#### DETACH THE STUBS BELOW AND RETURN WITH YOUR PAYMENT

#### TOWN OF READSBORO **TAX YEAR** 023-2024

1ST	PAYMENT	DUE
09/	10/2023	
(	OWNER NAM	Œ
MARX M.	OTTO TRUST	U/A
	PARCEL II	)
T03X150.		
AMOUNT		
DUE		
TUNOMA		0.00
PAID		<b>0.</b> 00
Bal		
Due		

#### TOWN OF READSBORO **TAX YEAR** 023-2024

2NE	PAYMENT DUE			
12/10/2023				
	OWNER NAME			
MARX M	. OTTO TRUST U/A			
	PARCEL ID			
T03X150	).			
AMOUNT				
DUE				
AMOUNT	0.00			
PAID	0.00			
Bal				
Due				

#### TOWN OF READSBORO **TAX YEAR**023-2024

3 P.I	PAYMENT DUE
	FAIRMI DUE
03,	/10/2024
	OWNER NAME
MARX M.	OTTO TRUST U/A
	PARCEL ID
T03X15	0.
AMOUNT	
DUE	
AMOUNT	0.00
PAID	0.00
Bal	
Due	

<b>4</b> TH	PAYMENT DUE
05,	/10/2024
C	WNER NAME
MARX M.	OTTO TRUST U/A
	PARCEL ID
T03X150.	,
TRUOMA	
DUE	
TUUOMA	0.00
PAID	0.00
Bal	
Due	









# TOWN OF READSBORO

#### PO BOX 187

### READSBORO VT 05350 clerk@readsborovt.org (802) 423-5405

Turn over to the new owner if you have sold this property.

BILL DATE | TAX YEAR PARCEL ID T14X425. 07/18/2023 2023-2024

TAXES UNPAID AFTER THE DUE DATE ARE DELINQUENT. MAXIMUM INTEREST AS ALLOWED BY LAW WILL BE CHARGED IN ADDITION TO A COLLECTORS FEE OF 8%. YOUR COOPERATION IS GREATLY APPRECIATED.

Description: LAND & DWELLING Location: 2912 WEST HILL DR

TAX BILL

MASSENGILL ELINOR A DUBE RACHAEL L 2912 WEST HILL DRIVE READSBORO VT 05350

HOUSESITE TAX INFORMATION SPAN # 513-161-10575 SCL CODE: 161 TOTAL PARCEL ACRES 29.77 HOUSESITE VALUE 262,800 HOUSESITE EDUCATION TAX 3,478.68 HOUSESITE MUNICIPAL TAX 2,704.74 HOUSESITE TOTAL TAX 6,183.42

FOR INCOME TAX PURPOSES

	ASSESSED VAI	.UE		HOMESTEA	<i>T</i> D
REAL		306,500		306,500	
TOTAL TAXABLE	E VALUE	306,500		306,500	
GRAND LIST	VALUES	3,065.00		3,065.00	
TAX RATE NAME	MUNICIPAL TA TAX RATE	XES k GRAND LIST =	TAXES	TAX RATE NAME	EDUCATION TAXES  TAX RATE * GRAND LIST = TAXES
Municipal Local Agreement	1.0189	x3,065.00= x3,065.00=		HOMESTEAD EDUCATION	
				Payments 1 09/10/2023	TOTAL EDUCATION TAX 4,057.14 EDUCATION STATE PAYMENT EDUCATION NET TAX DUE
				2 12/10/2023 3 03/10/2024	TAX SUMMARY  Municipal + Education
ı	TOTAL MUNIC MUNICIPAL STATI MUNICIPAL NET	E PAYMENT	3,154.50	4 05/10/2024	TOTAL TAX 7,211.64  TOTAL STATE PAYMENT  TOTAL NET TAX DUE

#### TOWN OF READSBORO **TAX YEAR** 023-2024

$\overline{}$	
1ST	PAYMENT DUE
09/1	10/2023
	OWNER NAME
MASSENGI	LL ELINOR A
	PARCEL ID
T14X425.	
AMOUNT	
DUE	
TUNOMA	0.00
PAID	0.00
Bal	
Due	

#### TOWN OF READSBORO **TAX YEAR** 023-2024

2NE	PAYMENT	DUE			
12/	10/2023				
OWNER NAME					
MASSEN	GILL ELINOR	A			
	PARCEL I	D			
T14X425	5.				
AMOUNT					
DUE					
TRUOMA		0.00			
PAID					
Bal					
Due					

#### TOWN OF READSBORO **TAX YEAR**023-2024

	PAYMENT DUE
03,	/10/2024
	OWNER NAME
MASSENG	ILL ELINOR A
	PARCEL ID
T14X42	5.
AMOUNT	
DUE	
AMOUNT	0.00
PAID	0.00
Bal	
Due	

<b>4</b> TH	PAYMENT DUE			
05,	05/10/2024			
OWNER NAME				
MASSENGI	LL ELINOR A			
	PARCEL ID			
T14X425.	,			
AMOUNT				
DUE				
AMOUNT	0.00			
PAID	0.00			
Bal				
Due	_			











# TOWN OF READSBORO

#### PO BOX 187

### READSBORO VT 05350 clerk@readsborovt.org (802) 423-5405

Turn over to the new owner if you have sold this property.

BILL DATE | TAX YEAR PARCEL ID T14X590. 07/18/2023 2023-2024

TAXES UNPAID AFTER THE DUE DATE ARE DELINQUENT. MAXIMUM INTEREST AS ALLOWED BY LAW WILL BE CHARGED IN ADDITION TO A COLLECTORS FEE OF 8%. YOUR COOPERATION IS GREATLY APPRECIATED.

Description: LAND & DWELLING

TAX BILL

Location: 129 TURNER RD

MATTE ROBERT M, JR, PECK MELANIE M. 129 TURNER ROAD READSBORO VT 05350

HOUSESITE TAX INFORMATION

SPAN # 513-161-10262 SCL CODE: 161

TOTAL PARCEL ACRES 10.50 HOUSESITE VALUE 183,500

HOUSESITE EDUCATION TAX 2,428.99 HOUSESITE MUNICIPAL TAX 1,888.58

HOUSESITE TOTAL TAX 4,317.57

		FOR INCOME TAX PURPOSES	;
ASSESSED	VALUE	HOMESTEAD	
REAL	198,100	198,100	
EXEMPTION			
VETERANS	40,000	40,000	
TOTAL TAXABLE VALUE	158,100	158,100	
GRAND LIST VALUES	1,581.00	1,581.00	

MUNICIPAL TAXES								ED	UCATIO	1 TAXE:	3	$\overline{}$
TAX RATE NAME	TAX RATE	x GRAND	LIST =	TAXES	TAX	RATE	NAME		RATE		ND LIST =	TAXES
Municipal Local Agreement	1.0189 0.0103		81.00= 81.00=	1,610.87 16.28		STEAD	EDUCAT	CION	1.3237	х	1,581.00=	2,092.77
								erse side for calculation i				
						Payme	nts	TOTA	L EDUC	ATION	TAX	2,092.77
					1		10/202	EDUCATION EDUCAT				
					2	12/	10/202	:3	411	AX SU	MMARY	
								M	unicij	pal +	Educati	on
	MOMBIT MINIT	CIDAL III	3 V	1,627.15	3	03/	10/202	4	TOTA	L TAX		3,719.92
	TOTAL MUNI UNICIPAL STAT			1,027.13	1			TOTAL ST	ATE PA	YMENT		
	MUNICIPAL NE				4	05/	10/202	TOTAL 1	NET TA	X DUE		

#### DETACH THE STUBS BELOW AND RETURN WITH YOUR PAYMENT

#### TOWN OF READSBORO **TAX YEAR** 023-2024

1s	T PAYMENT DUE						
09.	/10/2023						
OWNER NAME							
MATTE	ROBERT M, JR,						
PARCEL ID							
T14X590	).						
AMOUN	(T						
DUE							
AMOUN'	0.00						
PAID	0.00						
Bal							
Due							

#### TOWN OF READSBORO **TAX YEAR** 023-2024

2NI	PAYMENT	DUE
12/	10/2023	
	OWNER NAM	Æ
MATTE	ROBERT M,	JR,
	PARCEL I	D
T14X590	).	
AMOUNT		
DUE		
TUNOMA		0.00
PAID		
Bal		
Due		

#### TOWN OF READSBORO **TAX YEAR**023-2024

( 3RI	PAYMEN'	r due
03.	/10/2024	
	OWNER NA	AME
MATTE	ROBERT M,	JR,
	PARCEL	ID
T14X59	0.	
AMOUNT		
DUE		
AMOUNT		0.00
PAID		0.00
Bal		
Due		

<b>4</b> TH	PAYMEN	T DUE				
05/10/2024						
C	WNER N	AME				
MATTE R	OBERT M,	JR,				
	PARCEL	ID				
T14X590						
TRUOMA						
DUE						
TRUOMA		0.00				
PAID		0.00				
Bal						
Due						











# TOWN OF READSBORO

#### PO BOX 187

#### READSBORO VT 05350 clerk@readsborovt.org (802) 423-5405

Turn over to the new owner if you have sold this property.

2,938.76

PARCEL ID BILL DATE TAX YEAR VTNL063. 07/18/2023 2023-2024

TAXES UNPAID AFTER THE DUE DATE ARE DELINQUENT. MAXIMUM INTEREST AS ALLOWED BY LAW WILL BE CHARGED IN ADDITION TO A COLLECTORS FEE OF 8%. YOUR COOPERATION IS GREATLY APPRECIATED.

Description: LAND & DWELLING

TAX BILL

Location: 455 TUNNEL ST

MAUROYENIS PETER FLORENCE CINDY 455 TUNNEL STREET READSBORO VT 05350

HOUSESITE TAX INFORMATION SPAN # 513-161-10602 SCL CODE: 161

0.75 TOTAL PARCEL ACRES HOUSESITE VALUE 124,900

HOUSESITE EDUCATION TAX 1,653.30 HOUSESITE MUNICIPAL TAX 1,285.46 HOUSESITE TOTAL TAX

FOR INCOME TAX PURPOSES

A	LUE		HOMESTE	AD		
REAL		124,900		124,900		
TOTAL TAXABLE	VALUE	124,900		124,900		
GRAND LIST V	ALUES	1,249.00		1,249.00		
	MUNICIPAL T				EDUCATION TAXES	
TAX RATE NAME	TAX RATE	x GRAND LIST =	TAXES	TAX RATE NAME	TAX RATE x GRAND LIST =	TAXES
-	1.0189 0.0103	x1,249.00= x1,249.00=	1,272.60 12.86	HOMESTEAD EDUCATI	ON 1.3237 x1,249.00=	1,653.30
					rse side for education calculation information.	
				Payments	TOTAL EDUCATION TAX	1,653.30
				1 09/10/2023	EDUCATION STATE PAYMENT EDUCATION NET TAX DUE	
				2 12/10/2023	TAX SUMMARY Municipal + Education	n
	TOTAL MUN	CIPAL TAX	1,285.46	3 03/10/2024	TOTAL TAX	2,938.76
_	NICIPAL STA MUNICIPAL NE			4 05/10/2024	TOTAL STATE PAYMENT TOTAL NET TAX DUE	

#### DETACH THE STUBS BELOW AND RETURN WITH YOUR PAYMENT

#### TOWN OF READSBORO TAX YEAR 023-2024

1ST PAYMENT DUE 09/10/2023 OWNER NAME MAUROYENIS PETER PARCEL ID VTNL063. TUUOMA DUE TUUOMA 0.00 PAID

# TOWN OF READSBORO

TAX YEAR 023-2024

2NE	PAY	MENT	DUE
12/	10/2	023	
	OWNE	R NAM	Œ
MAUROYI	ENIS P	ETER	
	PARC	EL I	D
VTNL063	3.		
AMOUNT			
DUE			
AMOUNT			0.00
PAID			0.00
Bal			•
Due			
		•	

# TOWN OF READSBORO

**TAX YEAB**023-2024

3RI	PAYMENT DUE
03,	/10/2024
	OWNER NAME
MAUROYE	NIS PETER
	PARCEL ID
VTNL06	3.
AMOUNT	
DUE	
AMOUNT	0.00
PAID	0.00
Bal	
Due	

#### TOWN OF READSBORO **TAX YEAR** 2023-2024

4TH PAYMENT DUE 05/10/2024 OWNER NAME MAUROYENIS PETER PARCEL ID VTNL063. AMOUNT DUE AMOUNT 0.00 PAID Bal Due



Bal

Due







# TOWN OF READSBORO

### PO BOX 187

### READSBORO VT 05350 clerk@readsborovt.org (802) 423-5405

Turn over to the new owner if you have sold this property.

 PARCEL ID
 BILL DATE
 TAX YEAR

 DH0X00D.
 07/18/2023
 2023-2024

TAXES UNPAID AFTER THE DUE DATE ARE DELINQUENT. MAXIMUM INTEREST AS ALLOWED BY LAW WILL BE CHARGED IN ADDITION TO A COLLECTORS FEE OF 8%. YOUR COOPERATION IS GREATLY APPRECIATED.

Description: LAND & DWELLING Location: 750 RUE MADELINE

TAX BILL

MAY JEFFREY H
ERNST DEBORAH L
750 RUE MADELINE
READSBORO VT 05350

 SPAN # 513-161-10821
 SCL CODE: 161

 TOTAL PARCEL ACRES
 10.20

FOR INCOME TAX PURPOSES

ASSESSED	VALUE	NONHOMESTEAD
REAL	231,200	231,200
TOTAL TAXABLE VALUE	231,200	231,200
GRAND LIST VALUES	2,312.00	2,312.00
MIINTCIDA	. ጥአሃውር	EDUCATION TAYES

	MUNICIPAL T	AXES							EDUC	ATION	TAXES		
TAX RATE NAME	TAX RATE	x GRAND	LIST =	TAXES	TAX	RATE	NAME	ı	TAX RA	ATE 2	k GRAND	LIST =	TAXES
Municipal Local Agreement	1.0189 0.0103		12.00= 12.00=	2,355.67 23.81		OMESTE	AD EDU	CATION	1.4	4391	x2,	312.00=	3,327.20
								erse side : calculatio					
						Payme	nts	TO	OTAL E	EDUCA	TION 1	'AX	3,327.20
					1		10/202				PAYMI TAX I		
					2	12/	10/202	3	Mun		X SUM	MARY Educati	on
	TOTAL MUNI	CIPAL T	'AX	2,379.48	3	03/	10/202		Т	COTAL	TAX		5,706.68
М	UNICIPAL STAT MUNICIPAL NE				4	05/	10/202		STATI AL NET				

#### DETACH THE STUBS BELOW AND RETURN WITH YOUR PAYMENT

# TOWN OF READSBORO TAX YEAR 023-2024

1ST PAYMENT DUE
09/10/2023

OWNER NAME
MAY JEFFREY H

PARCEL ID
DH0X00D.

AMOUNT
DUE
AMOUNT
PAID
Bal
Due

# TOWN OF READSBORO TAX YEAR 023-2024

2ND PAYMENT DUE

12/10/2023

OWNER NAME

MAY JEFFREY H

PARCEL ID

DH0X00D.

AMOUNT
DUE

AMOUNT
PAID

Bal
Due

# TOWN OF READSBORO TAX YEAR023-2024

3RD PAYMENT DUE

03/10/2024

OWNER NAME

MAY JEFFREY H

PARCEL ID

DH0X00D.

AMOUNT
DUE

AMOUNT
PAID

Bal
Due

4TH	PA	YME	T	DUE				
05,	/10,	/202	4					
C	OWNER NAME							
MAY JEFF	REY	Н						
	PAR	CEL	II	)				
DH0X00D.								
AMOUNT								
DUE								
AMOUNT				0.00				
PAID				0.00				
Bal								
Due								









# TOWN OF READSBORO

#### PO BOX 187

#### READSBORO VT 05350 clerk@readsborovt.org (802) 423-5405

Turn over to the new owner if you have sold this property.

2,498.76

PARCEL ID BILL DATE TAX YEAR VSCL208. 07/18/2023 2023-2024

TAXES UNPAID AFTER THE DUE DATE ARE DELINQUENT. MAXIMUM INTEREST AS ALLOWED BY LAW WILL BE CHARGED IN ADDITION TO A COLLECTORS FEE OF 8%. YOUR COOPERATION IS GREATLY APPRECIATED.

HOUSESITE TOTAL TAX

Description: LAND & DWELLING

TAX BILL

Location: 70 SCHOOL ST

MAYLE GREGORY D JR DERALEAU STACEY L 70 SCHOOL ST READSBORO VT 05350

HOUSESITE TAX INFORMATION SPAN # 513-161-10456 SCL CODE: 161

0.29 TOTAL PARCEL ACRES HOUSESITE VALUE 106,200 HOUSESITE EDUCATION TAX 1,405.77 HOUSESITE MUNICIPAL TAX 1,092.99

FOR INCOME TAX PURPOSES

AS	SESSED VALUE			HOMESTEAD			
REAL	10	6,200		106,200			
TOTAL TAXABLE V	ALUE 10	6,200		106,200			
GRAND LIST VA	LUES 1,0	62.00		1,062.00			
	MUNICIPAL TAXES		Ì		EDUCATIO	N TAXES	$\overline{}$
TAX RATE NAME	TAX RATE x GRAND	LIST =	TAXES	TAX RATE NAME	TAX RATE	x GRAND LIST =	TAXES
Marrie 2 and 1	1 01001 0	co oo	1 000 05	HOMEGTEND EDUCATION	4 0000	1 060 00	4 405 55

MUNICIPAL TAXES							ED	UCATIO	ON TA	XES	`	
TAX RATE NAME	TAX RATE	x GRAND	LIST =	TAXES	TAX	RATE	NAME	TAX	RATE	жG	RAND LIST =	TAXES
Municipal Local Agreement	1.0189 0.0103		62.00= 62.00=	1,082.05 10.94		STEAD	EDUCATI	CON	1.3237		x1,062.00=	1,405.77
								rse side for calculation i				
						Payme	nts	TOTA	L EDUC	CATIO	ON TAX	1,405.77
					1	09/	10/2023	EDUCATIO	N STA	TE P	AYMENT	
								EDUCAT	ION N	ET T	AX DUE	
					2	12/	10/2023		П	'AX S	SUMMARY	
								Mt	unici	pal	+ Educat	ion
	MOM31 MINIT	CIDAL M	3.97	1,092.99	3	03/	10/2024	_	TOT	AL TA	УX	2,498.76
мт	TOTAL MUNI JNICIPAL STAT			1,002.00				TOTAL ST	ATE P	AYMEI	NT	
M	MUNICIPAL NE				4	05/	10/2024	TOTAL 1	NET T	AX DI	<b>JE</b>	

#### DETACH THE STUBS BELOW AND RETURN WITH YOUR PAYMENT

#### TOWN OF READSBORO TAX YEAR 023-2024

$\overline{}$					
1ST	PAYMENT DUE				
09/	10/2023				
	OWNER NAME				
MAYLE	GREGORY D JR				
	PARCEL ID				
VSCL208.					
AMOUN	T				
DUE					
INUOMA	0.00				
PAID	0.00				
Bal					
Due					

# TOWN OF READSBORO

TAX YEAR 023-2024

2NI	PAYMENT	DUE					
12/10/2023							
	OWNER NAM	Æ					
MAYLE	GREGORY D	JR					
	PARCEL I	D					
VSCL208	3.						
AMOUNT							
DUE							
TUNOMA		0.00					
PAID		0.00					
Bal							
Due							

#### TOWN OF READSBORO **TAX YEAB**023-2024

3RD PAYMENT DUE 03/10/2024 OWNER NAME MAYLE GREGORY D JR PARCEL ID VSCL208. AMOUNT DUE AMOUNT 0.00 PAID Bal Due

4TF	I PAYMEN	T DUE					
05	05/10/2024						
(	OWNER NA	ME					
MAYLE G	GREGORY D	JR					
	PARCEL	ID					
VSCL208							
AMOUNT							
DUE							
AMOUNT		0.00					
PAID		0.00					
Bal							
Due							









# TOWN OF READSBORO

#### PO BOX 187

### READSBORO VT 05350 clerk@readsborovt.org (802) 423-5405

Turn over to the new owner if you have sold this property.

PARCEL ID	BILL DATE	TAX YEAR
VTNL037.	07/18/2023	2023-2024

TAXES UNPAID AFTER THE DUE DATE ARE DELINQUENT. MAXIMUM INTEREST AS ALLOWED BY LAW WILL BE CHARGED IN ADDITION TO A COLLECTORS FEE OF 8%. YOUR COOPERATION IS GREATLY APPRECIATED.

Description: LAND & DWELLING

TAX BILL

Location: 271 TUNNEL ST

MAZESKI OLIVIA L 271 TUNNEL ST. READSBORO VT 05301 HOUSESITE TAX INFORMATION
SPAN #513-161-10282 SCL CODE:161

TOTAL PARCEL ACRES 0.10
HOUSESITE VALUE 124,100
HOUSESITE EDUCATION TAX 1,642.71
HOUSESITE MUNICIPAL TAX 1,277.21
HOUSESITE TOTAL TAX 2,919.92

FOR INCOME TAX PURPOSES

ASSESSED V	/ALUE		HOMESTEA	D	
REAL	124,100		124,100		
TOTAL TAXABLE VALUE	124,100		124,100		
GRAND LIST VALUES	1,241.00		1,241.00		
MUNICIPAL TAX RATE NAME TAX RATE		TAXES	TAX RATE NAME	EDUCATION TAXES TAX RATE x GRAND LIST =	TAXES
Municipal 1.018 Local Agreement 0.010	•	1,264.43 12.78	HOMESTEAD EDUCATIO	N 1.3237 x1,241.00=	1,642.71
				se side for education alculation information.	
			Payments	TOTAL EDUCATION TAX	1,642.71
			1 09/10/2023	EDUCATION STATE PAYMENT EDUCATION NET TAX DUE	
			2 12/10/2023	TAX SUMMARY Municipal + Education	n
	NICIPAL TAX	1,277.21		TOTAL TAX TOTAL STATE PAYMENT	2,919.92
MUNICIPAL ST MUNICIPAL	ATE PAYMENT NET TAX DUE		4 05/10/2024	TOTAL NET TAX DUE	

#### DETACH THE STUBS BELOW AND RETURN WITH YOUR PAYMENT

# TOWN OF READSBORO TAX YEAR 023-2024

1ST	PAYMENT	DUE			
09/	10/2023				
(	OWNER NAM	Œ			
MAZESKI	OLIVIA L				
PARCEL ID					
VTNL037.					
INUOMA	1				
DUE					
TUUOMA		0.00			
PAID		0.00			
Bal					
Due					

# TOWN OF READSBORO

**TAX YEAR** 023-2024

2NE	PAYMENT DUE						
12/10/2023							
	OWNER NAME						
MAZESKI	OLIVIA L						
PARCEL ID							
VTNL037	7.						
AMOUNT							
DUE							
TRUOMA	0.00						
PAID	0.00						
Bal	_						
Due							

# TOWN OF READSBORO TAX YEAR023-2024

3RI	PAYMENT DUE							
03,	03/10/2024							
	OWNER NAME							
MAZESKI	OLIVIA L							
	PARCEL ID							
VTNL03	7.							
AMOUNT								
DUE								
AMOUNT	0.00							
PAID	0.00							
Bal								
Due								

4TH	PAYMENT	DUE `
05	/10/2024	
C	WNER NAM	Œ
MAZESKI	OLIVIA L	
	PARCEL I	D
VTNL037		
AMOUNT		
DUE		
AMOUNT		0.00
PAID		0.00
Bal		
Due		











# TOWN OF READSBORO

#### PO BOX 187

### READSBORO VT 05350 clerk@readsborovt.org (802) 423-5405

Turn over to the new owner if you have sold this property.

2,383.48

PARCEL ID BILL DATE TAX YEAR VDP0817. 07/18/2023 2023-2024

TAXES UNPAID AFTER THE DUE DATE ARE DELINQUENT. MAXIMUM INTEREST AS ALLOWED BY LAW WILL BE CHARGED IN ADDITION TO A COLLECTORS FEE OF 8%. YOUR COOPERATION IS GREATLY APPRECIATED.

Description: LAND & DWELLING

TAX BILL

Location: 161 DEPOT ST

MCBURNEY KARA P.O.BOX 95

READSBORO VT 05350

HOUSESITE TAX INFORMATION

SPAN # 513-161-10188 SCL CODE: 161

TOTAL PARCEL ACRES 0.31 HOUSESITE VALUE 101,300

HOUSESITE EDUCATION TAX 1,340.91

HOUSESITE MUNICIPAL TAX 1,042.57 HOUSESITE TOTAL TAX

FOR INCOME TAX PURPOSES

	ASSESSED VAI	UE		HOMESTEA	AD
REAL		101,300		101,300	
TOTAL TAXABLE	VALUE	101,300		101,300	
GRAND LIST	VALUES	1,013.00		1,013.00	
TAX RATE NAME	MUNICIPAL TA	XES k GRAND LIST =	TAXES	TAX RATE NAME	EDUCATION TAXES TAX RATE * GRAND LIST = TAXES
Municipal Local Agreement	1.0189 0.0103	x1,013.00= x1,013.00=		HOMESTEAD EDUCATION	
				tax rate o	calculation information.
				Payments	TOTAL EDUCATION TAX 1,340.91
				1 09/10/2023	EDUCATION STATE PAYMENT EDUCATION NET TAX DUE
				2 12/10/2023	TAX SUMMARY Municipal + Education
	TOTAL MUNIC	ידסמו. דמע	1,042.57	3 03/10/2024	TOTAL TAX 2,383.48
м	UNICIPAL STAT		1,012.07	4 05/10/2024	TOTAL STATE PAYMENT
	MUNICIPAL NET	TAX DUE		33/10/2021	TOTAL NET TAX DUE

#### TOWN OF READSBORO **TAX YEAR** 023-2024

$\overline{}$		
1ST	PAYMENT	DUE
09/1	0/2023	
0	WNER NAM	Æ
MCBURNEY	KARA	
I	PARCEL I	D
VDP0817.		
TRUOMA		
DUE		
TRUOMA		0.00
PAID		0.00
Bal		
Due		

# TOWN OF READSBORO

**TAX YEAR** 023-2024

2NE	) F	AYM	ENT	DUE	
12/	110	/20	23		
	OW	NER	NAN	Œ	
MCBURNE	ΞY	KAR	A		
	P	ARCE	LI	D	
VDP0817	7.				
AMOUNT					
DUE					
TRUOMA				0.0	20
PAID				•	
Bal					
Due					

#### TOWN OF READSBORO **TAX YEAR**023-2024

( 3RI	PAYMENT	DUE
03.	/10/2024	
	OWNER NAM	E
MCBURNE	Y KARA	
	PARCEL II	
VDP081	7.	
AMOUNT		
DUE		
AMOUNT		0.00
PAID		0.00
Bal		
Due		

<b>4</b> TH	PAYMEN	T DUE
05,	/10/202	4
C	WNER N	AME
MCBURNEY	KARA	
	PARCEL	ID
VDP0817.		
AMOUNT		
DUE		
AMOUNT		0.00
PAID		0.00
Bal	·	
Due		









# TOWN OF READSBORO

### PO BOX 187

### READSBORO VT 05350 clerk@readsborovt.org (802) 423-5405

Turn over to the new owner if you have sold this property.

 PARCEL ID
 BILL DATE
 TAX YEAR

 T23X500.
 07/18/2023
 2023-2024

TAXES UNPAID AFTER THE DUE DATE ARE DELINQUENT. MAXIMUM INTEREST AS ALLOWED BY LAW WILL BE CHARGED IN ADDITION TO A COLLECTORS FEE OF 8%. YOUR COOPERATION IS GREATLY APPRECIATED.

Description: LAND & DWELLING Location: 1258 KING HILL RD

TAX BILL

MCBURNEY STEVEN
MCBURNEY KARA
PO BOX 25
READSBORO VT 05350

HOUSESITE TAX INFORMATION
SPAN # 513-161-10673 SCL CODE: 161
TOTAL PARCEL ACRES 10.30
HOUSESITE VALUE 210,600
HOUSESITE EDUCATION TAX 2,787.71
HOUSESITE MUNICIPAL TAX 2,167.50
HOUSESITE TOTAL TAX 4,955.21

FOR INCOME TAX PURPOSES

ASSESSED VA	LUE		HOMESTEA	D	
REAL	225,000		225,000		
TOTAL TAXABLE VALUE	225,000		225,000		
GRAND LIST VALUES	2,250.00		2,250.00		
MUNICIPAL T TAX RATE NAME TAX RATE	AXES x GRAND LIST =	TAXES	TAX RATE NAME	EDUCATION TAXES TAX RATE x GRAND LIST =	TAXES
Municipal 1.0189 Local Agreement 0.0103	x2,250.00= x2,250.00=	2,292.49 23.18	HOMESTEAD EDUCATIO	N 1.3237 x2,250.00=	2,978.33
				se side for education alculation information.	
			Payments	TOTAL EDUCATION TAX	2,978.33
			1 09/10/2023	EDUCATION STATE PAYMENT EDUCATION NET TAX DUE	
			2 12/10/2023	TAX SUMMARY Municipal + Education	on
TOTAL MUN	ICIPAL TAX	2,315.67	3 03/10/2024	TOTAL TAX	5,294.00
MUNICIPAL STA MUNICIPAL N			4 05/10/2024	TOTAL STATE PAYMENT TOTAL NET TAX DUE	

#### DETACH THE STUBS BELOW AND RETURN WITH YOUR PAYMENT

TOWN OF READSBORO
TAX YEAR 023-2024

1ST	PAYMENT	DUE
09/1	0/2023	
C	WNER NAM	E
MCBURNEY	STEVEN	
I	PARCEL II	)
T23X500.		
AMOUNT		
DUE		
AMOUNT		0.00
PAID		0.00
Bal		
Due		

TOWN OF READSBORO
TAX YEAR 023-2024

2NI	PAYMENT DUE
12/	10/2023
	OWNER NAME
MCBURNI	EY STEVEN
	PARCEL ID
T23X500	).
AMOUNT	
DUE	
TUUOMA	0.00
PAID	0.00
Bal	
Due	)

TOWN OF READSBORO
TAX YEAR023-2024

_	
3RI	PAYMENT DUE
03,	/10/2024
	OWNER NAME
MCBURNE	Y STEVEN
	PARCEL ID
T23X50	0.
AMOUNT	
DUE	
AMOUNT	0.00
PAID	0.00
Bal	
Due	

4TH	PAYMENT	DUE `
05.	/10/2024	
C	WNER NAM	E
MCBURNEY	STEVEN	
	PARCEL II	D
T23X500.	,	
AMOUNT		
DUE		
AMOUNT		0.00
PAID		0.00
Bal		
Due		











# TOWN OF READSBORO

#### PO BOX 187

### READSBORO VT 05350 clerk@readsborovt.org (802) 423-5405

Turn over to the new owner if you have sold this property.

PARCEL ID BILL DATE TAX YEAR T23X540. 07/18/2023 2023-2024

TAXES UNPAID AFTER THE DUE DATE ARE DELINQUENT. MAXIMUM INTEREST AS ALLOWED BY LAW WILL BE CHARGED IN ADDITION TO A COLLECTORS FEE OF 8%. YOUR COOPERATION IS GREATLY APPRECIATED.

Description: LAND & DWELLING Location: 1307 KING HILL RD

TAX BILL

MCBURNEY STEVEN A 1307 KING HILL ROAD READSBORO VT 05350

HOUSESITE TAX INFORMATION SPAN # 513-161-10092 SCL CODE: 161 TOTAL PARCEL ACRES 10.20 HOUSESITE VALUE 246,900 HOUSESITE EDUCATION TAX 3,268.22 HOUSESITE MUNICIPAL TAX 2,541.09 HOUSESITE TOTAL TAX 5,809.31

FOR INCOME TAX PURPOSES

ASSE	SSED VALU	E		HOMESTEA	D			
REAL		261,100		261,100				
TOTAL TAXABLE VAL	UE	261,100		261,100				
GRAND LIST VALU	ES	2,611.00		2,611.00				
	NICIPAL TAXE FAX RATE ×	S GRAND LIST =	TAXES	TAX RATE NAME	EDU TAX I	CATION TAXE: RATE x GRA	S ND LIST =	TAXES
Municipal Local Agreement	1.0189 0.0103	x2,611.00= x2,611.00=	2,660.33 26.89	HOMESTEAD EDUCATIO	N 1	.3237 x	2,611.00=	3,456.18
					se side for e alculation in			
				Payments 1 09/10/2023	EDUCATION	EDUCATION STATE PAY ON NET TAX	MENT	3,456.18
				2 12/10/2023	Mu	TAX SU		on
MUNIC	OTAL MUNICI IPAL STATE	PAYMENT	2,687.22	3 03/10/2024 4 05/10/2024		TOTAL TAX TE PAYMENT ET TAX DUE		6,143.40

#### TOWN OF READSBORO **TAX YEAR** 023-2024

		$\overline{}$
1ST	PAYMENT	DUE
09/1	0/2023	
C	WNER NAM	Œ
MCBURNEY	STEVEN A	
I	PARCEL II	)
T23X540.		
AMOUNT		
DUE		
TRUDOMA		0.00
PAID		
Bal		
Due		

#### TOWN OF READSBORO **TAX YEAR** 023-2024

2ND	PAYMENT DUE
12/	10/2023
	OWNER NAME
MCBURNE	Y STEVEN A
	PARCEL ID
T23X540	).
AMOUNT	
DUE	
AMOUNT	0.00
PAID	
Bal	
Due	

#### TOWN OF READSBORO **TAX YEAR**023-2024

3RI	PAYMENT DUE
03,	/10/2024
	OWNER NAME
MCBURNE	Y STEVEN A
	PARCEL ID
T23X54	0.
AMOUNT	
DUE	
AMOUNT	0.00
PAID	0.00
Bal	
Due	

<b>4</b> TH	PAYMENT	DUE
05,	/10/2024	
С	WNER NAM	E
MCBURNEY	STEVEN A	
	PARCEL II	
T23X540.		
AMOUNT		
DUE		
AMOUNT		0.00
PAID		0.00
Bal		
Due		









# TOWN OF READSBORO

# PO BOX 187

### READSBORO VT 05350 clerk@readsborovt.org (802) 423-5405

Turn over to the new owner if you have sold this property.

 PARCEL ID
 BILL DATE
 TAX YEAR

 DH0X005.
 07/18/2023
 2023-2024

TAXES UNPAID AFTER THE DUE DATE ARE DELINQUENT. MAXIMUM INTEREST AS ALLOWED BY LAW WILL BE CHARGED IN ADDITION TO A COLLECTORS FEE OF 8%. YOUR COOPERATION IS GREATLY APPRECIATED.

Description: LAND & DWELLING Location: 307 RUE MADELINE

TAX BILL

MCGILL R. KENNETH 53A ANTHONY ROAD FRANKLIN MA 02038 
 SPAN # 513-161-10714
 SCL CODE: 161

 TOTAL PARCEL ACRES
 2.00

FOR INCOME TAX PURPOSES

ASSESSED V	ALUE	NONHOMESTEAD
REAL	179,500	179,500
	170 500	150 500
TOTAL TAXABLE VALUE	179,500	179,500
GRAND LIST VALUES	1,795.00	1,795.00
MUNTCTPAL	TAXES	EDUCATION TAXES

GRAND LIST	VALUES	-	, , , , , , , , , , , , , , , , , , , ,									± /	, , , , ,	O
	MUNICIPA	L TAXES							ED	UCATIO	N TAX	KES		
TAX RATE NAME	TAX RAI	re x gran	ND LIST =	TAXES	TAX	RATE	NAME		TAX	RATE	хG	RAND L	IST =	TAXES
Municipal Local Agreement	1.01		795.00= 795.00=	1,828.89 18.49		OMESTE	AD EDU	CATION		1.4391		x1,795	5.00=	2,583.1
								erse side calculat						
						Payme	nts			L EDU				2,583.18
					1	09/	10/202			N STA: ION NI				
					2	12/	10/202	3	M	T unici		SUMMA		on
	TOTAL M	UNICIPAL	TAX	1,847.38	3	03/	10/202	4	323		AL TA		ucacı	4,430.56
ı	MUNICIPAL S	TATE PAY	MENT		4	05/	10/202	TOTA	L ST	ATE P	AYMEN	ИT		
	MUNICIPAL	NET TAX	DUE			037	10/202		TAL 1	NET T	AX DU	JE		

#### DETACH THE STUBS BELOW AND RETURN WITH YOUR PAYMENT

# TOWN OF READSBORO TAX YEAR 023-2024

_		
1ST	PAYMENT	DUE
09/1	10/2023	
(	WNER NAM	ΙE
MCGILL R	. KENNETH	
	PARCEL II	)
DH0X005.		
AMOUNT		
DUE		
TRUOMA		0.00
PAID		0.00
Bal		
Due		

# TOWN OF READSBORO TAX YEAR 023-2024

2NI	PAYMENT	DUE
12/	10/2023	
	OWNER NAM	Œ
MCGILL	R. KENNETH	
	PARCEL II	D
DH0X00!	5.	
AMOUNT		
DUE		
TUNOMA		0.00
PAID		
Bal		_
Due		

# TOWN OF READSBORO TAX YEAR023-2024

3RI	PAYMENT DUE						
03,	03/10/2024						
	OWNER NAME						
MCGILL	MCGILL R. KENNETH						
	PARCEL ID						
DH0X00	DH0X005.						
AMOUNT							
DUE							
AMOUNT	0.00						
PAID	0.00						
Bal							
Due							

# TOWN OF READSBORO TAX YEAR 2023-2024

4TH	PAYMENT	DUE `
05,	/10/2024	
C	WNER NAME	C
MCGILL R	. KENNETH	
	PARCEL II	)
DH0X005.		
AMOUNT		
DUE		
AMOUNT		0.00
PAID		0.00
Bal		
Due		











123002474

# TOWN OF READSBORO

#### PO BOX 187

#### READSBORO VT 05350 clerk@readsborovt.org (802) 423-5405

Turn over to the new owner if you have sold this property.

 PARCEL ID
 BILL DATE
 TAX YEAR

 T29X425.
 07/18/2023
 2023-2024

TAXES UNPAID AFTER THE DUE DATE ARE DELINQUENT. MAXIMUM INTEREST AS ALLOWED BY LAW WILL BE CHARGED IN ADDITION TO A COLLECTORS FEE OF 8%. YOUR COOPERATION IS GREATLY APPRECIATED.

Description: LAND & DWELLING Location: 1111 BAILEY HILL RD

TAX BILL

MCHALE ELIZABETH 1111 BAILEY HILL RD READSBORO VT 05350

TOTAL MUNICIPAL TAX

MUNICIPAL STATE PAYMENT

MUNICIPAL NET TAX DUE

HOUSESITE TAX INFORMATION
SPAN # 513-161-10516 SCL CODE: 161
TOTAL PARCEL ACRES 48.06
HOUSESITE VALUE 116,100
HOUSESITE EDUCATION TAX 1,536.82
HOUSESITE MUNICIPAL TAX 1,194.90
HOUSESITE TOTAL TAX 2,731.72

FOR INCOME TAX PURPOSES

TOTAL EDUCATION TAX

TOTAL TAX

TAX SUMMARY Municipal + Education

EDUCATION STATE PAYMENT

TOTAL STATE PAYMENT

TOTAL NET TAX DUE

EDUCATION NET TAX DUE

					FOR INCOME	TAX PURPOSES	
1	ASSESSED VA	LUE		HOMESTEAD			
REAL		168,100		168,100			
EXEMPTION							
LAND USE	-	_ 42 <b>,</b> 800		42,800			
TOTAL TAXABLE	VALUE	125,300		125,300			
GRAND LIST V	ALUES	1,253.00		1,253.00			
	MUNICIPAL T	AXES			EDUCATIO	N TAXES	
TAX RATE NAME	TAX RATE	x GRAND LIST =	TAXES	TAX RATE NAME	TAX RATE	x GRAND LIST =	TAXES
Municipal Local Agreement	1.0189 0.0103	x1,253.00= x1,253.00=	1,276.65 12.91	HOMESTEAD EDUCATION	1.3237	x1,253.00=	1,658.60
				See reverse s tax rate calcu	ide for educati lation informat		

Payments

09/10/2023

12/10/2023

03/10/2024

05/10/2024

#### DETACH THE STUBS BELOW AND RETURN WITH YOUR PAYMENT

1,289.56

# TOWN OF READSBORO TAX YEAR 023-2024

1ST	PAYMENT DUE
09/2	10/2023
	OWNER NAME
MCHALE E	LIZABETH
	PARCEL ID
T29X425.	
AMOUNT	
DUE	
TOUNA	0.00
PAID	<b>0.</b> 00
Bal	
Due	

# TOWN OF READSBORO TAX YEAR 023-2024

2ND PAYMENT DUE

12/10/2023

OWNER NAME

MCHALE ELIZABETH

PARCEL ID

T29X425.

AMOUNT	
DUE	
AMOUNT	0.00
PAID	0.00
Bal	
Due	

# TOWN OF READSBORO

TAX YEAR023-2024

3RI	PAYMENT DUE					
03	/10/2024					
	OWNER NAME					
MCHALE	ELIZABETH					
	PARCEL ID					
T29X42	T29X425.					
AMOUNT						
DUE						
AMOUNT	0.00					
PAID	0.00					
Bal						
Due						

# TOWN OF READSBORO TAX YEAR 2023-2024

1,658.60

2,948.16

<b>4</b> TH	PAYMENT	DUE
05	/10/2024	
C	WNER NAM	Æ
MCHALE E	LIZABETH	
	PARCEL 1	D
T29X425		
AMOUNT		
DUE		
AMOUNT		0.00
PAID		0.00
Bal		
Due		









# TOWN OF READSBORO

### PO BOX 187

#### READSBORO VT 05350 clerk@readsborovt.org (802) 423-5405

Turn over to the new owner if you have sold this property.

BILL DATE | TAX YEAR PARCEL ID ALPS010.050 07/18/2023 2023-2024

TAXES UNPAID AFTER THE DUE DATE ARE DELINQUENT. MAXIMUM INTEREST AS ALLOWED BY LAW WILL BE CHARGED IN ADDITION TO A COLLECTORS FEE OF 8%. YOUR COOPERATION IS GREATLY APPRECIATED.

Description: LAND & DWELLING Location: 86 ALPENDORF AVE

TAX BILL

MCHUGH BRIAN D MCHUGH HEIDI A 24 AVERY CIRCLE WINCHESTER NH 03470 SPAN # 513-161-10111 SCL CODE: 161 TOTAL PARCEL ACRES 4.40

FOR INCOME TAX PURPOSES

ASSESSED V	NONHOMESTEAD	
REAL	199,600	199,600
TOTAL TAXABLE VALUE	199,600	199,600
GRAND LIST VALUES	1,996.00	1,996.00

MUNICIPAL TAXES							EL	UCATIO	N TAXE	S	$\overline{}$	
TAX RATE NAME	TAX RATE	x GRAND	LIST =	TAXES	TAX	RATE	NAME	TAX	RATE	x GRA	ND LIST =	TAXES
Municipal Local Agreement	1.0189 0.0103	•	96.00= 96.00=	2,033.72 20.56	NONH	OMESTE.	AD EDU	CATION	1.4391	х	1,996.00=	2,872.44
								erse side for calculation :				
						Payme	nts	TOTA	L EDUC	CATION	TAX	2,872.44
					1		10/202	3 EDUCATIO EDUCAT				
					2	12/	10/202	_			MMARY	
	MOMAT MINI	CIDAL M	3.0	2,054.28	3	03/	10/202		•	pal + L TAX	Educat	ion 4,926.72
м	TOTAL MUNI UNICIPAL STAT			2,034.20	4	05/	10/202	TOTAL ST	ATE PA	YMENT	ļ	
	MUNICIPAL NE				-	05/.	10/202	TOTAL	NET TA	X DUE	1	

#### DETACH THE STUBS BELOW AND RETURN WITH YOUR PAYMENT

#### TOWN OF READSBORO TAX YEAR 023-2024

1ST PAYMENT DUE 09/10/2023 OWNER NAME MCHUGH BRIAN D PARCEL ID ALPS010.050 TUUOMA DUE THUUNA 0.00 PAID Bal Due

#### TOWN OF READSBORO TAX YEAR 023-2024

PAYMENT DUE
10/2023
OWNER NAME
BRIAN D
PARCEL ID
0.050
0.00
<b>0.00</b>

#### TOWN OF READSBORO TAX YEAR023-2024

3RD PAYMENT DUE 03/10/2024 OWNER NAME MCHUGH BRIAN D PARCEL ID ALPS010.050 AMOUNT DUE AMOUNT 0.00 PAID Bal Due

4TH	PA:	YME	ΙT	DUE	
05	/10/	202	4		
C	WNE:	R NZ	MA	C	
MCHUGH B	RIAN	D			
	PAR	CEL	II	)	
ALPS010	.050				
AMOUNT					
DUE					
AMOUNT				0.0	<b>1</b> 0
PAID				0.1	50
Bal					
Due					









# TOWN OF READSBORO

#### PO BOX 187

### READSBORO VT 05350 clerk@readsborovt.org (802) 423-5405

Turn over to the new owner if you have sold this property.

 PARCEL ID
 BILL DATE
 TAX YEAR

 T30X550.
 07/18/2023
 2023-2024

TAXES UNPAID AFTER THE DUE DATE ARE DELINQUENT. MAXIMUM INTEREST AS ALLOWED BY LAW WILL BE CHARGED IN ADDITION TO A COLLECTORS FEE OF 8%. YOUR COOPERATION IS GREATLY APPRECIATED.

Description: LAND & DWELLING Location: 1546 BRANCH HILL RD

TAX BILL

MCKENNA DAVID & STACIA 1546 BRANCH HILL RD READSBORO VT 05350 HOUSESITE TAX INFORMATION
SPAN # 513-161-10517 SCL CODE: 161
TOTAL PARCEL ACRES 3.40
HOUSESITE VALUE 102,900
HOUSESITE EDUCATION TAX 1,362.09
HOUSESITE MUNICIPAL TAX 1,059.05
HOUSESITE TOTAL TAX 2,421.14

FOR INCOME TAX PURPOSES

(	ASSESSED VAL	UE		HOMESTEA	AD.	
REAL		106,100		106,100		
TOTAL TAXABLE	VALUE	106,100		106,100		
GRAND LIST	VALUES	1,061.00		1,061.00		
TAX RATE NAME	MUNICIPAL TA TAX RATE :	XES k GRAND LIST =	TAXES	TAX RATE NAME	EDUCATION TAXES  TAX RATE x GRAND LIST = TAX	= ES
Municipal Local Agreement	1.0189 0.0103	x1,061.00= x1,061.00=	1,081.02 10.93	HOMESTEAD EDUCATION	ON 1.3237 x1,061.00= 1,404	.45
					rse side for education calculation information.	
				Payments	TOTAL EDUCATION TAX 1,404.	. 45
				1 09/10/2023	EDUCATION STATE PAYMENT EDUCATION NET TAX DUE	
				2 12/10/2023	TAX SUMMARY	
				3 03/10/2024	Municipal + Education TOTAL TAX 2,496.	40
	TOTAL MUNIC		1,091.95		TOTAL STATE PAYMENT	40
M	UNICIPAL STATI MUNICIPAL NET			4 05/10/2024	TOTAL NET TAX DUE	

#### DETACH THE STUBS BELOW AND RETURN WITH YOUR PAYMENT

TOWN OF READSBORO
TAX YEAR 023-2024

1ST	PAYMENT DUE							
09/1	09/10/2023							
(	OWNER NAME							
MCKENNA	DAVID & STACIA							
:	PARCEL ID							
T30X550.	T30X550.							
AMOUNT								
DUE								
TOUOMA	0.00							
PAID	<b>0.00</b>							
Bal								
Due	)							

TOWN OF READSBORO
TAX YEAR 023-2024

PAYMENT DUE
10/2023
OWNER NAME
A DAVID & STACIA
PARCEL ID
).
0.00

TOWN OF READSBORO
TAX YEAR023-2024

(3RI	PAYMENT DUE
03,	/10/2024
	OWNER NAME
MCKENNA	DAVID & STACIA
	PARCEL ID
T30X55	0.
AMOUNT	
DUE	
AMOUNT	0.00
PAID	0.00
Bal	
Due	

<b>4</b> TH	PAYMENT DUE							
05/10/2024								
C	WNER NAME							
MCKENNA	DAVID & STACIA							
	PARCEL ID							
T30X550.	•							
TRUOMA								
DUE								
TUOMA	0.00							
PAID	0.00							
Bal								
Due								









# TOWN OF READSBORO

## PO BOX 187

### READSBORO VT 05350 clerk@readsborovt.org (802) 423-5405

Turn over to the new owner if you have sold this property.

 PARCEL ID
 BILL DATE
 TAX YEAR

 T15X600.
 07/18/2023
 2023-2024

TAXES UNPAID AFTER THE DUE DATE ARE DELINQUENT. MAXIMUM INTEREST AS ALLOWED BY LAW WILL BE CHARGED IN ADDITION TO A COLLECTORS FEE OF 8%. YOUR COOPERATION IS GREATLY APPRECIATED.

Description: LAND

Location: 194 BILL T DRIVE

TAX BILL

MCKERNAN ROBERT P MCKERNAN KRISTA E 8 ELIZABETH LANE ROCKAWAY NJ 07866 
 SPAN # 513-161-10513
 SCL CODE: 161

 TOTAL PARCEL ACRES
 8.00

FOR INCOME TAX PURPOSES

		1 1011 1011 1011
ASSESSED	VALUE	NONHOMESTEAD
REAL	33,500	33,500
TOTAL TAXABLE VALUE	33,500	33,500
GRAND LIST VALUES	335.00	335.00

GRAND LIST	VALUES	333.00				333.00	
	MUNICIPAL T	AXES			EDUCATION TAX	XES	
TAX RATE NAME	TAX RATE	x GRAND LIST =	TAXES	TAX RATE NAME	TAX RATE x G	RAND LIST =	TAXES
Municipal	1.0189	x335.00=	341.33	3			
Local Agreement	0.0103	x335.00=	3.45	NONHOMESTEAD EDUCA	TION 1.4391	x335.00=	482.10
					se side for education alculation information.		
				Payments	TOTAL EDUCATION	ON TAX	482.10
				1 09/10/2023	EDUCATION STATE PA	AYMENT	
					EDUCATION NET TA	AX DUE	
				2 12/10/2023	TAX S	SUMMARY	
					Municipal	+ Education	
	TOTAL MINI	ICIPAL TAX	344.78	3 03/10/2024	TOTAL TA	ΛX	826.88
N	UNICIPAL STA		344.70	-4	TOTAL STATE PAYMEN	NT	
-	MUNICIPAL N			4 05/10/2024	TOTAL NET TAX DO	JE	
		== = <b></b>					

#### DETACH THE STUBS BELOW AND RETURN WITH YOUR PAYMENT

# TOWN OF READSBORO TAX YEAR 023-2024

1ST	PAYMEN'	Г	DUE
09/1	0/2023		
0	WNER N	AM.	E
MCKERNAN	ROBERT	Р	
P	ARCEL	ΙI	)
T15X600.			
AMOUNT			
DUE			
AMOUNT			0.00
PAID			0.00
Bal			
Due			

# TOWN OF READSBORO TAX YEAR 023-2024

PAYMENT	DUE
10/2023	
OWNER NAM	Œ
N ROBERT I	2
PARCEL I	D
	0.00
	O PAYMENT  10/2023  OWNER NAM  AN ROBERT D  PARCEL I


# TOWN OF READSBORO TAX YEAR023-2024

3RI	PAYMENT DUE
03,	/10/2024
	OWNER NAME
MCKERNA	N ROBERT P
	PARCEL ID
T15X60	0.
AMOUNT	
DUE	
AMOUNT	0.00
PAID	0.00
Bal	
Due	

<b>4</b> TH	PAYM	ENT	DUE `				
05/10/2024							
	WNER	NAM	Ε				
MCKERNAN	ROBEF	RT P					
	PARCE	L II	)				
T15X600.	,						
TRUOMA							
DUE							
AMOUNT			0.00				
PAID			0.00				
Bal		-					
Due							











# TOWN OF READSBORO

#### PO BOX 187

### READSBORO VT 05350 clerk@readsborovt.org (802) 423-5405

Turn over to the new owner if you have sold this property.

PARCEL ID	BILL DATE	TAX YEAR
T04X310.	07/18/2023	2023-2024

TAXES UNPAID AFTER THE DUE DATE ARE DELINQUENT. MAXIMUM INTEREST AS ALLOWED BY LAW WILL BE CHARGED IN ADDITION TO A COLLECTORS FEE OF 8%. YOUR COOPERATION IS GREATLY APPRECIATED.

Description: LAND & DWELLING Location: 1821 HOWE POND RD

TAX BILL

SPAN # 513-161-10519 SCL CODE: 161 TOTAL PARCEL ACRES 16.77

MCPADDEN MICHAEL E & BEVERLY 797 HUNTINGTON RD STRATFORD CT 06614

FOR INCOME TAX PURPOSES

ASSESSED V	ALUE	NONHOMESTEAD
REAL	236,200	236,200
TOTAL TAXABLE VALUE	236,200	236,200
GRAND LIST VALUES	2,362.00	2,362.00
MUNICIPAL	TAXES	EDUCATION TAXES

( GRAND LIST	VALUES	_,5555				)
	MUNICIPAL T	AXES			EDUCATION TAXES	
TAX RATE NAME	TAX RATE	x GRAND LIST =	TAXES	TAX RATE NAME	TAX RATE x GRAND LI	ST = TAXES
Municipal Local Agreement	1.0189 0.0103	x2,362.00= x2,362.00=	2,406.64 24.33	NONHOMESTEAD EDUCA	ATION 1.4391 x2,362	.00= 3,399.15
					se side for education calculation information.	
				Payments	TOTAL EDUCATION TAX	3,399.15
				1 09/10/2023	EDUCATION STATE PAYMENT EDUCATION NET TAX DUE	
				2 12/10/2023	TAX SUMMAR Municipal + Edu	
	TOTAL MUNI	ICIPAL TAX	2,430.97	3 03/10/2024	TOTAL TAX	5,830.12
N	MUNICIPAL STAT	TE PAYMENT		4 05/10/2024	TOTAL STATE PAYMENT	
	MUNICIPAL NE	ET TAX DUE		03/10/2024	TOTAL NET TAX DUE	

#### DETACH THE STUBS BELOW AND RETURN WITH YOUR PAYMENT

#### TOWN OF READSBORO **TAX YEAR** 023-2024

1ST PAYMENT DUE 09/10/2023 OWNER NAME MCPADDEN MICHAEL E & PARCEL ID T04X310. **AMOUNT** DUE THUUNA 0.00 PAID Bal Due

#### TOWN OF READSBORO **TAX YEAR** 023-2024

PAYMENT DUE
10/2023
OWNER NAME
EN MICHAEL E &
PARCEL ID
0.
0.00
0.00

#### TOWN OF READSBORO TAX YEAR023-2024

3RI	PAYMENT DUE
03.	/10/2024
	OWNER NAME
MCPADDE	N MICHAEL E &
	PARCEL ID
T04X31	0.
AMOUNT	
DUE	
AMOUNT	0.00
PAID	0.00
Bal	
Due	

<b>4</b> TH	PAYMENT DUE
05,	/10/2024
C	WNER NAME
MCPADDEN	MICHAEL E &
	PARCEL ID
T04X310.	•
AMOUNT	
DUE	
AMOUNT	0.00
PAID	0.00
Bal	
Due	









# TOWN OF READSBORO

### PO BOX 187

### READSBORO VT 05350 clerk@readsborovt.org (802) 423-5405

Turn over to the new owner if you have sold this property.

 PARCEL ID
 BILL DATE
 TAX YEAR

 VBRA732.
 07/18/2023
 2023-2024

TAXES UNPAID AFTER THE DUE DATE ARE DELINQUENT. MAXIMUM INTEREST AS ALLOWED BY LAW WILL BE CHARGED IN ADDITION TO A COLLECTORS FEE OF 8%. YOUR COOPERATION IS GREATLY APPRECIATED.

Description: LAND & HOME Location: 94 CANAL DR

TAX BILL

MEDEIROS DOROTHY
LAMBERT ROBERT & DONNA
94 CANAL DRIVE

READSBORO VT 05350

 SPAN # 513-161-10174
 SCL CODE: 161

 TOTAL PARCEL ACRES
 0.13

FOR INCOME TAX PURPOSES

ASSESSED	VALUE				NONHOMESTEAD	
REAL	123,400				123,400	
TOTAL TAXABLE VALUE	123,400				102 400	
IOIAL IAAABLE VALUE	123,400				123,400	
GRAND LIST VALUES	1,234.00				1,234.00	
MUNICIPAL	TAXES			El	DUCATION TAXES	=
ГАХ ВАТЕ НАМЕ ТАХ ВАТ	E x GRAND LIST =	TAXES	TAX RATE NAME	ΨΔЗ	CRATE & GRAND LIST = '	TAXES

MUNICIPAL TAXES								EDUCATION TAX	ŒS	$\overline{}$
TAX RATE NAME	TAX RATE	x GRAND	LIST =	TAXES	TAX	RATE	NAME	TAX RATE x G	RAND LIST =	TAXES
Municipal Local Agreement	1.0189 0.0103		34.00= 34.00=	1,257.32 12.71		OMESTE	AD EDU	CATION 1.4391	x1,234.00=	1,775.85
								erse side for education calculation information.		
						Payme	nts	TOTAL EDUCATION	N TAX	1,775.85
					1		10/202	EDUCATION STATE PA		
					2	12/	10/202	TAX S	UMMARY	
								Municipal	+ Educati	on
	TOTAL MUNI	CIDAL E	IN V	1,270.03	3	03/	10/202	TOTAL TA	х	3,045.88
	UNICIPAL STA			1,270.03	4	05/	10/000	TOTAL STATE PAYMEN	)T	
	MUNICIPAL NE				-1	05/	10/202	TOTAL NET TAX DU	JE	

#### DETACH THE STUBS BELOW AND RETURN WITH YOUR PAYMENT

# TOWN OF READSBORO TAX YEAR 023-2024

1ST	PAYMENT	DUE
09/1	10/2023	
(	WNER NAM	Œ
MEDEIROS	DOROTHY	
]	PARCEL II	)
VBRA732.		
AMOUNT		
DUE		
TRUOMA		0.00
PAID		0.00
Bal		
Due		

# TOWN OF READSBORO TAX YEAR 023-2024

2NE	PAYMENT DUE	`
12/	10/2023	
	OWNER NAME	
MEDEIR	OS DOROTHY	
	PARCEL ID	
VBRA732	2.	
AMOUNT		
DUE		
AMOUNT	0.00	
PAID	0.00	
Bal		
Due		_

# TOWN OF READSBORO TAX YEAR023-2024

3RI	PAYMENT DUE
03,	/10/2024
	OWNER NAME
MEDEIRO	S DOROTHY
	PARCEL ID
VBRA73	2.
AMOUNT	
DUE	
AMOUNT	0.00
PAID	0.00
Bal	
Due	

( 4TH	PAYMEN	1T	DUE
05.	/10/202	4	
C	WNER N	AME	
MEDEIROS	DOROTHY		
	PARCEL	ID	)
VBRA732.			
AMOUNT			
DUE			
AMOUNT			0.00
PAID			0.00
Bal			
Due			









# TOWN OF READSBORO

# PO BOX 187

### READSBORO VT 05350 clerk@readsborovt.org (802) 423-5405

Turn over to the new owner if you have sold this property.

PARCEL ID	BILL DATE	TAX YEAR
T01X815.	07/18/2023	2023-2024

TAXES UNPAID AFTER THE DUE DATE ARE DELINQUENT. MAXIMUM INTEREST AS ALLOWED BY LAW WILL BE CHARGED IN ADDITION TO A COLLECTORS FEE OF 8%. YOUR COOPERATION IS GREATLY APPRECIATED.

Description: LAND & DWELLING Location: 1919 VT ROUTE 100

TAX BILL

SCL CODE: 161 SPAN # 513-161-10613 TOTAL PARCEL ACRES 2.24

MEDNICK AMY PO BOX 307

READSBORO VT 05350

TOTAL MUNICIPAL TAX

FOR INCOME TAX PURPOSES

( i	ASSESSED VA	LUE					NONHOMESTEAD	
REAL		139,800					139,800	
TOTAL TAXABLE		139,800					139,800	
GRAND 1131	MUNICIPAL T	<u> </u>			EDI	TCATTO	N TAXES	$\longrightarrow$
TAX RATE NAME	TAX RATE	x GRAND LIST =	TAXES	TAX RATE NAME		RATE	x GRAND LIST =	TAXES
Municipal Local Agreement	1.0189 0.0103	x1,398.00= x1,398.00=	1,424.42 14.40	NONHOMESTEAD EDUCATION		1.4391	x1,398.00=	2,011.86
				See reverse side				
				Payments	TOTAI	EDUC	ATION TAX	2,011.86

EDUCATION STATE PAYMENT 09/10/2023 EDUCATION NET TAX DUE 12/10/2023 TAX SUMMARY

03/10/2024 TOTAL TAX TOTAL STATE PAYMENT

MUNICIPAL STATE PAYMENT 05/10/2024 TOTAL NET TAX DUE MUNICIPAL NET TAX DUE

#### DETACH THE STUBS BELOW AND RETURN WITH YOUR PAYMENT

1,438.82

#### TOWN OF READSBORO TAX YEAR 023-2024

1ST PAYMENT DUE 09/10/2023 OWNER NAME MEDNICK AMY PARCEL ID T01X815. TUUOMA

0.00

DUE THUUNA

PAID Bal Due

# TOWN OF READSBORO

TAX YEAR 023-2024

_	
2NE	PAYMENT DUE
12/	10/2023
	OWNER NAME
MEDNICE	X AMY
	PARCEL ID
T01X815	5.
AMOUNT	
DUE	
TUNOMA	0.00
PAID	0.00
Bal	
Due	

# TOWN OF READSBORO

**TAX YEAB**023-2024

3RI	PAYMENT	DUE \
03.	/10/2024	
	OWNER NAM	Æ
MEDNICK	AMY	
	PARCEL I	D
T01X81	5.	
AMOUNT		
DUE		
AMOUNT		0.00
PAID		0.00
Bal		
Due		
_		

#### TOWN OF READSBORO **TAX YEAR** 2023-2024

3,450.68

Municipal + Education

<b>4</b> TH	PAYMENT	DUE \
05	/10/2024	
C	WNER NAM	Œ
MEDNICK	AMY	
	PARCEL II	)
T01X815	5	
AMOUNT		
DUE		
AMOUNT		0.00
PAID		0.00
Bal		
Due		









# TOWN OF READSBORO

### PO BOX 187

### READSBORO VT 05350 clerk@readsborovt.org (802) 423-5405

Turn over to the new owner if you have sold this property.

 PARCEL ID
 BILL DATE
 TAX YEAR

 T06X300.
 07/18/2023
 2023-2024

TAXES UNPAID AFTER THE DUE DATE ARE DELINQUENT. MAXIMUM INTEREST AS ALLOWED BY LAW WILL BE CHARGED IN ADDITION TO A COLLECTORS FEE OF 8%. YOUR COOPERATION IS GREATLY APPRECIATED.

Description: LAND & DWELLING

TAX BILL

Location: 680 CASE LANE

MEINEN DALE H
MEINEN TRACEY
114 BROWNS ROAD
HUNTINGTON NY 11742

 SPAN # 513-161-10004
 SCL CODE: 161

 TOTAL PARCEL ACRES
 25.00

FOR INCOME TAX PURPOSES

ASSESSEI	VALUE	NONHOMESTEAD
REAL	234,200	234,200
TOTAL TAXABLE VALUE	234,200	234,200
GRAND LIST VALUES	2,342.00	2,342.00

	MUNICIPAL T	AXES						ΕĎ	UCATIO	N TAXE:	S	
TAX RATE NAME	TAX RATE	x GRAND	LIST =	TAXES	TAX	RATE	NAME	TAX	RATE	x GRA	ND LIST =	TAXES
Municipal	1.0189	x2,3	42.00=	2,386.27								
Local Agreement	0.0103	x2,3	42.00=	24.12	NONH	OMESTE	AD EDU	CATION	1.4391	Х	2,342.00=	3,370.37
						-		erse side for calculation i				
						Payme	nts	TOTA	L EDUC	CATION	TAX	3,370.37
					1	09/	10/202	3 EDUCATIO	N STAT	E PAY	MENT	
								EDUCAT	ION NE	TAX	DUE	
					2	12/	10/202	3	15	AX SU	MMARY	
								M	unici	pal +	Educat	ion
	TOTAL MUNI	CTDAT TO	7 V	2,410.39	3	03/	10/202	4	TOTA	L TAX		5,780.76
м	UNICIPAL STA			2,410.33				TOTAL ST	ATE PA	YMENT		
M	MUNICIPAL NE				4	05/	10/202	TOTAL	NET TZ	אוות א		
	MUNICIPAL NE	LI IAX D	면					TOTAL	MET IL	IN DUE		

#### DETACH THE STUBS BELOW AND RETURN WITH YOUR PAYMENT

# TOWN OF READSBORO TAX YEAR 023-2024

1ST	PAYM	ENT	DUE	
09/-	10/20	23		
	WNER	NAM	Æ	
MEINEN	DALE	Н		
1	PARCE	L II	D	
T06X300.				
AMOUNT				
DUE				
TRUOMA			0.	00
PAID			•	
Bal		_	•	
Due				

# TOWN OF READSBORO TAX YEAR 023-2024

2NI	PAYME	NT	DUE					
12/10/2023								
	OWNER I	NAM	Œ					
MEINEN	DALE	Н						
	PARCEI	. I	D					
T06X30	Ο.							
AMOUNT								
DUE								
TRUDOMA			0.00					
PAID			0.00					
Bal								
Due								

# TOWN OF READSBORO TAX YEAR023-2024


3RI	PAYM	ENI	ים י	JE Ì
03,	/10/20	24		
	OWNER	NA	ME	
MEINEN	DALE	Н		
	PARCE	L	ID	
T06X30	0.			
AMOUNT				
DUE				
AMOUNT			^	.00
PAID				.00
Bal				
Due				

# TOWN OF READSBORO TAX YEAR 2023-2024

<b>4</b> TH	PAYN	ÆN	ΙΤ	DUE	
05,	/10/2	02	4		
C	WNER	NZ	M	C	
MEINEN	DALE	Н			
	PARCE	EL	II	)	
T06X300.					
AMOUNT					
DUE					
AMOUNT				0.0	١0
PAID				0.0	, 0
Bal					
Due					







# TOWN OF READSBORO

### PO BOX 187

### READSBORO VT 05350 clerk@readsborovt.org (802) 423-5405

Turn over to the new owner if you have sold this property.

PARCEL ID	BILL DATE	TAX YEAR
T01X925.	07/18/2023	2023-2024
l		)

TAXES UNPAID AFTER THE DUE DATE ARE DELINQUENT. MAXIMUM INTEREST AS ALLOWED BY LAW WILL BE CHARGED IN ADDITION TO A COLLECTORS FEE OF 8%. YOUR COOPERATION IS GREATLY APPRECIATED.

Description: LAND

Location: 1304 VT ROUTE 100

TAX BILL

MELINOSKY ROBERT T.
MELINOSKY MICHELLE R.
51 BONE MILL RD

EAST HADDAM CT 06423

 SPAN # 513-161-10675
 SCL CODE: 161

 TOTAL PARCEL ACRES
 22.63

FOR INCOME TAX PURPOSES

AS	SESSED VALUE		NONHOMESTEAD
REAL	78,900		78,900
TOTAL TAXABLE VA	78,900		78,900
GRAND LIST VAL	UES 789.00		789.00
	MUNICIPAL TAXES		EDUCATION TAXES
TAX RATE NAME	TAX RATE x GRAND LIST =	TAXES TAX RATE NAME	TAX RATE $\times$ GRAND LIST = TAXES

	MUNICIPAL TAXE	S				EDUCATION TAXES
TAX RATE NAME		GRAND LIST =	TAXES	TAX RAT	E NAME	
Municipal Local Agreement	1.0189 0.0103	x789.00= x789.00=	803.90 8.13	NONHOMEST	EAD EDU	UCATION 1.4391 x789.00= 1,135.49
						verse side for education e calculation information.
				Payn	ents	TOTAL EDUCATION TAX 1,135.45
				1 09	/10/202	EDUCATION STATE PAYMENT EDUCATION NET TAX DUE
				2 12	/10/202	TAX SUMMARY
				2 00	/10/000	Municipal + Education
	TOTAL MUNICI	PAL TAX	812.03	3 03	/10/202	TOTAL TAX 1,947.48
MU	NICIPAL STATE	PAYMENT		4 05	/10/202	TOTAL STATE PAYMENT
	MUNICIPAL NET	TAX DUE				TOTAL NET TAX DUE

#### DETACH THE STUBS BELOW AND RETURN WITH YOUR PAYMENT

# TOWN OF READSBORO TAX YEAR 023-2024

1ST	PAYMENT DUE						
09/10/2023							
	OWNER NAME						
MELINOSK	Y ROBERT T.						
:	PARCEL ID						
T01X925.							
AMOUNT							
DUE							
TOUNA	0.00						
PAID	0.00						
Bal							
Due							

# TOWN OF READSBORO TAX YEAR 023-2024

2NE	P.F	YMENT	DUE					
12/10/2023								
	OWN	ER NA	ΜE					
MELINOS	SKY	ROBERT	T.					
	PAI	RCEL I	D					
T01X925	5.							
AMOUNT								
DUE								
AMOUNT			0.00					
PAID			0.00					
Bal								
Due								

# TOWN OF READSBORO TAX YEAR023-2024

3RI	D PAYMENT DUE
03.	/10/2024
	OWNER NAME
MELINOS	KY ROBERT T.
	PARCEL ID
T01X92	5.
AMOUNT	
DUE	
AMOUNT	0.00
PAID	0.00
Bal	
Due	

# TOWN OF READSBORO TAX YEAR 2023-2024

<b>4TH</b>	PAYMENT DUE
05,	/10/2024
C	WNER NAME
MELINOSK	Y ROBERT T.
	PARCEL ID
T01X925.	,
AMOUNT	
DUE	
AMOUNT	0.00
PAID	0.00
Bal	
Due	









# TOWN OF READSBORO

### PO BOX 187

#### READSBORO VT 05350 clerk@readsborovt.org (802) 423-5405

Turn over to the new owner if you have sold this property.

PARCEL ID BILL DATE TAX YEAR ALPS080.055 07/18/2023 2023-2024

TAXES UNPAID AFTER THE DUE DATE ARE DELINQUENT. MAXIMUM INTEREST AS ALLOWED BY LAW WILL BE CHARGED IN ADDITION TO A COLLECTORS FEE OF 8%. YOUR COOPERATION IS GREATLY APPRECIATED.

Description: LAND

Location: HEARTWELLVILLE VIEW DR

TAX BILL

MERCER DORIS

265 CHERRY ST APT 7J NEW YORK NY 10002

SPAN # 513-161-10522 SCL CODE: 161 TOTAL PARCEL ACRES 1.00

FOR INCOME TAX PURPOSES

ASSESSED VA	ALUE	NONHOMESTEAD
REAL	12,000	12,000
TOTAL TAXABLE VALUE	12,000	12,000
GRAND LIST VALUES	120.00	120.00

	MUNICIPAL T	AXES			EDUCATION TAXES								
TAX RATE NAME	TAX RATE	x GRAND	LIST =	TAXES	TAX	RATE	NAME	TA	X RATE	x GR	AND LIS	T =	TAXES
Municipal	1.0189	x1	20.00=	122.23									
Local Agreement	0.0103	x1	20.00=	1.24	NONHO	OMESTE	AD EDU	CATION	1.4391	_	x120.0	0=	172.69
						-		erse side for calculation					
						Payme	nts	TOT	AL EDU	CATIO	N TAX		172.69
					1	09/	10/202	3 EDUCATION	ON STA	TE PA	YMENT		
								EDUCA	TION N	ET TA	X DUE		
					2	12/	10/202	3		'AX S	UMMARY	4	
									Munic:	ipal ·	+ Educ	ation	
	TOTAL MUNI	CTDAT TO	אי	123.47	3	03/	10/202	4	TOT	AL TA	x		296.16
м	UNICIPAL STAT			123.17	4	0.5.7	10/000	TOTAL S	TATE P	AYMEN	T		
14	MUNICIPAL NE				7	05/	10/202		NET T	AX DU	E		
	MONITOIPAL NE	II IAN D						101112					

#### DETACH THE STUBS BELOW AND RETURN WITH YOUR PAYMENT

#### TOWN OF READSBORO **TAX YEAR** 023-2024

1ST PAYMENT DUE 09/10/2023 OWNER NAME MERCER DORIS PARCEL ID ALPS080.055 **AMOUNT** DUE THUUNA 0.00 PAID Bal Due

# TOWN OF READSBORO

**TAX YEAR** 023-2024

PAYMENT DUE								
12/10/2023								
OWNER NAME								
DORIS								
PARCEL ID								
0.055								
0.00								
0.00								
<i></i>								

# TOWN OF READSBORO

TAX YEAR023-2024

3RI	PAYME	NT DUE
03.	/10/202	4
	OWNER 1	NAME
MERCER	DORIS	
	PARCEL	ID
ALPS08	0.055	
AMOUNT		
DUE		
AMOUNT		0.00
PAID		0.00
Bal		
Due		
_		

<b>4</b> TH	PAYMENT	DUE						
05/10/2024								
C	WNER NAM	2						
MERCER D	ORIS							
	PARCEL II	)						
ALPS080.	.055							
TRUOMA								
DUE								
AMOUNT		0.00						
PAID		0.00						
Bal								
Due								









# TOWN OF READSBORO

### PO BOX 187

### READSBORO VT 05350 clerk@readsborovt.org (802) 423-5405

Turn over to the new owner if you have sold this property.

PARCEL ID BILL DATE | TAX YEAR T15X650. 07/18/2023 2023-2024

TAXES UNPAID AFTER THE DUE DATE ARE DELINQUENT. MAXIMUM INTEREST AS ALLOWED BY LAW WILL BE CHARGED IN ADDITION TO A COLLECTORS FEE OF 8%. YOUR COOPERATION IS GREATLY APPRECIATED.

Description: LAND

Location: 556 BILL T DRIVE

TAX BILL

MICHAUD ANTHONY MICHAUD CHELSEA 65 DAYTON DR SOUTHINGTON CT 06489 SPAN # 513-161-10531 SCL CODE: 161 TOTAL PARCEL ACRES 26.00

FOR INCOME TAX PURPOSES

		TON INCOME THE PORTOBLE
ASSESSED VALUE	UE	NONHOMESTEAD
REAL	180,100	180,100
TOTAL TAXABLE VALUE	180,100	180,100
GRAND LIST VALUES	1,801.00	1,801.00

$\overline{}$	VIIIVITOTTONT III	AVEC						Tel:	DUCATIO	M MAVE	7	$-\!\!-\!\!-\!\!\!-$
MUNICIPAL TAXES												
TAX RATE NAME	TAX RATE	x GRAND	LIST =	TAXES	TAX	RATE	NAME	TAX	RATE	x GRA	ND LIST =	TAXES
Municipal	1.0189	x1,8	01.00=	1,835.03								
Local Agreement	0.0103		01.00=			OMESTE.	AD EDU	JCATION	1.4391	x	1,801.00=	2,591.82
											,	,
						_						
								erse side for				
						ta	x rate	calculation	informat	cion.		
												0 501 00
						Payme	nts	TOTA	L EDUC	CATION	TAX	2,591.82
					1	09/	10/202	3 EDUCATIO	ON STAT	CE PAY	MENT	
								EDUCAT	ION NE	TAX	DUE	
					_	10 /	10/000					
					2	12/.	10/202	.3	4	AX SU	MMARY	
								M	funici	pal +	Educat	ion
					3	03/	10/202	4	יייחייי	L TAX		4,445.40
	TOTAL MUNI	CIPAL T	AX	1,853.58					1012	III IAA		4,445.40
м	UNICIPAL STAT	TE PAYME	NT		4	0.5.7	10/202	TOTAL ST	TATE PA	AYMENT		
					-	05/.	10/202		NIEM MZ	V DITE		
l	MUNICIPAL NE	T TAX D	UE					TOTAL	NET TA	YV DOE		

#### DETACH THE STUBS BELOW AND RETURN WITH YOUR PAYMENT

#### TOWN OF READSBORO **TAX YEAR** 023-2024

1ST	PAYMENT	DUE
09/1	10/2023	
(	OWNER NA	ME
MICHAUD	ANTHONY	
	PARCEL I	D
T15X650.		
AMOUNT		
DUE		
TOUNT		0.00
PAID		0.00
Bal		
Due		,

#### TOWN OF READSBORO **TAX YEAR** 023-2024

2ND	PAYMENT DUE
12/	10/2023
	OWNER NAME
MICHAUI	ANTHONY
	PARCEL ID
T15X650	).
AMOUNT	
DUE	
TRUOMA	0.00
PAID	0.00
Bal	_
Due	

#### TOWN OF READSBORO TAX YEAR023-2024

3RI	PAYMENT DUE
03,	/10/2024
	OWNER NAME
MICHAUD	ANTHONY
	PARCEL ID
T15X65	0.
AMOUNT	
DUE	
AMOUNT	0.00
PAID	0.00
Bal	
Due	

<b>4</b> TH	PAYMEN'	T DUE						
05/10/2024								
C	WNER NA	ME						
MICHAUD	ANTHONY							
	PARCEL	ID						
T15X650.								
AMOUNT								
DUE								
AMOUNT		0.00						
PAID		0.00						
Bal	·							
Due								









TAX BILL

# TOWN OF READSBORO

### PO BOX 187

#### READSBORO VT 05350 clerk@readsborovt.org (802) 423-5405

Turn over to the new owner if you have sold this property.

 PARCEL ID
 BILL DATE
 TAX YEAR

 ALPS06A.426
 07/18/2023
 2023-2024

TAXES UNPAID AFTER THE DUE DATE ARE DELINQUENT. MAXIMUM INTEREST AS ALLOWED BY LAW WILL BE CHARGED IN ADDITION TO A COLLECTORS FEE OF 8%. YOUR COOPERATION IS GREATLY APPRECIATED.

Description: LAND

Location: STAMFORD / READSBORO LINE

MILAZZO MARIE P.O. BOX 1055

NORTH ADAMS MASS. 01247

 SPAN # 513-161-10979
 SCL CODE: 161

 TOTAL PARCEL ACRES
 0.80

FOR INCOME TAX PURPOSES

REAL 5,200	NONHOMESTEAD 5,200
REAL 5,200	5,200
TOTAL TAXABLE VALUE 5,200	5,200
GRAND LIST VALUES 52.00	52.00

MUNICIPAL TAXES									EDUCAT:	ON TZ	XES		$\overline{}$
TAX RATE NAME	TAX RATE	x GRAND	LIST =	TAXES	TAX	RATE	NAME	T	AX RATE			LIST =	TAXES
Municipal Local Agreement	1.0189 0.0103		52.00= 52.00=	52.95 0.54		OMESTE	AD EDU	JCATION	1.439	)1	:	x52.00=	74.83
								erse side f calculatio					
						Payme	ents	TO	TAL ED	JCATI	ON T	'AX	74.83
					1	09/	10/202		ION ST ATION				
					2	12/	10/202	3		TAX	SUM	MARY	
					3	02/	10/202	4	Munic	ipal	. + E	Education	
	TOTAL MUNI	CIPAL T	'AX	53.49	-	03/	10/202			T LAT			128.32
M	UNICIPAL STAT				4	05/	10/202						
	MUNICIPAL NE	ET TAX D	UE					TOTA	L NET	TAX L	UE		

#### DETACH THE STUBS BELOW AND RETURN WITH YOUR PAYMENT

# TOWN OF READSBORO TAX YEAR 023-2024

1ST	PAYMENT	DUE					
09/1	10/2023						
OWNER NAME							
MILAZZO	MARIE						
	PARCEL I	D					
ALPS06A.426							
AMOUNT							
DUE							
AMOUNT		0.00					
PAID							
Bal							
Due							

# TOWN OF READSBORO

**TAX YEAR** 023-2024

2NE	PAYMENT	DUE
12/	10/2023	
	OWNER NAM	Œ
MILAZZO	) MARIE	
	PARCEL I	D
ALPS06	A.426	
AMOUNT		
DUE		
AMOUNT		0.00
PAID		
Bal		
Due		

# TOWN OF READSBORO TAX YEAR023-2024

3RD PAYMENT DUE

03/10/2024

OWNER NAME

MILAZZO MARIE

PARCEL ID

ALPS06A.426

AMOUNT
DUE

AMOUNT
PAID

Bal
Due

4TH	PAYMEN	T DUE			
05/10/2024					
C	WNER NA	AME			
MILAZZO	MARIE				
	PARCEL	ID			
ALPS06A.	.426				
TRUOMA					
DUE					
AMOUNT		0.00			
PAID		0.00			
Bal					
Due					









123001823

# TOWN OF READSBORO

#### PO BOX 187

### READSBORO VT 05350 clerk@readsborovt.org (802) 423-5405

Turn over to the new owner if you have sold this property.

4,924.60

PARCEL ID BILL DATE | TAX YEAR ALPS080.053 07/18/2023 2023-2024

TAXES UNPAID AFTER THE DUE DATE ARE DELINQUENT. MAXIMUM INTEREST AS ALLOWED BY LAW WILL BE CHARGED IN ADDITION TO A COLLECTORS FEE OF 8%. YOUR COOPERATION IS GREATLY APPRECIATED.

HOUSESITE TOTAL TAX

Description: LAND & DWELLING

TAX BILL

Location: 1022 HEARTWELLVILLE VIEW DR

MILAZZO STEVEN & EVELYN 1022 HEARTWELLVILLE VIEW RD A-51 READSBORO VT 05350

HOUSESITE TAX INFORMATION

SPAN # 513-161-10536 SCL CODE: 161

1.10 TOTAL PARCEL ACRES HOUSESITE VALUE 209,300

HOUSESITE EDUCATION TAX

2,770.50 HOUSESITE MUNICIPAL TAX 2,154.10

FOR INCOME TAX PURPOSES

ASSESSED VALUE				HOMESTE	AD
REAL		209,300		209,300	
TOTAL TAXABLE V	ALUE	209,300		209,300	
GRAND LIST VA	LUES	2,093.00		2,093.00	
TAX RATE NAME	MUNICIPAL TA	XES k GRAND LIST =	TAXES	TAX RATE NAME	EDUCATION TAXES  TAX RATE * GRAND LIST = TAXES
Municipal Local Agreement	1.0189 0.0103	x2,093.00= x2,093.00=	2,132.54 21.56		
					erse side for education calculation information.
				Payments	TOTAL EDUCATION TAX 2,770.50
				1 09/10/2023	EDUCATION STATE PAYMENT EDUCATION NET TAX DUE
				2 12/10/2023	TAX SUMMARY Municipal + Education
	TOTAL MUNIC		2,154.10	3 03/10/2024	TOTAL TAX 4,924.60
_	ICIPAL STATI JNICIPAL NET			4 05/10/2024	TOTAL STATE PAYMENT TOTAL NET TAX DUE

#### TOWN OF READSBORO **TAX YEAR** 023-2024

1ST PAYMENT DUE 09/10/2023 OWNER NAME MILAZZO STEVEN & EVELYN PARCEL ID ALPS080.053 TUUOMA DUE THUUNA 0.00 PAID Bal Due

# TOWN OF READSBORO

**TAX YEAR** 023-2024

PAYMENT DUE							
12/10/2023							
OWNER NAME							
STEVEN & EVELYN							
PARCEL ID							
0.053							
0.00							
0.00							

#### TOWN OF READSBORO **TAX YEAR**023-2024

(3RI	PAYMENT DUE
03,	/10/2024
	OWNER NAME
MILAZZO	STEVEN & EVELYN
	PARCEL ID
ALPS08	0.053
AMOUNT	
DUE	
AMOUNT	0.00
PAID	0.00
Bal	
Due	

<b>4</b> TH	PAYMENT DUE				
05/10/2024					
0	WNER NAME				
MILAZZO	STEVEN & EVELYN				
	PARCEL ID				
ALPS080	.053				
TRUOMA					
DUE					
TRUOMA	0.00				
PAID	0.00				
Bal					
Due					









# TOWN OF READSBORO

### PO BOX 187

#### READSBORO VT 05350 clerk@readsborovt.org (802) 423-5405

Turn over to the new owner if you have sold this property.

PARCEL ID BILL DATE | TAX YEAR T01X760. 07/18/2023 2023-2024

TAXES UNPAID AFTER THE DUE DATE ARE DELINQUENT. MAXIMUM INTEREST AS ALLOWED BY LAW WILL BE CHARGED IN ADDITION TO A COLLECTORS FEE OF 8%. YOUR COOPERATION IS GREATLY APPRECIATED.

Description: LAND

Location: VT ROUTE 100

TAX BILL

MILLER ERIC K

PERKINSON JOHN ALOYSISUS

77 HUMMOCK POND RD NANTUCKET MA 02554

SCL CODE: 161 SPAN # 513-161-10870 TOTAL PARCEL ACRES 18.00

FOR INCOME TAX PURPOSES

ASSESSED V	VALUE	NONHOMESTEAD
REAL	22,500	22,500
TOTAL TAXABLE VALUE	22,500	22,500
GRAND LIST VALUES	225.00	225.00

MUNICIPAL TAXES								EDUCA	ATION	TAXES	3		
TAX RATE NAME	TAX RATE	x GRAND	LIST =	TAXES	TAX	RATE	NAME	7	rax ra	TE 2	k GRAN	ND LIST =	TAXES
Municipal Local Agreement	1.0189 0.0103		25.00= 25.00=	229.24 2.32		OMESTE	AD EDU	CATION	1.4	1391		x225.00=	323.80
						-		erse side f calculatio			-		
						Payme	nts	TO	TAL E	DUCA	TION	TAX	323.80
					1	09/	10/202		ION S				
					2	12/	10/202	3				MMARY	
	MOMAT MINI	TOTRAT III	13.0	231.56	3	03/	10/202	4		icipa OTAL		Education	555.36
м	TOTAL MUNI UNICIPAL STA			231.30	4	0.5.7	10/202	TOTAL	STATE	E PAY	MENT		
	MUNICIPAL NE				7	05/	10/202		L NET	TAX	DUE		

#### DETACH THE STUBS BELOW AND RETURN WITH YOUR PAYMENT

#### TOWN OF READSBORO TAX YEAR 023-2024

1ST PAYMENT DUE 09/10/2023 OWNER NAME MILLER ERIC K PARCEL ID T01X760. TUUOMA DUE THUUNA 0.00 PAID Bal Due

#### TOWN OF READSBORO TAX YEAR 023-2024

2NE	PAYMENT DUE
12/	10/2023
	OWNER NAME
MILLER	ERIC K
	PARCEL ID
T01X760	).
AMOUNT	
DUE	
AMOUNT	0.00
PAID	0.00
Bal	
Due	

#### TOWN OF READSBORO TAX YEAR023-2024

3RD PAYMENT DUE 03/10/2024 OWNER NAME MILLER ERIC K PARCEL ID T01X760. AMOUNT DUE AMOUNT 0.00 PAID Bal Due

<b>4</b> TH	PAYMENT DUE
05,	/10/2024
C	WNER NAME
MILLER E	RIC K
	PARCEL ID
T01X760.	
AMOUNT	
DUE	
AMOUNT	0.00
PAID	0.00
Bal	
Due	











# TOWN OF READSBORO

## PO BOX 187

### READSBORO VT 05350 clerk@readsborovt.org (802) 423-5405

Turn over to the new owner if you have sold this property.

PARCEL ID	BILL DATE	TAX YEAR
T08X150.	07/18/2023	2023-2024

TAXES UNPAID AFTER THE DUE DATE ARE DELINQUENT. MAXIMUM INTEREST AS ALLOWED BY LAW WILL BE CHARGED IN ADDITION TO A COLLECTORS FEE OF 8%. YOUR COOPERATION IS GREATLY APPRECIATED.

Description: LAND & CAMP Location: HOWE POND RD

TAX BILL

MILLER GEORGE C/O MILLER CELINA 31 CARLTON ST HOLYOKE MA 01040

SPAN # 513-161-10220 SCL CODE: 161 TOTAL PARCEL ACRES 10.00

FOR INCOME TAX PURPOSES

ASSESSED	VALUE		NONHOMESTEAD
REAL	50,200		50,200
TOTAL TAXABLE VALUE	50,200		50,200
GRAND LIST VALUES	502.00		502.00
MUNICIPAL	TAXES		EDUCATION TAXES
TAX RATE NAME TAX RAT	E x GRAND LIST =	TAXES TAX RATE NAME	TAX RATE $\times$ GRAND LIST = TAXES

MUNICIPAL TAXES				EDUCATION TAXES										
TAX RATE NAME		GRAND I	LIST =	TAXES	TAX	RATE	NAME			RATE			IST =	TAXES
Municipal Local Agreement	1.0189 0.0103		2.00= 2.00=	511.48 5.17		OMESTE	AD EDU	JCATION		1.4391		x502	2.00=	722.43
								erse side calculati						
						Payme	nts	T	OTAL	EDUC	ATION	TAX	3	722.43
					1	09/	10/202			STAT				
					2	12/	10/202	3		קוו	AX SU	JMMAI	RY	
					3	03/	10/202	4	Mu				ucati	
	TOTAL MUNIC	IPAL TA	X	516.65	J	037	10/202				L TAX			1,239.08
	NICIPAL STATE				4	05/	10/202	II.						
	MUNICIPAL NET	TAX DU	Æ					TOT	AL N	ET TA	Y DOF	5		

#### DETACH THE STUBS BELOW AND RETURN WITH YOUR PAYMENT

#### TOWN OF READSBORO **TAX YEAR** 023-2024

1ST	PAYMENT	DUE
09/1	10/2023	
(	OWNER NAM	Æ
MILLER G	EORGE	
	PARCEL II	)
T08X150.		
AMOUNT		
DUE		
AMOUNT		0.00
PAID		0.00
Bal		
Due		

#### TOWN OF READSBORO **TAX YEAR** 023-2024

2NE	PAYMENT	DUE			
12/	10/2023				
	OWNER NAM	E			
MILLER	GEORGE				
	PARCEL II	)			
T08X150	T08X150.				
AMOUNT					
DUE					
AMOUNT		0.00			
PAID					
Bal	_				
Due					

#### TOWN OF READSBORO **TAX YEAR**023-2024

( 3RI	PAYMENT DUE						
03.	03/10/2024						
	OWNER NAME						
MILLER	GEORGE						
	PARCEL ID						
T08X15	0.						
AMOUNT							
DUE							
AMOUNT	0.00						
PAID	0.00						
Bal							
Due							
·							

<b>4</b> TH	PAYMEN	T DUE
05,	/10/202	4
C	WNER N	AME
MILLER G	EORGE	
	PARCEL	ID
T08X150.	,	
TRUOMA		
DUE		
AMOUNT		0.00
PAID		0.00
Bal	·	
Due		









# TOWN OF READSBORO

### PO BOX 187

### READSBORO VT 05350 clerk@readsborovt.org (802) 423-5405

Turn over to the new owner if you have sold this property.

PARCEL ID BILL DATE TAX YEAR T15X302. 07/18/2023 2023-2024

TAXES UNPAID AFTER THE DUE DATE ARE DELINQUENT. MAXIMUM INTEREST AS ALLOWED BY LAW WILL BE CHARGED IN ADDITION TO A COLLECTORS FEE OF 8%. YOUR COOPERATION IS GREATLY APPRECIATED.

Description: LAND

Location: BILL T DRIVE

TAX BILL

MILLER GEORGE MILLER CATHERINE

2ND AVE

MILFORD CT 06460

SPAN # 513-161-10917 SCL CODE: 161 TOTAL PARCEL ACRES 5.30

FOR INCOME TAX PURPOSES

		1 1011 1011 1011
ASSESSED VALUE		NONHOMESTEAD
REAL	32,800	32,800
TOTAL TAXABLE VALUE	32,800	32,800
GRAND LIST VALUES	328.00	328.00

GRAND LIST	VALUES	320.00			520.00	
MUNICIPAL TAXES				EDUCATION TAXES	$\overline{}$	
TAX RATE NAME	TAX RATE	x GRAND LIST =	TAXES	TAX RATE NAME	TAX RATE x GRAND LIST =	TAXES
Municipal	1.0189	x328.00=	334.20			
Local Agreement	0.0103	x328.00=	3.38	NONHOMESTEAD EDUCA	TION 1.4391 x328.00=	472.02
					se side for education alculation information.	
				Payments	TOTAL EDUCATION TAX	472.02
				1 09/10/2023	EDUCATION STATE PAYMENT	
					EDUCATION NET TAX DUE	
				2 12/10/2023	TAX SUMMARY	
					Municipal + Education	
			337.58	3 03/10/2024	TOTAL TAX	809.60
w	TOTAL MUNI UNICIPAL STA	ICIPAL TAX	337.30		TOTAL STATE PAYMENT	
M				4 05/10/2024	TOTAL NET TAX DUE	
	MUNICIPAL NE	ET TAX DUE			TOTAL NET TAX DUE	

#### DETACH THE STUBS BELOW AND RETURN WITH YOUR PAYMENT

#### TOWN OF READSBORO TAX YEAR 023-2024

		021			
1ST	PAYMENT DUE				
09/	10/2023				
(	OWNER NAME				
MILLER G	GEORGE				
	PARCEL ID				
T15X302.					
AMOUNT DUE					
AMOUNT PAID	0.	00			
Bal					

#### TOWN OF READSBORO **TAX YEAR** 023-2024

<b>PAYMENT</b> 0/2023	DUE			
0/2023				
NER NAM	Œ			
EORGE				
ARCEL I	D			
T15X302.				
	0.00			
	0.00			
	EORGE			

#### TOWN OF READSBORO **TAX YEAR**023-2024

( 3RI	PAYMENT DUE						
03.	03/10/2024						
	OWNER NAME						
MILLER	GEORGE						
	PARCEL ID						
T15X30	T15X302.						
AMOUNT							
DUE							
AMOUNT	0.00						
PAID	0.00						
Bal							
Due							

<b>4</b> TH	PAYME	NT DUE
05,	/10/202	4
C	WNER N	AME
MILLER G	EORGE	
	PARCEL	ID
T15X302.	,	
AMOUNT		
DUE		
AMOUNT		0.00
PAID		0.00
Bal	·	
Due		











# TOWN OF READSBORO

### PO BOX 187

### READSBORO VT 05350 clerk@readsborovt.org (802) 423-5405

Turn over to the new owner if you have sold this property.

PARCEL ID	BILL DATE	TAX YEAR
T04X270.	07/18/2023	2023-2024

TAXES UNPAID AFTER THE DUE DATE ARE DELINQUENT. MAXIMUM INTEREST AS ALLOWED BY LAW WILL BE CHARGED IN ADDITION TO A COLLECTORS FEE OF 8%. YOUR COOPERATION IS GREATLY APPRECIATED.

Description: LAND & CAMP Location: 1648 HOWE POND RD

TAX BILL

MILLER RICHARD A ET AL 24 MILLWOOD DRIVE UNCASVILLE CT 06382

SCL CODE: 161 SPAN # 513-161-10538 18.46 TOTAL PARCEL ACRES

FOR INCOME TAX PURPOSES

ASSESSED VALUE				NONHOMESTEAD			
REAL		149,700				149,700	)
TOTAL TAXABLE		149,700				149,700	
GRAND LIST V		1,497.00				1,497.00	·
	MUNICIPAL T					ON TAXES	
TAX RATE NAME	TAX RATE	x GRAND LIST =	TAXES	TAX RATE NAME	TAX RATE	x GRAND LIST =	TAXES
Municipal Local Agreement	1.0189 0.0103	x1,497.00= x1,497.00=	1,525.29 15.42	NONHOMESTEAD EDUCATION	1.4393	x1,497.00=	2,154.33
				See reverse sid tax rate calcula			

TOTAL EDUCATION TAX 2,154.33 Payments EDUCATION STATE PAYMENT 09/10/2023 EDUCATION NET TAX DUE 12/10/2023 TAX SUMMARY Municipal + Education 03/10/2024 TOTAL TAX 3,695.04

TOTAL MUNICIPAL TAX MUNICIPAL STATE PAYMENT MUNICIPAL NET TAX DUE

1,540.71 05/10/2024

DETACH THE STUBS BELOW AND RETURN WITH YOUR PAYMENT

TOTAL STATE PAYMENT TOTAL NET TAX DUE

TOWN OF READSBORO **TAX YEAR** 2023-2024

# TOWN OF READSBORO

**TAX YEAR** 023-2024

1ST	PAYME	ENT I	OUE `	
09/1	09/10/2023			
(	OWNER	NAME	2	
MILLER R	ICHARD	A ET	AL	
	PARCEI	L ID		
T04X270.	T04X270.			
AMOUNT				
DUE				
TUNOMA			0.00	
PAID			0.00	
Bal				
Due				

# TOWN OF READSBORO

TAX YEAR 023-2024

2ND	PAYMENT DUE		
12/	10/2023		
	OWNER NAME		
MILLER	RICHARD A ET AL		
	PARCEL ID		
T04X270.			
AMOUNT			
DUE			
TRUOMA	0.00		
PAID	<b>0.00</b>		
Bal	_		
Due			

#### TOWN OF READSBORO **TAX YEAR**023-2024

3RD PAYMENT DUE 03/10/2024 OWNER NAME MILLER RICHARD A ET AL PARCEL ID T04X270. AMOUNT DUE AMOUNT 0.00 PAID Bal Due

# 4TH PAYMENT DUE

4111 I AIMBNI DOB			
05/10/2024			
WNER NAME			
ICHARD A ET AL			
PARCEL ID			
•			
0.00			
0.00			
,			









# TOWN OF READSBORO

## PO BOX 187

### READSBORO VT 05350 clerk@readsborovt.org (802) 423-5405

Turn over to the new owner if you have sold this property.

PARCEL ID	BILL DATE	TAX YEAR
T23X651.	07/18/2023	2023-2024

TAXES UNPAID AFTER THE DUE DATE ARE DELINQUENT. MAXIMUM INTEREST AS ALLOWED BY LAW WILL BE CHARGED IN ADDITION TO A COLLECTORS FEE OF 8%. YOUR COOPERATION IS GREATLY APPRECIATED.

Description: LAND Location: KING HILL RD

cation: KING HILL RD

TAX BILL

MINARDI MARLENE
26 BELLECLAIRE AVE
LONGMEADOW MA 01106

 SPAN # 513-161-10974
 SCL CODE: 161

 TOTAL PARCEL ACRES
 7.09

FOR INCOME TAX PURPOSES

ASSESSED V	ALUE		NONHOMESTEAD
REAL	34,200		34,200
TOTAL TAXABLE VALUE	34,200		34,200
	*		. ,
GRAND LIST VALUES	342.00		342.00
MUNICIPAL 1	TAXES	EDUCA!	TION TAXES

	MUNICIPAL TAXE	S				EDUCATION TAXES	$\overline{}$
TAX RATE NAME		GRAND LIST =	TAXES	TAX RAT	E NAME		TAXES
Municipal Local Agreement	1.0189 0.0103	x342.00= x342.00=	348.47 3.52	NONHOMES	read edu	DUCATION 1.4391 x342.00=	492.17
						everse side for education ce calculation information.	
				Pay	ments	TOTAL EDUCATION TAX	492.17
				1 0	9/10/202	EDUCATION STATE PAYMENT EDUCATION NET TAX DUE	
				2 1	2/10/202	TAX SUMMARY	
						Municipal + Education	
	TOTAL MUNICI	DAT. TAY	351.99	3 0	3/10/202	TOTAL TAX	844.16
MU	JNICIPAL STATE		231.33	4 n	5/10/202	TOTAL STATE PAYMENT	
	MUNICIPAL NET			- 0	)/10/202	TOTAL NET TAX DUE	

#### DETACH THE STUBS BELOW AND RETURN WITH YOUR PAYMENT

# TOWN OF READSBORO TAX YEAR 023-2024

1ST	PAYMENT DUE
09/	10/2023
(	OWNER NAME
MINARDI	MARLENE
	PARCEL ID
T23X651.	
TOUOMA	
DUE	
TUNOMA	75.86
PAID	75.00
Bal	
Due	

# TOWN OF READSBORO

TAX YEAR 023-2024

2ND PAYMENT DUE

2ND	PAYMEN	T DUE
12/	10/2023	
	OWNER N	AME
MINARDI	I MARLENE	
	PARCEL	ID
T23X651	1.	
AMOUNT		
DUE		
AMOUNT		0.00
PAID		<b>0.00</b>
Bal		
Due		

# TOWN OF READSBORO TAX YEAR023-2024

3RI	PAYMEN	T DUE
03.	/10/2024	l
	OWNER N	AME
MINARDI	MARLENE	
	PARCEL	ID
T23X65	1.	
AMOUNT		
DUE		
AMOUNT		0.00
PAID		0.00
Bal		
Due		
_		

# TOWN OF READSBORO TAX YEAR 2023-2024

4TH	I PAYMEN	T DUE
05	/10/2024	1
(	OWNER NA	ME
MINARDI	MARLENE	
	PARCEL	ID
T23X651	•	
AMOUNT		
DUE		
AMOUNT		0.00
PAID		0.00
Bal		
Due		









# TOWN OF READSBORO

### PO BOX 187

### READSBORO VT 05350 clerk@readsborovt.org (802) 423-5405

Turn over to the new owner if you have sold this property.

PARCEL ID	BILL DATE	TAX YEAR
T14X060.	07/18/2023	2023-2024

TAXES UNPAID AFTER THE DUE DATE ARE DELINQUENT. MAXIMUM INTEREST AS ALLOWED BY LAW WILL BE CHARGED IN ADDITION TO A COLLECTORS FEE OF 8%. YOUR COOPERATION IS GREATLY APPRECIATED.

Description: LAND & CAMP Location: BOSLEY HILL RD

TAX BILL

MONROE MICHAEL RYAN MONROE MELISSA ANN

55 DONEGAL CIRCLE

CENTERVILLE MA 02632-0000

SPAN # 513-161-10884 SCL CODE: 161 TOTAL PARCEL ACRES 10.24

FOR INCOME TAX PURPOSES

	ASSESSED VA	LUE				NONHOMESTEAD	
REAL		110,600				110,600	
TOTAL TAXABLE	VALUE	110,600				110,600	
GRAND LIST	VALUES	1,106.00				1,106.00	
	MUNICIPAL T	AXES			EDUCATIO	N TAXES	
TAX RATE NAME	TAX RATE	x GRAND LIST =	TAXES	TAX RATE NAME	TAX RATE	x GRAND LIST =	TAXES
Municipal Local Agreement	1.0189 0.0103	x1,106.00= x1,106.00=	1,126.89	NONHOMESTEAD EDUCATION	1.4391	x1,106.00=	1,591.64
notar rigrocment	0.0103	11,100.00	11.00	nomental about 10N	1.4391	A1,100.00=	1,391.04

MUNICIPAL TAXES							EDUCATION TAXES
TAX RATE NAME	TAX RATE	x GRAND LIST	= TAXES	TAX	RATE	NAME	TAX RATE x GRAND LIST = TAXES
Municipal Local Agreement	1.0189 0.0103	x1,106.00 x1,106.00			OMESTE.	AD EDU	UCATION 1.4391 x1,106.00= 1,591.64
							verse side for education e calculation information.
					Payme	nts	TOTAL EDUCATION TAX 1,591.64
				1	09/	10/202	23 EDUCATION STATE PAYMENT
							EDUCATION NET TAX DUE
				2	12/	10/202	TAX SUMMARY
							Municipal + Education
	MOMBT MINI	ICIPAL TAX	1,138.28	3	03/	10/202	TOTAL TAX 2,729.92
мт	TOTAL MUNI UNICIPAL STA		1,130.20	1			TOTAL STATE PAYMENT
I I	MUNICIPAL NE			4	05/	10/202	TOTAL NET TAX DUE
	MONICIPAL NE	II IAN DOE					)

#### DETACH THE STUBS BELOW AND RETURN WITH YOUR PAYMENT

#### TOWN OF READSBORO **TAX YEAR** 023-2024

$\overline{}$					
1ST	PAYMENT DUE				
09/10/2023					
(	OWNER NAME				
MONROE M	ICHAEL RYAN				
	PARCEL ID				
T14X060.					
AMOUNT					
DUE					
TUNOMA	0.00				
PAID	0.00				
Bal					
Due					

#### TOWN OF READSBORO TAX YEAR 023-2024

2NE	PAYMENT DUE				
12/10/2023					
	OWNER NAME				
MONROE MICHAEL RYAN					
PARCEL ID					
T14X060.					
AMOUNT					
DUE					
TRUOMA	0.00				
PAID					
Bal					
Due					

#### TOWN OF READSBORO **TAX YEAR**023-2024

3RI	PAYMENT DUE			
03/10/2024				
	OWNER NAME			
MONROE	MICHAEL RYAN			
	PARCEL ID			
T14X06	0.			
AMOUNT				
DUE				
AMOUNT	0.00			
PAID	0.00			
Bal				
Due				

4TH	PAYM	ENT	DUE	`
05	/10/2	024		
C	WNER	NAME	2	
MONROE M	ICHAEL	RYAN		
	PARCE	L ID	)	
T14X060				
AMOUNT				
DUE				
AMOUNT			0.00	
PAID			0.00	
Bal				
Due				
•	•			











# TOWN OF READSBORO

### PO BOX 187

### READSBORO VT 05350 clerk@readsborovt.org (802) 423-5405

Turn over to the new owner if you have sold this property.

PARCEL ID	BILL DATE	TAX YEAR
ALPS020.420	07/18/2023	2023-2024

TAXES UNPAID AFTER THE DUE DATE ARE DELINQUENT. MAXIMUM INTEREST AS ALLOWED BY LAW WILL BE CHARGED IN ADDITION TO A COLLECTORS FEE OF 8%. YOUR COOPERATION IS GREATLY APPRECIATED.

Description: LAND

Location: OLD TOWN ROAD

TAX BILL

MONTICUP ROBERT L. 526 2ND AVENUE TROY NY 12182-2713 SPAN # 513-161-10795 SCL CODE: 161 TOTAL PARCEL ACRES 4.60

FOR INCOME TAX PURPOSES

ASSESSED VA	LUE		NONHOMESTEAD
REAL	11,600		11,600
TOTAL TAXABLE VALUE	11,600		11,600
	,		11,000
GRAND LIST VALUES	116.00		116.00
MUNICIPAL T	AXES	E	OUCATION TAXES

	MUNICIPAL T.	AXES							EDUCA	TION	TAXE	S		$\overline{}$
TAX RATE NAME	TAX RATE	x GRAND	LIST =	TAXES	TAX	RATE	NAME		TAX RA	TE 2	K GRA	ND LIST	=	TAXES
Municipal Local Agreement	1.0189 0.0103		16.00= 16.00=	118.19 1.19		OMESTE	AD EDU	JCATION	1.4	1391		x116.00	=	166.94
								erse side calculati						
						Payme	ents	T	OTAL E	DUCA	TION	TAX		166.94
					1	09/	10/202	3 EDUCA	TION S	TATE	PAY	MENT		
								EDU	CATION	NET	TAX	DUE		
					2	12/	10/202	3		ΠΑ	X SU	MMARY		
									Mun:	icip	al +	Educa	ation	
				119.38	3	03/	10/202	4	Т	OTAL	TAX			286.32
3.07	TOTAL MUNI			119.38	_			TOTAL	STATE	PAY	MENT			
	JNICIPAL STA				4	05/	10/202	4	AL NET					
	MUNICIPAL NE	ET TAX D	UE					101.	WT NEI	LAA	DOE			

#### DETACH THE STUBS BELOW AND RETURN WITH YOUR PAYMENT

#### TOWN OF READSBORO **TAX YEAR** 023-2024

$\overline{}$		$\overline{}$
1ST	PAYMENT	DUE
09/1	10/2023	
(	WNER NAM	E
MONTICUP	ROBERT L.	
]	PARCEL II	)
ALPS020.	420	
AMOUNT		
DUE		
TUNOMA		0.00
PAID		0.00
Bal		
Due		,

#### TOWN OF READSBORO TAX YEAR 023-2024

2NE	PAYMENT DUE				
12/10/2023					
	OWNER NAME				
MONTICUP ROBERT L.					
PARCEL ID					
ALPS020.420					
AMOUNT					
DUE					
TRUOMA	0.00				
PAID					
Bal					
Due					

#### TOWN OF READSBORO **TAX YEAR**023-2024

3RI	PAYMENT DUE
03,	/10/2024
	OWNER NAME
MONTICU	P ROBERT L.
	PARCEL ID
ALPS02	0.420
AMOUNT	
DUE	
AMOUNT	0.00
PAID	0.00
Bal	
Due	

4TH	PAYMENT	DUE `
05	/10/2024	
C	WNER NAM	<u>c</u>
MONTICUP	ROBERT L.	
	PARCEL II	)
ALPS020	.420	
AMOUNT		
DUE		
AMOUNT		0.00
PAID		0.00
Bal		
Due		







# TOWN OF READSBORO

### PO BOX 187

### READSBORO VT 05350 clerk@readsborovt.org (802) 423-5405

Turn over to the new owner if you have sold this property.

PARCEL ID	BILL DATE	TAX YEAR
ALPS020.170	07/18/2023	2023-2024

TAXES UNPAID AFTER THE DUE DATE ARE DELINQUENT. MAXIMUM INTEREST AS ALLOWED BY LAW WILL BE CHARGED IN ADDITION TO A COLLECTORS FEE OF 8%. YOUR COOPERATION IS GREATLY APPRECIATED.

Description: LAND Location: OBERDORF RD

TAX BILL

MONTY MICHAEL MONTY SHALINA 11 MOORE ST.

MANCHESTER CT 06040

SPAN # 513-161-10828 SCL CODE: 161 TOTAL PARCEL ACRES 1.10

FOR INCOME TAX PURPOSES

ASSESSED VA	LUE	NONHOMESTEAD
REAL	12,200	12,200
TOTAL TAXABLE VALUE	12,200	12,200
GRAND LIST VALUES	122.00	122.00

$\succeq$	VIIVITATENT MI	VEO						757	TTO A DITO	T MASS	~	$\longrightarrow$
(	MUNICIPAL TA								DUCATIO			
TAX RATE NAME	TAX RATE	x GRAND	LIST =	TAXES	TAX	RATE	NAME	TAX	RATE	x GRA	ND LIST =	TAXES
Municipal	1.0189	x1:	22.00=	124.29								
Local Agreement	0.0103	x1:	22.00=	1.26	NONH	OMESTE	AD EDU	JCATION	1.4391		x122.00=	175.57
								erse side for calculation				
						Payme	nts	TOTA	L EDUC	ATION	TAX	175.57
					1	09/	10/202	3 EDUCATIO	N STAT	E PAY	MENT	
						,	,		ION NE	T TAX	DUE	
					2	12/	10/202	:3	Į.	AX SU	MMARY	
								M	unici	pal +	Education	
				105 55	3	03/	10/202	4	TOTA	L TAX		301.12
	TOTAL MUNI			125.55				TOTAL ST	מם שידעי	VMENT	1	
M	UNICIPAL STAT	E PAYME	NT		4	05/	10/202	4				
	MUNICIPAL NE	TAX D	UE					TOTAL	NET TA	X DUE	1	

#### DETACH THE STUBS BELOW AND RETURN WITH YOUR PAYMENT

#### TOWN OF READSBORO **TAX YEAR** 023-2024

<b>1ST</b>	PAYMENT	DUE
09/	10/2023	
(	OWNER NAM	Æ
MONTY M	IICHAEL	
	PARCEL I	D
ALPS020.	170	
AMOUNT		
DUE		
TUNOMA		0.00
PAID		0.00
Bal		
Due		

#### TOWN OF READSBORO **TAX YEAR** 023-2024

2NE	PAYMENT	DUE
12/	10/2023	
	OWNER NAM	Œ
MONTY	MICHAEL	
	PARCEL I	D
ALPS020	0.170	
AMOUNT		
DUE		
AMOUNT		0.00
PAID		
Bal		
Due		

#### TOWN OF READSBORO **TAX YEAR**023-2024

0/202 WNER 1		Œ		
	NAM	Œ		
CHAEL				
PARCEI	. I	D		
ALPS020.170				
		0.00		
		0.00		
		PARCEL I		

<b>4</b> TH	PAYMENT	DUE				
05.	05/10/2024					
C	WNER NAM	2				
MONTY M	ICHAEL					
	PARCEL II	)				
ALPS020.170						
AMOUNT						
DUE						
TUOMA		0.00				
PAID		0.00				
Bal						
Due						











# TOWN OF READSBORO

### PO BOX 187

### READSBORO VT 05350 clerk@readsborovt.org (802) 423-5405

Turn over to the new owner if you have sold this property.

3,385.82

PARCEL ID	BILL DATE	TAX YEAR
VEMN516.	07/18/2023	2023-2024

TAXES UNPAID AFTER THE DUE DATE ARE DELINQUENT. MAXIMUM INTEREST AS ALLOWED BY LAW WILL BE CHARGED IN ADDITION TO A COLLECTORS FEE OF 8%. YOUR COOPERATION IS GREATLY APPRECIATED.

Description: LAND & DWELLING Location: 236 EAST MAIN ST

TAX BILL

MOORE DOUGLAS & CAROL PO BOX 114 READSBORO VT 05350

SPAN # 513-161-10548 SCL CODE: 161 TOTAL PARCEL ACRES 5.80 HOUSESITE VALUE 143,900 HOUSESITE EDUCATION TAX 1,904.80 HOUSESITE MUNICIPAL TAX 1,481.02 HOUSESITE TOTAL TAX

HOUSESITE TAX INFORMATION

FOR INCOME TAX PURPOSES

	ASSESSED VA	LUE		HOMESTEA	D.	
REAL		151,500		151,500		
TOTAL TAXABLE	VALUE	151,500		151,500		
GRAND LIST	VALUES	1,515.00		1,515.00		
TAX RATE NAME	MUNICIPAL TA TAX RATE	XES x GRAND LIST =	TAXES	TAX RATE NAME	EDUCATION TAXES  TAX RATE x GRAND LIST =	TAXES
Municipal Local Agreement	1.0189 0.0103	x1,515.00= x1,515.00=	1,543.63 15.60	See rever	se side for education	2,005.41
				Payments 1 09/10/2023	TOTAL EDUCATION TAX EDUCATION STATE PAYMENT EDUCATION NET TAX DUE	2,005.41
				2 12/10/2023	TAX SUMMARY Municipal + Education	on
М	TOTAL MUNI JNICIPAL STAT MUNICIPAL NE	E PAYMENT	1,559.23	3 03/10/2024 4 05/10/2024	TOTAL TAX  TOTAL STATE PAYMENT  TOTAL NET TAX DUE	3,564.64

#### DETACH THE STUBS BELOW AND RETURN WITH YOUR PAYMENT

#### TOWN OF READSBORO **TAX YEAR** 023-2024

$\overline{}$						
1ST	PAYMENT DUE					
09/	09/10/2023					
(	OWNER NAME					
MOORE DO	UGLAS & CAROL					
	PARCEL ID					
VEMN516.						
AMOUNT						
DUE						
TUNOMA	0.00					
PAID	0.00					
Bal						
Due	,					

#### TOWN OF READSBORO **TAX YEAR** 023-2024

2NE	PAYMENT DUE					
12/	12/10/2023					
	OWNER NAME					
MOORE I	OOUGLAS & CAROL					
	PARCEL ID					
VEMN51	5.					
AMOUNT						
DUE						
AMOUNT	0.00					
PAID						
Bal						
Due						

#### TOWN OF READSBORO **TAX YEAR**023-2024

3RI	PAYMENT DUE					
03.	/10/2024					
	OWNER NAME					
MOORE D	OUGLAS & CAROL					
	PARCEL ID					
VEMN51	VEMN516.					
AMOUNT						
DUE						
AMOUNT	0.00					
PAID	0.00					
Bal						
Due						

<b>4</b> TH	PAYMENT DUE							
05,	05/10/2024							
C	WNER NAME							
MOORE DO	MOORE DOUGLAS & CAROL							
	PARCEL ID							
VEMN516.	VEMN516.							
TRUOMA								
DUE								
AMOUNT	0.00							
PAID	0.00							
Bal								
Due								











# TOWN OF READSBORO

### PO BOX 187

### READSBORO VT 05350 clerk@readsborovt.org (802) 423-5405

Turn over to the new owner if you have sold this property.

2,727.00

PARCEL ID	BILL DATE	TAX YEAR
T16X650.	07/18/2023	2023-2024

TAXES UNPAID AFTER THE DUE DATE ARE DELINQUENT. MAXIMUM INTEREST AS ALLOWED BY LAW WILL BE CHARGED IN ADDITION TO A COLLECTORS FEE OF 8%. YOUR COOPERATION IS GREATLY APPRECIATED.

HOUSESITE TOTAL TAX

Description: LAND & DWELLING Location: 952 SHIPPEE HILL RD

TAX BILL

MOORE JOHN F. 952 SHIPPEE ROAD READSBORO VT 05350

HOUSESITE TAX INFORMATION SPAN # 513-161-10470 SCL CODE: 161 TOTAL PARCEL ACRES 1.20 HOUSESITE VALUE 115,900 HOUSESITE EDUCATION TAX 1,534.17 HOUSESITE MUNICIPAL TAX 1,192.83

FOR INCOME TAX PURPOSES

	ASSESSED VA	LUE		HOMESTEA	AD.	
REAL		115,900		115,900		
TOTAL TAXABL	-	115,900		115,900		
GRAND LIST	' VALUES	1,159.00		1,159.00		
TAX RATE NAME	MUNICIPAL T. TAX RATE	AXES x GRAND LIST =	TAXES	TAX RATE NAME	EDUCATION TAXES  TAX RATE x GRAND LIST =	TAXES
Municipal Local Agreement	1.0189 0.0103	x1,159.00= x1,159.00=	1,180.89 11.94	See rever	ON 1.3237 x1,159.00=  rese side for education calculation information.	1,534.17
				Payments 1 09/10/2023	TOTAL EDUCATION TAX EDUCATION STATE PAYMENT EDUCATION NET TAX DUE	1,534.17
				2 12/10/2023 3 03/10/2024	TAX SUMMARY Municipal + Education	on
	TOTAL MUNI MUNICIPAL STAT MUNICIPAL NE	TE PAYMENT	1,192.83		TOTAL TAX  TOTAL STATE PAYMENT  TOTAL NET TAX DUE	2,727.00

#### DETACH THE STUBS BELOW AND RETURN WITH YOUR PAYMENT

#### TOWN OF READSBORO **TAX YEAR** 023-2024

_	
1ST	PAYMENT DUE
09/	10/2023
(	OWNER NAME
MOORE JO	HN F.
	PARCEL ID
T16X650.	
AMOUNT	
DUE	
TRUOMA	0.00
PAID	0.00
Bal	
Due	l ,

#### TOWN OF READSBORO **TAX YEAR** 023-2024

2NE	PAYMENT DUE
12/	10/2023
	OWNER NAME
MOORE 3	JOHN F.
	PARCEL ID
T16X650	).
AMOUNT	
DUE	
AMOUNT	0.00
PAID	
Bal	_
Due	

#### TOWN OF READSBORO **TAX YEAR**023-2024

301	PAYMENT DUE
JRI	J FAIRMAI DUE
03.	/10/2024
	OWNER NAME
MOORE J	OHN F.
	PARCEL ID
T16X65	0.
AMOUNT	
DUE	
AMOUNT	0.00
PAID	0.00
Bal	
Due	

4TH	PAYN	<b>ÆNT</b>	DUE	`
05.	/10/2	024		
C	WNER	NAM	E	
MOORE JO	HN F.			
	PARCE	EL II	D	
T16X650.				
AMOUNT				
DUE				
AMOUNT			0.00	
PAID			0.00	
Bal				
Due				











# TOWN OF READSBORO

#### PO BOX 187

### READSBORO VT 05350 clerk@readsborovt.org (802) 423-5405

Turn over to the new owner if you have sold this property.

 PARCEL ID
 BILL DATE
 TAX YEAR

 ALPS020.160
 07/18/2023
 2023-2024

TAXES UNPAID AFTER THE DUE DATE ARE DELINQUENT. MAXIMUM INTEREST AS ALLOWED BY LAW WILL BE CHARGED IN ADDITION TO A COLLECTORS FEE OF 8%. YOUR COOPERATION IS GREATLY APPRECIATED.

Description: LAND & DWELLING Location: 516 OBERDORF RD

TAX BILL

MOODE MICUAEL

MOORE MICHAEL
MOORE KELLI
7 DOUGLAS STREET

PORT JEFFERSON STATION NY 11776

SPAN # 513-161-10546 SCL CODE: 161
TOTAL PARCEL ACRES 3.60

FOR INCOME TAX PURPOSES

ASSESSED	VALUE	NONHOMESTEAD
REAL	176,300	176,300
TOTAL TAXABLE VALUE	176,300	176,300
GRAND LIST VALUES	1,763.00	1,763.00

GRAND LIST	VALUES	Ι, ,	763.00									-	1, /03	.00	_
	MUNICIPAL T	AXES							ED	UCATI	I NO	AXES			
TAX RATE NAME	TAX RATE	x GRAND	LIST =	TAXES	TAX	RATE	NAME		TAX	RATE	x	GRANI	LIST	=	TAXES
Municipal	1.0189	x1,7	63.00=	1,796.31											
Local Agreement	0.0103	x1,7	63.00=	18.16	NONH	OMESTE.	AD EDUC	CATION		1.4391	L	x1,	763.00	=	2,537.13
								erse sid calcula				١.			
						Payme	nts		TOTA	L EDU	CAT	ION :	TAX		2,537.13
					1	09/	10/2023	EDUC	CATIO	N STA	TE	PAYM	ENT		
								EI	DUCAT	ION N	ET	TAX I	DUE		
					2	12/	10/2023	3		-	ľAX	SUM	MARY		
									M	unic	ipa.	1 + 1	Educa	ation	
					3	03/	10/2024	l	_	TOT					4,351.60
	TOTAL MUN			1,814.47				TOT 7	AL ST	מידים א	7. VM	ENT			,
1	MUNICIPAL STA	TE PAYME	ENT		4	05/	10/2024	1							
	MUNICIPAL N	ET TAX D	UE					TO	OTAL 1	NET T	ΆX	DUE			

#### DETACH THE STUBS BELOW AND RETURN WITH YOUR PAYMENT

# TOWN OF READSBORO TAX YEAR 023-2024

		$\overline{}$
1ST	PAYMENT	DUE
09/	10/2023	
(	OWNER NAM	E
MOORE MI	CHAEL	
	PARCEL II	)
ALPS020.	160	
AMOUNT		
DUE		
TUNOMA		0.00
PAID		0.00
Bal		
Due		

# TOWN OF READSBORO TAX YEAR 023-2024

2NE	PAYMENT DUE
12/	10/2023
	OWNER NAME
MOORE N	MICHAEL
	PARCEL ID
ALPS020	0.160
AMOUNT	
DUE	
AMOUNT	0.00
PAID	0:00
Bal	
Due	,

# TOWN OF READSBORO TAX YEAR023-2024

3RI	PAYMENT DUE		
03/10/2024			
OWNER NAME			
MOORE M	ICHAEL		
	PARCEL ID		
ALPS02	0.160		
AMOUNT			
DUE			
AMOUNT	0.00		
PAID	0.00		
Bal			
Due			

<b>4</b> TH	PAYMENT	DUE `	
05/10/2024			
	OWNER NAME		
MOORE MICHAEL			
	PARCEL I	D	
ALPS020	ALPS020.160		
AMOUNT			
DUE			
AMOUNT		0.00	
PAID		0.00	
Bal			
Due			









# TOWN OF READSBORO

#### PO BOX 187

### READSBORO VT 05350 clerk@readsborovt.org (802) 423-5405

Turn over to the new owner if you have sold this property.

BILL DATE | TAX YEAR PARCEL ID T07X801. 07/18/2023 2023-2024

TAXES UNPAID AFTER THE DUE DATE ARE DELINQUENT. MAXIMUM INTEREST AS ALLOWED BY LAW WILL BE CHARGED IN ADDITION TO A COLLECTORS FEE OF 8%. YOUR COOPERATION IS GREATLY APPRECIATED.

Description: LAND & DWELLING Location: 283 GOLD MINE RD

TAX BILL

MOORE, ADAM 207 GOLDMINE ROAD READSBORO VT 05350

HOUSESITE TAX INFORMATION SPAN # 513-161-10873 SCL CODE: 161 TOTAL PARCEL ACRES 14.50 HOUSESITE VALUE 185,800 HOUSESITE EDUCATION TAX 2,459.43 HOUSESITE MUNICIPAL TAX 1,912.25 HOUSESITE TOTAL TAX 4,371.68

FOR INCOME TAX PURPOSES

	ASSESSED VA	LUE		HOMESTE	AD
REAL		208,100		208,100	
TOTAL TAXABI	LE VALUE	208,100		208,100	
GRAND LIS	T VALUES	2,081.00		2,081.00	
TAX RATE NAME	MUNICIPAL T TAX RATE	AXES x GRAND LIST =	TAXES	TAX RATE NAME	EDUCATION TAXES  TAX RATE ** GRAND LIST = TAXES
± ,		x2,081.00= x2,081.00=	2,120.31 21.43	See reve	rse side for education
				Payments 1 09/10/2023	TOTAL EDUCATION TAX 2,754.62 EDUCATION STATE PAYMENT EDUCATION NET TAX DUE
				2 12/10/2023	Municipal + Education
	TOTAL MUNI MUNICIPAL STA MUNICIPAL NE		2,141.74	3 03/10/2024 4 05/10/2024	TOTAL TAX 4,896.36  TOTAL STATE PAYMENT

#### DETACH THE STUBS BELOW AND RETURN WITH YOUR PAYMENT

#### TOWN OF READSBORO **TAX YEAR** 023-2024

1ST PAYMENT DUE			
09/10/2023			
(	OWNER NAM	Œ	
MOORE, ADAM			
PARCEL ID			
T07X801.			
AMOUNT			
DUE			
TUNOMA		0.00	
PAID		0.00	
Bal			
Due			

#### TOWN OF READSBORO **TAX YEAR** 023-2024

2NE	PAYMENT DUE	
12/10/2023		
	OWNER NAME	
MOORE,	ADAM	
	PARCEL ID	
T07X801.		
AMOUNT		
DUE		
AMOUNT	0.00	
PAID		
Bal		
Due		

#### TOWN OF READSBORO TAX YEAR023-2024

PAYMENT DUE			
03/10/2024			
OWNER NAME			
ADAM			
PARCEL ID			
1.			
0.00			
0.00			

<b>4</b> TH	PAYMENT	r DUE '
05/10/2024		
C	WNER NAI	ME
MOORE, A	DAM	
	PARCEL 1	[D
T07X801.		
AMOUNT		
DUE		
AMOUNT		0.00
PAID		0.00
Bal		
Due		









## TOWN OF READSBORO

## PO BOX 187

## READSBORO VT 05350 clerk@readsborovt.org (802) 423-5405

Turn over to the new owner if you have sold this property.

PARCEL ID	BILL DATE	TAX YEAR
T06X150.	07/18/2023	2023-2024

TAXES UNPAID AFTER THE DUE DATE ARE DELINQUENT. MAXIMUM INTEREST AS ALLOWED BY LAW WILL BE CHARGED IN ADDITION TO A COLLECTORS FEE OF 8%. YOUR COOPERATION IS GREATLY APPRECIATED.

Description: LAND & CAMP Location: CASE LANE

TAX BILL

MORENO PATRICK 90 PIGEON HILL RD WINDSOR CT 06095 SPAN # 513-161-10737 SCL CODE: 161 TOTAL PARCEL ACRES 8.65

FOR INCOME TAX PURPOSES

ASSESSED VAI	UE	NONHOMESTEAD
REAL	53,600	53,600
TOTAL TAXABLE VALUE	53,600	53,600
GRAND LIST VALUES	536.00	536.00
MUNICIPAL TA	XES	EDUCATION TAXES

MUNICIPAL TAXES									EDU	CATIO	N TAXI	S		
TAX RATE NAME	TAX RATE	x GRAND	LIST =	TAXES	TAX	RATE	NAME		TAX	RATE	x GR	AND LI	ST =	TAXES
Municipal Local Agreement	1.0189 0.0103		36.00= 36.00=	546.12 5.52		OMESTE	AD EDU	JCATION		1.4391		x536.	00=	771.36
								erse side calculat						
						Payme	nts		'OTAL	EDUC	ATIO	XAT I		771.36
					1	09/	10/202			STAT				
					2	12/	10/202	3	77			JMMAR		<b>-</b>
	TOTAL MUNI	CIPAL T	AX	551.64	3	03/	10/202	4	Ι <u>ν</u> (e		L TAX		catio	1,323.00
тм	UNICIPAL STAT	TE PAYME	NT		4	05/	10/202	TOTAI	STA	TE PA	YMEN'	ľ		
	MUNICIPAL NE	TAX D	UE			30,			CAL N	ET TA	X DUI	E		

#### DETACH THE STUBS BELOW AND RETURN WITH YOUR PAYMENT

### TOWN OF READSBORO **TAX YEAR** 023-2024

_		
1ST	PAYMENT	DUE
09/1	10/2023	
(	OWNER NAM	Œ
MORENO P	ATRICK	
:	PARCEL II	<b>)</b>
T06X150.		
AMOUNT		
DUE		
TUNOMA		0.00
PAID		
Bal		
Due		

### TOWN OF READSBORO **TAX YEAR** 023-2024

2NE	PAYMENT	DUE
12/	10/2023	
	OWNER NAM	Œ
MORENO	PATRICK	
	PARCEL I	D
T06X150	).	
AMOUNT		
DUE		
AMOUNT		0.00
PAID		0.00
Bal		•
Due		

### TOWN OF READSBORO **TAX YEAR**023-2024

PAYMENT DUE							
03/10/2024							
OWNER NAME							
PATRICK							
PARCEL ID							
0.							
0.00							
0.00							

<b>4</b> TH	PAYMENT DUE						
05/10/2024							
C	WNER NAME						
MORENO P	ATRICK						
	PARCEL ID						
T06X150.	•						
AMOUNT							
DUE							
AMOUNT	0.00						
PAID	0.00						
Bal							
Due	_						









## TOWN OF READSBORO

## PO BOX 187

## READSBORO VT 05350 clerk@readsborovt.org (802) 423-5405

Turn over to the new owner if you have sold this property.

 PARCEL ID
 BILL DATE
 TAX YEAR

 VJRV918.
 07/18/2023
 2023-2024

TAXES UNPAID AFTER THE DUE DATE ARE DELINQUENT. MAXIMUM INTEREST AS ALLOWED BY LAW WILL BE CHARGED IN ADDITION TO A COLLECTORS FEE OF 8%. YOUR COOPERATION IS GREATLY APPRECIATED.

Description: LAND & DWELLING Location: 176 JARVIS HILL RD

TAX BILL

TOTAL PAR

 SPAN # 513-161-10550
 SCL CODE: 161

 TOTAL PARCEL ACRES
 0.16

MORUZZI JAMES G TRUST C/O LORI A HOYT 313 CROSSOVER RD BENNINGTON VT 05201

FOR INCOME TAX PURPOSES

ASSESSED	VALUE	NONHOMESTEAD
REAL	117,300	117,300
TOTAL TAXABLE VALUE	117,300	117,300
GRAND LIST VALUES	1,173.00	1,173.00

MUNICIPAL TAXES								EL	UCATIO	N TAXE	S	
TAX RATE NAME	TAX RATE	x GRAND	LIST =	TAXES	TAX	RATE	NAME	TAX	RATE	x GRA	ND LIST	= TAXES
Municipal Local Agreement	1.0189 0.0103		73.00= 73.00=	1,195.14 12.08		OMESTE	AD EDU	CATION	1.4391	х	1,173.00=	1,688.06
								erse side for calculation :				
						Payme	nts	TOTA	L EDUC	CATION	TAX	1,688.06
					1	09/1	10/202	3 EDUCATIO EDUCAT				
					2	12/	10/202				MMARY	
				1 007 00	3	03/1	10/202			pal + L TAX	Educa	<b>tion</b> 2,895.28
м	TOTAL MUNI UNICIPAL STAT			1,207.22	4			TOTAL ST	ATE PA	YMENT	•	•
M	MUNICIPAL NE				4	05/1	10/202	TOTAL	NET T	X DUE	ł	

#### DETACH THE STUBS BELOW AND RETURN WITH YOUR PAYMENT

# TOWN OF READSBORO TAX YEAR 023-2024

1ST	PAYMENT DUE						
09/2	09/10/2023						
(	OWNER NAME						
MORUZZI JAMES G TRUST							
	PARCEL ID						
VJRV918.							
AMOUNT							
DUE							
THUOMA	0.00						
PAID	0.00						
Bal							
Due							

# TOWN OF READSBORO TAX YEAR 023-2024

2NE	PAYMENT DUE
12/	10/2023
	OWNER NAME
MORUZZI	JAMES G TRUST
	PARCEL ID
VJRV918	3.
AMOUNT	
DUE	
TRUOMA	0.00
PAID	0.00
Bal	_
Due	

## TOWN OF READSBORO TAX YEAR023-2024

( 3RI	PAYMENT DUE
03,	/10/2024
	OWNER NAME
MORUZZI	JAMES G TRUST
	PARCEL ID
VJRV91	8.
AMOUNT	
DUE	
AMOUNT	0.00
PAID	0.00
Bal	
Due	

<b>4</b> TH	PAYMENT DUE
05	/10/2024
	WNER NAME
MORUZZI	JAMES G TRUST
	PARCEL ID
VJRV918	•
AMOUNT	
DUE	
AMOUNT	0.00
PAID	0.00
Bal	
Due	









## TOWN OF READSBORO

## PO BOX 187

## READSBORO VT 05350 clerk@readsborovt.org (802) 423-5405

Turn over to the new owner if you have sold this property.

BILL DATE	TAX YEAR
07/18/2023	2023-2024
	<b>BILL DATE</b> 07/18/2023

TAXES UNPAID AFTER THE DUE DATE ARE DELINQUENT. MAXIMUM INTEREST AS ALLOWED BY LAW WILL BE CHARGED IN ADDITION TO A COLLECTORS FEE OF 8%. YOUR COOPERATION IS GREATLY APPRECIATED.

Description: LAND Location: DAUBNEY DR

TAX BILL

MOUL EARL

2550 KURN HATTIN ROAD

PUTNEY VT 05346

SPAN # 513-161-10990 SCL CODE: 161 TOTAL PARCEL ACRES 14.20

FOR INCOME TAX PURPOSES

ASSESSEI	VALUE		NONHOMESTEAD
REAL	24,700		24,700
TOTAL TAXABLE VALUE	24,700		24,700
GRAND LIST VALUES	247.00		247.00
MUNICIP	AL TAXES		EDUCATION TAXES
TAX RATE NAME TAX R	ATE x GRAND LIST =	TAXES TAX RATE NAME	TAX RATE x GRAND LIST = TAXES

	MUNICIPAL T.	AXES							EDUCATI	ON TA	XES		$\overline{}$
TAX RATE NAME	TAX RATE	x GRAND	LIST =	TAXES	TAX	RATE	NAME	T	AX RATE	жG	RAND I	LIST =	TAXES
Municipal Local Agreement	1.0189 0.0103		47.00= 47.00=	251.64 2.54		OMESTE	AD EDU	JCATION	1.439	1	x24	17.00=	355.46
								erse side fo calculation					
						Payme	nts	TOT	AL EDU	CATI	ON TA	x	355.46
					1	09/	10/202	3 EDUCAT	ON ST	ATE P	AYMEN	T	
								EDUC	TION 1	ET T	AX DU	E	
					2	12/	10/202	3		TAX	SUMMA	ARY	
									Munic	ipal	+ Ec	ducation	
				254 10	3	03/	10/202	4	TOT	AL T	ΑX		609.64
3.07	TOTAL MUNI			254.18	_			TOTAL S	TATE I	AYME	NT		
	NICIPAL STA				4	05/	10/202	4					
	MUNICIPAL NE	T TAX D	OE					TOTAL	NET 1	AA D	OE		

#### DETACH THE STUBS BELOW AND RETURN WITH YOUR PAYMENT

### TOWN OF READSBORO **TAX YEAR** 023-2024

1ST	PAYMENT	DUE
09/	10/2023	
(	OWNER NAM	Œ
MOUL EAR	L	•
	PARCEL II	)
T32X250.	1	
AMOUNT		
DUE		
TOUOMA		0.00
PAID		
Bal		
Due		

### TOWN OF READSBORO **TAX YEAR** 023-2024

2NE	PAYMENT DUE					
12/	12/10/2023					
	OWNER NAME					
MOUL EA	ARL					
	PARCEL ID					
T32X250	T32X250.1					
AMOUNT						
DUE						
AMOUNT	0.00					
PAID	0.00					
Bal	_					
Due						

#### TOWN OF READSBORO **TAX YEAR**023-2024

3RI	PAYMENT DUE
03,	/10/2024
	OWNER NAME
MOUL EA	RL
	PARCEL ID
T32X25	0.1
AMOUNT	
DUE	
AMOUNT	0.00
PAID	0.00
Bal	
Due	

<b>4</b> TH	PAYMENT	DUE
05	/10/2024	
0	WNER NAM	C
MOUL EAR	L	
	PARCEL II	)
T32X250	.1	
AMOUNT		
DUE		
AMOUNT		0.00
PAID		0.00
Bal		
Due		











## TOWN OF READSBORO

PO BOX 187

## READSBORO VT 05350 clerk@readsborovt.org (802) 423-5405

Turn over to the new owner if you have sold this property.

 PARCEL ID
 BILL DATE
 TAX YEAR

 VDP0803.
 07/18/2023
 2023-2024

TAXES UNPAID AFTER THE DUE DATE ARE DELINQUENT. MAXIMUM INTEREST AS ALLOWED BY LAW WILL BE CHARGED IN ADDITION TO A COLLECTORS FEE OF 8%. YOUR COOPERATION IS GREATLY APPRECIATED.

Description: LAND & DWELLING

TAX BILL

Location: 93 DEPOT ST

MURPHY SUSAN B TRUSTEE SUSAN B MURPHY TRUST 93 DEPOT ST

READSBORO VT 05350

HOUSESITE TAX INFORMATION

SPAN # 513-161-10312 SCL CODE: 161

TOTAL PARCEL ACRES 0.20 HOUSESITE VALUE 126,700

HOUSESITE EDUCATION TAX 1,677.13
HOUSESITE MUNICIPAL TAX 1,303.99

HOUSESITE TOTAL TAX 2,981.12

FOR INCOME TAX PURPOSES

VALUE		HOMESTEA	D	
126,700		126,700		
126,700		126,700		
1,267.00		1,267.00		
	TAXES	TAX RATE NAME	EDUCATION TAXES TAX RATE x GRAND LIST =	TAXES
•	,		N 1.3237 x1,267.00=	1,677.13
		tax rate c	alculation information.	1,677.13
		1 09/10/2023	EDUCATION STATE PAYMENT EDUCATION NET TAX DUE	·
		, ., .	TAX SUMMARY  Municipal + Education	າ
STATE PAYMENT	1,303.99	3 03/10/2024 4 05/10/2024	TOTAL TAX -TOTAL STATE PAYMENT TOTAL NET TAX DUE	2,981.12
	126,700 1,267.00 AL TAXES LTE x GRAND LIST = 2189 x1,267.00=	126,700  1,267.00  1,267.00  AL TAXES  TE × GRAND LIST = TAXES  189 x1,267.00= 1,290.94  103 x1,267.00= 13.05  MUNICIPAL TAX  STATE PAYMENT  1,303.99	126,700  126,700  126,700  1,267.00  1,267.00  1,267.00  1,267.00  1,267.00  TAX RATE NAME  13.05  See rever tax rate of tax r	126,700  126,700  1,267.00  1,267.00  1,267.00  1,267.00  1,267.00  1,267.00  1,267.00=

#### DETACH THE STUBS BELOW AND RETURN WITH YOUR PAYMENT

TOWN OF READSBORO
TAX YEAR 023-2024

$\overline{}$	
1ST	PAYMENT DUE
09/	10/2023
(	OWNER NAME
MURPHY S	USAN B TRUSTEE
	PARCEL ID
VDP0803.	
AMOUNT	
DUE	
THUOMA	0.00
PAID	0.00
Bal	
Due	,

TOWN OF READSBORO

TAX YEAR 023-2024

2NE	PAYMENT DUE			
12/	10/2023			
	OWNER NAME			
MURPHY	SUSAN B TRUSTEE			
	PARCEL ID			
VDP0803	VDP0803.			
AMOUNT				
DUE				
TRUOMA	0.00			
PAID	0.00			
Bal				
Due				

TOWN OF READSBORO
TAX YEAR023-2024

3RI	PAYMENT DUE
03.	/10/2024
	OWNER NAME
MURPHY	SUSAN B TRUSTEE
	PARCEL ID
VDP080	3.
AMOUNT	
DUE	
AMOUNT	0.00
PAID	0.00
Bal	
Due	

( 4TH	PAYMENT DUE					
05,	05/10/2024					
C	OWNER NAME					
MURPHY S	USAN B TRUSTEE					
	PARCEL ID					
VDP0803.	•					
AMOUNT						
DUE						
AMOUNT	0.00					
PAID	0.00					
Bal						
Due						









## TOWN OF READSBORO

## PO BOX 187

## READSBORO VT 05350 clerk@readsborovt.org (802) 423-5405

Turn over to the new owner if you have sold this property.

PARCEL ID	BILL DATE	TAX YEAR
VTNL025.	07/18/2023	2023-2024

TAXES UNPAID AFTER THE DUE DATE ARE DELINQUENT. MAXIMUM INTEREST AS ALLOWED BY LAW WILL BE CHARGED IN ADDITION TO A COLLECTORS FEE OF 8%. YOUR COOPERATION IS GREATLY APPRECIATED.

Description: LAND & DWELLING

TAX BILL

Location: 177 TUNNEL ST

MUSKAJ ANDI 41-42 24TH ST #405 LONG ISLAND NY 11101 
 SPAN # 513-161-10228
 SCL CODE: 161

 TOTAL PARCEL ACRES
 0.39

FOR INCOME TAX PURPOSES

ASSESSED V	ALUE	NONHOMESTEAD
REAL	152,000	152,000
TOTAL TAXABLE VALUE	152,000	152,000
GRAND LIST VALUES	1,520.00	1,520.00
MUNICIPAL	TAXES	EDUCATION TAXES

	MUNICIPAL TAXES						EDUCATION TAXES								
TAX RATE NAME	TAX RATE	x GRAND	LIST =	TAXES	TAX	RATE	NAME	T	AX F	RATE	x	GRAN	D LIST	! =	TAXES
Municipal Local Agreement	1.0189 0.0103		20.00= 20.00=	1,548.71 15.66		OMESTE	AD EDU	JCATION	1	.4391		x1	<b>,</b> 520.00	)=	2,187.43
								erse side fo calculation							
						Payme	nts	TO	'AL	EDUC	CAT:	ION	TAX		2,187.43
					1	09/1	10/202	3 EDUCAT:							
					2	12/1	10/202	3	Mass				MARY Educ		
	TOTAL MUNI	CIPAL T	AX	1,564.37	3	03/1	10/202	4	Vei	TOTA	-		Educ		3,751.80
π	UNICIPAL STA	re payme	NT		4	05/1	10/202	TOTAL S	STA:	re P	MYA	ENT			
	MUNICIPAL NE	TAX D	JE			30, 3	,	TOTAL	L NI	ET TA	AX 1	DUE			

#### DETACH THE STUBS BELOW AND RETURN WITH YOUR PAYMENT

# TOWN OF READSBORO TAX YEAR 023-2024

1ST	PAYMENT	DUE					
09/10/2023							
(	OWNER NAME						
MUSKAJ A	NDI						
	PARCEL II	)					
VTNL025.							
AMOUNT							
DUE							
TOUOMA		0.00					
PAID		<b>0.00</b>					
Bal							
Due							

# TOWN OF READSBORO TAX YEAR 023-2024

2NE	PAYMENT DUE						
12/10/2023							
	OWNER NAME						
MUSKAJ	MUSKAJ ANDI						
	PARCEL ID						
VTNL025	5.						
AMOUNT							
DUE							
AMOUNT	0.00						
PAID	0.00						
Bal							
Due							

## TOWN OF READSBORO TAX YEAR023-2024

3RI	PAYMENT DUE
03.	/10/2024
	OWNER NAME
MUSKAJ	ANDI
	PARCEL ID
VTNL02	5.
AMOUNT	
DUE	
AMOUNT	0.00
PAID	0.00
Bal	
Due	

<b>4</b> TH	PAYMENT	DUE '					
05,	/10/2024						
C	OWNER NAME						
MUSKAJ A	NDI						
	PARCEL I	D					
VTNL025.	,						
AMOUNT							
DUE							
AMOUNT		0.00					
PAID		0.00					
Bal		•					
Due							









## TOWN OF READSBORO

## PO BOX 187

## READSBORO VT 05350 clerk@readsborovt.org (802) 423-5405

Turn over to the new owner if you have sold this property.

 PARCEL ID
 BILL DATE
 TAX YEAR

 T23X510.
 07/18/2023
 2023-2024

TAXES UNPAID AFTER THE DUE DATE ARE DELINQUENT. MAXIMUM INTEREST AS ALLOWED BY LAW WILL BE CHARGED IN ADDITION TO A COLLECTORS FEE OF 8%. YOUR COOPERATION IS GREATLY APPRECIATED.

Description: LAND & DWELLING Location: 1260 KING HILL RD

TAX BILL

MUSTO ANTONIO & CYNTHIA J 1260 KING HILL ROAD READSBORO VT 05350 

 SPAN # 513-161-10556
 SCL CODE: 161

 TOTAL PARCEL ACRES
 31.40

FOR INCOME TAX PURPOSES

	ASSESSED VALUE	Ξ				NONHOMESTEAD	
REAL		311,700				311,700	
TOTAL TAXABLE	VALUE	311,700				311,700	
GRAND LIST	VALUES	3,117.00				3,117.00	
	MUNICIPAL TAXE	S			EDUCATI	ON TAXES	
TAX RATE NAME	TAX RATE x	GRAND LIST =	TAXES	TAX RATE NAME	TAX RATE	x GRAND LIST =	TAXES
M	1 0100	2 117 00	2 175 00				

	MUNICIPAL TAXES						EDUCATION TAXES								
TAX RATE NAME	TAX RATE	x GRAND	LIST =	TAXES	TAX	RATE	NAME		TAX	RATE	x	GRAN	D LIST	=	TAXES
Municipal Local Agreement	1.0189 0.0103		17.00= 17.00=	3,175.90 32.11		OMESTE.	AD EDU	JCATION		1.4391		<b>x</b> 3	,117.00	=	4,485.67
								erse side calculat				١.			
						Payme	nts	1	CTA	L EDU	CAT	ION	TAX		4,485.67
					1	09/	10/202			N STA					
					2	12/	10/202	3	-				MARY		
					3	03/	10/202	4	N.		-		Educa		
	TOTAL MUNI	CIPAL T	AX	3,208.01						TOT				,	7,693.68
MΩ	UNICIPAL STA	re payme	NT		4	05/	10/202	TOTAI	ST	ATE P	AYM	ENT			
	MUNICIPAL NE	ET TAX D	JE					TOT	'AL I	NET T	AX :	DUE			

#### DETACH THE STUBS BELOW AND RETURN WITH YOUR PAYMENT

# TOWN OF READSBORO TAX YEAR 023-2024

1ST	PAYMENT DUE						
09/1	09/10/2023						
(	OWNER NAME						
MUSTO ANTONIO & CYNTHIA J							
	PARCEL ID						
T23X510.							
AMOUNT							
DUE							
TUNOMA	0.00						
PAID	0.00						
Bal							
Due							

# TOWN OF READSBORO TAX YEAR 023-2024

2NE	PAYMENT DUE					
12/10/2023						
	OWNER NAME					
MUSTO A	ANTONIO & CYNTHIA J					
	PARCEL ID					
T23X510	).					
AMOUNT						
DUE						
AMOUNT	0.00					
PAID						
Bal						
Due						

## TOWN OF READSBORO TAX YEAR023-2024

( 3RI	PAYMENT DUE						
03.	03/10/2024						
	OWNER NAME						
MUSTO A	NTONIO & CYNTHIA J						
	PARCEL ID						
T23X51	T23X510.						
AMOUNT							
DUE							
AMOUNT	0.00						
PAID	0.00						
Bal							
Due							

<b>4</b> TH	PAYMENT DUE						
05	05/10/2024						
0	WNER NAME						
MUSTO AN	TONIO & CYNTHIA J						
	PARCEL ID						
T23X510	,						
AMOUNT							
DUE							
AMOUNT	0.00						
PAID	0.00						
Bal							
Due							











## TOWN OF READSBORO

### PO BOX 187

## READSBORO VT 05350 clerk@readsborovt.org (802) 423-5405

Turn over to the new owner if you have sold this property.

PARCEL ID	BILL DATE	TAX YEAR
ALPS020.227	07/18/2023	2023-2024

TAXES UNPAID AFTER THE DUE DATE ARE DELINQUENT. MAXIMUM INTEREST AS ALLOWED BY LAW WILL BE CHARGED IN ADDITION TO A COLLECTORS FEE OF 8%. YOUR COOPERATION IS GREATLY APPRECIATED.

Description: LAND

Location: ALPENWALD LANE

TAX BILL

NENNO REBECCA 1 CHURCH ST

NORTH BENNINGTONT VT 05257

 SPAN # 513-161-10051
 SCL CODE: 161

 TOTAL PARCEL ACRES
 1.20

FOR INCOME TAX PURPOSES

		1011 11100111 11111 1 01111 00110
ASSESSED VAL	UE	NONHOMESTEAD
REAL	12,400	12,400
TOTAL TAXABLE VALUE	12,400	12,400
GRAND LIST VALUES	124.00	124.00

	MUNICIPAL T	AXES		-					EDUCA	TION	TAXES	5	
TAX RATE NAME	TAX RATE	x GRAND	LIST =	TAXES	TAX :	RATE	NAME	7	TAX RAT	ľE :	k GRAI	ND LIST =	TAXES
Municipal Local Agreement	1.0189 0.0103		24.00= 24.00=	126.31 1.28		MESTE	AD EDU	CATION	1.4	391		x124.00=	178.45
								erse side f calculatio					
					1	Payme	nts	TO	TAL E	DUCA	TION	TAX	178.45
					1		10/2023		TION S				
					2	12/1	10/2023		ATION			MMARY	
									Muni	cip	al +	Education	
	TOTAL MUNI	CIPAL T	'AX	127.59	3	03/1	10/2024	4	T	DTAL	TAX		306.04
М	UNICIPAL STAT	TE PAYME	ENT		4	05/1	10/2024	TOTAL	STATE	PAY	MENT		
	MUNICIPAL NE	ET TAX D	UE			,	,		L NET	TAX	DUE		

#### DETACH THE STUBS BELOW AND RETURN WITH YOUR PAYMENT

# TOWN OF READSBORO TAX YEAR 023-2024

		$\overline{}$
1ST_	PAYMENT	DUE
09/1	10/2023	
(	OWNER NAM	E
NENNO RE	BECCA	
	PARCEL ID	)
ALPS020.	227	
AMOUNT		
DUE		
AMOUNT		0.00
PAID		
Bal		
Due		,

# TOWN OF READSBORO TAX YEAR 023-2024

2NE	PAYMENT DUE						
12/	12/10/2023						
	OWNER NAME						
NENNO I	REBECCA						
	PARCEL ID						
ALPS020	.227						
AMOUNT							
DUE							
AMOUNT	0.00						
PAID							
Bal							
Due							

## TOWN OF READSBORO TAX YEAR023-2024

(3RI	PAYMENT DUE						
03,	03/10/2024						
	OWNER NAME						
NENNO R	EBECCA						
	PARCEL ID						
ALPS02	0.227						
AMOUNT							
DUE							
AMOUNT	0.00						
PAID	0.00						
Bal							
Due							

4TH	PAYMENT	DUE
05	/10/2024	
C	WNER NAM	E
NENNO RE	BECCA	
	PARCEL II	)
ALPS020	.227	
AMOUNT		
DUE		
AMOUNT		0.00
PAID		0.00
Bal		
Due		
	•	









## TOWN OF READSBORO

## PO BOX 187

## READSBORO VT 05350 clerk@readsborovt.org (802) 423-5405

Turn over to the new owner if you have sold this property.

PARCEL ID BILL DATE TAX YEAR T22X700. 07/18/2023 2023-2024

TAXES UNPAID AFTER THE DUE DATE ARE DELINQUENT. MAXIMUM INTEREST AS ALLOWED BY LAW WILL BE CHARGED IN ADDITION TO A COLLECTORS FEE OF 8%. YOUR COOPERATION IS GREATLY APPRECIATED.

Description: LAND Location: PHELPS LANE

TAX BILL

NESBITT DANIELLE NESBITT SCHUYLER 102 CHESTER ROAD SYRACUSE NY 13219 SPAN # 513-161-10605 SCL CODE: 161 TOTAL PARCEL ACRES 36.00

FOR INCOME TAX PURPOSES

		TON INCOME THE POST OFFI
ASSESSED VA	LUE	NONHOMESTEAD
REAL	57,400	57,400
TOTAL TAXABLE VALUE	57,400	57,400
GRAND LIST VALUES	574.00	574.00
MUNICIPAL T	AXES	EDUCATION TAXES

MUNICIPAL TAXES								E	DUCATIO	TAXE	S		$\longrightarrow$
TAX RATE NAME		GRAND I	LIST =	TAXES	TAX	RATE	NAME		K RATE		ND LIST	=	TAXES
Municipal Local Agreement	1.0189 0.0103		4.00= 4.00=	584.85 5.91	NONHO	OMESTE	AD EDU	JCATION	1.4391		x574.00	l=	826.04
								verse side for e calculation					
						Payme	nts	TOTA	AL EDUC	ATION	TAX	8	826.04
					1	09/	10/202		ON STAT				
					2	12/	10/202	23	441	AX SU	MMARY		
									<b>funici</b> j	pal +	Educa	ation	
	TOTAL MUNIC	IPAL TA	×	590.76	3	03/	10/202	2.4	TOTA	L TAX		1,4	16.80
MU	NICIPAL STATE				4	05/	10/202	TOTAL ST	TATE PA	YMENT	!		
	MUNICIPAL NET	TAX DU	E			30,			NET TA	X DUE			

#### DETACH THE STUBS BELOW AND RETURN WITH YOUR PAYMENT

### TOWN OF READSBORO **TAX YEAR** 023-2024

1ST	PAYMENT	DUE
09/1	10/2023	
(	OWNER NAM	Æ
NESBITT	DANIELLE	
:	PARCEL II	)
T22X700.		
AMOUNT		
DUE		
TUOMA		0.00
PAID		0.00
Bal		
Due		

#### TOWN OF READSBORO TAX YEAR: 023-2024

	2029 2024									
2NI	PAYMENT DUE									
12/	10/2023									
OWNER NAME										
NESBITT DANIELLE										
	PARCEL ID									
T22X70	0.									
AMOUNT										
DUE										
TRUDOMA	0.00									
PAID	0.00									
Bal										
Due										

#### TOWN OF READSBORO **TAX YEAR**023-2024

3RI	PAYMENT DUE
03,	/10/2024
	OWNER NAME
NESBITT	DANIELLE
	PARCEL ID
T22X70	0.
AMOUNT	
DUE	
AMOUNT	0.00
PAID	0.00
Bal	
Due	
	<u> </u>

4TH	PAYMEN	NT DUE
05,	/10/202	4
C	WNER NA	AME
NESBITT	DANIELLE	
	PARCEL	ID
T22X700.		
AMOUNT		
DUE		
AMOUNT		0.00
PAID		0.00
Bal	·	
Due		







## TOWN OF READSBORO

## PO BOX 187

## READSBORO VT 05350 clerk@readsborovt.org (802) 423-5405

Turn over to the new owner if you have sold this property.

PARCEL ID BILL DATE TAX YEAR T01X600. 07/18/2023 2023-2024

TAXES UNPAID AFTER THE DUE DATE ARE DELINQUENT. MAXIMUM INTEREST AS ALLOWED BY LAW WILL BE CHARGED IN ADDITION TO A COLLECTORS FEE OF 8%. YOUR COOPERATION IS GREATLY APPRECIATED.

Description: LAND Location: RUE MADELINE

TAX BILL

NEW ENGLAND POWER COMPANY ATTN PROPERTY TAX DEPT

40 SYLVAN ROAD WALTHAM MA 02451-2286 SPAN #513-161-10994 SCL CODE: 161 TOTAL PARCEL ACRES 17.50

FOR INCOME TAX PURPOSES

		TON INCOME THE POST OFFI
ASSESSED VA	LUE	NONHOMESTEAD
REAL	22,000	22,000
TOTAL TAXABLE VALUE	22,000	22,000
GRAND LIST VALUES	220.00	220.00
MUNICIPAL T	AXES	EDUCATION TAXES

	MUNICIPAL TZ	AVEC						F	DUCATIO	ለ ጥኢኒዮ		
TAX RATE NAME	TAX RATE	x GRAND	LIST =	TAXES	TAX	RATE	NAME		K RATE		ND LIST =	TAXES
Municipal Local Agreement	1.0189 0.0103		20.00= 20.00=	224.13 2.27		OMESTE	AD EDU	JCATION	1.4391		x220.00=	316.60
								erse side for calculation				
					1	Payme	nts		AL EDUC ON STAT			316.60
					2	12/	10/202	3		AX SU	MMARY	
	TOTAL MUNI	CIPAL T	AX	226.40	3	03/	10/202	4	TOTA	L TAX		543.00
М	UNICIPAL STAT MUNICIPAL NE				4	05/	10/202		PATE PA			

#### DETACH THE STUBS BELOW AND RETURN WITH YOUR PAYMENT

### TOWN OF READSBORO **TAX YEAR** 023-2024

1	ST	PAYMENT DUE						
С	9/1	10/2023						
OWNER NAME								
NEW E	INGL	AND POWER COMPANY						
		PARCEL ID						
T01X6	500.							
AMO	UNT							
DU	JΕ							
AMOU	ΝT	0.00						
PAI	D	0.00						
Bal								
Due								

### TOWN OF READSBORO **TAX YEAR** 023-2024

2NE	PAYMENT DUE									
12/	10/2023									
OWNER NAME										
NEW ENC	GLAND POWER COMPANY									
PARCEL ID										
T01X600	).									
TRUOMA										
DUE										
TRUOMA	0.00									
PAID	0.00									
Bal										
Due										

#### TOWN OF READSBORO **TAX YEAR**023-2024

03/	10/		
		2024	
	OWN	ER NA	ME
NEW ENG	LAND	POWER	COMPANY
	PAF	CEL 1	ID.
T01X600	).		
AMOUNT			
DUE			
AMOUNT			0.00
PAID			0.00
Bal			
Due			

<b>4</b> TH	PAYMENT DUE								
05/10/2024									
OWNER NAME									
NEW ENGL	AND POWER COMPANY								
	PARCEL ID								
T01X600.	,								
TRUOMA									
DUE									
TUUOMA	0.00								
PAID	0.00								
Bal									
Due									











## TOWN OF READSBORO

## PO BOX 187

## READSBORO VT 05350 clerk@readsborovt.org (802) 423-5405

Turn over to the new owner if you have sold this property.

PARCEL ID	BILL DATE	TAX YEAR
T03X600.	07/18/2023	2023-2024
(		

TAXES UNPAID AFTER THE DUE DATE ARE DELINQUENT. MAXIMUM INTEREST AS ALLOWED BY LAW WILL BE CHARGED IN ADDITION TO A COLLECTORS FEE OF 8%. YOUR COOPERATION IS GREATLY APPRECIATED.

Description: LAND Location: VT ROUTE 8

TAX BILL

NEW ENGLAND POWER COMPANY ATTN PROPERTY TAX DEPT.

40 SYLVAN ROAD

WALTHAM MA 02451-2286

SPAN # 513-161-10993 SCL CODE: 161 TOTAL PARCEL ACRES 23.00

FOR INCOME TAX PURPOSES

	ASSESSED VA	LUE				NONHOMESTEAD	
REAL		47,300				47,300	
		·					
TOTAL TAXABLE	VALUE	47,300				47,300	
GRAND LIST	VALUES	473.00				473.00	
	MUNICIPAL T	AXES			EDUC?	ATION TAXES	$\overline{}$
TAX RATE NAME	TAX RATE	x GRAND LIST =	TAXES	TAX RATE NAME	TAX RA	TE x GRAND LIST =	TAXES
Municipal	1.0189	x473.00=	481.92				

	MUNICIPAL TAXES								ED	UCATIO	ON TA	XES			
TAX RATE NAME	TAX RATE	x GRAND	LIST =	TAXES	TAX	RATE	NAME		TAX	RATE	ж	SRAN	D LIS	T =	TAXES
Municipal	1.0189	x4	73.00=	481.92											
Local Agreement	0.0103	x4	73.00=	4.87	NONHO	MESTE	AD EDU	CATION		1.4391		2	x473.0	0=	680.69
								erse side calculat							
						Payme	nts	按 '	TOTA:	L EDU	CATI	ON	TAX		680.69
					1	09/	10/202	3 EDUC	ATIO	N STA	TE P	MYA	ENT		
								ED	UCAT	ION N	ET T	'AX	DUE		
					2	12/	10/202	3		1	'AX	SUM	MARY	4	
									M	unici	pal	+	Educ	atio	n
				486.79	3	03/	10/202	4		TOT	AL T	AX			
	TOTAL MUNI			400.79	_			тота	L ST	ATE P	AYME	:NT			
M	UNICIPAL STAT				4	05/	10/202	4							
	MUNICIPAL NE	TAX D	UE					TO	TAL 1	NET T	AX D	UE			

#### DETACH THE STUBS BELOW AND RETURN WITH YOUR PAYMENT

### TOWN OF READSBORO **TAX YEAR** 023-2024

_		
	1ST	PAYMENT DUE
	09/1	10/2023
	(	OWNER NAME
NEW	ENGL	AND POWER COMPANY
	:	PARCEL ID
T03X	600.	
AMC	TNUC	
D	UE	
OMA	UNT	0.00
PA	ID	0.00
Ва	1	
Du	Э	

### TOWN OF READSBORO TAX YEAR 023-2024

2NE	PAYMENT DUE							
12/	12/10/2023							
	OWNER NAME							
NEW ENG	GLAND POWER COMPANY							
	PARCEL ID							
T03X600	).							
AMOUNT								
DUE								
TRUOMA	0.00							
PAID	0.00							
Bal								
Due								

#### TOWN OF READSBORO **TAX YEAR**023-2024

3RI	PAYMENT DUE
03,	/10/2024
	OWNER NAME
NEW ENG	LAND POWER COMPANY
	PARCEL ID
T03X60	0.
AMOUNT	
DUE	
AMOUNT	0.00
PAID	0.00
Bal	
Due	

<b>4</b> TH	I PA	YME	NT	DUE				
05	05/10/2024							
0	MNE	ER N	AMI	C				
NEW ENGL	AND	POWE	R C	OMPANY				
	PAF	RCEL	II	)				
T03X600	,							
AMOUNT								
DUE								
AMOUNT				0.00				
PAID				0.00				
Bal								
Due								







## TOWN OF READSBORO

## PO BOX 187

## READSBORO VT 05350 clerk@readsborovt.org (802) 423-5405

Turn over to the new owner if you have sold this property.

PARCEL ID	BILL DATE	TAX YEAR
T22X825.	07/18/2023	2023-2024

TAXES UNPAID AFTER THE DUE DATE ARE DELINQUENT. MAXIMUM INTEREST AS ALLOWED BY LAW WILL BE CHARGED IN ADDITION TO A COLLECTORS FEE OF 8%. YOUR COOPERATION IS GREATLY APPRECIATED.

Description: SWITCHYARD

TAX BILL

Location: 988 HARRIMAN STATION RD

NEW ENGLAND POWER COMPANY ATTN PROPERTY TAX DEPT 40 SYLVAN ROAD WALTHAM MA 02451-2286

SPAN # 513-161-10559 SCL CODE: 161

FOR INCOME TAX PURPOSES

ASSESSED	VALUE	NONHOMESTEAD
REAL	18,559,100	18,559,100
TOTAL TAXABLE VALUE	18,559,100	18,559,100
GRAND LIST VALUES	185,591.00	185,591.00
MUNICIPAL	TAXES	EDUCATION TAXES
	- CDAND TICH -	MAVED MAY DAME NAME MAY DAME CDAND ITCH - MAY

MUNICIPAL TAXES									DUCAT	ION	TAXES			$\overline{}$
TAX RATE NAME	TAX RATE	x GRAND	LIST =	TAXES	TAX	RATE	NAME		X RAT			D LIST	· =	TAXES
Municipal Local Agreement	1.0189 0.0103	x185,59 x185,59		189,098.64 1,911.59		OMESTE.	AD EDU	JCATION	1.43	91	x185	<b>,</b> 591.00	)=	267,084.01
								rerse side fo e calculation						
						Payme	nts	TOT	AL ED	UCA	TION	TAX	:	267 <b>,</b> 084.01
					1	09/	10/202				PAYM TAX			
					2	12/	10/202		Muni			MARY Educ		
	TOTAL MUNI	CIPAL T	AX	191,010.23	3	03/	10/202	2.4	TO	TAL	TAX	Educ		58,094.24
МС	UNICIPAL STAT MUNICIPAL NE				4	05/	10/202	TOTAL S						

#### DETACH THE STUBS BELOW AND RETURN WITH YOUR PAYMENT

### TOWN OF READSBORO **TAX YEAR** 023-2024

1ST PAYMENT DUE 09/10/2023 OWNER NAME NEW ENGLAND POWER COMPANY PARCEL ID T22X825. TUUOMA DUE THUUNA 0.00 PAID Bal Due

### TOWN OF READSBORO **TAX YEAR** 023-2024

2NE	PAY	MENT	DUE						
12/	12/10/2023								
	OWNE	R NAM	Œ						
NEW ENG	GLAND	POWER	COMPANY						
	PAR	CEL I	D						
T22X825	5.								
AMOUNT									
DUE									
TUUOMA		•	0.00						
PAID									
Bal		•							
Due									

#### TOWN OF READSBORO **TAX YEAR**023-2024

03.	/10/2024
	OWNER NAME
NEW ENG	SLAND POWER COMPANY
	PARCEL ID
T22X82	5.
AMOUNT	
DUE	
AMOUNT	0.00
PAID	0.00
Bal	
Due	

4TH	PAYMENT DUE							
05	05/10/2024							
	WNER NAME							
NEW ENGL	NEW ENGLAND POWER COMPANY							
	PARCEL ID							
T22X825	•							
AMOUNT								
DUE								
AMOUNT	0.00							
PAID	0.00							
Bal								
Due								











## TOWN OF READSBORO

PO BOX 187

## READSBORO VT 05350 clerk@readsborovt.org (802) 423-5405

Turn over to the new owner if you have sold this property.

 PARCEL ID
 BILL DATE
 TAX YEAR

 ALPS080.058
 07/18/2023
 2023-2024

TAXES UNPAID AFTER THE DUE DATE ARE DELINQUENT. MAXIMUM INTEREST AS ALLOWED BY LAW WILL BE CHARGED IN ADDITION TO A COLLECTORS FEE OF 8%. YOUR COOPERATION IS GREATLY APPRECIATED.

Description: LAND & DWELLING

TAX BILL

Location: 843 HEARTWELLVILLE VIEW DR

NEWSOME CARL & LORI A 843 HEARTWELLVILLE VIEW RD A-48 READSBORO VT 05350-9700 HOUSESITE TAX INFORMATION

SPAN # 513-161-10562 SCL CODE: 161
TOTAL PARCEL ACRES 1.10
HOUSESITE VALUE 164,900
HOUSESITE EDUCATION TAX 2,182.78
HOUSESITE MUNICIPAL TAX 1,697.14
HOUSESITE TOTAL TAX 3,879.92

FOR INCOME TAX PURPOSES

ASS	ESSED VA	LUE		HOMESTE	AD	
REAL		164,900		164,900		
TOTAL TAXABLE VA	LUE	164,900		164,900		
GRAND LIST VAL	UES	1,649.00		1,649.00		
TAX RATE NAME	UNICIPAL T	AXES x GRAND LIST =	TAXES	TAX RATE NAME	EDUCATION TAXES TAX RATE x GRAND LIST =	TAXES
Municipal Local Agreement	1.0189 0.0103	x1,649.00= x1,649.00=	1,680.16 16.98	HOMESTEAD EDUCATION	ON 1.3237 x1,649.00=	2,182.78
					rse side for education calculation information.	
				Payments	TOTAL EDUCATION TAX	2,182.78
				1 09/10/2023	EDUCATION STATE PAYMENT EDUCATION NET TAX DUE	
				2 12/10/2023	TAX SUMMARY	
PENALTY FOR LATE FILED HOMESTEAD DECLARATION.	.0300	x2,182.78=	65.48		Municipal + Educati	on
•	TOTAL MUNI	CIPAL TAX	1,828.10	3 03/10/2024	TOTAL TAX	3,945.40
		TE PAYMENT		4 05/10/2024	TOTAL STATE PAYMENT TOTAL NET TAX DUE	
MOR	AICIPAL NE	II IWV DOE			TOTAL REI TAX DUE	

#### DETACH THE STUBS BELOW AND RETURN WITH YOUR PAYMENT

TOWN OF READSBORO
TAX YEAR 023-2024

1ST	PAYMENT DUE					
09/1	10/2023					
(	OWNER NAME					
NEWSOME	CARL & LORI A					
:	PARCEL ID					
ALPS080.	ALPS080.058					
AMOUNT						
DUE						
TOUNT	0.00					
PAID	0.00					
Bal						
Due	,					

TOWN OF READSBORO

TAX YEAR 023-2024

2ND	PAYMENT DUE						
12/10/2023							
	OWNER NAME						
NEWSOME	NEWSOME CARL & LORI A						
	PARCEL ID						
ALPS080	ALPS080.058						
AMOUNT							
DUE							
AMOUNT	0.00						
PAID	0.00						
Bal							
Due	_						

TOWN OF READSBORO
TAX YEAR023-2024

3RI	PAYMENT DUE
03,	/10/2024
	OWNER NAME
NEWSOME	CARL & LORI A
	PARCEL ID
ALPS08	0.058
AMOUNT	
DUE	
AMOUNT	0.00
PAID	0.00
Bal	
Due	
·	

4TH	I PAYMENT DU	E
05	/10/2024	
C	OWNER NAME	
NEWSOME	CARL & LORI A	
	PARCEL ID	
ALPS080	.058	
AMOUNT		
DUE		
AMOUNT	0	.00
PAID	0	.00
Bal		
Due		
	•	









## TOWN OF READSBORO

### PO BOX 187

## READSBORO VT 05350 clerk@readsborovt.org (802) 423-5405

Turn over to the new owner if you have sold this property.

PARCEL ID BILL DATE | TAX YEAR T29X200. 07/18/2023 2023-2024

TAXES UNPAID AFTER THE DUE DATE ARE DELINQUENT. MAXIMUM INTEREST AS ALLOWED BY LAW WILL BE CHARGED IN ADDITION TO A COLLECTORS FEE OF 8%. YOUR COOPERATION IS GREATLY APPRECIATED.

Description: LAND & DWELLING Location: 223 BAILEY HILL RD

TAX BILL

NEWTON JASON NEWTON RENATA 223 BAILEY HILL RD READSBORO VT 05350

HOUSESITE TAX INFORMATION SPAN # 513-161-10455 SCL CODE: 161 TOTAL PARCEL ACRES 19.10 HOUSESITE VALUE 222,400 HOUSESITE EDUCATION TAX 2,943.91 HOUSESITE MUNICIPAL TAX 2,288.94 HOUSESITE TOTAL TAX 5,232.85

FOR INCOME TAX PURPOSES

ASS	SESSED VAL	UE		HOMESTEA	D		
REAL		244,000		244,000			
TOTAL TAXABLE VA	ALUE	244,000		244,000			
GRAND LIST VA	LUES	2,440.00		2,440.00			
TAX RATE NAME	MUNICIPAL TAX TAX RATE	KES GRAND LIST =	TAXES	TAX RATE NAME	EDUC TAX F	CATION TAXES RATE x GRAND LIST	= TAXES
Municipal Local Agreement	1.0189	x2,440.00= x2,440.00=	2,486.12 25.13		N 1 se side for ea	.3237 x2,440.00=	3,229.83
					TOTAL EDUCATION		3,229.83
				2 12/10/2023 3 03/10/2024	Mui	TAX SUMMARY nicipal + Educa	
MUNI	TOTAL MUNIC	E PAYMENT	2,511.25	3 03/10/2024 4 05/10/2024		TOTAL TAX TE PAYMENT ET TAX DUE	5,741.08

### TOWN OF READSBORO **TAX YEAR** 023-2024

<b>1ST</b>	PAYMENT	DUE
09/	10/2023	
	OWNER NAI	ME
NEWTON	JASON	
	PARCEL I	D
T29X200.		
NUOMA	4	
DUE		
TUUOMA		0.00
PAID		0.00
Bal		
Due		

#### TOWN OF READSBORO TAX YEAR: 023-2024

	2029 2021
2NI	PAYMENT DUE
12/	10/2023
	OWNER NAME
NEWTON	JASON
	PARCEL ID
T29X20	0.
AMOUNT	
DUE	
TRUDOMA	0.00
PAID	0.00
Bal	
Due	<i></i>

### TOWN OF READSBORO **TAX YEAR**023-2024

( 3RI	PAYMENT DUE
03.	/10/2024
	OWNER NAME
NEWTON	JASON
	PARCEL ID
T29X20	0.
AMOUNT	
DUE	
AMOUNT	0.00
PAID	0.00
Bal	
Due	

4TH	PAYN	ÆNT.	DUE	`
05.	/10/2	024		
C	WNER	NAM	E	
NEWTON	JASON			
	PARCE	EL II	)	
T29X200.				
AMOUNT				
DUE				
AMOUNT			0.00	
PAID			0.00	
Bal				
Due				









## TOWN OF READSBORO

## PO BOX 187

## READSBORO VT 05350 clerk@readsborovt.org (802) 423-5405

Turn over to the new owner if you have sold this property.

PARCEL ID	BILL DATE	TAX YEAR
T15X100.	07/18/2023	2023-2024

TAXES UNPAID AFTER THE DUE DATE ARE DELINQUENT. MAXIMUM INTEREST AS ALLOWED BY LAW WILL BE CHARGED IN ADDITION TO A COLLECTORS FEE OF 8%. YOUR COOPERATION IS GREATLY APPRECIATED.

Description: LAND & DWELLING Location: 54 BILL T DRIVE

TAX BILL

NOLAN KIMBERLY

SPAN # 513-161-10565 SCL CODE: 161 TOTAL PARCEL ACRES 4.00

116 MANSFIELD GROVE ROAD EAST HAVEN CT 06512

FOR INCOME TAX PURPOSES

	ASSESSED	VALUE					NONHOMESTEAD	
REAL		48,000					48,000	
		40.000						
TOTAL TAXABLE	VALUE	48,000					48,000	
GRAND LIST	VALUES	480.00					480.00	,
	MUNICIPA	L TAXES			ΕĎ	UCATIO	N TAXES	
TAX RATE NAME	TAX RAT	TE x GRAND LIST =	TAXES	TAX RATE NAME	TAX	RATE	x GRAND LIST =	TAXES

	MUNICIPAL TA	YES						1	DUCATIO	וצביי ואי	25		$\overline{}$
TAX RATE NAME		x GRAND	LIST =	TAXES	TAX	RATE	NAME		X RATE		AND LI	ST =	TAXES
Municipal Local Agreement	1.0189 0.0103		80.00= 80.00=	489.05 4.94	NONHO	OMESTE	AD EDU	UCATION	1.4391		x480.	00=	690.77
								verse side fo e calculation					
						Payme	nts	TOT	AL EDU	CATION	TAX		690.77
					1	09/	10/202		ON STAT				
					2	12/	10/202			'AX ST			
					٦	03/	10/202		Munici			catio	
	TOTAL MUNIC	CIPAL TA	AX	493.99	5	037	10/202			AL TAX			1,184.76
M	JNICIPAL STAT				4	05/	10/202						
	MUNICIPAL NE	T TAX DU	JE					TOTAL	NET T	AX DUI	C		

#### DETACH THE STUBS BELOW AND RETURN WITH YOUR PAYMENT

### TOWN OF READSBORO **TAX YEAR** 023-2024

1ST	PAYMENT DUE				
09/1	10/2023				
OWNER NAME					
NOLAN KIMBERLY					
1	PARCEL ID				
T15X100.					
AMOUNT					
DUE					
TUNOMA	0.00				
PAID	0.00				
Bal					
Due					

### TOWN OF READSBORO **TAX YEAR** 023-2024

2NI	PAYMENT DUE						
12/	12/10/2023						
	OWNER NAME						
NOLAN I	KIMBERLY						
	PARCEL ID						
T15X100	).						
AMOUNT							
DUE							
TUUOMA	0.00						
PAID	0.00						
Bal	_						
Due							

### TOWN OF READSBORO **TAX YEAR**023-2024

PAYMENT DUE
/10/2024
OWNER NAME
IMBERLY
PARCEL ID
0.
0.00
0.00

4TH	PAYM	ENT	DUE	
05	/10/20	)24		
C	WNER	NAM	C	
NOLAN KI	MBERLY			
	PARCE	L II	)	
T15X100				
AMOUNT				
DUE				
AMOUNT			0.00	١
PAID			0.00	,
Bal				
Due				











## TOWN OF READSBORO

## PO BOX 187

## READSBORO VT 05350 clerk@readsborovt.org (802) 423-5405

Turn over to the new owner if you have sold this property.

PARCEL ID	BILL DATE	TAX YEAR
T04X050.	07/18/2023	2023-2024

TAXES UNPAID AFTER THE DUE DATE ARE DELINQUENT. MAXIMUM INTEREST AS ALLOWED BY LAW WILL BE CHARGED IN ADDITION TO A COLLECTORS FEE OF 8%. YOUR COOPERATION IS GREATLY APPRECIATED.

Description: LAND & DWELLING Location: 601 HOWE POND RD

TAX BILL

NORRIS ROBERT С NORRIS PAMELA A 2141 CHAPEL STREET NEW HAVEN CT 06515 SPAN # 513-161-10005 SCL CODE: 161 TOTAL PARCEL ACRES 10.00

FOR INCOME TAX PURPOSES

ASSESSED V	ALUE		NONHOMESTEAD
REAL	139,000		139,000
TOTAL TAXABLE VALUE	139,000		139,000
GRAND LIST VALUES	1,390.00		1,390.00
MUNICIPAL	TAXES	EDUCAT	ION TAXES

	MUNICIPAL T	AXES						ΕĎ	UCATIO	N TAXE:	S	
TAX RATE NAME	TAX RATE	x GRAND	LIST =	TAXES	TAX	RATE	NAME	TAX	RATE	x GRA	ND LIST =	TAXES
Municipal	1.0189	x1,3	90.00=	1,416.25								
Local Agreement	0.0103	x1,3	90.00=	14.32	NONHO	MESTE	AD EDU	CATION	1.4391	х	1,390.00=	2,000.35
								erse side for calculation i				
					- 1	Payme	nts	TOTA	L EDUC	CATION	TAX	2,000.35
					1	09/1	10/2023	3 EDUCATIO	N STAT	E PAY	MENT	
								EDUCAT	ION NE	TAX	DUE	
					2	12/1	10/2023	3	11	AX SU	MMARY	
								M	unici	pal +	Educat	ion
	MOMBIT MINI	CIDAI M	3.17	1,430.57	3	03/1	10/2024	4	TOTA	L TAX		3,430.92
14	TOTAL MUNI			1,430.37	_			TOTAL ST	ATE PA	YMENT		
М	UNICIPAL STAT				4	05/1	10/2024	4				
	MUNICIPAL NE	T TAX D	UE					TOTAL	NET TA	X DOE		

#### DETACH THE STUBS BELOW AND RETURN WITH YOUR PAYMENT

### TOWN OF READSBORO **TAX YEAR** 023-2024

1ST PAYMENT DUE 09/10/2023 OWNER NAME NORRIS ROBERT PARCEL ID T04X050. **AMOUNT** DUE THUUNA 0.00 PAID Bal Due

## TOWN OF READSBORO

**TAX YEAR** 023-2024

2ND	PAYMENT DUE
12/	10/2023
	OWNER NAME
NORRIS	ROBERT C
	PARCEL ID
T04X050	).
AMOUNT	_
DUE	
TRUOMA	0.00
PAID	0.00
Bal	
Due	

### TOWN OF READSBORO TAX YEAR023-2024

3RD PAYMENT DUE 03/10/2024 OWNER NAME NORRIS ROBERT C PARCEL ID T04X050. AMOUNT DUE AMOUNT 0.00 PAID Bal Due

4TH	PAYME	T	DUE	`
05	/10/202	4		
C	WNER N	AMI	2	
NORRIS	ROBERT	С		
	PARCEL	II	)	
T04X050				
AMOUNT				
DUE				
AMOUNT			0.00	
PAID			0.00	
Bal				
Due				
	•			











## TOWN OF READSBORO

## PO BOX 187

## READSBORO VT 05350 clerk@readsborovt.org (802) 423-5405

Turn over to the new owner if you have sold this property.

PARCEL ID BILL DATE TAX YEAR T08X110. 07/18/2023 2023-2024

TAX BILL

TAXES UNPAID AFTER THE DUE DATE ARE DELINQUENT. MAXIMUM INTEREST AS ALLOWED BY LAW WILL BE CHARGED IN ADDITION TO A COLLECTORS FEE OF 8%. YOUR COOPERATION IS GREATLY APPRECIATED.

Description: LAND Location: ROSS RD

> NORRIS ROBERT NORRIS PAMELA

2141 CHAPEL STREET

NEW HAVEN CT 06515-0000

SPAN # 513-161-10403 SCL CODE: 161 TOTAL PARCEL ACRES 8.90

FOR INCOME TAX PURPOSES

ASSESSED VA	LUE	NONHOMESTEAD
REAL	36,100	36,100
TOTAL TAXABLE VALUE	36,100	36,100
GRAND LIST VALUES	361.00	361.00
MUNICIPAL T	AXES	EDUCATION TAXES

GRAND LIST	VALUES	301.00			301.00	
	MUNICIPAL T	AXES			EDUCATION TAXES	
TAX RATE NAME	TAX RATE	x GRAND LIST =	TAXES	TAX RATE NAME	TAX RATE x GRAND LIST =	TAXES
Municipal	1.0189	x361.00=	367.80		TTOY.	
Local Agreement	0.0103	x361.00=	3.72	NONHOMESTEAD EDUCA	TION 1.4391 x361.00=	519.52
					se side for education alculation information.	
				Payments	TOTAL EDUCATION TAX	519.52
				1 09/10/2023	EDUCATION STATE PAYMENT	
					EDUCATION NET TAX DUE	
				2 12/10/2023	TAX SUMMARY	
					Municipal + Educatio	n
	TOTAL MUNI	CIDAL MAY	371.52	3 03/10/2024	TOTAL TAX	
M	UNICIPAL STAT		3/1.32		TOTAL STATE PAYMENT	
	MUNICIPAL NE			4 05/10/2024	TOTAL NET TAX DUE	
	MONITOIPAL NE	II IIII DOL				

#### DETACH THE STUBS BELOW AND RETURN WITH YOUR PAYMENT

### TOWN OF READSBORO **TAX YEAR** 023-2024

1ST	PAYMENT DUE						
09/1	09/10/2023						
(	OWNER NAME						
NORRIS R	OBERT						
	PARCEL ID						
T08X110.							
AMOUNT							
DUE							
AMOUNT	0.00						
PAID	0.00						
Bal							
Due							

## TOWN OF READSBORO

TAX YEAR 023-2024

2NE	PAYMENT	DUE
12/	10/2023	
	OWNER NAM	Œ
NORRIS	ROBERT	
	PARCEL I	D
T08X110	).	
AMOUNT		
DUE		
TRUOMA		0.00
PAID		
Bal		
Due		

### TOWN OF READSBORO TAX YEAR023-2024

3RD PAYMENT DUE 03/10/2024 OWNER NAME NORRIS ROBERT PARCEL ID T08X110. AMOUNT DUE AMOUNT 0.00 PAID Bal Due

<b>4</b> TH	PAYMENT	DUE `					
05/10/2024							
0	WNER NAM	E					
NORRIS R	OBERT						
	PARCEL I	D					
T08X110.							
TRUOMA							
DUE							
AMOUNT		0.00					
PAID		0.00					
Bal		•					
Due							









## TOWN OF READSBORO

## PO BOX 187

## READSBORO VT 05350 clerk@readsborovt.org (802) 423-5405

Turn over to the new owner if you have sold this property.

 PARCEL ID
 BILL DATE
 TAX YEAR

 T04X410.
 07/18/2023
 2023-2024

TAXES UNPAID AFTER THE DUE DATE ARE DELINQUENT. MAXIMUM INTEREST AS ALLOWED BY LAW WILL BE CHARGED IN ADDITION TO A COLLECTORS FEE OF 8%. YOUR COOPERATION IS GREATLY APPRECIATED.

Description: LAND

Location: HOWE POND RD

TAX BILL

NORRIS SCOTT R. 1 COOLIDGE DRIVE ENFIELD CT 06082 
 SPAN # 513-161-10130
 SCL CODE: 161

 TOTAL PARCEL ACRES
 10.00

FOR INCOME TAX PURPOSES

AS	SESSED VA	LUE				NONHOMESTEAD	)
REAL		25 <b>,</b> 000				25 <b>,</b> 000	
TOTAL TAXABLE VA	LUE	25,000				25,000	
GRAND LIST VA	LUES	250.00				250.00	,
1	MUNICIPAL T	AXES			EDUC	CATION TAXES	
TAX RATE NAME	TAX RATE	x GRAND LIST =	TAXES	TAX RATE NAME	TAX R	ATE x GRAND LIST =	TAXES
		050 00	054.50				

MUNICIPAL TAXES						EDUCATION TAXES								
TAX RATE NAME	TAX RATE	x GRAND	LIST =	TAXES	TAX	RATE	NAME		TAX	RATE	x (	GRAN	ND LIST =	TAXES
Municipal Local Agreement	1.0189 0.0103		50.00= 50.00=	254.72 2.58	NONHO	OMESTE	AD EDU	CATION		1.4391			x250.00=	359.78
See reverse side for education tax rate calculation information.														
						Payme	nts		TOTA	L EDU	CAT	ION	TAX	359.78
					1	09/	10/202	J		N STA				
					2	12/	10/202	3	Mi				MMARY Education	on .
	TOTAL MUNI	CIPAL T	AX	257.30	3	03/	10/202			TOT	AL I	'AX		617.08
M	UNICIPAL STA	TE PAYME	NT		4	05/	10/202	${4}$ TOTA	L ST	ATE P	AYMI	ENT		
	MUNICIPAL NE	ET TAX D	UE					TO	TAL 1	NET T	AX I	OUE		

#### DETACH THE STUBS BELOW AND RETURN WITH YOUR PAYMENT

# TOWN OF READSBORO TAX YEAR 023-2024

1ST PAYMENT DUE

09/10/2023

OWNER NAME

NORRIS SCOTT R.

PARCEL ID

T04X410.

AMOUNT
DUE

AMOUNT
PAID

Bal
Due

# TOWN OF READSBORO TAX YEAR 023-2024

2ND PAYMENT DUE

12/10/2023

OWNER NAME

NORRIS SCOTT R.

PARCEL ID

T04X410.

AMOUNT
DUE

AMOUNT
PAID

Bal
Due

## TOWN OF READSBORO TAX YEAR023-2024

OWNER NAME

NORRIS SCOTT R.

PARCEL ID

T04X410.

AMOUNT DUE

AMOUNT PAID

Bal
Due

4TH	PAYMENT	DUE
05.	/10/2024	
C	WNER NAM	E
NORRIS S	COTT R.	
	PARCEL I	D
T04X410.		
TRUOMA		
DUE		
TUUOMA		0.00
PAID		0.00
Bal		
Due		









123004233

## TOWN OF READSBORO

### PO BOX 187

## READSBORO VT 05350 clerk@readsborovt.org (802) 423-5405

Turn over to the new owner if you have sold this property.

7,341.04

BILL DATE | TAX YEAR PARCEL ID T21X500. 07/18/2023 2023-2024

TAXES UNPAID AFTER THE DUE DATE ARE DELINQUENT. MAXIMUM INTEREST AS ALLOWED BY LAW WILL BE CHARGED IN ADDITION TO A COLLECTORS FEE OF 8%. YOUR COOPERATION IS GREATLY APPRECIATED.

Description: LAND & DWELLING Location: 140 O'DONNELL DR

TAX BILL

O'DONNELL JOAN

O'DONNELL GERARD J. ( ET AL)

140 O'DONNELL DR READSBORO VT 05350

HOUSESITE TAX INFORMATION SPAN # 513-161-10569 SCL CODE: 161 TOTAL PARCEL ACRES 59.00 HOUSESITE VALUE 312,000 HOUSESITE EDUCATION TAX 4,129.94 HOUSESITE MUNICIPAL TAX 3,211.10 HOUSESITE TOTAL TAX

FOR INCOME TAX PURPOSES

		1 011 1110011	
ASSESSED	VALUE	HOMESTEAD	
REAL	374,600	374,600	
EXEMPTION			
LAND USE	_ 45,300	45,300	
TOTAL TAXABLE VALUE	329,300	329,300	
GRAND LIST VALUES	3,293.00	3,293.00	

MUNICIPAL TAXES								EDUCATION TAXES
TAX RATE NAME	TAX RATE	x GRAND	LIST =	TAXES	TAX	RATE	NAME	TAX RATE x GRAND LIST = TAXES
Municipal Local Agreement	1.0189 0.0103	•	293.00= 293.00=	3,355.22 33.92		STEAD	EDUCAT	TION 1.3237 x3,293.00= 4,358.94
								verse side for education e calculation information.
						Payme	ents	TOTAL EDUCATION TAX 4,358.94
					1	09/	10/202	EDUCATION STATE PAYMENT EDUCATION NET TAX DUE
					2	12/	10/202	TAX SUMMARY
								Municipal + Education
	TOTAL MUNI	CTDAT	TAV	3,389.14	3	03/	10/202	TOTAL TAX 7,748.08
M	UNICIPAL STAT			3,303.14	4	05./	10/000	TOTAL STATE PAYMENT
	MUNICIPAL NE				3	05/	10/202	TOTAL NET TAX DUE

#### DETACH THE STUBS BELOW AND RETURN WITH YOUR PAYMENT

### TOWN OF READSBORO **TAX YEAR** 023-2024

1ST	PAYMENT	DUE						
09/	10/2023							
OWNER NAME								
O'DONNEL	L JOAN							
	PARCEL II	<u> </u>						
T21X500.								
AMOUNT								
DUE								
TUNOMA		0.00						
PAID		0.00						
Bal								
Due								

### TOWN OF READSBORO TAX YEAR 023-2024

2NI	PAYMENT DUE							
12/	12/10/2023							
	OWNER NAME							
O'DONNI	O'DONNELL JOAN							
	PARCEL ID							
T21X50	0.							
AMOUNT								
DUE								
AMOUNT	0.00							
PAID	0.00							
Bal								
Due	_							

#### TOWN OF READSBORO **TAX YEAR**023-2024

3RI	PAYMENT DUE
03,	/10/2024
	OWNER NAME
O'DONNE	LL JOAN
	PARCEL ID
T21X50	0.
AMOUNT	
DUE	
AMOUNT	0.00
PAID	0.00
Bal	
Due	

<b>4</b> TH	PAYMENT DUE						
05/10/2024							
C	WNER NAME						
O'DONNEL	L JOAN						
	PARCEL ID						
T21X500.							
AMOUNT							
DUE							
AMOUNT	0.00						
PAID	0.00						
Bal							
Due							









## TOWN OF READSBORO

## PO BOX 187

## READSBORO VT 05350 clerk@readsborovt.org (802) 423-5405

Turn over to the new owner if you have sold this property.

PARCEL ID BILL DATE TAX YEAR VBRK410. 07/18/2023 2023-2024

TAXES UNPAID AFTER THE DUE DATE ARE DELINQUENT. MAXIMUM INTEREST AS ALLOWED BY LAW WILL BE CHARGED IN ADDITION TO A COLLECTORS FEE OF 8%. YOUR COOPERATION IS GREATLY APPRECIATED.

Description: LAND & DWELLING Location: 132 BRANCH HILL RD

TAX BILL

O'HEARN JR MICHAEL J

PO BOX 122 READSBORO VT 05350 SPAN # 513-161-10083 SCL CODE: 161 TOTAL PARCEL ACRES 0.46

FOR INCOME TAX PURPOSES

	ASSESSED VA	LUE				NONHOMESTEAD	
REAL		69,400				69,400	
TOTAL TAXABLE	VALUE	69,400				69,400	
GRAND LIST V	<b>VALUES</b>	694.00				694.00	
	MUNICIPAL T	AXES			EDUCATIO	N TAXES	$\overline{}$
TAX RATE NAME	TAX RATE	x GRAND LIST =	TAXES	TAX RATE NAME	TAX RATE	x GRAND LIST =	TAXES
Municipal	1.0189	x694.00=	707.11				
Local Agreement	0.0103	x694.00=	7.15	NONHOMESTEAD EDUCATION	1.4391	x694.00 =	998.74

(	MUNICIPAL TA	AXES		EDUCATION TAXES					
TAX RATE NAME	TAX RATE	x GRAND LIST =	TAXES	TAX RATE NAME	TAX RATE x GRAND LIST =	TAXES			
Municipal	1.0189	x694.00=	707.11						
Local Agreement	0.0103	x694.00=	7.15	NONHOMESTEAD EDUCA	ATION 1.4391 x694.00=	998.74			
					sse side for education calculation information.				
				Payments	TOTAL EDUCATION TAX	998.74			
				1 09/10/2023	EDUCATION STATE PAYMENT				
					EDUCATION NET TAX DUE				
				2 12/10/2023	TAX SUMMARY				
					Municipal + Education				
			714.26	3 03/10/2024	TOTAL TAX	1,713.00			
	TOTAL MUNI		/14.20	_	TOTAL STATE PAYMENT				
М	UNICIPAL STAT			4 05/10/2024					
	MUNICIPAL NE	T TAX DUE			TOTAL NET TAX DUE				

#### DETACH THE STUBS BELOW AND RETURN WITH YOUR PAYMENT

### TOWN OF READSBORO **TAX YEAR** 023-2024

		$\overline{}$
1ST	PAYMENT	DUE
09/1	10/2023	
(	OWNER NAM	Œ
O'HEARN	JR MICHAEL	J
	PARCEL II	)
VBRK410.		
AMOUNT		
DUE		
AMOUNT		0.00
PAID		0.00
Bal		
Due		,

### TOWN OF READSBORO **TAX YEAR** 023-2024

2ND PAYMENT DUE
12/10/2023
OWNER NAME
O'HEARN JR MICHAEL J
PARCEL ID
VBRK410.
AMOTINE

TRUOMA	
DUE	
TUUOMA	0.00
PAID	0.00
Bal	
Due	

### TOWN OF READSBORO **TAX YEAR**023-2024

( 3RI	PAYMENT DUE
03,	/10/2024
	OWNER NAME
O'HEARN	JR MICHAEL J
	PARCEL ID
VBRK41	0.
AMOUNT	
DUE	
AMOUNT	0.00
PAID	0.00
Bal	
Due	

<b>4</b> TH	PAYMENT	DUE
05	/10/2024	
0	WNER NAM	C
O'HEARN	JR MICHAEL	J
	PARCEL II	)
VBRK410		
AMOUNT		
DUE		
AMOUNT		0.00
PAID		0.00
Bal		
Due		









## TOWN OF READSBORO

## PO BOX 187

## READSBORO VT 05350 clerk@readsborovt.org (802) 423-5405

Turn over to the new owner if you have sold this property.

 PARCEL ID
 BILL DATE
 TAX YEAR

 T23X130.
 07/18/2023
 2023-2024

TAXES UNPAID AFTER THE DUE DATE ARE DELINQUENT. MAXIMUM INTEREST AS ALLOWED BY LAW WILL BE CHARGED IN ADDITION TO A COLLECTORS FEE OF 8%. YOUR COOPERATION IS GREATLY APPRECIATED.

Description: LAND & DWELLING Location: 157 KING HILL RD

TAX BILL

O'ROURKE LIAM S.
MOAKLEY PAUL
274 PRESIDENT ST, 4F
BROOKLYN NY 11231-0000

TOTAL MUNICIPAL TAX

MUNICIPAL STATE PAYMENT

MUNICIPAL NET TAX DUE

 SPAN # 513-161-10254
 SCL CODE: 161

 TOTAL PARCEL ACRES
 22.00

FOR INCOME TAX PURPOSES

A	SSESSED VA	LOR				NONHOMESTEAD	
REAL		290,900				290,900	)
TOTAL TAXABLE	VALUE	290,900				290,900	
GRAND LIST V	ALUES	2,909.00				2,909.00	) 
	MUNICIPAL T	AXES			EDUCATI	ON TAXES	
TAX RATE NAME	TAX RATE	x GRAND LIST =	TAXES	TAX RATE NAME	TAX RATE	x GRAND LIST =	TAXES
Municipal Local Agreement	1.0189 0.0103	x2,909.00= x2,909.00=	2,963.98 29.96	NONHOMESTEAD EDUCA	TION 1.4393	x2,909.00=	4,186.34
					se side for educat alculation informa		
				Payments	TOTAL EDU	CATION TAX	4,186.34
				1 09/10/2023	EDUCATION STA	TE PAYMENT	
					EDUCATION N	ET TAX DUE	

#### DETACH THE STUBS BELOW AND RETURN WITH YOUR PAYMENT

2,993.94

# TOWN OF READSBORO TAX YEAR 023-2024

1ST	PAYMENT	DUE
09/1	0/2023	
С	WNER NAM	Œ
O'ROURKE	LIAM S.	
I	PARCEL II	<u> </u>
T23X130.		
AMOUNT		
DUE		
TRUOMA		0.00
PAID		0.00
Bal		
Due		

# TOWN OF READSBORO TAX YEAR 023-2024

2NE	PAYMENT DUE
12/	10/2023
	OWNER NAME
O'ROUR	KE LIAM S.
	PARCEL ID
T23X130	).
AMOUNT	
DUE	
AMOUNT	0.00
PAID	<b>0.</b> 00
Bal	
Due	<i></i>

# TOWN OF READSBORO TAX YEAR023-2024

12/10/2023

03/10/2024

05/10/2024

3RI	PAYMENT DUE
03.	/10/2024
	OWNER NAME
O'ROURK	E LIAM S.
	PARCEL ID
T23X13	0.
AMOUNT	
DUE	
AMOUNT	0.00
PAID	0.00
Bal	
Due	

# **TOWN OF READSBORO TAX YEAR** 2023-2024

7,180.28

TAX SUMMARY Municipal + Education

TOTAL TAX

TOTAL STATE PAYMENT

TOTAL NET TAX DUE

4TH	PAYMEN'	r due `
05.	/10/2024	
C	WNER NA	ME
O'ROURKE	LIAM S.	
	PARCEL :	[D
T23X130.		
AMOUNT		
DUE		
AMOUNT		0.00
PAID		0.00
Bal		
Due		









## TOWN OF READSBORO

## PO BOX 187

## READSBORO VT 05350 clerk@readsborovt.org (802) 423-5405

Turn over to the new owner if you have sold this property.

 PARCEL ID
 BILL DATE
 TAX YEAR

 T29X350.
 07/18/2023
 2023-2024

TAXES UNPAID AFTER THE DUE DATE ARE DELINQUENT. MAXIMUM INTEREST AS ALLOWED BY LAW WILL BE CHARGED IN ADDITION TO A COLLECTORS FEE OF 8%. YOUR COOPERATION IS GREATLY APPRECIATED.

Description: LAND & DWELLING Location: 928 BAILEY HILL RD

TAX BILL

O'SHAUGHNESSY LEE GEORGE RULLI 300 FAIRLAWN DR. TORRINGTON CT 06790 
 SPAN # 513-161-10571
 SCL CODE: 161

 TOTAL PARCEL ACRES
 6.00

FOR INCOME TAX PURPOSES

	ASSESSED VA.	TOE.				NONHOMESTEAD	
REAL		63 <b>,</b> 000				63,000	
TOTAL TAXABLE	VALUE	63,000				63,000	
GRAND LIST V	/ALUES	630.00				630.00	
	MUNICIPAL TA	AXES			EDUCATIO	N TAXES	
TAX RATE NAME	TAX RATE	x GRAND LIST =	TAXES	TAX RATE NAME	TAX RATE	x GRAND LIST =	TAXES
Municipal Local Agreement	1.0189 0.0103	x630.00= x630.00=	641.88 6.49	NONHOMESTEAD EDUCATION	1.4391	x630.00=	906.63
				See reverse sid tax rate calcula			

TOTAL STATE PAYMENT

TOTAL MUNICIPAL TAX MUNICIPAL STATE PAYMENT MUNICIPAL NET TAX DUE

NET TAX DUE TOTAL NET TAX DUE

DETACH THE STUBS BELOW AND RETURN WITH YOUR PAYMENT

05/10/2024

648.37

# TOWN OF READSBORO TAX YEAR 023-2024

1ST	PAYMENT DUE		
09/2	09/10/2023		
(	OWNER NAME		
O'SHAUGH	NESSY LEE		
:	PARCEL ID		
T29X350.			
AMOUNT			
DUE			
TUNOMA	0.00		
PAID	0.00		
Bal			
Due			

# TOWN OF READSBORO TAX YEAR 023-2024

2NE	PAYMENT DUE
12/	10/2023
	OWNER NAME
O'SHAU	GHNESSY LEE
	PARCEL ID
T29X350	).
AMOUNT	
DUE	
TRUOMA	0.00
PAID	0.00
Bal	
Due	)

## TOWN OF READSBORO TAX YEAR023-2024

PAYMENT DUE
/10/2024
OWNER NAME
HNESSY LEE
PARCEL ID
0.
0.00
0.00

( 4TH	PAYMENT DUE
05.	/10/2024
C	WNER NAME
O'SHAUGH	NESSY LEE
	PARCEL ID
T29X350.	•
AMOUNT	
DUE	
AMOUNT	0.00
PAID	0.00
Bal	
Due	











## TOWN OF READSBORO

## PO BOX 187

## READSBORO VT 05350 clerk@readsborovt.org (802) 423-5405

Turn over to the new owner if you have sold this property.

 PARCEL ID
 BILL DATE
 TAX YEAR

 VBRK417.
 07/18/2023
 2023-2024

TAXES UNPAID AFTER THE DUE DATE ARE DELINQUENT. MAXIMUM INTEREST AS ALLOWED BY LAW WILL BE CHARGED IN ADDITION TO A COLLECTORS FEE OF 8%. YOUR COOPERATION IS GREATLY APPRECIATED.

Description: LAND & DWELLING Location: 121 BRANCH HILL RD

TAX BILL

OHEARN RUTH J.
OHEARN MICHEAL J.
PO BOX 122

121 BRANCH HILL RD. READSBORO VT 05350

HOUSESITE TAX INFORMATION
SPAN # 513-161-10570 SCL CODE: 161
TOTAL PARCEL ACRES 0.25
HOUSESITE VALUE 127,600
HOUSESITE EDUCATION TAX 1,689.04
HOUSESITE MUNICIPAL TAX 1,313.24
HOUSESITE TOTAL TAX 3,002.28

FOR INCOME TAX PURPOSES

ASSESSED VALUE				HOMESTE	AD.		
REAL		127,600		127,600			
TOTAL TAXABLE	VALUE	127,600		127,600			
GRAND LIST	VALUES	1,276.00		1,276.00			
TAX RATE NAME	MUNICIPAL TAX TAX RATE	KES « GRAND LIST =	TAXES	TAX RATE NAME	EDUCATION TAX RATE	N TAXES  ** GRAND LIST =	TAXES
Municipal Local Agreement	1.0189 0.0103	x1,276.00= x1,276.00=	1,300.10 13.14		ON 1.3237 rse side for educat calculation informa	ion	1,689.04
				Payments 1 09/10/2023	TOTAL EDUCATION STA		1,689.04
				2 12/10/2023		AX SUMMARY pal + Educati	.on
м	TOTAL MUNICUNICIPAL STATE	E PAYMENT	1,313.24	3 03/10/2024 4 05/10/2024	TOTAL STATE P. TOTAL NET T.		3,002.28

#### DETACH THE STUBS BELOW AND RETURN WITH YOUR PAYMENT

# TOWN OF READSBORO TAX YEAR 023-2024

1ST	PAYMENT	DUE
09/1	10/2023	
(	OWNER NAM	Œ
OHEARN R	UTH J.	
:	PARCEL II	<u> </u>
VBRK417.		
AMOUNT		
DUE		
TOUNT		0.00
PAID		<b>0.00</b>
Bal		
Due		

# TOWN OF READSBORO TAX YEAR 023-2024

2ND	PAYMENT DUE
12/	10/2023
	OWNER NAME
OHEARN	RUTH J.
	PARCEL ID
VBRK417	7.
AMOUNT	
DUE	
TRUOMA	0.00
PAID	0.00
Bal	_
Due	

## TOWN OF READSBORO TAX YEAR023-2024

3RI	`
	PAYMENT DUE
03,	/10/2024
	OWNER NAME
OHEARN	RUTH J.
	PARCEL ID
VBRK41	7.
TRUOMA	
DUE	
TUUOM	0 00
PAID	0.00
Bal	
Due	
MOUNT PAID	0.00

<b>4</b> TH	PAYME	NT	DUE	
05	/10/20	24		
C	WNER N	IAM	E	
OHEARN R	UTH J.			
	PARCEL	. II	)	
VBRK417				
AMOUNT				
DUE				
AMOUNT			0.00	
PAID			0.00	
Bal				
Due				ر











## TOWN OF READSBORO

## PO BOX 187

## READSBORO VT 05350 clerk@readsborovt.org (802) 423-5405

Turn over to the new owner if you have sold this property.

PARCEL ID	BILL DATE	TAX YEAR
ALPS020.236	07/18/2023	2023-2024

TAXES UNPAID AFTER THE DUE DATE ARE DELINQUENT. MAXIMUM INTEREST AS ALLOWED BY LAW WILL BE CHARGED IN ADDITION TO A COLLECTORS FEE OF 8%. YOUR COOPERATION IS GREATLY APPRECIATED.

Description: LAND

Location: ALPENWALD LANE

TAX BILL

OLMSTEAD BURNS & LEONA

9 APPLE HILL

**NEWINGTON CT 06111-5327** 

SPAN # 513-161-10577 SCL CODE: 161 TOTAL PARCEL ACRES

1.10

FOR INCOME TAX PURPOSES

		1011 111001111 11111 1 0111 00210
ASSESSED VAL	UE	NONHOMESTEAD
REAL	12,200	12,200
TOTAL TAXABLE VALUE	12,200	12,200
GRAND LIST VALUES	122.00	122.00

MUNICIPAL TAXES								]	EDUCATION	ON TAXI	ES	
TAX RATE NAME	TAX RATE	x GRAND	LIST =	TAXES	TAX	RATE	NAME	T?	X RATE	x GRZ	AND LIST =	TAXES
Municipal Local Agreement	1.0189 0.0103		22.00= 22.00=	124.29 1.26		OMESTE	AD EDU	CATION	1.4391	-	x122.00=	175.5
								erse side fo calculation				
						Payme	nts	TOI	AL EDU	CATION	TAX	175.5
					1	09/	10/202	3 EDUCATI	ON STA	TE PA	YMENT	
								EDUCA	TION N	ET TAX	K DUE	
					2	12/	10/202	3	į	'AX S	JMMARY	
									Munici	pal -	+ Educat	ion
				105 55	3	03/	10/202	4	TOT	AL TAX	ζ	301.1
	TOTAL MUNI			125.55	_			TOTAL S	TATE P	AYMEN'	r	
MC	UNICIPAL STAT				4	05/	10/202	4	NET T			
	MUNICIPAL NE	T TAX D	UE					TOTAL	NET T	AX DUI	<u>.</u>	

#### DETACH THE STUBS BELOW AND RETURN WITH YOUR PAYMENT

### TOWN OF READSBORO **TAX YEAR** 023-2024

1ST PAYMENT DUE 09/10/2023 OWNER NAME OLMSTEAD BURNS & LEONA PARCEL ID ALPS020.236 AMOUNT DUE THUUNA 0.00 PAID Bal

### TOWN OF READSBORO **TAX YEAR** 023-2024

2NE	PAYMENT DUE			
12/10/2023				
	OWNER NAME			
OLMSTE	AD BURNS & LEONA			
	PARCEL ID			
ALPS020	0.236			
AMOUNT				
DUE				
TRUOMA	0.00			
PAID	0.00			
Bal				
Due				

### TOWN OF READSBORO TAX YEAR023-2024

(3RI	PAYMENT DUE
03,	/10/2024
	OWNER NAME
OLMSTEA	D BURNS & LEONA
	PARCEL ID
ALPS02	0.236
AMOUNT	
DUE	
AMOUNT	0.00
PAID	0.00
Bal	
Due	

## TOWN OF READSBORO **TAX YEAR** 2023-2024

<b>4</b> TH	PAYMENT DUE								
05/10/2024									
C	WNER NAME								
OLMSTEAD	BURNS & LEONA								
	PARCEL ID								
ALPS020.	.236								
TRUOMA									
DUE									
AMOUNT	0.00								
PAID	0.00								
Bal									
Due									



Due







## TOWN OF READSBORO

## PO BOX 187

## READSBORO VT 05350 clerk@readsborovt.org (802) 423-5405

Turn over to the new owner if you have sold this property.

	TAX YEAR
/18/2023	2023-2024
	/18/2023

TAXES UNPAID AFTER THE DUE DATE ARE DELINQUENT. MAXIMUM INTEREST AS ALLOWED BY LAW WILL BE CHARGED IN ADDITION TO A COLLECTORS FEE OF 8%. YOUR COOPERATION IS GREATLY APPRECIATED.

Description: LAND & CAMP Location: FREEZING HOLE DR

TAX BILL

TOTAL PAI OPIE LAURA C & LYMAN C

51 MASHPEE RD COTUIT MA 02635 

 SPAN # 513-161-10580
 SCL CODE: 161

 TOTAL PARCEL ACRES
 21.09

FOR INCOME TAX PURPOSES

[	ASSESSED VAI	LUE				NONHOMESTEAD	`
REAL		69,100				69,100	
TOTAL TAXABLE	VALUE	69,100				69,100	
GRAND LIST V	ALUES	691.00				691.00	,
	MUNICIPAL TA	XES			EDUCATIO	N TAXES	
TAX RATE NAME	TAX RATE	x GRAND LIST =	TAXES	TAX RATE NAME	TAX RATE	x GRAND LIST =	TAXES
Municipal	1.0189	x691.00=	704.06	NONHOMESTEAD EDUCATION	1 4201	w601_00-	004 42

MUNICIPAL TAXES									ED	UCATI	ON :	TAXES	3			=
TAX RATE NAME	TAX RATE	x GRAND	LIST =	TAXES	TAX	RATE	NAME		TAX	RATE	×	GRAN	ND LI	ST =	TA	XES
Municipal Local Agreement	1.0189 0.0103		91.00= 91.00=	704.06 7.12	NONH	OMESTE	AD EDU	JCATION		1.439	l		x691	.00=	99	94.42
								erse sid calcula				n.				
						Payme	ents		TOTA	L EDU	CAI	NOI	TAX		99	4.42
					1	09/	10/202			N STA						
					2	12/	10/202	:3	M			SUI		XY Icatio	on	
	TOTAL MUNI	ICIPAL T	AX	711.18	3	03/	10/202			TOT	AL	TAX			1,705	5.60
М	UNICIPAL STA MUNICIPAL NE				4	05/	10/202	4		ATE P NET T						

#### DETACH THE STUBS BELOW AND RETURN WITH YOUR PAYMENT

# TOWN OF READSBORO TAX YEAR 023-2024

1ST	PAYMENT DUE
09/1	10/2023
(	OWNER NAME
OPIE LAU	RA C & LYMAN C
	PARCEL ID
T26X270.	
AMOUNT	
DUE	
AMOUNT	0.00
PAID	0.00
Bal	
Due	

# TOWN OF READSBORO TAX YEAR 023-2024

$\overline{}$	
2NE	PAYMENT DUE
12/	10/2023
	OWNER NAME
OPIE LA	AURA C & LYMAN C
	PARCEL ID
T26X270	).
AMOUNT	
DUE	
TUUOMA	0.00
PAID	0.00
Bal	
Due	

## TOWN OF READSBORO TAX YEAR023-2024

( 3RI	PAYMENT DUE							
03/10/2024								
	OWNER NAME							
OPIE LA	URA C & LYMAN C							
	PARCEL ID							
T26X27	0.							
AMOUNT								
DUE								
AMOUNT	0.00							
PAID	0.00							
Bal								
Due								

<b>4</b> TH	PAYMENT DUE
05.	/10/2024
C	WNER NAME
OPIE LAU	RA C & LYMAN C
	PARCEL ID
T26X270.	,
AMOUNT	
DUE	
AMOUNT	0.00
PAID	0.00
Bal	
Due	









## TOWN OF READSBORO

## PO BOX 187

## READSBORO VT 05350 clerk@readsborovt.org (802) 423-5405

Turn over to the new owner if you have sold this property.

PARCEL ID	BILL DATE	TAX YEAR
T26X600.	07/18/2023	2023-2024
(		

TAXES UNPAID AFTER THE DUE DATE ARE DELINQUENT. MAXIMUM INTEREST AS ALLOWED BY LAW WILL BE CHARGED IN ADDITION TO A COLLECTORS FEE OF 8%. YOUR COOPERATION IS GREATLY APPRECIATED.

Description: LAND

Location: FREEZING HOLE DR

TAX BILL

OPIE LAURA C & LYMAN C

51 MASHPEE RD COTUIT MA 02635 

 SPAN # 513-161-10581
 SCL CODE: 161

 TOTAL PARCEL ACRES
 187.00

FOR INCOME TAX PURPOSES

ASSESSED	VALUE	NONHOMESTEAD
REAL	215,300	215,300
EXEMPTION		
LAND USE	181,500	181 <b>,</b> 500
TOTAL TAXABLE VALUE	33,800	33,800
GRAND LIST VALUES	338.00	338.00

( GRAND LIST	VALUES	330.00			390.00	
	MUNICIPAL T	AXES			EDUCATION TAXES	
TAX RATE NAME	TAX RATE	x GRAND LIST =	TAXES	TAX RATE NAME	TAX RATE x GRAND LIST =	TAXES
Municipal	1.0189	x338.00=	344.38			
Local Agreement	0.0103	x338.00=	3.48	NONHOMESTEAD EDUCAT	ION 1.4391 x338.00=	486.42
					e side for education lculation information.	
				Payments	TOTAL EDUCATION TAX	486.42
				1 09/10/2023	EDUCATION STATE PAYMENT	
					EDUCATION NET TAX DUE	
				2 12/10/2023	TAX SUMMARY	
					Municipal + Education	
			347.86	3 03/10/2024	TOTAL TAX	834.28
	TOTAL MUNI		347.00		TOTAL STATE PAYMENT	
M	UNICIPAL STAT			4 05/10/2024		
	MUNICIPAL NE	ET TAX DUE			TOTAL NET TAX DUE	

#### DETACH THE STUBS BELOW AND RETURN WITH YOUR PAYMENT

# TOWN OF READSBORO TAX YEAR 023-2024

1 Cm D 1 10 Cm D 1 10

1ST	PAYMENT DUE
09/1	10/2023
(	WNER NAME
OPIE LAU	RA C & LYMAN C
	PARCEL ID
T26X600.	
AMOUNT	
DUE	
AMOUNT	0.00
PAID	0.00
Bal	
Due	

## TOWN OF READSBORO

**TAX YEAR** 023-2024

2NE	PAYMENT DUE
12/	10/2023
	OWNER NAME
OPIE LA	AURA C & LYMAN C
	PARCEL ID
T26X600	).
AMOUNT	
DUE	
AMOUNT	0.00
PAID	0.00
Bal	
Due	

## TOWN OF READSBORO

**TAX YEAR**023-2024

3RI	PAYMENT DUE
03,	/10/2024
	OWNER NAME
OPIE LA	URA C & LYMAN C
	PARCEL ID
T26X60	0.
AMOUNT	
DUE	
AMOUNT	0.00
PAID	0.00
Bal	
Due	

<b>4</b> TH	PAYMENT DUE
05.	/10/2024
C	WNER NAME
OPIE LAU	RA C & LYMAN C
	PARCEL ID
T26X600.	,
AMOUNT	
DUE	
AMOUNT	0.00
PAID	0.00
Bal	
Due	









123007174

## TOWN OF READSBORO

### PO BOX 187

## READSBORO VT 05350 clerk@readsborovt.org (802) 423-5405

Turn over to the new owner if you have sold this property.

PARCEL ID	BILL DATE	TAX YEAR
T25X230.	07/18/2023	2023-2024

TAXES UNPAID AFTER THE DUE DATE ARE DELINQUENT. MAXIMUM INTEREST AS ALLOWED BY LAW WILL BE CHARGED IN ADDITION TO A COLLECTORS FEE OF 8%. YOUR COOPERATION IS GREATLY APPRECIATED.

Description: LAND & DWELLING Location: 713 POTTER HILL RD

TAX BILL

OSBORNE LEONARDO H. SHASKAN-OSBORNE ILONA 713 POTTER HILL ROAD READSBORO VT 05350

HOUSESITE TAX INFORMATION SPAN # 513-161-10236 SCL CODE: 161 53.00 TOTAL PARCEL ACRES HOUSESITE VALUE 215,200 HOUSESITE EDUCATION TAX 2,848.60 HOUSESITE MUNICIPAL TAX 2,214.84 HOUSESITE TOTAL TAX 5,063.44

FOR INCOME TAX PURPOSES

				FOR INCOME TAX PURPOSES
ASSESSED	VALUE	2	HOMESTEAD	
REAL		272,100	272,100	
EXEMPTION				
VETERANS		40,000	 40,000	
LAND USE		43,400	 43,400	
TOTAL TAXABLE VALUE		188,700	188,700	
GRAND LIST VALUES		1,887.00	1,887.00	

MUNICIPAL TAXES								ED	UCATIO	N TAXE	S		$\overline{}$
TAX RATE NAME	TAX RATE	x GRAND	LIST =	TAXES	TAX	RATE	NAME		RATE			LIST =	TAXES
Municipal Local Agreement	1.0189 0.0103		87.00= 87.00=	1,922.66 19.44		STEAD	EDUCAT	CION	1.3237	2	x1,88	37.00=	2,497.82
								erse side for calculation i					
						Payme	nts	TOTA	L EDUC	ATION	TA	X	2,497.82
					1	09/	10/202	EDUCATION EDUCAT					
					2	12/	10/202	3	11/	AX SU	JMMZ	ARY	
								M	unicij	pal +	- Ec	ducati	on
	TOTAL MUNI	CTDAT T	λΥ	1,942.10	3	03/	10/202	4	TOTA	L TAX			4,439.92
м	UNICIPAL STAT			1,312.10	4	0.5.7	10/000	TOTAL ST	ATE PA	YMEN	r		
	MUNICIPAL NE				7	05/	10/202	TOTAL	NET TA	X DUE	C		

#### DETACH THE STUBS BELOW AND RETURN WITH YOUR PAYMENT

### TOWN OF READSBORO **TAX YEAR** 023-2024

1ST	PAYMENT DUE
09/1	10/2023
	OWNER NAME
OSBORNE	LEONARDO H.
]	PARCEL ID
T25X230.	
TRUOMA	
DUE	
TUONA	0.00
PAID	0.00
Bal	
Due	

### TOWN OF READSBORO TAX YEAR 023-2024

2NE	PAYMENT DUE
12/	10/2023
	OWNER NAME
OSBORNI	E LEONARDO H.
	PARCEL ID
T25X230	).
AMOUNT	
DUE	
TRUOMA	0.00
PAID	0.00
Bal	_
Due	

### TOWN OF READSBORO **TAX YEAR**023-2024

3RI	PAYMENT DUE
03,	/10/2024
	OWNER NAME
OSBORNE	LEONARDO H.
	PARCEL ID
T25X23	0.
AMOUNT	
DUE	
AMOUNT	0.00
PAID	0.00
Bal	
Due	

<b>4</b> TH	PAYMENT DUE				
05/10/2024					
C	WNER NAME				
OSBORNE	LEONARDO H.				
	PARCEL ID				
T25X230.	,				
TRUOMA					
DUE					
AMOUNT	0.00				
PAID	0.00				
Bal					
Due					











## TOWN OF READSBORO

## PO BOX 187

## READSBORO VT 05350 clerk@readsborovt.org (802) 423-5405

Turn over to the new owner if you have sold this property.

BILL DATE	TAX YEAR
7/18/2023	2023-2024

TAXES UNPAID AFTER THE DUE DATE ARE DELINQUENT. MAXIMUM INTEREST AS ALLOWED BY LAW WILL BE CHARGED IN ADDITION TO A COLLECTORS FEE OF 8%. YOUR COOPERATION IS GREATLY APPRECIATED.

Description: LAND

Location: 1112 GOLD MINE RD

TAX BILL

PADGETT WILLIAM JR CALDWELL JAYNE 1551 YORK RIVER DRIVE GLOUCESTER POINT VA 23062 SPAN # 513-161-10342 SCL CODE: 161 TOTAL PARCEL ACRES 13.10

FOR INCOME TAX PURPOSES

		1010 11000111 1111 1011 00110
ASSESSED VALUE		NONHOMESTEAD
REAL	44,300	44,300
TOTAL TAXABLE VALUE	44,300	44,300
GRAND LIST VALUES	443.00	443.00

( GRAND LIST	VALUES	445.00				443.00
	MUNICIPAL TA	AXES			EDUCATION TAXES	
TAX RATE NAME	TAX RATE	x GRAND LIST =	TAXES	TAX RATE NAME	TAX RATE x GRANI	LIST = TAXES
Municipal	1.0189	x443.00=	451.36			
Local Agreement	0.0103	x443.00=	4.56	NONHOMESTEAD EDUCAT	TION 1.4391 x	443.00= 637.52
					e side for education alculation information.	
				Payments	TOTAL EDUCATION	<b>FAX</b> 637.52
				1 09/10/2023	EDUCATION STATE PAYM	ENT
					EDUCATION NET TAX	DUE
				2 12/10/2023	TAX SUM	MARY
					Municipal +	Education
	TOTAL MUNI	CIDAL MAY	455.92	3 03/10/2024	TOTAL TAX	1,093.44
,	TOTAL MUNI MUNICIPAL STAT		433.72		TOTAL STATE PAYMENT	
•	MUNICIPAL NE			4 05/10/2024	TOTAL NET TAX DUE	
		<del>-</del>				

#### DETACH THE STUBS BELOW AND RETURN WITH YOUR PAYMENT

### TOWN OF READSBORO **TAX YEAR** 023-2024

1ST	PAYMENT DUE
09/1	10/2023
(	OWNER NAME
PADGETT	WILLIAM JR
	PARCEL ID
T07X600.	
AMOUNT	
DUE	
TUOMA	7.25
PAID	1.25
Bal	
Due	

### TOWN OF READSBORO **TAX YEAR** 023-2024

2ND	PAYMENT DUE
12/	10/2023
	OWNER NAME
PADGETI	WILLIAM JR
	PARCEL ID
T07X600	).
AMOUNT	
DUE	
TRUOMA	0.00
PAID	0.00
Bal	_
Due	

### TOWN OF READSBORO **TAX YEAR**023-2024

3RI	PAYMEN	T DUE
03,	/10/2024	ł
	OWNER N	AME
PADGETT	WILLIAM	JR
	PARCEL	ID
T07X60	0.	
AMOUNT		
DUE		
AMOUNT		0.00
PAID		0.00
Bal		
Due		

<b>4</b> TH	PAYMEN	T	DUE		
05/10/2024					
C	WNER N	AMI	2		
PADGETT	WILLIAM	JR			
	PARCEL	II	)		
T07X600					
TRUOMA					
DUE					
THUUMA			0.00		
PAID			0.00		
Bal					
Due					









## TOWN OF READSBORO

## PO BOX 187

## READSBORO VT 05350 clerk@readsborovt.org (802) 423-5405

Turn over to the new owner if you have sold this property.

PARCEL ID BILL DATE TAX YEAR T07X640. 07/18/2023 2023-2024

TAXES UNPAID AFTER THE DUE DATE ARE DELINQUENT. MAXIMUM INTEREST AS ALLOWED BY LAW WILL BE CHARGED IN ADDITION TO A COLLECTORS FEE OF 8%. YOUR COOPERATION IS GREATLY APPRECIATED.

Description: LAND

Location: 1112 GOLD MINE RD

TAX BILL

PADGETT WILLIAM JR CALDWELL JAYNE 1551 YORK RIVER DRIVE GLOUCESTER POINT VA 23062 SPAN # 513-161-10877 SCL CODE: 161 TOTAL PARCEL ACRES 30.70

FOR INCOME TAX PURPOSES

		1011 11100111 1111 1 0111 00110
ASSESSED VAL	UE	NONHOMESTEAD
REAL	69,000	69,000
TOTAL TAXABLE VALUE	69,000	69,000
GRAND LIST VALUES	690.00	690.00

$\succeq$	MUNICIPAL T	AYES							EDUCATI	מידי ואס	ZES		
TAX RATE NAME	TAX RATE	x GRAND	LIST =	TAXES	TAX	RATE	NAME		X RATE			LIST =	TAXES
Municipal Local Agreement	1.0189 0.0103		90.00= 90.00=	703.03 7.11		MESTE	AD EDU	JCATION	1.439	1	x69	90.00=	992.98
								erse side fo calculation					
						Payme		—	AL EDU				992.98
					1	09/	10/202		TION N				
					2	12/	10/202			TAX S			-
	TOTAL MUNI	CTPAL T	AX	710.14	3	03/	10/202			AL TA		ducati	1,703.12
м	UNICIPAL STAT MUNICIPAL NE	E PAYME	NT		4	05/	10/202		TATE E				

#### DETACH THE STUBS BELOW AND RETURN WITH YOUR PAYMENT

### TOWN OF READSBORO **TAX YEAR** 023-2024

1ST	PAYMENT	r DUE
09/1	10/2023	
(	OWNER NA	AME
PADGETT	WILLIAM J	TR.
:	PARCEL :	ID
T07X640.		
AMOUNT		
DUE		
TOUOMA		0.00
PAID		0.00
Bal		
Due		

### TOWN OF READSBORO TAX YEAR 023-2024

2NI	PAYMENT DUE				
12/	10/2023				
	OWNER NAME				
PADGET	T WILLIAM JR				
	PARCEL ID				
T07X640	T07X640.				
AMOUNT					
DUE					
TRUDOMA	0.00				
PAID	0.00				
Bal					
Due	<i>,</i>				

#### TOWN OF READSBORO **TAX YEAR**023-2024

3RI	PAYMENT DUE
03,	/10/2024
	OWNER NAME
PADGETT	WILLIAM JR
	PARCEL ID
T07X64	0.
AMOUNT	
DUE	
AMOUNT	0.00
PAID	0.00
Bal	
Due	

4TH	PAYMENT	DUE \
05	/10/2024	
C	WNER NAM	2
PADGETT	WILLIAM JR	
	PARCEL II	)
T07X640		
AMOUNT		
DUE		
AMOUNT		0.00
PAID		0.00
Bal		
Due		









## TOWN OF READSBORO

### PO BOX 187

## READSBORO VT 05350 clerk@readsborovt.org (802) 423-5405

Turn over to the new owner if you have sold this property.

PARCEL ID BILL DATE | TAX YEAR VTNL050. 07/18/2023 2023-2024

TAXES UNPAID AFTER THE DUE DATE ARE DELINQUENT. MAXIMUM INTEREST AS ALLOWED BY LAW WILL BE CHARGED IN ADDITION TO A COLLECTORS FEE OF 8%. YOUR COOPERATION IS GREATLY APPRECIATED.

Description: LAND & DWELLING

TAX BILL

Location: 390 TUNNEL ST

PALMATIER RACHELLA 390 TUNNEL ST READSBORO VT 05350

HOUSESITE TAX INFORMATION SPAN # 513-161-10695 SCL CODE: 161

TOTAL PARCEL ACRES 0.20 HOUSESITE VALUE 123,900 HOUSESITE EDUCATION TAX 1,640.06 HOUSESITE MUNICIPAL TAX 1,275.18 HOUSESITE TOTAL TAX 2,915.24

FOR INCOME TAX PURPOSES

ASSESSED VALUE				HOMESTE	AD			
REAL		123,900		123,900				
TOTAL TAXABLE VALU	E	123,900		123,900				
GRAND LIST VALUE	s	1,239.00		1,239.00				
	CIPAL TA X RATE	XES x GRAND LIST =	TAXES	TAX RATE NAME		UCATION RATE	TAXES x GRAND LIST =	TAXES
Municipal Local Agreement	1.0189 0.0103	x1,239.00= x1,239.00=	1,262.42 12.76	HOMESTEAD EDUCAT	ION	1.3237	x1,239.00=	1,640.06
					erse side for calculation			
				Payments	TOTA	L EDUCA	TION TAX	1,640.06
				1 09/10/2023	·		PAYMENT TAX DUE	
				2 12/10/2023	_		X SUMMARY al + Educati	on
TOI	AL MUNI	CIPAL TAX	1,275.18	3 03/10/2024	4	TOTAL	TAX	2,915.24
		E PAYMENT I TAX DUE		4 05/10/2024		NET TAX		

### TOWN OF READSBORO **TAX YEAR** 023-2024

$\overline{}$	
1ST_	PAYMENT DUE
09/2	10/2023
(	OWNER NAME
PALMATIE	R RACHELLA
:	PARCEL ID
VTNL050.	
AMOUNT	
DUE	
TUUOMA	0.00
PAID	0.00
Bal	
Due	

#### TOWN OF READSBORO TAX YEAR 023-2024

2NE	PAYMENT DUE					
12/	10/2023					
	OWNER NAME					
PALMAT	IER RACHELLA					
	PARCEL ID					
VTNL050.						
AMOUNT						
DUE						
TRUOMA	0.00					
PAID	0.00					
Bal						
Due						

### TOWN OF READSBORO **TAX YEAR**023-2024

( 3RI	D PAYMENT DUE						
03.	03/10/2024						
	OWNER NAME						
PALMATI	ER RACHELLA						
	PARCEL ID						
VTNL05	VTNL050.						
AMOUNT							
DUE							
AMOUNT	0.00						
PAID	0.00						
Bal							
Due							

<b>4</b> TH	PAY	MENT	DUE `
05,	/10/2	2024	
C	WNEF	NAM	E
PALMATIE	R RA	CHELL	A
	PARC	EL I	D
VTNL050.			
TRUOMA			
DUE			
AMOUNT			0.00
PAID			0.00
Bal			
Due			











## TOWN OF READSBORO

## PO BOX 187

## READSBORO VT 05350 clerk@readsborovt.org (802) 423-5405

Turn over to the new owner if you have sold this property.

PARCEL ID BILL DATE TAX YEAR T14X530. 07/18/2023 2023-2024

TAXES UNPAID AFTER THE DUE DATE ARE DELINQUENT. MAXIMUM INTEREST AS ALLOWED BY LAW WILL BE CHARGED IN ADDITION TO A COLLECTORS FEE OF 8%. YOUR COOPERATION IS GREATLY APPRECIATED.

Description: LAND & DWELLING Location: 2298 WEST HILL DR

TAX BILL

PANCIERA CARL 169 LUCHON ROAD WILLINGTON CT 06279 SPAN # 513-161-10451 SCL CODE: 161 TOTAL PARCEL ACRES 10.30

FOR INCOME TAX PURPOSES

	ASSESSED VA	ALUE				NONHOMESTEAD	
REAL		168,600				168,600	
TOTAL TAXABLE	VALUE	168,600				168,600	
GRAND LIST	VALUES	1,686.00				1,686.00	
	MUNICIPAL T	AXES			EDUCATIO	N TAXES	$\overline{}$
TAX RATE NAME	TAX RATE	x GRAND LIST =	TAXES	TAX RATE NAME	TAX RATE	x GRAND LIST =	TAXES
Municipal	1.0189	x1,686.00=	1,717.83				
Local Agreement	0.0103	x1,686.00=	17.37	NONHOMESTEAD EDUCATION	1.4391	x1,686.00=	2,426.32
				See reverse sid	e for educati	on	

MUNICIPAL TAXES						EDUCATION TAXES	
TAX RATE NAME	TAX RATE	x GRAND LIST =	TAXES	TAX	RATE	NAME	TAX RATE x GRAND LIST = TAXES
Municipal	1.0189	x1,686.00=	1,717.83				
Local Agreement	0.0103	x1,686.00=	17.37	NONH	OMESTE.	AD EDU	UCATION 1.4391 x1,686.00= 2,426.32
							verse side for education e calculation information.
					Payme	nts	TOTAL EDUCATION TAX 2,426.32
				1	09/	10/202	EDUCATION STATE PAYMENT
							EDUCATION NET TAX DUE
				2	12/	10/202	TAX SUMMARY
							Municipal + Education
			1 725 20	3	03/	10/202	TOTAL TAX 4,161.52
		ICIPAL TAX	1,735.20				TOTAL STATE PAYMENT
M	UNICIPAL STA			4	05/	10/202	24
	MUNICIPAL NE	ET TAX DUE					TOTAL NET TAX DUE

#### DETACH THE STUBS BELOW AND RETURN WITH YOUR PAYMENT

### TOWN OF READSBORO **TAX YEAR** 023-2024

1ST	PAYMENT	DUE
09/1	0/2023	
0	WNER NAM	Œ
PANCIERA	CARL	
I	PARCEL II	)
T14X530.		
TRUOMA		
DUE		
AMOUNT		0.00
PAID		0.00
Bal		
Due		

### TOWN OF READSBORO TAX YEAR 023-2024

P	AYMEN	Т	DUE			
12/10/2023						
OWI	NER N	ΑM	Œ			
RA	CARL					
PA	RCEL	I	D			
).						
			0.00			
			0.00			
	′10 <b>OWI</b> RA	OWNER N RA CARL PARCEL	OWNER NAM RA CARL PARCEL I			

### TOWN OF READSBORO **TAX YEAR**023-2024

3RI	PAYMENT DUE					
03,	/10/2024					
	OWNER NAME					
PANCIER	A CARL					
	PARCEL ID					
T14X53	T14X530.					
AMOUNT						
DUE						
AMOUNT	0.00					
PAID	0.00					
Bal						
Due						

<b>4</b> TH	I	PAYM	ENT	DUE	C	
05/10/2024						
C	ΟW	NER I	MAN	E		
PANCIERA	1	CARL				
	P	ARCEI	i I	D		
T14X530						
AMOUNT						
DUE						
AMOUNT				Λ	0.0	
PAID				0.	00	
Bal						
Due						











## TOWN OF READSBORO

## PO BOX 187

## READSBORO VT 05350 clerk@readsborovt.org (802) 423-5405

Turn over to the new owner if you have sold this property.

PARCEL ID	BILL DATE	TAX YEAR
T06X190.	07/18/2023	2023-2024

TAXES UNPAID AFTER THE DUE DATE ARE DELINQUENT. MAXIMUM INTEREST AS ALLOWED BY LAW WILL BE CHARGED IN ADDITION TO A COLLECTORS FEE OF 8%. YOUR COOPERATION IS GREATLY APPRECIATED.

Description: LAND Location: CASE LANE

TAX BILL

PARK FORESTRY NY LLC 185 CANFIELD DRIVE STAMFORD CT 06902

SPAN # 513-161-10618 SCL CODE: 161 TOTAL PARCEL ACRES 90.50

FOR INCOME TAX PURPOSES

ASSESSED V	ALUE	NONHOMESTEAD
REAL	81,400	81,400
EXEMPTION		
LAND USE	65,300	65 <b>,</b> 300
TOTAL TAXABLE VALUE	16,100	16,100
GRAND LIST VALUES	161.00	161.00

( GRAND LIST	VALUES	101.00			101.00	
	MUNICIPAL TA	XES			EDUCATION TAXES	
TAX RATE NAME	TAX RATE	x GRAND LIST =	TAXES	TAX RATE NAME	TAX RATE x GRAND LIST =	TAXES
Municipal	1.0189	x161.00=	164.04			
Local Agreement	0.0103	x161.00=	1.66	NONHOMESTEAD EDUCA	TION 1.4391 x161.00=	231.70
					se side for education alculation information.	
				Payments	TOTAL EDUCATION TAX	231.70
				1 09/10/2023	EDUCATION STATE PAYMENT	
					EDUCATION NET TAX DUE	
				2 12/10/2023	TAX SUMMARY	
					Municipal + Education	n
	TOTAL MUNI	CTDAT MAY	165.70	3 03/10/2024	TOTAL TAX	397.40
,	MUNICIPAL STAT		100.70		TOTAL STATE PAYMENT	
•	MUNICIPAL NE			4 05/10/2024	TOTAL NET TAX DUE	
						_

#### DETACH THE STUBS BELOW AND RETURN WITH YOUR PAYMENT

### TOWN OF READSBORO **TAX YEAR** 023-2024

$\overline{}$	
1ST	PAYMENT DUE
09/1	10/2023
(	OWNER NAME
PARK FOR	ESTRY NY LLC
	PARCEL ID
T06X190.	
AMOUNT	
DUE	
TUNOMA	0.00
PAID	0.00
Bal	
Due	

### TOWN OF READSBORO **TAX YEAR** 023-2024

2NE	PAYMENT DUE
12/	10/2023
	OWNER NAME
PARK FO	DRESTRY NY LLC
	PARCEL ID
T06X190	).
AMOUNT	
DUE	
TRUOMA	0.00
PAID	
Bal	
Due	

#### TOWN OF READSBORO **TAX YEAR**023-2024

3RI	PAYMENT DUE
03,	/10/2024
	OWNER NAME
PARK FO	RESTRY NY LLC
	PARCEL ID
T06X19	0.
AMOUNT	
DUE	
AMOUNT	0.00
PAID	0.00
Bal	
Due	
	·

<b>4</b> TH	PAYMENT DUE
05,	/10/2024
C	WNER NAME
PARK FOR	ESTRY NY LLC
	PARCEL ID
T06X190.	
AMOUNT	
DUE	
AMOUNT	0.00
PAID	0.00
Bal	
Due	











## TOWN OF READSBORO

## PO BOX 187

## READSBORO VT 05350 clerk@readsborovt.org (802) 423-5405

Turn over to the new owner if you have sold this property.

 PARCEL ID
 BILL DATE
 TAX YEAR

 123X730.
 07/18/2023
 2023-2024

TAXES UNPAID AFTER THE DUE DATE ARE DELINQUENT. MAXIMUM INTEREST AS ALLOWED BY LAW WILL BE CHARGED IN ADDITION TO A COLLECTORS FEE OF 8%. YOUR COOPERATION IS GREATLY APPRECIATED.

Description: LAND & DWELLING Location: 1643 KING HILL RD

TAX BILL

PARRICK JOANN 1643 KING HILL ROAD READSBORO VT 05350

ASSESSED VALUE

TOTAL MUNICIPAL TAX

MUNICIPAL STATE PAYMENT

MUNICIPAL NET TAX DUE

 SPAN # 513-161-10672
 SCL CODE: 161

 TOTAL PARCEL ACRES
 3.50

FOR INCOME TAX PURPOSES

TOTAL TAX

TOTAL STATE PAYMENT

TOTAL NET TAX DUE

NONHOMESTEAD

REAL		184,800							18	84 <b>,</b> 800	
TOTAL TAXABLE	VALUE	184,800							18	84,800	
GRAND LIST V	<b>VALUES</b>	1,848.00							1,8	848.00	
	MUNICIPAL T								ON TAXES		
TAX RATE NAME	TAX RATE	x GRAND LIST =	TAXES	TAX	RATE	NAME		TAX RATE	x GRAND L	IST =	TAXES
Municipal Local Agreement	1.0189 0.0103	x1,848.00= x1,848.00=	1,882.91 19.03		OMESTE	AD EDUC	ATION	1.4391	x1,848	8.00=	2,659.46
								for educat on informa			
					Payme	nts	_ <b>T</b>	OTAL EDU	CATION TAX	K	2,659.46
				1	09/1	0/2023			TE PAYMENT ET TAX DUE		
				2	12/	0/2023			AX SUMMA		'n

#### DETACH THE STUBS BELOW AND RETURN WITH YOUR PAYMENT

1,901.94

# TOWN OF READSBORO TAX YEAR 023-2024

O9/10/2023

OWNER NAME

PARRICK JOANN

PARCEL ID

T23X730.

AMOUNT
DUE

AMOUNT
21.94

PAID

Bal

Due

## TOWN OF READSBORO

TAX YEAR 023-2024

PAIR	IENT.	DUE '
10/20	23	
OWNER	NAN	Œ
( JOAN	IN	
PARCI	EL I	D
).		
		0.00
		_
	OWNER  OUT  OUT  OUT  OUT  OUT  OUT  OUT  OU	OWNER NAME JOANN PARCEL I

# TOWN OF READSBORO TAX YEAR023-2024

03/10/2024

05/10/2024

O3/10/2024

OWNER NAME

PARRICK JOANN

PARCEL ID

T23X730.

AMOUNT
DUE

AMOUNT
PAID

Bal
Due

# **TOWN OF READSBORO TAX YEAR** 2023-2024

4,561.40

<b>4</b> TH	PAYMEN	T	DUE \
05,	/10/202	4	
C	WNER N	<b>MF</b>	1
PARRICK	JOANN		
	PARCEL	ID	)
T23X730.			
AMOUNT			
DUE			
AMOUNT			0.00
PAID			0.00
Bal	·		•
Due			









## TOWN OF READSBORO

### PO BOX 187

## READSBORO VT 05350 clerk@readsborovt.org (802) 423-5405

Turn over to the new owner if you have sold this property.

 PARCEL ID
 BILL DATE
 TAX YEAR

 T16X250.
 07/18/2023
 2023-2024

TAXES UNPAID AFTER THE DUE DATE ARE DELINQUENT. MAXIMUM INTEREST AS ALLOWED BY LAW WILL BE CHARGED IN ADDITION TO A COLLECTORS FEE OF 8%. YOUR COOPERATION IS GREATLY APPRECIATED.

Description: LAND & DWELLING Location: 598 SHIPPEE HILL RD

TAX BILL

PASZKO JOEL 598 SHIPPEE HILL ROAD READSBORO VT 05350 HOUSESITE TAX INFORMATION
SPAN # 513-161-10691 SCL CODE: 161
TOTAL PARCEL ACRES 6.10
HOUSESITE VALUE 121,000
HOUSESITE EDUCATION TAX 1,601.68
HOUSESITE MUNICIPAL TAX 1,245.33
HOUSESITE TOTAL TAX 2,847.01

FOR INCOME TAX PURPOSES

ASSESSED VALUE					HOMESTEA	AD
REAL		148,700		14	8,700	
TOTAL TAXABLE	. VALUE	148,700		14	8 <b>,</b> 700	
GRAND LIST	VALUES	1,487.00		1,4	87.00	
TAX RATE NAME	MUNICIPAL TA	XES x GRAND LIST =	TAXES	TAX RA	TE NAME	EDUCATION TAXES  TAX RATE x GRAND LIST = TAXES
Municipal Local Agreement	1.0189 0.0103	x1,487.00= x1,487.00=	1,515.10 15.32	HOMESTE	AD EDUCATIO	ION 1.3237 x1,487.00= 1,968.34
						erse side for education calculation information.
				Pa	yments	TOTAL EDUCATION TAX 1,968.34
				1	09/10/2023	EDUCATION STATE PAYMENT EDUCATION NET TAX DUE
				2	12/10/2023	TAX SUMMARY Municipal + Education
	TOTAL MUNI		1,530.42	3	03/10/2024	TOTAL TAX 3,498.76
M	MUNICIPAL STAT MUNICIPAL NE			4	05/10/2024	TOTAL STATE PAYMENT TOTAL NET TAX DUE

#### DETACH THE STUBS BELOW AND RETURN WITH YOUR PAYMENT

# TOWN OF READSBORO TAX YEAR 023-2024

1ST	PAYMENT	DUE
09/	10/2023	
(	OWNER NAM	Œ
PASZKO J	OEL	
	PARCEL II	)
T16X250.		
AMOUNT		
DUE		
AMOUNT		0.00
PAID		0.00
Bal		
Due		)

# TOWN OF READSBORO TAX YEAR 023-2024

2ND PAYMENT DUE

12/10/2023

OWNER NAME

PASZKO JOEL

PARCEL ID

T16X250.

TRUOMA	
DUE	
TRUOMA	0.00
PAID	0.00
Bal	
Dua	

## TOWN OF READSBORO TAX YEAR023-2024

3RI	PAYMENT	DUE
03	/10/2024	
	OWNER NA	ME
PASZKO	JOEL	
	PARCEL I	D
T16X25	0.	
AMOUNT		
DUE		
AMOUNT		0.00
PAID		0.00
Bal		
Due		

<b>4</b> TH	PAYMENT DUE			
05,	05/10/2024			
C	WNER NAME			
PASZKO J	OEL			
	PARCEL ID			
T16X250.	•			
AMOUNT				
DUE				
AMOUNT	0.00			
PAID	0.00			
Bal				
Due				









## TOWN OF READSBORO

### PO BOX 187

## READSBORO VT 05350 clerk@readsborovt.org (802) 423-5405

Turn over to the new owner if you have sold this property.

 PARCEL ID
 BILL DATE
 TAX YEAR

 T29X330.
 07/18/2023
 2023-2024

TAXES UNPAID AFTER THE DUE DATE ARE DELINQUENT. MAXIMUM INTEREST AS ALLOWED BY LAW WILL BE CHARGED IN ADDITION TO A COLLECTORS FEE OF 8%. YOUR COOPERATION IS GREATLY APPRECIATED.

Description: LAND & DWELLING Location: 715 BAILEY HILL RD

TAX BILL

PAVIN DEBRA 715 BAILEY HILL ROAD READSBORO VT 05350 HOUSESITE TAX INFORMATION
SPAN # 513-161-10121 SCL CODE: 161
TOTAL PARCEL ACRES 20.00
HOUSESITE VALUE 153,200
HOUSESITE EDUCATION TAX 2,027.91
HOUSESITE MUNICIPAL TAX 1,576.73
HOUSESITE TOTAL TAX 3,604.64

FOR INCOME TAX PURPOSES

ASS	ESSED VALUE		HOMESTEA	AD.	
REAL	172,000		172,000		
TOTAL TAXABLE VA			172,000		
GRAND LIST VAL	UES 1,720.00	1	1,720.00		
TAX RATE NAME	UNICIPAL TAXES TAX RATE x GRAND LIST =	TAXES	TAX RATE NAME	EDUCATION TAXES TAX RATE x GRAND LIST =	TAXES
Municipal Local Agreement	1.0189 x1,720.00= 0.0103 x1,720.00=	1,752.48 17.72	HOMESTEAD EDUCATION	DN 1.3237 x1,720.00=	2,276.76
				rse side for education calculation information.	
			Payments	TOTAL EDUCATION TAX	2,276.76
			1 09/10/2023	EDUCATION STATE PAYMENT EDUCATION NET TAX DUE	
			2 12/10/2023	TAX SUMMARY	_
_		1 770 00	3 03/10/2024	Municipal + Education TOTAL TAX	on 4,046.96
	OTAL MUNICIPAL TAX	1,770.20	4 05/10/2024	TOTAL STATE PAYMENT	•
	NICIPAL NET TAX DUE		03/10/2024	TOTAL NET TAX DUE	

#### DETACH THE STUBS BELOW AND RETURN WITH YOUR PAYMENT

TOWN OF READSBORO
TAX YEAR 023-2024

1ST	PAYMENT	DUE		
09/1	10/2023			
(	OWNER NAM	Œ		
PAVIN DE	PAVIN DEBRA			
	PARCEL II	)		
T29X330.				
AMOUNT				
DUE				
TOUOMA		0.00		
PAID				
Bal				
Due				

TOWN OF READSBORO
TAX YEAR 023-2024

2NE	PAYMENT DUE					
12/	12/10/2023					
	OWNER NAME					
PAVIN I	DEBRA					
	PARCEL ID					
T29X330.						
AMOUNT						
DUE						
TRUOMA	0.00					
PAID						
Bal						
Due						


TOWN OF READSBORO
TAX YEAR023-2024

( 3RI	PAYMENT DUE			
03,	/10/2024			
	OWNER NAME			
PAVIN D	EBRA			
	PARCEL ID			
T29X33	T29X330.			
AMOUNT				
DUE				
AMOUNT	0.00			
PAID	0.00			
Bal				
Due				

( 4TH	PAYMENT	DUE
05,	/10/2024	
C	WNER NAM	Œ
PAVIN DE	BRA	
	PARCEL I	D
T29X330.		
AMOUNT		
DUE		
AMOUNT		0.00
PAID		0.00
Bal		
Due		











## TOWN OF READSBORO

## PO BOX 187

## READSBORO VT 05350 clerk@readsborovt.org (802) 423-5405

Turn over to the new owner if you have sold this property.

PARCEL ID BILL DATE | TAX YEAR T01X070. 07/18/2023 2023-2024

TAXES UNPAID AFTER THE DUE DATE ARE DELINQUENT. MAXIMUM INTEREST AS ALLOWED BY LAW WILL BE CHARGED IN ADDITION TO A COLLECTORS FEE OF 8%. YOUR COOPERATION IS GREATLY APPRECIATED.

SPAN # 513-161-10621

Description: LAND & DWELLING Location: 4991 VT ROUTE 100

TAX BILL

PAYNE ELLEN D MARTZ JASUN A 797 WEAVER ST

LARCHMONT NY 10538

TOTAL PARCEL ACRES

SCL CODE: 161

3.00

FOR INCOME TAX PURPOSES

ALUE				NONHOMESTEAD	)
201,000				201,000	
201 000				201 000	
201,000				201,000	
2,010.00				2,010.00	
TAXES			EDUCATIO	ON TAXES	$\overline{}$
x GRAND LIST =	TAXES	TAX RATE NAME	TAX RATE	x GRAND LIST =	TAXES
9 x2,010.00=	2,047.99				
3 x2,010.00=	20.70	NONHOMESTEAD EDUCATION	1.4391	x2,010.00=	2,892.59
		See reverse sid	e for educat:	ion	
	201,000 2,010.00 TAXES x GRAND LIST = 9 x2,010.00=	201,000  201,000  2,010.00  TAXES  x GRAND LIST = TAXES  9 x2,010.00= 2,047.99	201,000  201,000  2,010.00  TAXES	201,000  2,010.00  TAXES  x GRAND LIST = TAXES TAX RATE NAME TAX RATE  9	201,000  201,000  201,000  201,000  2,010.00  2,010.00  TAXES  x GRAND LIST = TAXES TAX RATE NAME TAX RATE x GRAND LIST =  9 x2,010.00= 2,047.99

MUNICIPAL TAXES						ED	OUCATIO	N TAXE	S	`	
TAX RATE NAME	TAX RATE	x GRAND L	IST = TAXE	TA:	X RATE	NAME	TAX	RATE	x GRA	ND LIST =	TAXES
Municipal Local Agreement	1.0189 0.0103	x2,010 x2,010	•		IHOMESTE	EAD EDUC	ATION	1.4391	x	2,010.00=	2,892.59
		, ,			S	Gee reve	rse side for calculation i	educati	Lon	, 0.10.00	2,032.03
					Payme	ents	TOTA	L EDUC	CATION	TAX	2,892.59
				1	09/	10/2023	EDUCATIO	N STA	TE PAY	MENT	
							EDUCAT	ION N	ET TAX	DUE	
				2	12/	10/2023		п	AX SU	MMARY	
							M	unici	pal +	Educat	ion
	TOTAL MUNIC	CTDAT TAY	<b>x</b> 2,068.	3	03/	10/2024		TOT	L TAX		4,961.28
M	UNICIPAL STAT		· <b>-</b>	1	0.5.4	110 10001	TOTAL ST	ATE P	AYMENT	!	
	MUNICIPAL NE			1	05/	10/2024	TOTAL	NET T	AX DUE	1	

#### DETACH THE STUBS BELOW AND RETURN WITH YOUR PAYMENT

### TOWN OF READSBORO **TAX YEAR** 023-2024

1ST	PAYMENT DUE			
09/1	10/2023			
	OWNER NAME			
PAYNE EL	LEN D			
	PARCEL ID			
I ANCELL ID				
r01x070.				
AMOUNT				
DUE				
TOUNT	0.00			
PAID	0.00			
Bal				
Due				

### TOWN OF READSBORO **TAX YEAR** 023-2024

2NE	PAYMENT DUE			
12/	10/2023			
	OWNER NAME			
PAYNE I	ELLEN D			
	PARCEL ID			
T01X070.				
AMOUNT				
DUE				
TRUOMA	0.00			
PAID	0.00			
Bal				
Due	,			

### TOWN OF READSBORO TAX YEAR023-2024

3RI	PAYMENT DUE
03,	/10/2024
	OWNER NAME
PAYNE E	LLEN D
	PARCEL ID
T01X07	0.
AMOUNT	
DUE	
AMOUNT	0.00
PAID	0.00
Bal	
Due	

<b>4</b> TH	I PAYMENT DUE		
05/10/2024			
OWNER NAME			
PAYNE ELLEN D			
	PARCEL ID		
T01X070.			
THUUMA			
DUE			
TUUOMA	0.00		
PAID	0.00		
Bal			
Due		ر	









## TOWN OF READSBORO

### PO BOX 187

## READSBORO VT 05350 clerk@readsborovt.org (802) 423-5405

Turn over to the new owner if you have sold this property.

 PARCEL ID
 BILL DATE
 TAX YEAR

 VTNL057.
 07/18/2023
 2023-2024

TAXES UNPAID AFTER THE DUE DATE ARE DELINQUENT. MAXIMUM INTEREST AS ALLOWED BY LAW WILL BE CHARGED IN ADDITION TO A COLLECTORS FEE OF 8%. YOUR COOPERATION IS GREATLY APPRECIATED.

Description: LAND & DWELLING Location: 104 WHEELER DR

TAX BILL

 SPAN # 513-161-10594
 SCL CODE: 161

 TOTAL PARCEL ACRES
 100.00

PECK CLARENCE & ZENNIE E TRUSTEE 30 ORCHARD HILL DR STRATFORD CT 06614

FOR INCOME TAX PURPOSES

		TON INCOME IN TONIONED
ASSESSED V	ALUE	NONHOMESTEAD
REAL	191,100	191,100
EXEMPTION		
LAND USE	101,300	101,300
TOTAL TAXABLE VALUE	89,800	89,800
GRAND LIST VALUES	898.00	898.00

GRAND LIST	VALUES	0,00.00				
	MUNICIPAL T	AXES			EDUCATION TAXES	
TAX RATE NAME	TAX RATE	x GRAND LIST =	TAXES	TAX RATE NAME	TAX RATE x GRAND LIST	= TAXES
Municipal	1.0189	x898.00=	914.96	5		
Local Agreement	0.0103	x898.00=	9.25	NONHOMESTEAD EDUCA	TION 1.4391 x898.00=	1,292.31
					se side for education calculation information.	
				Payments	TOTAL EDUCATION TAX	1,292.31
				1 09/10/2023	EDUCATION STATE PAYMENT EDUCATION NET TAX DUE	
				2 12/10/2023	TAX SUMMARY	•
				3 03/10/2024	Municipal + Educat	
·	TOTAL MUN	ICIPAL TAX	924.21		TOTAL TAX	2,216.52
1	MUNICIPAL STA			4 05/10/2024	TOTAL STATE PAYMENT	
•	MUNICIPAL NE			03/10/2024	TOTAL NET TAX DUE	

#### DETACH THE STUBS BELOW AND RETURN WITH YOUR PAYMENT

# TOWN OF READSBORO TAX YEAR 023-2024

O9/10/2023

OWNER NAME
PECK CLARENCE & ZENNIE E

PARCEL ID

VINL057.

AMOUNT
DUE

AMOUNT
0.00

# TOWN OF READSBORO TAX YEAR 023-2024

PAYMENT DUE			
12/10/2023			
OWNER NAME			
LARENCE & ZENNIE E			
PARCEL ID			
VTNL057.			
0.00			

## TOWN OF READSBORO TAX YEAR023-2024

3RI	PAYMENT DUE	
03/10/2024		
	OWNER NAME	
PECK CL	ARENCE & ZENNIE E	
	PARCEL ID	
VTNL057.		
AMOUNT		
DUE		
AMOUNT	0.00	
PAID	0.00	
Bal		
Due		

# **TOWN OF READSBORO TAX YEAR** 2023-2024

<b>4</b> TH	PAYMENT DUE		
05/10/2024			
OWNER NAME			
PECK CLA	RENCE & ZENNIE E		
	PARCEL ID		
VTNL057.	•		
TRUOMA			
DUE			
AMOUNT	0.00		
PAID	0.00		
Bal			
Due			



Bal Due







## TOWN OF READSBORO

#### PO BOX 187

#### READSBORO VT 05350 clerk@readsborovt.org (802) 423-5405

Turn over to the new owner if you have sold this property.

BILL DATE	TAX YEAR
07/18/2023	2023-2024

TAXES UNPAID AFTER THE DUE DATE ARE DELINQUENT. MAXIMUM INTEREST AS ALLOWED BY LAW WILL BE CHARGED IN ADDITION TO A COLLECTORS FEE OF 8%. YOUR COOPERATION IS GREATLY APPRECIATED.

Description: LAND Location: SMITH DRIVE

TAX BILL

 SPAN # 513-161-10593
 SCL CODE: 161

 TOTAL PARCEL ACRES
 216.00

PECK CLARENCE & ZENNIE TRUSTEE 30 ORCHARD HILL DR

STRATFORD CT 06614

FOR INCOME TAX PURPOSES

ASSESSED V	ALUE	NONHOMESTEAD
REAL	216,000	216,000
EXEMPTION		
LAND USE	149,800	149,800
TOTAL TAXABLE VALUE	66,200	66,200
GRAND LIST VALUES	662.00	662.00

( GRAND LIST	VALUES	002.00			002.00
	MUNICIPAL T	AXES			EDUCATION TAXES
TAX RATE NAME	TAX RATE	x GRAND LIST =	TAXES	TAX RATE NAME	E TAX RATE $x$ GRAND LIST = TAXE
Municipal	1.0189	x662.00=	674.50		
Local Agreement	0.0103	x662.00=	6.82	NONHOMESTEAD ED	DUCATION 1.4391 x662.00= 952.
					everse side for education
				tax rate	te calculation information.
				Payments	TOTAL EDUCATION TAX 952.
				1 09/10/202	023 EDUCATION STATE PAYMENT
					EDUCATION NET TAX DUE
				2 12/10/202	TAX SUMMARY
					Municipal + Education
				3 03/10/202	024 TOTAL TAX 1,634.0
	TOTAL MUN	ICIPAL TAX	681.32		,
	MUNICIPAL STA	TE PAYMENT		4 05/10/202	TOTAL STATE PAYMENT
	MUNICIPAL N	ET TAX DUE			TOTAL NET TAX DUE
·				1	

#### DETACH THE STUBS BELOW AND RETURN WITH YOUR PAYMENT

## TOWN OF READSBORO TAX YEAR 023-2024

1ST PAYMENT DUE

09/10/2023

OWNER NAME

PECK CLARENCE & ZENNIE

PARCEL ID

T01x025.

AMOUNT
DUE

AMOUNT
PAID

Bal
Due

## TOWN OF READSBORO TAX YEAR 023-2024

2ND PAYMENT DUE

12/10/2023

OWNER NAME

PECK CLARENCE & ZENNIE

PARCEL ID

T01X025.

AMOUNT
DUE

AMOUNT
PAID

Bal
Due

## TOWN OF READSBORO TAX YEAR023-2024

3RD PAYMENT DUE

03/10/2024

OWNER NAME

PECK CLARENCE & ZENNIE

PARCEL ID

T01X025.

AMOUNT DUE

AMOUNT DUE

AMOUNT PAID

Bal
Due

<b>4</b> TH	PAYMENT DUE			
05/10/2024				
C	WNER NAME			
PECK CLA	RENCE & ZENNIE			
	PARCEL ID			
T01X025.	,			
TRUOMA				
DUE				
AMOUNT	0.00			
PAID	0.00			
Bal				
Due				









## TOWN OF READSBORO

#### PO BOX 187

#### READSBORO VT 05350 clerk@readsborovt.org (802) 423-5405

Turn over to the new owner if you have sold this property.

PARCEL ID BILL DATE TAX YEAR T25X470. 07/18/2023 2023-2024

TAXES UNPAID AFTER THE DUE DATE ARE DELINQUENT. MAXIMUM INTEREST AS ALLOWED BY LAW WILL BE CHARGED IN ADDITION TO A COLLECTORS FEE OF 8%. YOUR COOPERATION IS GREATLY APPRECIATED.

Description: LAND & DWELLING Location: 1232 POTTER HILL RD

TAX BILL

PELLETIER MICHAEL A 1232 POTTER HILL ROAD READSBORO VT 05350

HOUSESITE TAX INFORMATION SPAN # 513-161-10599 SCL CODE: 161 TOTAL PARCEL ACRES 12.10 HOUSESITE VALUE 140,600 HOUSESITE EDUCATION TAX 1,861.12 HOUSESITE MUNICIPAL TAX 1,447.06 HOUSESITE TOTAL TAX 3,308.18

FOR INCOME TAX PURPOSES

	ASSESSED VA	LUE		HOMESTE	AD	
REAL		154,800		154,800		
TOTAL TAXABLE	VALUE	154,800		154,800		
GRAND LIST	VALUES	1,548.00		1,548.00		
TAX RATE NAME	MUNICIPAL TA TAX RATE	XES x GRAND LIST =	TAXES	TAX RATE NAME	EDUCATION TAXES  TAX RATE x GRAND LIST =	TAXES
Municipal Local Agreement	1.0189 0.0103	x1,548.00= x1,548.00=	1,577.25 15.94		2022	2,049.09
					rse side for education calculation information.	
				Payments	TOTAL EDUCATION TAX	2,049.09
				1 09/10/2023	EDUCATION STATE PAYMENT EDUCATION NET TAX DUE	
				2 12/10/2023	TAX SUMMARY Municipal + Education	a
	TOTAL MUNI	CIPAL TAX	1,593.19	3 03/10/2024	TOTAL TAX	3,642.28
M	UNICIPAL STAT MUNICIPAL NE			4 05/10/2024	TOTAL STATE PAYMENT TOTAL NET TAX DUE	

#### DETACH THE STUBS BELOW AND RETURN WITH YOUR PAYMENT

#### TOWN OF READSBORO **TAX YEAR** 023-2024

$\overline{}$	
1ST_	PAYMENT DUE
09/1	10/2023
(	OWNER NAME
PELLETIE	R MICHAEL A
	PARCEL ID
T25X470.	
AMOUNT	
DUE	
TUUOMA	0.00
PAID	0.00
Bal	
Due	

#### TOWN OF READSBORO **TAX YEAR** 023-2024

2NE	PAYMENT DUE
12/	10/2023
	OWNER NAME
PELLET	IER MICHAEL A
	PARCEL ID
T25X470	).
AMOUNT	
DUE	
AMOUNT	0.00
PAID	0.00
Bal	_
Due	

#### TOWN OF READSBORO TAX YEAR023-2024

3RI	PAYMENT DUE			
03.	03/10/2024			
	OWNER NAME			
PELLETI	ER MICHAEL A			
	PARCEL ID			
T25X47	T25X470.			
AMOUNT				
DUE				
AMOUNT	0.00			
PAID	0.00			
Bal				
Due				

4TH	PAYMENT	DUE \
05	/10/2024	
C	WNER NAME	
PELLETIE	R MICHAEL A	
	PARCEL ID	
T25X470	,	
AMOUNT		
DUE		
AMOUNT		0.00
PAID		0.00
Bal		·
Due		











### TOWN OF READSBORO

## PO BOX 187

#### READSBORO VT 05350 clerk@readsborovt.org (802) 423-5405

Turn over to the new owner if you have sold this property.

PARCEL ID	BILL DATE	TAX YEAR
T16X350.	07/18/2023	2023-2024

TAXES UNPAID AFTER THE DUE DATE ARE DELINQUENT. MAXIMUM INTEREST AS ALLOWED BY LAW WILL BE CHARGED IN ADDITION TO A COLLECTORS FEE OF 8%. YOUR COOPERATION IS GREATLY APPRECIATED.

SPAN # 513-161-10171

Description: LAND & DWELLING Location: 714 SHIPPEE HILL RD

TAX BILL

TOTAL PARCEL ACRES

SCL CODE: 161

59.80

PEREIRA III MIGUEL ANGEL BOUMAN AMBER BRIANNE 677-200 LORNA LANE #120

TOTAL MUNICIPAL TAX

MUNICIPAL STATE PAYMENT

MUNICIPAL NET TAX DUE

ADIN CA 96006

ASSESSED VALUE

FOR INCOME TAX PURPOSES

NONHOMESTEAD

REAL		408,200				408	,200
TOTAL TAXABLE	VALUE	408,200				408	,200
GRAND LIST	VALUES	4,082.00				4,082	2.00
	MUNICIPAL T					ATION TAXES	
TAX RATE NAME	TAX RATE	x GRAND LIST =	TAXES	TAX RATE NAME	TAX R	ATE x GRAND LIST	T = TAXES
Municipal Local Agreement	1.0189 0.0103	x4,082.00= x4,082.00=	4,159.15 42.04	NONHOMESTEAD EDUCA	ATION 1.	4391 x4,082.0	O= 5,874.41
					sse side for ed		
				Payments	TOTAL	EDUCATION TAX	5,874.41
				1 09/10/2023		STATE PAYMENT N NET TAX DUE	
				2 12/10/2023	Mun	TAX SUMMARY	
			4 201 10	3 03/10/2024		TOTAL TAX	10,075.60

#### DETACH THE STUBS BELOW AND RETURN WITH YOUR PAYMENT

4,201.19

#### TOWN OF READSBORO **TAX YEAR** 023-2024

1ST	PAYMENT DUE
09/2	10/2023
(	OWNER NAME
PEREIRA	III MIGUEL ANGEL
	PARCEL ID
T16X350.	
AMOUNT	
DUE	
THUOMA	0.00
PAID	0.00
Bal	
Due	,

#### TOWN OF READSBORO **TAX YEAR** 023-2024

PAYMENT DUE
10/2023
OWNER NAME
A III MIGUEL ANGEL
PARCEL ID
).
0.00
0.00

#### TOWN OF READSBORO TAX YEAR023-2024

05/10/2024

TOTAL STATE PAYMENT

TOTAL NET TAX DUE

3RI	PAY	MENT	DUE	
03.	/10/2	2024		
	OWNE	R NAM	Æ	
PEREIRA	III	MIGUEL	ANGEL	
	PAR	CEL I	D	
T16X35	0.			
AMOUNT				
DUE				
AMOUNT			0.00	
PAID			0.00	
Bal				
Due				,

<b>4</b> TH	P.	YME	1T	DUE				
05,	/10	/202	4					
C	OWNER NAME							
PEREIRA	III	MIGUI	ΞL	ANGEL				
	PAF	RCEL	II	)				
T16X350.	,							
AMOUNT		•						
DUE								
TUUOMA				0.00				
PAID				0.00				
Bal								
Due								









## TOWN OF READSBORO

### PO BOX 187

### READSBORO VT 05350 clerk@readsborovt.org (802) 423-5405

Turn over to the new owner if you have sold this property.

PARCEL ID	BILL DATE	TAX YEAR
VECR081.	07/18/2023	2023-2024

TAXES UNPAID AFTER THE DUE DATE ARE DELINQUENT. MAXIMUM INTEREST AS ALLOWED BY LAW WILL BE CHARGED IN ADDITION TO A COLLECTORS FEE OF 8%. YOUR COOPERATION IS GREATLY APPRECIATED.

Description: LAND & DWELLING Location: 99 ECCHER LANE

TAX BILL

SPAN # 513-161-10601

SCL CODE: 161

TOTAL PARCEL ACRES

0.75

PERENICK BARUZZI ELIZABETH REVOCABLE TRUST

PO BOX 305

READSBORO VT 05350

FOR INCOME TAX PURPOSES

1	ASSESSED VA	LUE				NONHOMESTEAD	
REAL		120,600				120,600	
TOTAL TAXABLE	VALUE	120,600				120,600	
GRAND LIST V	/ALUES	1,206.00				1,206.00	
	MUNICIPAL T	AXES			EDUCATIO	N TAXES	$\overline{}$
TAX RATE NAME	TAX RATE	x GRAND LIST =	TAXES	TAX RATE NAME	TAX RATE	x GRAND LIST =	TAXES
Municipal	1.0189	x1,206.00=	1,228.79				
Local Agreement	0.0103	x1,206.00=	12.42	NONHOMESTEAD EDUCATION	1.4391	x1,206.00=	1,735.55

Municipal 1.0189 x1,206.00= 1,228.79 Local Agreement 0.0103 x1,206.00= 12.42 NONHOMESTEAD EDUCATION 1.4391 x1,206.00= 1,735    See reverse side for education tax rate calculation information.	MUNICIPAL TAXES						EDUCATION TAXES								
Local Agreement 0.0103 x1,206.00= 12.42 NONHOMESTEAD EDUCATION 1.4391 x1,206.00= 1,735  See reverse side for education tax rate calculation information.    Payments   TOTAL EDUCATION TAX   1,735.	TAX RATE NAME	TAX RATE	x GRAND I	IST =	TAXES	TAX	RATE	NAME		TAX	RATE	x GRAN	D LIST	=	TAXES
See reverse side for education tax rate calculation information.    Payments	Municipal	1.0189	x1,20	6.00=	1,228.79										
Payments 1 09/10/2023 TOTAL EDUCATION TAX 1,735.  1 09/10/2023 EDUCATION STATE PAYMENT EDUCATION NET TAX DUE  2 12/10/2023 TAX SUMMARY  Municipal + Education  TOTAL MUNICIPAL TAX MUNICIPAL STATE PAYMENT  4 05/10/2024 TOTAL STATE PAYMENT  TOTAL STATE PAYMENT  TOTAL STATE PAYMENT	Local Agreement	0.0103	x1,20	6.00=	12.42	NONHO	DMESTE	AD EDUC	CATION		1.4391	x1	,206.00=	= ;	1,735.55
TOTAL MUNICIPAL TAX MUNICIPAL STATE PAYMENT  MUNICIPAL STATE PAYMENT  1 09/10/2023 EDUCATION STATE PAYMENT EDUCATION NET TAX DUE  2 12/10/2023 TAX SUMMARY  Municipal + Education  3 03/10/2024 TOTAL TAX 2,976.  4 05/10/2024 TOTAL STATE PAYMENT															
EDUCATION NET TAX DUE  2 12/10/2023 TAX SUMMARY  Municipal + Education  TOTAL MUNICIPAL TAX 1,241.21  MUNICIPAL STATE PAYMENT  1,241.21  4 05/10/2024 TOTAL STATE PAYMENT  TOTAL STATE PAYMENT						1	Payme	nts	┑ '	TOTAI	L EDU	CATION	TAX	1	,735.55
2 12/10/2023  TAX SUMMARY  Municipal + Education  TOTAL MUNICIPAL TAX MUNICIPAL STATE PAYMENT  1,241.21 4 05/10/2024  TOTAL STATE PAYMENT  TOTAL STATE PAYMENT						1	09/1	10/2023	EDUC.	ATIO	N STA	TE PAYM	ENT		
TOTAL MUNICIPAL TAX MUNICIPAL STATE PAYMENT  TOTAL STATE PAYMENT  TOTAL STATE PAYMENT  TOTAL STATE PAYMENT  4 05/10/2024  TOTAL STATE PAYMENT									ED	UCAT:	ION N	ET TAX	DUE		
TOTAL MUNICIPAL TAX MUNICIPAL STATE PAYMENT  1,241.21 4 05/10/2024 TOTAL TAX 2,976.						2	12/1	10/2023	3		11	'AX SUM	MARY		
TOTAL MUNICIPAL TAX 1,241.21  MUNICIPAL STATE PAYMENT  4 05/10/2024  TOTAL TAX 2,976.										Μī	ınici	pal +	Educa	tion	
MUNICIPAL STATE PAYMENT  4 05/10/2024  TOTAL STATE PAYMENT					1 041 01	-	03/1	10/2024	ļ.		TOTA	AL TAX		2,	976.76
MUNICIPAL STATE PAIMENT 4 05/10/2024		TOTAL MUNI	CIPAL TA	X	1,241.21				попа:	T CM	, mp D	a waterim		•	
	1	MUNICIPAL STAT	E PAYMEN	ΙΤ		4	05/1	10/2024	TOTA	L 517	AIL P	AIMENT			
MUNICIPAL NET TAX DUE TOTAL NET TAX DUE		MUNICIPAL NE	T TAX DU	E					TO	TAL 1	NET T	AX DUE			

#### DETACH THE STUBS BELOW AND RETURN WITH YOUR PAYMENT

#### TOWN OF READSBORO **TAX YEAR** 023-2024

1ST	PAYMENT DUE
09/1	10/2023
(	OWNER NAME
PERENICK	BARUZZI ELIZABETH
1	PARCEL ID
VECR081.	
AMOUNT	
DUE	
AMOUNT	0.00
PAID	0.00
Bal	
Due	

## TOWN OF READSBORO

**TAX YEAR** 023-2024

2NE	PAYMENT DUE
12/	10/2023
	OWNER NAME
PERENIC	CK BARUZZI
	PARCEL ID
VECR081	
AMOUNT	
DUE	
AMOUNT	0.00
PAID	
Bal	
Due	

#### TOWN OF READSBORO **TAX YEAR**023-2024

3RD PAYMENT DUE 03/10/2024 OWNER NAME PERENICK BARUZZI ELIZABETH PARCEL ID VECR081. AMOUNT DUE AMOUNT 0.00 PAID Bal Due

<b>4</b> TH	PAYMEN	NT DUE	`
05,	/10/202	4	
C	WNER N	AME	
PERENICK	BARUZZI	ELIZABETH	
	PARCEL	ID	
VECR081.	,		
AMOUNT			
DUE			
AMOUNT		0.00	
PAID		0.00	
Bal			
Due			/









## TOWN OF READSBORO

#### PO BOX 187

#### READSBORO VT 05350 clerk@readsborovt.org (802) 423-5405

Turn over to the new owner if you have sold this property.

	TAX YEAR
18/2023	2023-2024
	18/2023

TAXES UNPAID AFTER THE DUE DATE ARE DELINQUENT. MAXIMUM INTEREST AS ALLOWED BY LAW WILL BE CHARGED IN ADDITION TO A COLLECTORS FEE OF 8%. YOUR COOPERATION IS GREATLY APPRECIATED.

Description: LAND

Location: KING HILL RD

TAX BILL

PETELA CHRISTOPHER J

PETELA ANNE M

249 STRAWBRIDGE AVENUE HADDON TOWNSHIP NJ 08108 SPAN # 513-161-10661 SCL CODE: 161 TOTAL PARCEL ACRES 24.42

FOR INCOME TAX PURPOSES

ASSESSED V	ALUE	NONHOMESTEAD
REAL	52,700	52,700
TOTAL TAXABLE VALUE	52,700	52,700
TOTAL TAMADLE VALUE	32,700	32,700
GRAND LIST VALUES	527.00	527.00

GRAND LIST	VALUES	327.00				327.00	,
	MUNICIPAL T	AXES			EDUCATION	TAXES	
TAX RATE NAME	TAX RATE	x GRAND LIST =	TAXES	TAX RATE NAME	TAX RATE x	GRAND LIST =	TAXES
Municipal	1.0189	x527.00=	536.96				
Local Agreement	0.0103	x527.00=	5.43	NONHOMESTEAD EDUCA	TION 1.4391	x527.00=	758.41
					se side for education alculation informatio		
				Payments	TOTAL EDUCA	TION TAX	758.41
				1 09/10/2023	EDUCATION STATE	PAYMENT	
					EDUCATION NET	TAX DUE	
				2 12/10/2023	TAX	SUMMARY	
					Municipa	1 + Education	on
	MOMBT MINI	ICIPAL TAX	542.39	3 03/10/2024	TOTAL	TAX	1,300.80
1	MUNICIPAL STA		342.33	4	TOTAL STATE PAY	MENT	
r	MUNICIPAL NI			4 05/10/2024	TOTAL NET TAX	DUE	
	MONICIPAL N	EI IAA DUE			IOIAL NEI IAX	<b>505</b>	

#### DETACH THE STUBS BELOW AND RETURN WITH YOUR PAYMENT

#### TOWN OF READSBORO TAX YEAR 023-2024

1ST PAYMENT DUE 09/10/2023 OWNER NAME PETELA CHRISTOPHER J PARCEL ID T23X670. TUUOMA DUE THUUNA 0.00 PAID Bal Due

## TOWN OF READSBORO

**TAX YEAR** 023-2024

2NE	PAYMENT DUE					
12/	12/10/2023					
	OWNER NAME					
PETELA	CHRISTOPHER J					
	PARCEL ID					
T23X670.						
AMOUNT						
DUE						
TUNOMA	0.00					
PAID	0.00					
Bal						
Due						

#### TOWN OF READSBORO **TAX YEAR**023-2024

3RD PAYMENT DUE 03/10/2024 OWNER NAME PETELA CHRISTOPHER J PARCEL ID T23X670. AMOUNT DUE AMOUNT 0.00 PAID Bal Due

<b>4</b> TH	PAYMENT DUE					
05,	05/10/2024					
C	WNER NAME					
PETELA C	HRISTOPHER J					
	PARCEL ID					
T23X670.	T23X670.					
TRUOMA						
DUE						
TUUOMA	0.00					
PAID	0.00					
Bal						
Due						









## TOWN OF READSBORO

#### PO BOX 187

### READSBORO VT 05350 clerk@readsborovt.org (802) 423-5405

Turn over to the new owner if you have sold this property.

PARCEL ID	BILL DATE	TAX YEAR
ALPS070.044	07/18/2023	2023-2024

TAXES UNPAID AFTER THE DUE DATE ARE DELINQUENT. MAXIMUM INTEREST AS ALLOWED BY LAW WILL BE CHARGED IN ADDITION TO A COLLECTORS FEE OF 8%. YOUR COOPERATION IS GREATLY APPRECIATED.

Description: LAND & DWELLING

TAX BILL

Location: 1076 HEARTWELLVILLE VIEW DR

PETERSON GENE CONGLETON YVONNE E 1076 HEARTWELLVILLE VIEW RD A-10

READSBORO VT 05350

HOUSESITE TAX INFORMATION SPAN # 513-161-10297 SCL CODE: 161 TOTAL PARCEL ACRES 2.20 HOUSESITE VALUE 130,400 HOUSESITE EDUCATION TAX 1,726.10 HOUSESITE MUNICIPAL TAX 1,342.08 HOUSESITE TOTAL TAX 3,068.18

FOR INCOME TAX PURPOSES

					TON THEORE TAX TONEODED	
	ASSESSED VALU	JE		HOMESTE	AD	
REAL		130,900		130,900		
TOTAL TAXABLE	- VALUE	130,900		130,900		
GRAND LIST	VALUES	1,309.00		1,309.00		
	MUNICIPAL TAX				EDUCATION TAXES	
TAX RATE NAME	TAX RATE x	GRAND LIST =	TAXES	TAX RATE NAME	TAX RATE x GRAND LIST =	TAXES
Municipal Local Agreement	1.0189 0.0103	x1,309.00= x1,309.00=	1,333.72 13.48	HOMESTEAD EDUCATION	ON 1.3237 x1,309.00=	1,732.72
					rse side for education calculation information.	
				Payments	TOTAL EDUCATION TAX	1,732.72
				1 09/10/2023	EDUCATION STATE PAYMENT EDUCATION NET TAX DUE	
				2 12/10/2023	TAX SUMMARY	
	TOTAL MUNIC	IPAL TAX	1,347.20	3 03/10/2024	Municipal + Education TOTAL TAX	1 3,079.92
N	MUNICIPAL STATE		•	4 05/10/2024	TOTAL STATE PAYMENT	
	MINTCIPAL NET			- 03/10/2024	TOTAL NET TAX DUE	

#### DETACH THE STUBS BELOW AND RETURN WITH YOUR PAYMENT

#### TOWN OF READSBORO **TAX YEAR** 023-2024

1ST	PAYMENT	DUE
09/2	10/2023	
(	OWNER NAM	Œ
PETERSON	GENE	
	PARCEL II	)
ALPS070.	044	
AMOUNT		
DUE		
THUOMA		0.00
PAID		0.00
Bal		
Due		

#### TOWN OF READSBORO TAX YEAR 023-2024

PAYMENT DUE
10/2023
OWNER NAME
N GENE
PARCEL ID
.044
0.00
,

#### TOWN OF READSBORO TAX YEAR023-2024

3RI	)	PAYM	ENT	DUE
03.	/1	0/20	24	
	OI	WNER	NAI	Æ
PETERSO	N	GENE		
	P	ARCE	LI	D
ALPS07	0.0	044		
AMOUNT				
DUE				
AMOUNT				0.00
PAID				0.00
Bal				
Due				

<b>4</b> TH	PAYMENT	DUE				
05/10/2024						
0	WNER NAM	C				
PETERSON	GENE					
	PARCEL II	)				
ALPS070.	.044					
THUUMA						
DUE						
AMOUNT		0.00				
PAID		0.00				
Bal						
Due						











## TOWN OF READSBORO

#### PO BOX 187

#### READSBORO VT 05350 clerk@readsborovt.org (802) 423-5405

Turn over to the new owner if you have sold this property.

PARCEL ID	BILL DATE	TAX YEAR
VTNL017.	07/18/2023	2023-2024

TAXES UNPAID AFTER THE DUE DATE ARE DELINQUENT. MAXIMUM INTEREST AS ALLOWED BY LAW WILL BE CHARGED IN ADDITION TO A COLLECTORS FEE OF 8%. YOUR COOPERATION IS GREATLY APPRECIATED.

Description: LAND & DWELLING

TAX BILL

Location: 129 TUNNEL ST

PETERSON THOMAS D & JENNIFER L

PO BOX 231

READSBORO VT 05350

 SPAN # 513-161-10603
 SCL CODE: 161

 TOTAL PARCEL ACRES
 0.50

FOR INCOME TAX PURPOSES

ASSESSED	VALUE		NONHOMESTEAD
REAL	90,500		90,500
TOTAL TAXABLE VALUE	90,500		90,500
GRAND LIST VALUES	905.00		905.00
MUNICIPA	L TAXES		EDUCATION TAXES
TAX RATE NAME TAX RAT	E x GRAND LIST =	TAXES TAX RATE NAME	TAX RATE $\times$ GRAND LIST = TAXES

	MUNICIPAL TA	VEC						ा	DUCATION	T TO A VE	·	
TAX RATE NAME	TAX RATE	x GRAND	LIST =	TAXES	TAX	RATE	NAME		RATE		ND LIST =	TAXES
Municipal Local Agreement	1.0189	x90	05.00= 05.00=	922.09				JCATION	1.4391		x905.00=	1,302.39
								erse side for calculation				
						Payme	nts		L EDUC			1,302.39
					1	09/	10/202		ON STAT			
					2	12/	10/202	3	ψ	AX SU	MMARY	
					3	03/	10/202			pal + L TAX	Educat	ion 2,233.80
	TOTAL MUNI	CIPAL T	AX	931.41				TOTAL ST				2,233.80
М	UNICIPAL STAT MUNICIPAL NE				4	05/	10/202	4	NET TA			
	MONICIPAL NE	I IAA D	OE.					IOIAL	IN	2. 202		_

#### DETACH THE STUBS BELOW AND RETURN WITH YOUR PAYMENT

## TOWN OF READSBORO TAX YEAR 023-2024

_	
1ST	PAYMENT DUE
09/1	.0/2023
C	WNER NAME
PETERSON	THOMAS D &
I	PARCEL ID
VTNL017.	
AMOUNT	
DUE	
TRUOMA	88.90
PAID	
Bal	
Due	

## TOWN OF READSBORO TAX YEAR 023-2024

2NE	PAYMENT DUE			
12/10/2023				
	OWNER NAME			
PETERSO	ON THOMAS D &			
	PARCEL ID			
VTNL01	· .			
AMOUNT				
DUE				
AMOUNT	0.00			
PAID				
Bal				
Due				

## TOWN OF READSBORO TAX YEAR023-2024

3RI	PAYMENT DUE				
03,	03/10/2024				
	OWNER NAME				
PETERSO	N THOMAS D &				
	PARCEL ID				
VTNL01	VTNL017.				
AMOUNT					
DUE					
AMOUNT	0.00				
PAID	0.00				
Bal					
Due					

4TH	PAYMENT	DUE \		
05/10/2024				
0	WNER NAME			
PETERSON	THOMAS D &			
	PARCEL ID			
VTNL017	,			
TRUOMA				
DUE				
AMOUNT		0.00		
PAID		0.00		
Bal				
Due				









### TOWN OF READSBORO

#### PO BOX 187

#### READSBORO VT 05350 clerk@readsborovt.org (802) 423-5405

Turn over to the new owner if you have sold this property.

PARCEL ID	BILL DATE	TAX YEAR
T08X300.	07/18/2023	2023-2024

TAX BILL

TAXES UNPAID AFTER THE DUE DATE ARE DELINQUENT. MAXIMUM INTEREST AS ALLOWED BY LAW WILL BE CHARGED IN ADDITION TO A COLLECTORS FEE OF 8%. YOUR COOPERATION IS GREATLY APPRECIATED.

Description: LAND Location: ROSS RD

SPAN # 513-161-10606

SCL CODE: 161

TOTAL PARCEL ACRES

2.70

PIACENTINI CHARLES & AUDREY

1 LENT ST

CORTLANDT MANER NY 10567

TOTAL MUNICIPAL TAX

MUNICIPAL STATE PAYMENT

MUNICIPAL NET TAX DUE

FOR INCOME TAX PURPOSES

	ASSESSED VA	LUE				NONHOMESTEAD	
REAL		25,400				25,400	
TOTAL TAXABLE	VALUE	25,400				25,400	
GRAND LIST	/ALUES	254.00				254.00	J
	MUNICIPAL TZ	AXES			EDUCATIO	N TAXES	$\overline{}$
TAX RATE NAME	TAX RATE	x GRAND LIST =	TAXES	TAX RATE NAME	TAX RATE	x GRAND LIST =	TAXES
Municipal	1.0189	x254.00=	258.77				
Local Agreement	0.0103	x254.00=	2.62	NONHOMESTEAD EDUCATION	1.4391	x254.00=	365.53
				See reverse side tax rate calcula			

TOTAL EDUCATION TAX Payments

EDUCATION STATE PAYMENT 09/10/2023 EDUCATION NET TAX DUE 12/10/2023 TAX SUMMARY

Municipal + Education

TOTAL TAX

TOTAL STATE PAYMENT

TOTAL NET TAX DUE

#### DETACH THE STUBS BELOW AND RETURN WITH YOUR PAYMENT

261.39

#### TOWN OF READSBORO **TAX YEAR** 023-2024

1ST_	PAYMENT I	UE		
09/10/2023				
(	OWNER NAME	1		
PIACENTI	NI CHARLES &			
:	PARCEL ID			
T08X300.				
AMOUNT				
DUE				
TRUOMA		0.00		
PAID		0.00		
Bal				
Due				

## TOWN OF READSBORO

**TAX YEAR** 023-2024

2NE	PAYMENT DUE			
12/10/2023				
	OWNER NAME			
PIACENT	TINI CHARLES &			
	PARCEL ID			
T08X300.				
AMOUNT				
DUE				
AMOUNT	0.00			
PAID	0.00			
Bal	_			
Due				

#### TOWN OF READSBORO **TAX YEAB**023-2024

03/10/2024

05/10/2024

3RI	PAYMENT DUE				
03,	03/10/2024				
	OWNER NAME				
PIACENT	INI CHARLES &				
	PARCEL ID				
T08X30	T08X300.				
AMOUNT					
DUE					
AMOUNT	0.00				
PAID	0.00				
Bal					
Due					

#### TOWN OF READSBORO **TAX YEAR** 2023-2024


365.53

626.92

4TH	PAYMENT DUE				
05,	05/10/2024				
C	WNER NAME				
PIACENTI	NI CHARLES &				
	PARCEL ID				
T08X300.					
AMOUNT					
DUE					
AMOUNT	0.00				
PAID	0.00				
Bal					
Due					











## TOWN OF READSBORO

#### PO BOX 187

### READSBORO VT 05350 clerk@readsborovt.org (802) 423-5405

Turn over to the new owner if you have sold this property.

PARCEL ID	BILL DATE	TAX YEAR
T01X975.	07/18/2023	2023-2024
(		1

TAXES UNPAID AFTER THE DUE DATE ARE DELINQUENT. MAXIMUM INTEREST AS ALLOWED BY LAW WILL BE CHARGED IN ADDITION TO A COLLECTORS FEE OF 8%. YOUR COOPERATION IS GREATLY APPRECIATED.

Description: LAND

Location: READSBORO/STAMFORD LINE

TAX BILL

 SPAN # 513-161-10102
 SCL CODE: 161

 TOTAL PARCEL ACRES
 25.00

PIETRO J BRIA 2020 REVOC. TRUST

81 BEDFORD RD

GREENWICH CT 06831

ASSESSED VALUE

TOTAL MUNICIPAL TAX

MUNICIPAL STATE PAYMENT

MUNICIPAL NET TAX DUE

FOR INCOME TAX PURPOSES

NONHOMESTEAD

REAL		41,000			41,00	0
TOTAL TAXABLE	VALUE	41,000			41,00	0
GRAND LIST	VALUES	410.00			410.0	0
	MUNICIPAL TA				EDUCATION TAXES	
TAX RATE NAME		GRAND LIST =	TAXES	TAX RATE NAME	TAX RATE x GRAND LIST =	TAXES
Municipal Local Agreement	1.0189 0.0103	x410.00= x410.00=	417.75 4.22	NONHOMESTEAD EDUCATION	N 1.4391 x410.00=	590.03
					side for education ulation information.	
				Payments	TOTAL EDUCATION TAX	590.03
				2 03/10/2020	DUCATION STATE PAYMENT EDUCATION NET TAX DUE	
				2 12/10/2023	TAV CIMMADV	

#### DETACH THE STUBS BELOW AND RETURN WITH YOUR PAYMENT

421.97

## TOWN OF READSBORO TAX YEAR 023-2024

O9/10/2023
OWNER NAME
PIETRO J BRIA 2020 REVOC.
PARCEL ID
T01X975.

AMOUNT DUE
AMOUNT PAID

Bal
Due

## TOWN OF READSBORO

**TAX YEAR** 023-2024

2NE	PAYME	NT DUE			
12/10/2023					
	OWNER 1	IAME			
PIETRO	J BRIA 2	020 REVOC.			
	PARCEL	ID			
T01X975	5.				
AMOUNT	•				
DUE					
TUUOMA		0.00			
PAID		0.00			
Bal					
Due					

## TOWN OF READSBORO

03/10/2024

05/10/2024

**TAX YEAR**023-2024

3RI	D PAYMENT DUE				
03,	03/10/2024				
	OWNER NAME				
PIETRO	J BRIA 2020 REVOC.				
	PARCEL ID				
T01X97	5.				
AMOUNT					
DUE					
AMOUNT	0.00				
PAID	0.00				
Bal					
Due					

## **TOWN OF READSBORO TAX YEAR** 2023-2024

1,012.00

Municipal + Education

TOTAL TAX

TOTAL STATE PAYMENT

TOTAL NET TAX DUE

<b>4</b> TH	PAYMENT	DUE
05.	/10/2024	
O	WNER NAM	2
PIETRO J	BRIA 2020	REVOC.
	PARCEL II	)
T01X975.	,	
AMOUNT		
DUE		
AMOUNT		0.00
PAID		0.00
Bal		
Due		
	•	









## TOWN OF READSBORO

#### PO BOX 187

#### READSBORO VT 05350 clerk@readsborovt.org (802) 423-5405

Turn over to the new owner if you have sold this property.

 PARCEL ID
 BILL DATE
 TAX YEAR

 T26X500.
 07/18/2023
 2023-2024

TAXES UNPAID AFTER THE DUE DATE ARE DELINQUENT. MAXIMUM INTEREST AS ALLOWED BY LAW WILL BE CHARGED IN ADDITION TO A COLLECTORS FEE OF 8%. YOUR COOPERATION IS GREATLY APPRECIATED.

Description: LAND & DWELLING Location: FREEZING HOLE DR

TAX BILL

 SPAN # 513-161-10610
 SCL CODE: 161

 TOTAL PARCEL ACRES
 124.00

PIKE WILLIAM THEODORE

PIKE CHRISTINE

185 PLUNKETT RESERVOIR ROAD

PO BOX 87

HINSDALE MA 01235

FOR INCOME TAX PURPOSES

		1011 111001111 11111 1 0111 0020
ASSESSED VAL	UE	NONHOMESTEAD
REAL	181,500	181,500
EXEMPTION		
LAND USE	83,900	83 <b>,</b> 900
TOTAL TAXABLE VALUE	97,600	97,600
GRAND LIST VALUES	976.00	976.00

( GRAND LIST	VALUES	370.00			]	0.00
	MUNICIPAL T	AXES			EDUCATION TAXES	
TAX RATE NAME	TAX RATE	x GRAND LIST =	TAXES	TAX RATE NAME	TAX RATE x GRAND LIS	T = TAXES
Municipal	1.0189	x976.00=	994.43			
Local Agreement	0.0103	x976.00=	10.05	NONHOMESTEAD EDUCATI	ION 1.4391 x976.0	1,404.56
					e side for education culation information.	
				Payments	TOTAL EDUCATION TAX	1,404.56
				1 09/10/2023 <b>E</b>	EDUCATION STATE PAYMENT	
					EDUCATION NET TAX DUE	
				2 12/10/2023	TAX SUMMARY	4
					Municipal + Educ	ation
				3 03/10/2024	TOTAL TAX	2,409.04
	TOTAL MUN	ICIPAL TAX	1,004.48	I I		2,105.01
M	MUNICIPAL STA	TE PAYMENT		4 05/10/2024	TOTAL STATE PAYMENT	
	MUNICIPAL N	ET TAX DUE			TOTAL NET TAX DUE	
						)

#### DETACH THE STUBS BELOW AND RETURN WITH YOUR PAYMENT

## TOWN OF READSBORO TAX YEAR 023-2024

O9/10/2023
OWNER NAME
PIKE WILLIAM THEODORE
PARCEL ID
T26X500.

DUE

THUUNA

PAID

Bal

Due

## TOWN OF READSBORO TAX YEAR 023-2024

2ND PAYMENT DUE

12/10/2023

OWNER NAME

PIKE WILLIAM THEODORE

PARCEL ID

T26X500.

AMOUNT
DUE

AMOUNT
PAID

Bal
Due

## TOWN OF READSBORO TAX YEAR023-2024

3RD PAYMENT DUE

03/10/2024

OWNER NAME

PIKE WILLIAM THEODORE

PARCEL ID

T26X500.

AMOUNT
DUE

AMOUNT
PAID

Bal
Due

## TOWN OF READSBORO TAX YEAR 2023-2024

<b>4</b> TH	PAYMEN:	r due
05.	/10/2024	
C	WNER NA	ME
PIKE WIL	LIAM THEOD	OORE
	PARCEL I	[D
T26X500.	,	
AMOUNT		
DUE		
AMOUNT		0.00
PAID		0.00
Bal		
Due		



0.00







### TOWN OF READSBORO

## PO BOX 187

### READSBORO VT 05350 clerk@readsborovt.org (802) 423-5405

Turn over to the new owner if you have sold this property.

PARCEL ID	BILL DATE	TAX YEAR
ALPS020.220	07/18/2023	2023-2024

TAXES UNPAID AFTER THE DUE DATE ARE DELINQUENT. MAXIMUM INTEREST AS ALLOWED BY LAW WILL BE CHARGED IN ADDITION TO A COLLECTORS FEE OF 8%. YOUR COOPERATION IS GREATLY APPRECIATED.

Description: LAND

Location: ALPENWALD LANE

TAX BILL

PITRONE III ANTHONY SCRANTON RYAN 25 LAFAYETTE RD MARLBOROUGH CT 06447 SPAN # 513-161-10666 SCL CODE: 161 TOTAL PARCEL ACRES 1.50

FOR INCOME TAX PURPOSES

		101(11/001111 11111 1 01/11 00110
ASSESSED VALUE		NONHOMESTEAD
REAL	13,000	13,000
TOTAL TAXABLE VALUE	13,000	13,000
GRAND LIST VALUES	130.00	130.00

	MUNICIPAL T	AXES							EDUCA	TION	TAXES		
TAX RATE NAME	TAX RATE	x GRAND	LIST =	TAXES	TAX	RATE	NAME	-	TAX RA	TE x	GRAN	D LIST =	TAXES
Municipal Local Agreement	1.0189 0.0103		30.00=	132.46		OMECTE	YD EDII	CATION	1 4	1201		120.00	107.00
LOCAL AGREEMENT	0.0103	XI	.30.00-	1.34	NONE	OMESIE	AD EDU	CATION	1.4	1391		x130.00=	187.08
						-		erse side : calculati			-		
						Payme	nts	TO	OTAL E	DUCA	TION	TAX	187.08
					1	09/	10/202	3 EDUCA:	TION S	TATE	PAYM	ENT	
								EDUC	CATION	NET	TAX	DUE	
					2	12/	10/202	3		ΤΑΣ	K SUN	MARY	
									Muni	icipa	al +	Education	
	TOTAL MUNI	CTDAT T	17 V	133.80	3	03/	10/202	4	Т	OTAL	TAX	_	320.88
м	UNICIPAL STA			133.00	1		/	TOTAL	STATE	PAY	MENT		
M	MUNICIPAL NE				7	05/	10/202		AL NET	TAX	DUE		
			, v =										_

#### DETACH THE STUBS BELOW AND RETURN WITH YOUR PAYMENT

#### TOWN OF READSBORO **TAX YEAR** 023-2024

1ST	PAYMENT DUE				
09/1	10/2023				
(	OWNER NAME				
PITRONE III ANTHONY					
:	PARCEL ID				
ALPS020.220					
AMOUNT					
DUE					
TOUOMA	0.00				
PAID	0.00				
Bal					
Due	,				

#### TOWN OF READSBORO TAX YEAR 023-2024

PAYMENT DUE				
12/10/2023				
OWNER NAME				
E III ANTHONY				
PARCEL ID				
0.220				
0.00				
0.00				

#### TOWN OF READSBORO **TAX YEAR**023-2024

3RI	PAYMENT DUE				
03,	03/10/2024				
	OWNER NAME				
PITRONE	III ANTHONY				
	PARCEL ID				
ALPS02	0.220				
AMOUNT					
DUE					
AMOUNT	0.00				
PAID	0.00				
Bal					
Due					

<b>4</b> TH	PAYMEN'	r due `			
05	05/10/2024				
C	WNER NA	ME			
PITRONE	III ANTHON	1 <b>X</b>			
	PARCEL :	ID			
ALPS020	220				
AMOUNT					
DUE					
THUOMA		0.00			
PAID		0.00			
Bal					
Due					









### TOWN OF READSBORO

#### PO BOX 187

### READSBORO VT 05350 clerk@readsborovt.org (802) 423-5405

Turn over to the new owner if you have sold this property.

PARCEL ID	BILL DATE	TAX YEAR
ALPS020.226	07/18/2023	2023-2024

TAXES UNPAID AFTER THE DUE DATE ARE DELINQUENT. MAXIMUM INTEREST AS ALLOWED BY LAW WILL BE CHARGED IN ADDITION TO A COLLECTORS FEE OF 8%. YOUR COOPERATION IS GREATLY APPRECIATED.

Description: LAND

Location: ALPENWALD LANE

TAX BILL

PITRONE III ANTHONY SCRANTON RYAN 25 LAFAYETTE RD MARLBOROUGH CT 06447

SCL CODE: 161 SPAN # 513-161-10792 TOTAL PARCEL ACRES 2.10

FOR INCOME TAX PURPOSES

	101(1	NCOID IIM LOIGODD
ASSESSED VALUE		NONHOMESTEAD
REAL 1	4,100	14,100
TOTAL TAXABLE VALUE 14	4,100	14,100
GRAND LIST VALUES 14	41.00	141.00

	MUNICIPAL T	AXES							EDUCA'	TION	TAXES	3	$\overline{}$
TAX RATE NAME	TAX RATE	x GRAND	LIST =	TAXES	TAX	RATE	NAME		TAX RAT	ľE 3	GRAI	ND LIST =	TAXES
Municipal Local Agreement	1.0189 0.0103		41.00= 41.00=	143.64 1.45	NONH	OMESTE	AD EDU	CATION	1.4	391		x141.00=	202.91
								erse side calculati					
						Payme	nts	T	OTAL E	DUCA	TION	TAX	202.91
					1	09/	10/202	3 EDUCA	TION S	TATE	PAY	MENT	
								EDU	CATION	NET	TAX	DUE	
					2	12/	10/202	3		11/2	K SU	MMARY	
									Muni	cipa	al +	Education	
				1.45.00	3	03/	10/202	4	T	OTAL	TAX		348.00
	TOTAL MUNI			145.09				тотат.	STATE	PAY	мелт		
MU	UNICIPAL STAT				4	05/	10/202	4					
	MUNICIPAL NE	ET TAX D	UE					TOT	AL NET	TAX	DUE		

#### DETACH THE STUBS BELOW AND RETURN WITH YOUR PAYMENT

#### TOWN OF READSBORO TAX YEAR 023-2024

1ST PAYMENT DUE 09/10/2023 OWNER NAME PITRONE III ANTHONY PARCEL ID ALPS020.226 TUUOMA DUE THUUNA 0.00 PAID Bal

#### TOWN OF READSBORO **TAX YEAR** 023-2024

2ND PAYMENT DUE 12/10/2023 OWNER NAME PITRONE III ANTHONY PARCEL ID ALPS020.226 AMOUNT DUE THUUMA 0.00 PAID Bal Due

#### TOWN OF READSBORO **TAX YEAR**023-2024

3RD PAYMENT DUE 03/10/2024 OWNER NAME PITRONE III ANTHONY PARCEL ID ALPS020.226 AMOUNT DUE AMOUNT 0.00 PAID Bal Due

#### TOWN OF READSBORO **TAX YEAR** 2023-2024

<b>4</b> TH	PAYMENT DUE						
05/10/2024							
C	WNER NAME						
PITRONE	III ANTHONY						
	PARCEL ID						
ALPS020.	.226						
TRUOMA							
DUE							
AMOUNT	0.00						
PAID	0.00						
Bal							
Due							



Due







### TOWN OF READSBORO

#### PO BOX 187

### READSBORO VT 05350 clerk@readsborovt.org (802) 423-5405

Turn over to the new owner if you have sold this property.

 PARCEL ID
 BILL DATE
 TAX YEAR

 T18X550.
 07/18/2023
 2023-2024

TAXES UNPAID AFTER THE DUE DATE ARE DELINQUENT. MAXIMUM INTEREST AS ALLOWED BY LAW WILL BE CHARGED IN ADDITION TO A COLLECTORS FEE OF 8%. YOUR COOPERATION IS GREATLY APPRECIATED.

Description: LAND

Location: WILEY MOUNTAIN DR

TAX BILL

PIZZA MICHAEL
PIZZA LYNETTE
1399 FREEPORT DRIVE
DELTONA FL 32725

 SPAN # 513-161-10346
 SCL CODE: 161

 TOTAL PARCEL ACRES
 0.89

FOR INCOME TAX PURPOSES

		1011 11100111 1111 1011 0020
ASSESSED VAI	LUE	NONHOMESTEAD
REAL	23,900	23,900
TOTAL TAXABLE VALUE	23,900	23,900
GRAND LIST VALUES	239.00	239.00

	MUNICIPAL T	AXES						E	DUCAT:	ON '	TAXES		
TAX RATE NAME	TAX RATE	x GRAND	LIST =	TAXES	TAX	RATE	NAME	TA	X RATE	: x	GRAN	D LIST =	TAXES
Municipal	1.0189	x2	39.00=	243.52									
Local Agreement	0.0103	x2	39.00=	2.46	NONHO	OMESTE	AD EDU	CATION	1.439	91		x239.00=	343.94
						-		erse side fo calculation					
						Payme	nts	TOT	AL ED	UCAI	NOI	TAX	343.94
					1	09/	10/202	3 EDUCATI	ON ST	ATE	PAYN	<b>ENT</b>	
								EDUCA	TION 1	NET	TAX	DUE	
					2	12/	10/202	3		ΤΑΧ	SUN	MARY	
									Munic	ipa	1 +	Education	
	TOTAL MUNI	CTDAT TO	יאי	245.98	3	03/	10/202	4	TO:	ľAL	TAX		589.92
м	UNICIPAL STAT			210.50	4	/	/	TOTAL S	TATE	PAYN	ÆNT.		
M	MUNICIPAL NE				4	05/	10/202	4 TOTAL	NET '	тах	DUE		
	MONICIPAL NE	i ian D	.05					l					

#### DETACH THE STUBS BELOW AND RETURN WITH YOUR PAYMENT

## TOWN OF READSBORO TAX YEAR 023-2024

1ST PAYMENT DUE

09/10/2023

OWNER NAME

PIZZA MICHAEL

PARCEL ID

T18X550.

AMOUNT
DUE

AMOUNT
PAID

Bal
Due

## TOWN OF READSBORO TAX YEAR 023-2024

2ND PAYMENT DUE

12/10/2023

OWNER NAME

PIZZA MICHAEL

PARCEL ID

T18X550.

AMOUNT
DUE

AMOUNT
PAID

Bal
Due

## TOWN OF READSBORO TAX YEAR023-2024

3RD PAYMENT DUE

03/10/2024

OWNER NAME

PIZZA MICHAEL

PARCEL ID

T18X550.

AMOUNT
DUE

AMOUNT
PAID

Bal
Due

<b>4</b> TH	PAYN	ÆNT.	DUE	
05.	/10/2	024		
C	WNER	NAM	E	
PIZZA MI	CHAEL			
	PARCE	EL II	D	
T18X550.				
AMOUNT				
DUE				
AMOUNT			0.00	1
PAID			0.00	
Bal				
Due				









### TOWN OF READSBORO

## PO BOX 187

### READSBORO VT 05350 clerk@readsborovt.org (802) 423-5405

Turn over to the new owner if you have sold this property.

PARCEL ID	BILL DATE	TAX YEAR
T31X250.	07/18/2023	2023-2024

TAXES UNPAID AFTER THE DUE DATE ARE DELINQUENT. MAXIMUM INTEREST AS ALLOWED BY LAW WILL BE CHARGED IN ADDITION TO A COLLECTORS FEE OF 8%. YOUR COOPERATION IS GREATLY APPRECIATED.

Description: LAND & DWELLING Location: 391 OLD COUNTY LANE

TAX BILL

 SPAN # 513-161-10615
 SCL CODE: 161

 TOTAL PARCEL ACRES
 10.00

PLUMB SANFORD
C/O MARY CROWE
558 SKINNY RIDGE ROAD
LYMAN NH 03585

FOR INCOME TAX PURPOSES

ASSESSED V	<b>VALUE</b>	NONHOMESTEAD
REAL	136,500	136,500
TOTAL TAXABLE VALUE	136,500	136,500
GRAND LIST VALUES	1,365.00	1,365.00

	MUNICIPAL T	AXES						EL	UCATIO	N TAXE	S	$\overline{}$
TAX RATE NAME	TAX RATE	x GRAND	LIST =	TAXES	TAX	RATE	NAME	TAX	RATE	x GRA	ND LIST =	TAXES
Municipal Local Agreement	1.0189 0.0103		65.00= 65.00=	1,390.77 14.06		OMESTE	AD EDU	CATION	1.4391	2	x1,365.00=	1,964.37
								erse side for calculation :				
						Payme	nts	TOTA	L EDUC	CATION	TAX	1,964.37
					1	09/1	10/202	EDUCATIO EDUCAT				
					2	12/	10/202	_			JMMARY	
					3	03/2	10/202		•	pal -	- Educat	ion 3,369.20
	TOTAL MUNI			1,404.83				TOTAL ST				3,303.20
M	UNICIPAL STAT MUNICIPAL NE				4	05/1	10/202	TOTAL				

#### DETACH THE STUBS BELOW AND RETURN WITH YOUR PAYMENT

## TOWN OF READSBORO TAX YEAR 023-2024

	TOWN	C	Œ	READ:	SE	BORO	
	TAX	K	YI	<b>EAR</b> 023	3 -	-202	4
(	3RI	)	P	AYMEN'	ľ	DUE	

TOW	N	OF	READSBORO
TAX	Y	EAR	2023-2024

$\overline{}$
PAYMENT DUE
10/2023
OWNER NAME
NFORD
PARCEL ID
0.00
0.00
,

2NE	PAYMENT	DUE
12/	10/2023	
	OWNER NAM	E
PLUMB S	SANFORD	
	PARCEL II	D
T31X250	).	
AMOUNT		
DUE		
TRUOMA		0.00
PAID		0.00
Bal		
Due		

3RI	PAYMENT DUE
03.	/10/2024
	OWNER NAME
PLUMB S	ANFORD
	PARCEL ID
T31X25	0.
AMOUNT	
DUE	
AMOUNT	0.00
PAID	0.00
Bal	
Due	

<b>4</b> TH	PAYMENT DUE
05,	/10/2024
С	WNER NAME
PLUMB SA	NFORD
	PARCEL ID
T31X250.	•
AMOUNT	
DUE	
AMOUNT	0.00
PAID	0.00
Bal	
Due	









## TOWN OF READSBORO

#### PO BOX 187

#### READSBORO VT 05350 clerk@readsborovt.org (802) 423-5405

Turn over to the new owner if you have sold this property.

PARCEL ID BILL DATE TAX YEAR T03X010. 07/18/2023 2023-2024

TAXES UNPAID AFTER THE DUE DATE ARE DELINQUENT. MAXIMUM INTEREST AS ALLOWED BY LAW WILL BE CHARGED IN ADDITION TO A COLLECTORS FEE OF 8%. YOUR COOPERATION IS GREATLY APPRECIATED.

Description: LAND & DWELLING

TAX BILL

Location: 76 VT ROUTE 8

PLUMLEY SCOTT & KELLY BOBEE LOUIS & NANCY 76 VT ROUTE 8

READSBORO VT 05050

HOUSESITE TAX INFORMATION

SPAN # 513-161-10209 SCL CODE: 161

18.00 TOTAL PARCEL ACRES HOUSESITE VALUE 256,300

HOUSESITE EDUCATION TAX 3,392.64 HOUSESITE MUNICIPAL TAX

2,637.84 HOUSESITE TOTAL TAX 6,030.48

FOR INCOME TAX PURPOSES

ASSESS	SED VALU	JE		HOMESTE	AD			
REAL		290,300		290,300				
TOTAL TAXABLE VALUE	- :	290,300		290,300				
GRAND LIST VALUES	3	2,903.00		2,903.00				
	CIPAL TAX K RATE x	ES GRAND LIST =	TAXES	TAX RATE NAME	EDU TAX	CATION RATE x	TAXES GRAND LIST =	TAXES
Municipal Local Agreement	1.0189 0.0103	x2,903.00= x2,903.00=	2,957.84 29.90	HOMESTEAD EDUCAT	ION 1	.3237	x2,903.00=	3,842.70
					erse side for e calculation in			
				Payments	TOTAL	EDUCA	TION TAX	3,842.70
				1 09/10/2023			PAYMENT TAX DUE	
				2 12/10/2023			K SUMMARY al + Educati	on
TOTA	AL MUNIC	IPAL TAX	2,987.74	3 03/10/2024		TOTAL	TAX	6,830.44
	AL STATE [PAL NET	PAYMENT TAX DUE		4 05/10/2024	TOTAL STA			

#### TOWN OF READSBORO TAX YEAR 023-2024

1ST PAYMENT DUE 09/10/2023 OWNER NAME PLUMLEY SCOTT & KELLY PARCEL ID T03X010. TUUOMA DUE TUUOMA 0.00 PAID

#### TOWN OF READSBORO **TAX YEAR** 023-2024

2ND PAYMENT DUE 12/10/2023 OWNER NAME PLUMLEY SCOTT & KELLY PARCEL ID T03X010. AMOUNT DUE THUUMA 0.00 PAID Bal Due

#### TOWN OF READSBORO **TAX YEAR**023-2024

3RD PAYMENT DUE 03/10/2024 OWNER NAME PLUMLEY SCOTT & KELLY PARCEL ID T03X010. AMOUNT DUE AMOUNT 0.00 PAID Bal Due

#### TOWN OF READSBORO **TAX YEAR** 2023-2024

4TH PAYMENT DUE

OWNER NAME PLUMLEY SCOTT & KELLY PARCEL ID

05/10/2024

T03X010.	
AMOUNT	
DUE	
AMOUNT	0.00
PAID	0.00
Ral	

Due



Bal

Due







## TOWN OF READSBORO

#### PO BOX 187

#### READSBORO VT 05350 clerk@readsborovt.org (802) 423-5405

Turn over to the new owner if you have sold this property.

PARCEL ID	BILL DATE	TAX YEAR
ALPS080.063	07/18/2023	2023-2024

TAXES UNPAID AFTER THE DUE DATE ARE DELINQUENT. MAXIMUM INTEREST AS ALLOWED BY LAW WILL BE CHARGED IN ADDITION TO A COLLECTORS FEE OF 8%. YOUR COOPERATION IS GREATLY APPRECIATED.

Description: LAND & DWELLING

TAX BILL

Location: 703 HEARTWELLVILLE VIEW DR

 SPAN # 513-161-10468
 SCL CODE: 161

 TOTAL PARCEL ACRES
 1.10

POGOSTIN JOSEPH & LOREN MARK

SCHNEIDMAN STANLEY 162 ROBERT DRIVE

NEW ROCHELLE NY 10804-1203

FOR INCOME TAX PURPOSES

ASSESSED V	ALUE	NONHOMESTEAD
REAL	149,900	149,900
TOTAL TAXABLE VALUE	149,900	149,900
GRAND LIST VALUES	1,499.00	1,499.00

GRAND LIST	VALUES	1,433.00					1,400.0	,
	MUNICIPAL T	TAXES			ED	UCATION T	AXES	
TAX RATE NAME	TAX RATE	x GRAND LIST =	TAXES	TAX RATE NA	ME TAX	RATE x	GRAND LIST =	TAXES
Municipal Local Agreement	1.0189 0.0103	•	1,527.31 15.44	NONHOMESTEAD	EDUCATION	1.4391	x1,499.00=	2,157.21
					reverse side for rate calculation i			
				Payment	s TOTA	L EDUCAT	ION TAX	2,157.21
				1 09/10/		N STATE I		
				2 12/10/			SUMMARY + Educati	on
	TOTAL MUN	ICIPAL TAX	1,542.75	3 03/10/		TOTAL 1		3,699.96
N	MUNICIPAL STA	TE PAYMENT		4 05/10/	TOTAL ST	ATE PAYMI	ENT	
	MUNICIPAL N	ET TAX DUE		03/10/		NET TAX I	DUE	

#### DETACH THE STUBS BELOW AND RETURN WITH YOUR PAYMENT

## TOWN OF READSBORO TAX YEAR 023-2024

		$\overline{}$
1ST	PAYMENT	DUE
09/1	0/2023	
0	WNER NAM	ΙE
POGOSTIN	JOSEPH &	LOREN
P	ARCEL II	)
ALPS080.0	163	
AMOUNT		
DUE		
TOUOMA		0.00
PAID		0.00
Bal		
Due		

## TOWN OF READSBORO

TAX YEAR 023-2024

2NE	PAYMENT DUE				
12/10/2023					
	OWNER NAME				
POGOST	IN JOSEPH & LOREN				
	PARCEL ID				
ALPS080	0.063				
AMOUNT					
DUE					
TRUOMA	0.00				
PAID	0.00				
Bal					
Due					

## TOWN OF READSBORO TAX YEAR023-2024

3RI	D PAYMENT DUE
03.	/10/2024
	OWNER NAME
POGOSTI	N JOSEPH & LOREN
	PARCEL ID
ALPS08	0.063
AMOUNT	
DUE	
TUUOMA	0.00
PAID	0.00
Bal	
Due	

_
J









## TOWN OF READSBORO

#### PO BOX 187

#### READSBORO VT 05350 clerk@readsborovt.org (802) 423-5405

Turn over to the new owner if you have sold this property.

 PARCEL ID
 BILL DATE
 TAX YEAR

 T01X050.
 07/18/2023
 2023-2024

TAXES UNPAID AFTER THE DUE DATE ARE DELINQUENT. MAXIMUM INTEREST AS ALLOWED BY LAW WILL BE CHARGED IN ADDITION TO A COLLECTORS FEE OF 8%. YOUR COOPERATION IS GREATLY APPRECIATED.

Description: LAND & DWELLING Location: 5220 VT ROUTE 100

TAX BILL

POULEN CHESTER W

PO BOX 64 READSBORO VT 05350 

 SPAN # 513-161-10619
 SCL CODE: 161

 TOTAL PARCEL ACRES
 3.00

 HOUSESITE VALUE
 193,700

HOUSESITE TAX INFORMATION

HOUSESITE EDUCATION TAX 2,564.01
HOUSESITE MUNICIPAL TAX 1,993.56
HOUSESITE TOTAL TAX 4,557.57

FOR INCOME TAX PURPOSES

ASSESSED VAI	LUE		HOMESTEA	D	
REAL	196,200		196,200		
TOTAL TAXABLE VALUE	196,200		196,200		
GRAND LIST VALUES	1,962.00		1,962.00		
MUNICIPAL TA TAX RATE NAME TAX RATE	XES x GRAND LIST =	TAXES	TAX RATE NAME	EDUCATION TAXES TAX RATE x GRAND LIST =	TAXES
Municipal 1.0189 Local Agreement 0.0103	x1,962.00= x1,962.00=	1,999.05 20.21	HOMESTEAD EDUCATIO	N 1.3237 x1,962.00=	2,597.10
				se side for education alculation information.	
			Payments	TOTAL EDUCATION TAX	2,597.10
			1 09/10/2023	EDUCATION STATE PAYMENT EDUCATION NET TAX DUE	
			2 12/10/2023	TAX SUMMARY Municipal + Education	on
TOTAL MUNI	CIPAL TAX	2,019.26	3 03/10/2024	TOTAL TAX	4,616.36
MUNICIPAL STAT MUNICIPAL NE			4 05/10/2024	TOTAL STATE PAYMENT TOTAL NET TAX DUE	

#### DETACH THE STUBS BELOW AND RETURN WITH YOUR PAYMENT

TOWN OF READSBORO
TAX YEAR 023-2024

1ST	PAYM	ENT	DUE
09/2	10/202	23	
(	OWNER	NAM	Œ
POULEN C	HESTER	W	
	PARCE	L II	)
T01X050.			
AMOUNT			
DUE			
TUOMA			0.00
PAID			0.00
Bal			
Due			

TOWN OF READSBORO

TAX YEAR 023-2024

2NE	PAYMENT DUE							
12/	12/10/2023							
	OWNER NAME							
POULEN	CHESTER W							
	PARCEL ID							
T01X050	).							
AMOUNT								
DUE								
TRUOMA	0.00							
PAID	0.00							
Bal								
Due								

TOWN OF READSBORO
TAX YEAR023-2024

3RI	PAYMENT DUE
03.	/10/2024
	OWNER NAME
POULEN	CHESTER W
	PARCEL ID
T01X05	0.
AMOUNT	
DUE	
AMOUNT	0.00
PAID	0.00
Bal	
Due	

4TH	PAYMEN	T	DUE	`
05.	/10/202	4		
C	WNER N	AME	:	
POULEN C	HESTER W			
	PARCEL	ID	)	
T01X050.				
AMOUNT				
DUE				
AMOUNT			0.00	
PAID			0.00	
Bal	·			
Due				ر
				_









## TOWN OF READSBORO

#### PO BOX 187

#### READSBORO VT 05350 clerk@readsborovt.org (802) 423-5405

Turn over to the new owner if you have sold this property.

 PARCEL ID
 BILL DATE
 TAX YEAR

 T23X350.
 07/18/2023
 2023-2024

TAXES UNPAID AFTER THE DUE DATE ARE DELINQUENT. MAXIMUM INTEREST AS ALLOWED BY LAW WILL BE CHARGED IN ADDITION TO A COLLECTORS FEE OF 8%. YOUR COOPERATION IS GREATLY APPRECIATED.

Description: LAND & DWELLING Location: 990 KING HILL RD

TAX BILL

PRATT JOHN R
PRATT ANITA L
990 KING HILL RD
READSBORO VT 05350

HOUSESITE TAX INFORMATION
SPAN # 513-161-10620 SCL CODE: 161
TOTAL PARCEL ACRES 16.34
HOUSESITE VALUE 121,600
HOUSESITE EDUCATION TAX 1,609.62
HOUSESITE MUNICIPAL TAX 1,251.51
HOUSESITE TOTAL TAX 2,861.13

FOR INCOME TAX PURPOSES

ASSESSED	VALUE		HOMESTEA	D	
REAL	146,500		146,500		
TOTAL TAXABLE VALUE	146,500		146,500		
GRAND LIST VALUES	1,465.00		1,465.00		
MUNICIPAL	TAXES			EDUCATION TAXES	
TAX RATE NAME TAX RATI	E x GRAND LIST =	TAXES	TAX RATE NAME	TAX RATE x GRAND LIST =	TAXES
Municipal 1.018 Local Agreement 0.010	•	1,492.69 15.09	HOMESTEAD EDUCATIO	N 1.3237 x1,465.00=	1,939.22
				se side for education alculation information.	
			Payments	TOTAL EDUCATION TAX	1,939.22
			1 09/10/2023	EDUCATION STATE PAYMENT EDUCATION NET TAX DUE	
			2 12/10/2023	TAX SUMMARY Municipal + Education	on
	NICIPAL TAX	1,507.78	3 03/10/2024	TOTAL TAX TOTAL STATE PAYMENT	3,447.00
MUNICIPAL ST MUNICIPAL	TATE PAYMENT NET TAX DUE		4 05/10/2024	TOTAL NET TAX DUE	

#### DETACH THE STUBS BELOW AND RETURN WITH YOUR PAYMENT

## TOWN OF READSBORO TAX YEAR 023-2024

1ST PAYMENT DUE

09/10/2023

OWNER NAME

PRATT JOHN R

PARCEL ID

123X350.

AMOUNT
DUE

AMOUNT
PAID

Bal
Due

## TOWN OF READSBORO TAX YEAR 023-2024

2ND PAYMENT DUE

12/10/2023

OWNER NAME

PRATT JOHN R

PARCEL ID

T23X350.

AMOUNT
DUE

AMOUNT
PAID

Bal
Due

## TOWN OF READSBORO TAX YEAR023-2024

3RD PAYMENT DUE

03/10/2024

OWNER NAME

PRATT JOHN R

PARCEL ID

T23X350.

AMOUNT
DUE

AMOUNT
PAID

Bal
Due

	PAYM	TENT	DOE	
05/	10/2	024		
O	WNER	NAM	E	
PRATT JOH	IN R			
1	PARCE	L I	D	
T23X350.				
AMOUNT				
DUE				
AMOUNT			0.0	ın
PAID			0.0	0
Bal				
Due				









## TOWN OF READSBORO

#### PO BOX 187

### READSBORO VT 05350 clerk@readsborovt.org (802) 423-5405

Turn over to the new owner if you have sold this property.

 PARCEL ID
 BILL DATE
 TAX YEAR

 T15X425.
 07/18/2023
 2023-2024

TAXES UNPAID AFTER THE DUE DATE ARE DELINQUENT. MAXIMUM INTEREST AS ALLOWED BY LAW WILL BE CHARGED IN ADDITION TO A COLLECTORS FEE OF 8%. YOUR COOPERATION IS GREATLY APPRECIATED.

Description: LAND

Location: BILL T DRIVE

TAX BILL

PUCCI RICHARD
REED MICHAEL
11 EDMUND STREET
DARIEN CT 06820

 SPAN # 513-161-10693
 SCL CODE: 161

 TOTAL PARCEL ACRES
 10.26

FOR INCOME TAX PURPOSES

ASSESSED VA	ALUE	NONHOMESTEAD
REAL	61,900	61,900
TOTAL TAXABLE VALUE	61,900	61,900
GRAND LIST VALUES	619.00	619.00

	MUNICIPAL T	AXES						E	DUCATIO	N TAXI	ES	
TAX RATE NAME	TAX RATE	x GRAND	LIST =	TAXES	TAX	RATE	NAME	TA	K RATE	x GRA	AND LIST =	TAXES
Municipal	1.0189	x6	19.00=	630.66								
Local Agreement	0.0103	x6	19.00=	6.38	NONHO	OMESTE	AD EDU	CATION	1.4391		x619.00=	890.80
						_		erse side for calculation				
						Payme	nts	TOTA	AL EDU	CATION	TAX	890.80
					1	09/	10/202	3 EDUCATIO	ON STA	TE PA	MENT	
								EDUCA!	CION N	ET TAX	K DUE	
					2	12/	10/202	3	Į.	AX SU	JMMARY	
								N.	<b>funici</b>	pal +	- Educat	ion
	TOTAL MUNI	CTDAT M	אַע	637.04	3	03/	10/202	4	TOTA	L TAX	3	1,527.84
м	UNICIPAL STA			037.04	1			TOTAL S	TATE P	AYMENT	r	
M					4	05/	10/202		NET T	אוזת א	7	
	MUNICIPAL NE	T TAX D	UE					TOTAL	NEI I	AA DUI	4	

#### DETACH THE STUBS BELOW AND RETURN WITH YOUR PAYMENT

## TOWN OF READSBORO TAX YEAR 023-2024

1ST PAYMENT DUE

09/10/2023

OWNER NAME

PUCCI RICHARD

PARCEL ID

T15X425.

AMOUNT
DUE

AMOUNT
PAID

Bal
Due

## TOWN OF READSBORO TAX YEAR 023-2024

D310/00/00 D110
PAYMENT DUE
10/2023
OWNER NAME
ICHARD
PARCEL ID
•
0.00

## TOWN OF READSBORO TAX YEAR023-2024

(3RI	PAYMENT DUE
03.	/10/2024
	OWNER NAME
PUCCI R	ICHARD
	PARCEL ID
T15X42	5.
AMOUNT	
DUE	
AMOUNT	0.00
PAID	0.00
Bal	
Due	

<b>4</b> TH	PAY	MENT	DUE	
05	/10/2	024		
C	WNER	NAM	E	
PUCCI RI	CHARD			
	PARCI	EL I	D	
T15X425				
AMOUNT				
DUE				
THUOMA			0.0	10
PAID			0.0	, 0
Bal				
Due				









### TOWN OF READSBORO

#### PO BOX 187

#### READSBORO VT 05350 clerk@readsborovt.org (802) 423-5405

Turn over to the new owner if you have sold this property.

 PARCEL ID
 BILL DATE
 TAX YEAR

 T14X450.05
 07/18/2023
 2023-2024

TAXES UNPAID AFTER THE DUE DATE ARE DELINQUENT. MAXIMUM INTEREST AS ALLOWED BY LAW WILL BE CHARGED IN ADDITION TO A COLLECTORS FEE OF 8%. YOUR COOPERATION IS GREATLY APPRECIATED.

Description: LAND

Location: WEST HILL DR

TAX BILL

PULASKI MICHAEL 14 WILLIAM ST MILLBURY MA 01527 
 SPAN # 513-161-10066
 SCL CODE: 161

 TOTAL PARCEL ACRES
 11.00

FOR INCOME TAX PURPOSES

ASSESSED VA	LUE	NONHOMESTEAD
REAL	33,600	33,600
TOTAL TAXABLE VALUE	33,600	33,600
GRAND LIST VALUES	336.00	336.00
MUNICIPAL T	AXES	EDUCATION TAXES

MUNICIPAL TAXES					EDUCATION TAXES									
TAX RATE NAME	TAX RATE	x GRAND	LIST =	TAXES	TAX	RATE	NAME			RATE			IST =	TAXES
Municipal Local Agreement	1.0189 0.0103		36.00= 36.00=	342.32 3.46		OMESTE	AD EDU	JCATION	:	1.4391		x336	6.00=	483.54
								erse side calculat:						
						Payme	nts	T	OTAL	EDUC	ATION	(AT	ζ.	483.54
					1	09/	10/202			STAT				
					2	12/	10/202	:3		קוו	AX SU	JMMA	RY	
					3	03/	10/202	14	Μu				ucation	
	TOTAL MUNIC	CIPAL T	AX	345.78	5	037	10/202				L TAX			829.32
	NICIPAL STAT				4	05/	10/202			TE PA				
	MUNICIPAL NE	TAX DO	) <b>E</b> i					101	ML N	EI TA	בטע או	4		

#### DETACH THE STUBS BELOW AND RETURN WITH YOUR PAYMENT

## TOWN OF READSBORO TAX YEAR 023-2024

1ST PAYMENT DUE

09/10/2023

OWNER NAME

PULASKI MICHAEL

PARCEL ID

T14X450.05

AMOUNT
DUE

AMOUNT
PAID

Bal

## TOWN OF READSBORO

TAX YEAR 023-2024

2NE	PAYMENT DUE				
12/10/2023					
	OWNER NAME				
PULASK	I MICHAEL				
	PARCEL ID				
T14X450	0.05				
AMOUNT					
DUE					
AMOUNT	0.00				
PAID					
Bal					
Due					

## TOWN OF READSBORO TAX YEAR023-2024

3RD PAYMENT DUE

03/10/2024

OWNER NAME

PULASKI MICHAEL

PARCEL ID

T14X450.05

AMOUNT

AMOUNT	
DUE	
AMOUNT	0.00
PAID	0.00
Bal	
Due	

## **TOWN OF READSBORO TAX YEAR** 2023-2024

( 4TH	PAYMEN	IT DUE		
05/10/2024				
C	WNER NA	AME		
PULASKI	MICHAEL			
	PARCEL	ID		
T14X450.	.05			
AMOUNT				
DUE				
AMOUNT		0.00		
PAID		0.00		
Bal				
Due				



Due





### TOWN OF READSBORO

### PO BOX 187

#### READSBORO VT 05350 clerk@readsborovt.org (802) 423-5405

Turn over to the new owner if you have sold this property.

 PARCEL ID
 BILL DATE
 TAX YEAR

 T18X260.5
 07/18/2023
 2023-2024

TAXES UNPAID AFTER THE DUE DATE ARE DELINQUENT. MAXIMUM INTEREST AS ALLOWED BY LAW WILL BE CHARGED IN ADDITION TO A COLLECTORS FEE OF 8%. YOUR COOPERATION IS GREATLY APPRECIATED.

Description: LAND Location: SMITH DRIVE

TAX BILL

QUAIL BRYAN P 71-53 71 ST

GLENDALE NY 11385

 SPAN # 513-161-10899
 SCL CODE: 161

 TOTAL PARCEL ACRES
 10.19

FOR INCOME TAX PURPOSES

[	ASSESSED VA	LUE				NONHOMESTEAD	
REAL		40,300				40,300	
TOTAL TAXABLE	VALUE	40,300				40,300	
GRAND LIST V	ALUES	403.00				403.00	
	MUNICIPAL T	AXES			EDUCATIO	N TAXES	$\overline{}$
TAX RATE NAME	TAX RATE	x GRAND LIST =	TAXES	TAX RATE NAME	TAX RATE	x GRAND LIST =	TAXES
Municipal	1.0189	x403.00=	410.61				
Local Agreement	0.0103	x403.00 =	4.15	NONHOMESTEAD EDUCATION	1.4391	x403.00=	579.96
				See reverse side	e for educati	ion	

TAX RATE NAME	TAX RATE	x GRAND LIST =	TAXES	TAX I	RATE 1	NAME	TAX	RATE	x GRA	ND LIST =	TAXES
Municipal Local Agreement	1.0189 0.0103	x403.00= x403.00=	410.61 4.15	NONHO	MESTEA	D EDUCA	ATION	1.4391		x403.00=	579.96
							rse side for e calculation in				
				E	aymer	nts	TOTAL	EDUC	ATION	TAX	579.96
				1	09/1	0/2023	EDUCATION	STAT	E PAY	MENT	
							EDUCATI	ON NE	TAX	DUE	
				2	12/1	0/2023		ı y	AX SU	MMARY	
							Μυ	nici	pal +	Education	
				3	03/1	0/2024		TOTA	L TAX		994.72
	TOTAL MUNI		414.76				TOTAL STA	TE P	YMENT		
М	UNICIPAL STAT			4	05/1	0/2024					
	MUNICIPAL NE	T TAX DUE					TOTAL N	ET TA	X DUE		

#### DETACH THE STUBS BELOW AND RETURN WITH YOUR PAYMENT

## TOWN OF READSBORO TAX YEAR 023-2024

$\overline{}$						
1ST	1ST PAYMENT DUE					
09/1	10/2023					
(	OWNER NAME					
QUAIL BR	QUAIL BRYAN P					
	PARCEL ID					
T18X260.	5					
AMOUNT						
DUE						
AMOUNT	0.00					
PAID	0.00					
Bal						
Due						

## TOWN OF READSBORO TAX YEAR 023-2024

2NE	PAYMENT DUE					
12/	12/10/2023					
	OWNER NAME					
QUAIL H	BRYAN P					
	PARCEL ID					
T18X260	).5					
AMOUNT						
DUE						
AMOUNT	0.00					
PAID						
Bal	_					
Due						

## TOWN OF READSBORO TAX YEAR023-2024

(3RI	PAYMENT DUE					
03.	03/10/2024					
	OWNER NAME					
QUAIL B	RYAN P					
	PARCEL ID					
T18X26	0.5					
AMOUNT						
DUE						
AMOUNT	0.00					
PAID	0.00					
Bal						
Due						

<b>4</b> TH	PAYMENT	DUE `			
05,	05/10/2024				
C	WNER NAM	2			
QUAIL BR	YAN P				
	PARCEL II	)			
T18X260.	. 5				
AMOUNT					
DUE					
TRUOMA		0.00			
PAID		0.00			
Bal					
Due					









12300613

## TOWN OF READSBORO

### PO BOX 187

### READSBORO VT 05350 clerk@readsborovt.org (802) 423-5405

Turn over to the new owner if you have sold this property.

PARCEL ID BILL DATE TAX YEAR VBRK403. 07/18/2023 2023-2024

TAXES UNPAID AFTER THE DUE DATE ARE DELINQUENT. MAXIMUM INTEREST AS ALLOWED BY LAW WILL BE CHARGED IN ADDITION TO A COLLECTORS FEE OF 8%. YOUR COOPERATION IS GREATLY APPRECIATED.

Description: LAND & DWELLING Location: 51 BRANCH HILL RD

TAX BILL

QUINN GREGORY 524 SHUNPIKE

MILLBROOK NY 12545

SPAN # 513-161-10382 SCL CODE: 161 TOTAL PARCEL ACRES 0.10

FOR INCOME TAX PURPOSES

[	ASSESSED VA	LUE				NONHOMESTEAD	
REAL		25,400				25,400	
TOTAL TAXABLE	VALUE	25,400				25,400	
GRAND LIST V	ALUES	254.00				254.00	
	MUNICIPAL T	AXES			EDUCATIO	N TAXES	
TAX RATE NAME	TAX RATE	x GRAND LIST =	TAXES	TAX RATE NAME	TAX RATE	x GRAND LIST =	TAXES
Municipal	1.0189	x254.00=	258.77				
Local Agreement	0.0103	x254.00=	2.62	NONHOMESTEAD EDUCATION	1.4391	x254.00 =	365.53
				See reverse side	a for aducati	on	

(	MUNICIPAL TAXES			EDUCATION TAXES			
TAX RATE NAME	TAX RATE x GR	RAND LIST =	TAXES	TAX RATE NAME	TAX RATE x GRAND LIST =	TAXES	
Municipal	1.0189	x254.00=	258.77	7			
Local Agreement	0.0103	x254.00=	2.62	NONHOMESTEAD EDUCA	TION 1.4391 x254.00=	365.53	
					se side for education alculation information.		
				Payments	TOTAL EDUCATION TAX	365.53	
				1 09/10/2023	EDUCATION STATE PAYMENT		
					EDUCATION NET TAX DUE		
				2 12/10/2023	TAX SUMMARY		
					Municipal + Education		
			261.39	3 03/10/2024	TOTAL TAX	626.92	
M	TOTAL MUNICIPAL		201.39		TOTAL STATE PAYMENT		
M	UNICIPAL STATE PA			4 05/10/2024	TOTAL NET TAX DUE		
	MUNICIPAL NET TA	AX DOE			TOTAL NET TAX DUE		

#### DETACH THE STUBS BELOW AND RETURN WITH YOUR PAYMENT

#### TOWN OF READSBORO **TAX YEAR** 023-2024

1ST	PAYMENT DUE
09/	10/2023
(	OWNER NAME
QUINN GR	EGORY
	PARCEL ID
VBRK403.	
AMOUNT	
DUE	
TUNOMA	156.73
PAID	130.73
Bal	
Due	

## TOWN OF READSBORO

**TAX YEAR** 023-2024

2NE	PAYMENT DUE
12/	10/2023
	OWNER NAME
QUINN (	GREGORY
	PARCEL ID
VBRK403	3.
AMOUNT	
DUE	
TRUDOMA	156.73
PAID	150.75
Bal	
Due	

#### TOWN OF READSBORO TAX YEAR023-2024

3RI	PAYMENT DUE							
03/10/2024								
	OWNER NAME							
QUINN G	REGORY							
	PARCEL ID							
VBRK40	3.							
AMOUNT								
DUE								
AMOUNT	156.73							
PAID	130.73							
Bal								
Due								

<b>4</b> TH	PAYMENT	DUE						
05/10/2024								
O	WNER NAM	2						
QUINN GR	EGORY							
	PARCEL II	)						
VBRK403.	,							
AMOUNT								
DUE								
TRUOMA		6.10						
PAID		0.10						
Bal								
Due								









## TOWN OF READSBORO

#### PO BOX 187

### READSBORO VT 05350 clerk@readsborovt.org (802) 423-5405

Turn over to the new owner if you have sold this property.

 PARCEL ID
 BILL DATE
 TAX YEAR

 ALPS010.081
 07/18/2023
 2023-2024

TAXES UNPAID AFTER THE DUE DATE ARE DELINQUENT. MAXIMUM INTEREST AS ALLOWED BY LAW WILL BE CHARGED IN ADDITION TO A COLLECTORS FEE OF 8%. YOUR COOPERATION IS GREATLY APPRECIATED.

Description: LAND

Location: ALPENDORF AVE

TAX BILL

RAMOS CARLOS RABASSA OFELIA

20 WEST 64TH ST APT 14M

NEW YORK NY 10023

 SPAN # 513-161-10625
 SCL CODE: 161

 TOTAL PARCEL ACRES
 1.00

FOR INCOME TAX PURPOSES

ASSESSED	VALUE	NONHOMESTEAD
REAL	12,000	12,000
TOTAL TAXABLE VALUE	12,000	12,000
GRAND LIST VALUES	120.00	120.00

	MUNICIPAL T	AXES				,	•		EDUC	ATION	TAXE	S	
TAX RATE NAME	TAX RATE	x GRAND	LIST =	TAXES	TAX	RATE	NAME		TAX RA	ATE	x GRA	ND LIST =	TAXES
Municipal Local Agreement	1.0189 0.0103		20.00= 20.00=	122.23 1.24		OMESTE	AD EDU	CATION	1.	4391		x120.00=	172.69
								erse side calculat					
						Payme	nts	T	OTAL 1	EDUC	ATION	TAX	172.69
					1		10/202	EDUC#	ATION :	STAT	E PAY	MENT	
								EDU	CATIO	N NE	TAX	DUE	
					2	12/	10/202	3		11/4	X SU	MMARY	
									Mun	icip	al +	Education	
	MOM3 T 147317	CIDAL E	13.7	123.47	3	03/	10/202	4	7	COTA	TAX		296.16
v	TOTAL MUNI UNICIPAL STA			123.47				TOTAL	STAT	E PA	YMENT	ı	
P	MUNICIPAL NE				4	05/	10/202		'AL NE'	T TA	X DUE		

#### DETACH THE STUBS BELOW AND RETURN WITH YOUR PAYMENT

## TOWN OF READSBORO TAX YEAR 023-2024

$\overline{}$		$\overline{}$
1ST	PAYMENT	DUE `
09/	10/2023	
(	OWNER NAM	Œ
RAMOS CA	RLOS	
	PARCEL II	)
ALPS010.	081	
AMOUNT		
DUE		
TUUOMA		0.00
PAID		0.00
Bal		
Due		,

## TOWN OF READSBORO

**TAX YEAR** 023-2024

2375	DAMMENT DITE
ZNL	PAYMENT DUE
12/	10/2023
	OWNER NAME
RAMOS (	CARLOS
	PARCEL ID
ALPS010	0.081
AMOUNT	
DUE	
TUNOMA	0.00
PAID	0.00
Bal	
Due	

## TOWN OF READSBORO

**TAX YEAR**023-2024

PAYMENT DUE							
03/10/2024							
OWNER NAME							
ARLOS							
PARCEL ID							
0.081							
0.00							
0.00							

4TH	PAY	MENT	DUE	
05	/10/2	024		
0	WNER	NAM	E	
RAMOS CA	RLOS			
	PARCI	EL I	D	
ALPS010	.081			
AMOUNT				
DUE				
AMOUNT			0.0	Λ
PAID			0.0	0
Bal				
Due				









## TOWN OF READSBORO

### PO BOX 187

#### READSBORO VT 05350 clerk@readsborovt.org (802) 423-5405

Turn over to the new owner if you have sold this property.

PARCEL ID	BILL DATE	TAX YEAR
ALPS080.075	07/18/2023	2023-2024

TAXES UNPAID AFTER THE DUE DATE ARE DELINQUENT. MAXIMUM INTEREST AS ALLOWED BY LAW WILL BE CHARGED IN ADDITION TO A COLLECTORS FEE OF 8%. YOUR COOPERATION IS GREATLY APPRECIATED.

Description: LAND & DWELLING

TAX BILL

Location: 273 HEARTWELLVILLE VIEW DR

RANCATTI JAN C 273 HEARTWELLVILLE VIEW RD A-50 READSBORO VT 05350 

 SPAN # 513-161-10626
 SCL CODE: 161

 TOTAL PARCEL ACRES
 2.10

FOR INCOME TAX PURPOSES

ASSESSED VALUE		NONHOMESTEAD
REAL 1	.70,500	170 <b>,</b> 500
TOTAL TAXABLE VALUE 1	70,500	170,500
GRAND LIST VALUES 1,	705.00	1,705.00
MUNICIPAL TAXES	ED	UCATION TAXES

GRAND LIST	VALUES	1,703.00			1,703.00	,
	MUNICIPAL T	AXES			EDUCATION TAXES	$\overline{}$
TAX RATE NAME	TAX RATE	x GRAND LIST =	TAXES	TAX RATE NAME	TAX RATE x GRAND LIST = TAX	XES
Municipal Local Agreement	1.0189 0.0103	x1,705.00= x1,705.00=	1,737.21 17.56	NONHOMESTEAD EDUCA	ATION 1.4391 x1,705.00= 2,45	3.67
					rse side for education calculation information.	
				Payments	TOTAL EDUCATION TAX 2,453	3.67
				1 09/10/2023	EDUCATION STATE PAYMENT EDUCATION NET TAX DUE	
				2 12/10/2023	TAX SUMMARY	
				3 03/10/2024	Municipal + Education	
	TOTAL MUN	ICIPAL TAX	1,754.77		TOTAL TAX 4,208	.44
N	MUNICIPAL STA	TE PAYMENT		4 05/10/2024	TOTAL STATE PAYMENT	
	MUNICIPAL N	ET TAX DUE		15, 10, 2021	TOTAL NET TAX DUE	

#### DETACH THE STUBS BELOW AND RETURN WITH YOUR PAYMENT

## TOWN OF READSBORO TAX YEAR 023-2024

1ST	PAYMENT	DUE
09/2	10/2023	
(	OWNER NAM	Œ
RANCATTI	JAN C	
	PARCEL II	)
ALPS080.	075	
AMOUNT		
DUE		
TRUOMA		0.00
PAID		
Bal		
Due		

## TOWN OF READSBORO TAX YEAR 023-2024

2NE	) E	PAYI	MEN'	r I	OUE	
12/	11	)/20	023			
	ΟW	NEF	N.	ME	<u>.</u>	
RANCAT	ΓI	JAN	С			
	P	ARC	EL	ID		
ALPS080.075						
AMOUNT						
DUE						
TRUOMA					0.0	0.0
PAID					• •	
Bal						
Due						

## TOWN OF READSBORO TAX YEAR023-2024

( 3RI	PAYMENT DUE
03.	/10/2024
	OWNER NAME
RANCATT	I JAN C
	PARCEL ID
ALPS08	0.075
AMOUNT	
DUE	
AMOUNT	0.00
PAID	0.00
Bal	
Due	

<b>4</b> TH	PAYMENT DUE
05.	/10/2024
C	WNER NAME
RANCATTI	JAN C
	PARCEL ID
ALPS080.	.075
AMOUNT	
DUE	
AMOUNT	0.00
PAID	0.00
Bal	
Due	









123002374

### TOWN OF READSBORO

### PO BOX 187

#### READSBORO VT 05350 clerk@readsborovt.org (802) 423-5405

Turn over to the new owner if you have sold this property.

BILL DATE	TAX YEAR
07/18/2023	2023-2024

TAXES UNPAID AFTER THE DUE DATE ARE DELINQUENT. MAXIMUM INTEREST AS ALLOWED BY LAW WILL BE CHARGED IN ADDITION TO A COLLECTORS FEE OF 8%. YOUR COOPERATION IS GREATLY APPRECIATED.

Description: LAND

Location: VT ROUTE 100

TAX BILL

READ EDWARD ISAAC 44 ELIZABETH DRIVE BETHPAGE NY 11714 SPAN # 513-161-10629 SCL CODE: 161 30.00 TOTAL PARCEL ACRES

FOR INCOME TAX PURPOSES

ASSESSED V	ALUE	NONHOMESTEAD
REAL	41,000	41,000
EXEMPTION		
LAND USE	14,900	14,900
TOTAL TAXABLE VALUE	26,100	26,100
GRAND LIST VALUES	261.00	261.00

,	MUNICIPAL T	AXES						E	DUCATIO	ON TAX	ES	
TAX RATE NAME	TAX RATE	x GRAND	LIST =	TAXES	TAX	RATE	NAME	TAX	K RATE	x GR	AND LIST =	TAXES
Municipal	1.0189		61.00=	265.90								
Local Agreement	0.0103	x2	61.00=	2.69	NONHO	OMESTE	AD EDU	CATION	1.4391	-	x261.00=	375.61
						_		erse side for calculation				
						Payme	nts	TOTA	AL EDU	CATIO	N TAX	375.61
					1	09/	10/202	3 EDUCATIO	ON STA	TE PA	YMENT	
								EDUCAT	CION N	ET TA	X DUE	
					2	12/	10/202	3	į	'AX S	UMMARY	
								N	Munici	pal ·	+ Education	n.
	TOTAL MUNI	CTDAT M	7.V	268.59	3	03/	10/202	4	TOT	AL TA	x	644.20
м	UNICIPAL STA			200.03	4	0.5.7	10/000	TOTAL ST	CATE P	AYMEN	T	
24	MUNICIPAL NE				-1	05/	10/202	TOTAL	NET T	AX DU	E	

#### DETACH THE STUBS BELOW AND RETURN WITH YOUR PAYMENT

#### TOWN OF READSBORO **TAX YEAR** 023-2024

1ST	PAYMENT DUE
09/	10/2023
(	OWNER NAME
READ EDW	ARD ISAAC
	PARCEL ID
T01X130.	
TUOMA	
DUE	
TUNOMA	0.00
PAID	0.00
Bal	
Due	<i>,</i>

## TOWN OF READSBORO

**TAX YEAR** 023-2024

2NE	PAYMENT DUE
12/	10/2023
	OWNER NAME
READ EI	DWARD ISAAC
	PARCEL ID
T01X130	).
AMOUNT	
DUE	
AMOUNT	0.00
PAID	0.00
Bal	
Due	

#### TOWN OF READSBORO TAX YEAR023-2024

3RD PAYMENT DUE 03/10/2024 OWNER NAME READ EDWARD ISAAC PARCEL ID T01X130. AMOUNT DUE AMOUNT 0.00 PAID Bal Due

<b>4</b> TH	PAYMENT	DUE `
05.	/10/2024	
C	WNER NAM	Œ
READ EDW	ARD ISAAC	
	PARCEL II	)
T01X130.	,	
AMOUNT		
DUE		
AMOUNT		0.00
PAID		0.00
Bal		
Due		
·	•	











## TOWN OF READSBORO

#### PO BOX 187

#### READSBORO VT 05350 clerk@readsborovt.org (802) 423-5405

Turn over to the new owner if you have sold this property.

 PARCEL ID
 BILL DATE
 TAX YEAR

 VTNL052.
 07/18/2023
 2023-2024

TAXES UNPAID AFTER THE DUE DATE ARE DELINQUENT. MAXIMUM INTEREST AS ALLOWED BY LAW WILL BE CHARGED IN ADDITION TO A COLLECTORS FEE OF 8%. YOUR COOPERATION IS GREATLY APPRECIATED.

Description: LAND & DWELLING

TAX BILL

Location: 430 TUNNEL ST

READSBORO APARTMENTS, LLC C/O GERALD P CANTINI TRUSTEE 129 LINCOLN AVE, SUITE A MANCHESTER VT 05255 
 SPAN # 513-161-10630
 SCL CODE: 161

 TOTAL PARCEL ACRES
 4.00

FOR INCOME TAX PURPOSES

ASSESSED V	ALUE	NONHOMESTEAD
REAL	1,101,200	1,101,200
SPECIAL EXEMPTION		110,120
TOTAL TAXABLE VALUE	1,101,200	991,080
GRAND LIST VALUES	11,012.00	9,910.80

GRAND LIST	VALUES	11,012.00				3,310.0	, 0
	MUNICIPAL T	'AXES			EDUCATIO	N TAXES	
TAX RATE NAME	TAX RATE	x GRAND LIST =	TAXES	TAX RATE NAME	TAX RATE	x GRAND LIST =	TAXES
Municipal Local Agreement	1.0189 0.0103	x11,012.00= x11,012.00=	11,220.11	NONHOMESTEAD EDUCA	TION 1.4391	x9,910.80=	14,262.63
200di iigioomone	0.0100	111,012.00	110.12		1.4571	x3,310.00-	14,202.03
				See rever	se side for educati	on	
				tax rate c	alculation informat	ion.	
				Payments	TOTAL EDUC	צבי מסדייםי	14,262.63
							,
				1 09/10/2023	EDUCATION STAT		
					EDUCATION NE	T TAX DUE	
				2 12/10/2023	T	AX SUMMARY	
					Munici	pal + Educat:	ion
			11 222 52	3 03/10/2024	TOTA	L TAX	25,596.16
	TOTAL MUN	ICIPAL TAX	11,333.53		MOMAT CHAME DA	VMENIII	•
M	UNICIPAL STA	TE PAYMENT		4 05/10/2024	TOTAL STATE PA	TIMENT	
	MUNICIPAL N	ET TAX DUE			TOTAL NET TA	X DUE	

#### DETACH THE STUBS BELOW AND RETURN WITH YOUR PAYMENT

## TOWN OF READSBORO TAX YEAR 023-2024

1ST	PAYMENT DUE
09/1	10/2023
(	OWNER NAME
READSBOR	O APARTMENTS, LLC
	PARCEL ID
VTNL052.	
AMOUNT	
DUE	
THUOMA	0.00
PAID	0.00
Bal	
Due	

## TOWN OF READSBORO TAX YEAR 023-2024

2NE	PAYMENT DUE
12/	10/2023
	OWNER NAME
READSBO	DRO APARTMENTS, LLC
	PARCEL ID
VTNL052	2.
AMOUNT	
DUE	
AMOUNT	0.00
PAID	0.00
Bal	
D	

## TOWN OF READSBORO TAX YEAR023-2024

03/	10/2024
	OWNER NAME
READSBO	RO APARTMENTS, LLC
	PARCEL ID
VTNL052	2.
AMOUNT	
DUE	
AMOUNT	0.00
PAID	0.00
Bal	_
Due	

<b>4</b> TH	PAYMENT DUE	١
05	/10/2024	-
0	WNER NAME	
READSBOR	O APARTMENTS, LLC	
	PARCEL ID	
VTNL052	•	
AMOUNT		
DUE		
THUOMA	0.00	_
PAID	0.00	
Bal		
Due		,









## TOWN OF READSBORO

### PO BOX 187

### READSBORO VT 05350 clerk@readsborovt.org (802) 423-5405

Turn over to the new owner if you have sold this property.

PARCEL ID	BILL DATE	TAX YEAR
VMAN128.	07/18/2023	2023-2024

TAXES UNPAID AFTER THE DUE DATE ARE DELINQUENT. MAXIMUM INTEREST AS ALLOWED BY LAW WILL BE CHARGED IN ADDITION TO A COLLECTORS FEE OF 8%. YOUR COOPERATION IS GREATLY APPRECIATED.

Description: MASONIC BLDG Location: 7012 MAIN ST

TAX BILL

READSBORO HOMETOWN REDEVELOPMENT VERMONT HOUSING AND CONSERVATION

PO BOX 261

READSBORO VT 05350

SPAN # 513-161-10817 SCL CODE: 161 TOTAL PARCEL ACRES 0.11

FOR INCOME TAX PURPOSES

ASSESSI	ED VALUE	NONHOMESTEAD
REAL	119,100	119,100
EXEMPTION CONTRACT	- <u>94,700</u>	94,700
TOTAL TAXABLE VALUE	24,400	24,400
GRAND LIST VALUES	244.00	244.00

VALUES												211.0		
MUNICIPAL T	AXES							ED	UCATI	ON T	AXES			$\overline{}$
TAX RATE	x GRAND L	IST =	TAXES	TAX	RATE	NAME		TAX	RATE	x	GRANI	LIST =		TAXES
1.0189	x244	.00=	248.59											
0.0103	x244	1.00=	2.51	NONH	OMESTE	AD EDU	CATION		1.439	L	2	244.00=		351.14
					Payme	nts	$\overline{}$	TOTA	L EDU	CAT	ION !	TAX		351.14
				1	09/	10/202	3 EDUC	ATIO	N STA	TE 1	PAYM	ENT		
							ED	UCAT	ION N	ET :	TAX 1	DUE		
				2	12/	10/202	3			'AX	SUM	MARY		
								Μi	unic	ipal	L + 1	Educati	Lon	
			0F1 10	3	03/	10/202	4		TOT	AL 1	ľAX		_ (	602.24
			231.10	_			тота	т. ст	ATE P	AYM	ENT			
				4	05/	10/202	4							
MUNICIPAL NE	TAX DU	E					TC	TAL 1	NET T	'AX I	DUE			
	MUNICIPAL T. TAX RATE  1.0189 0.0103  TOTAL MUNICIPAL STATE	MUNICIPAL TAXES TAX RATE x GRAND L  1.0189 x244 0.0103 x244  TOTAL MUNICIPAL TA  UNICIPAL STATE PAYMEN	MUNICIPAL TAXES TAX RATE x GRAND LIST =  1.0189 x244.00=	MUNICIPAL TAXES	MUNICIPAL TAXES TAX RATE x GRAND LIST = TAXES TAX  1.0189	MUNICIPAL TAXES   TAX RATE   X GRAND LIST = TAXES   TAX RATE	MUNICIPAL TAXES   TAX RATE   X GRAND LIST = TAXES   TAX RATE   NAME	MUNICIPAL TAXES   TAX RATE   X GRAND LIST = TAXES   TAX RATE   NAME	MUNICIPAL TAXES	MUNICIPAL TAXES   TAX RATE NAME   TAX RATE	MUNICIPAL TAXES TAX RATE x GRAND LIST = TAXES  1.0189	MUNICIPAL TAXES TAX RATE x GRAND LIST = TAXES  1.0189 x244.00= 248.59 0.0103 x244.00= 2.51  See reverse side for education tax rate calculation information.  Payments 1 09/10/2023 EDUCATION NET TAX 1 2 12/10/2023 EDUCATION NET TAX 1 2 12/10/2023 EDUCATION NET TAX 1 2 12/10/2023 EDUCATION NET TAX 1 3 03/10/2024 TOTAL STATE PAYMENT  TOTAL MUNICIPAL TAX JUNICIPAL STATE PAYMENT	MUNICIPAL TAXES TAX RATE x GRAND LIST = TAXES  1.0189	MUNICIPAL TAXES TAX RATE x GRAND LIST = TAXES  1.0189

#### DETACH THE STUBS BELOW AND RETURN WITH YOUR PAYMENT

## TOWN OF READSBORO TAX YEAR 023-2024

1ST	PAYMENT	DUE
09/2	10/2023	
(	OWNER NAM	Œ
READSBOR	O HOMETOWN	
	PARCEL II	)
VMAN128.		
AMOUNT		
DUE		
TUNOMA		0.00
PAID		0.00
Bal		
Due		

## TOWN OF READSBORO

**TAX YEAR** 023-2024

2NE	PAYMENT DUE
12/	10/2023
	OWNER NAME
READSBO	ORO HOMETOWN
	PARCEL ID
VMAN128	3.
AMOUNT	
DUE	
AMOUNT	0.00
PAID	
Bal	
Due	

## TOWN OF READSBORO TAX YEAR023-2024

3RD PAYMENT DUE

03/10/2024

OWNER NAME

READSBORO HOMETOWN

PARCEL ID

VMAN128.

AMOUNT
DUE

AMOUNT
PAID

Bal
Due

<b>4</b> TH	PAYME	NT DUE
05.	/10/202	4
C	WNER N	AME
READSBOR	O HOMETO	WN
	PARCEL	ID
VMAN128.	,	
TRUOMA		
DUE		
AMOUNT		0.00
PAID		0.00
Bal		
Due		









.23008813

### TOWN OF READSBORO

### PO BOX 187

### READSBORO VT 05350 clerk@readsborovt.org (802) 423-5405

Turn over to the new owner if you have sold this property.

PARCEL ID	BILL DATE	TAX YEAR
T23X135.	07/18/2023	2023-2024

TAXES UNPAID AFTER THE DUE DATE ARE DELINQUENT. MAXIMUM INTEREST AS ALLOWED BY LAW WILL BE CHARGED IN ADDITION TO A COLLECTORS FEE OF 8%. YOUR COOPERATION IS GREATLY APPRECIATED.

Description: LAND & DWELLING Location: 395 KING HILL RD

TAX BILL

REED ALLEN AND CAROL C/O KING EVELYN- LIFE TENANT 395 KING HILL RD READSBORO VT 05350

SPAN # 513-161-10414 SCL CODE: 161 TOTAL PARCEL ACRES 135.00

FOR INCOME TAX PURPOSES

ASSESSED V	/ALUE	NONHOMESTEAD
REAL	455,200	455,200
TOTAL TAXABLE VALUE	455,200	455,200
GRAND LIST VALUES	4,552.00	4,552.00

	MUNICIPAL T	AXES						Ei	UCATIO	N TAXE:	S	
TAX RATE NAME	TAX RATE	x GRAND	LIST =	TAXES	TAX	RATE	NAME	TAX	RATE	x GRA	ND LIST	= TAXES
Municipal	1.0189 0.0103		52.00= 52.00=	4,638.01		OMEGEE	AD EDII	CATTON				6 550 50
Local Agreement	0.0103	X4,55	52.00=	46.89	NONH	OMESIE	AD EDU	CATION	1.4391	Х	4,552.00=	6,550.78
						-		erse side for calculation				
						Payme	nts	TOTA	L EDUC	CATION	TAX	6,550.78
					1	09/	10/202	3 EDUCATIO	N STAT	CE PAY	MENT	
								EDUCAT	ION NE	TAX	DUE	
					2	12/	10/202	3	11,	AX SU	MMARY	
									unici	pal +	Educat	tion
	TOTAL MUNI	CTDAT TO		4,684.90	3	03/	10/202	4	TOTA	L TAX		11,235.68
м	UNICIPAL STAT			1,001.50	4	0.5.7	10/000	TOTAL ST	ATE PA	AYMENT		
	MUNICIPAL NE				-1	05/	10/202	TOTAL	NET TA	X DUE		

#### DETACH THE STUBS BELOW AND RETURN WITH YOUR PAYMENT

#### TOWN OF READSBORO **TAX YEAR** 023-2024

1ST	PAYMENT DUE				
09/1	10/2023				
(	OWNER NAME				
REED ALLEN AND CAROL					
:	PARCEL ID				
T23X135.					
AMOUNT					
DUE					
TUNOMA	0.00				
PAID	0.00				
Bal					
Due					

#### TOWN OF READSBORO TAX YEAR 023-2024

2NE	PAYMENT DUE					
12/	10/2023					
	OWNER NAME					
REED ALLEN AND CAROL						
PARCEL ID						
T23X135.						
AMOUNT						
DUE						
AMOUNT	0.00					
PAID						
Bal						
Due						

#### TOWN OF READSBORO **TAX YEAR**023-2024

3RI	PAYMENT DUE					
03,	03/10/2024					
	OWNER NAME					
REED AL	LEN AND CAROL					
	PARCEL ID					
T23X13	5.					
AMOUNT						
DUE						
AMOUNT	0.00					
PAID	0.00					
Bal						
Due						

<b>4</b> TH	P	AYM	ENT	DUE			
05,	05/10/2024						
C	(W	IER	NAM	C			
REED ALL	ΕN	AND	CARC	)L			
	PA	RCE	LI	)			
T23X135.							
AMOUNT							
DUE							
AMOUNT				0.00			
PAID				0.00			
Bal							
Due							











### TOWN OF READSBORO

### PO BOX 187

### READSBORO VT 05350 clerk@readsborovt.org (802) 423-5405

Turn over to the new owner if you have sold this property.

PARCEL ID	BILL DATE	TAX YEAR
T15X475.	07/18/2023	2023-2024

TAXES UNPAID AFTER THE DUE DATE ARE DELINQUENT. MAXIMUM INTEREST AS ALLOWED BY LAW WILL BE CHARGED IN ADDITION TO A COLLECTORS FEE OF 8%. YOUR COOPERATION IS GREATLY APPRECIATED.

Description: LAND & DWELLING

TAX BILL

Location: 230 DAY LANE

REEVES KEITH

REEVES SHAWN & KEVIN 8 JACQUES PARKWAY MILLBURY MA 01527

SPAN # 513-161-10634 SCL CODE: 161 TOTAL PARCEL ACRES 49.00

FOR INCOME TAX PURPOSES

ASSESSED V	ALUE	NONHOMESTEAD
REAL	199,700	199,700
EXEMPTION		
LAND USE	40,500	40,500
TOTAL TAXABLE VALUE	159,200	159,200
GRAND LIST VALUES	1,592.00	1,592.00

$\succeq$		· IIII A			-			-	*****	** ***	_	
(	MUNICIPAL TAXES				EDUCATION TAXES				Ì			
TAX RATE NAME	TAX RATE	x GRAND	LIST =	TAXES	TAX	RATE	NAME	KAT	RATE	x GRA	ND LIST	= TAXES
Municipal	1.0189		92.00=	1,622.07								
Local Agreement	0.0103	x1,5	92.00=	16.40	NONH	OMESTE	AD EDU	JCATION	1.4391	х	1,592.00=	2,291.05
						S	ee rev	erse side for	educati	.on		
						ta	x rate	calculation	informat	cion.		
						Payme	nts	TOTA	L EDUC	CATION	TAX	2,291.05
					1	09/	10/202	EDUCATIO	N STAT	CE PAY	MENT	
								EDUCAT	ION NE	ET TAX	DUE	
					2	12/	10/202	!3	13	AX SU	MMARY	
								M	unici	pal +	Educa	tion
					3	03/	10/202	2.4	т∩та	L TAX		3,929.52
	TOTAL MUNI	CIPAL T	AX	1,638.47								3,323.32
M	UNICIPAL STAT	TE PAYME	NT		4	05/	10/202	TOTAL SI	ATE PA	AYMENT		
	MUNICIPAL NE	ים צביי ייי	IIE.			00/	10,202	TOTAL	NET TA	X DUE		
	MONICIPAL NE	II IAA D	011					TOTAL		200		

#### DETACH THE STUBS BELOW AND RETURN WITH YOUR PAYMENT

#### TOWN OF READSBORO **TAX YEAR** 023-2024

1ST	PAYMENT DUE
09/1	10/2023
(	OWNER NAME
REEVES K	EITH
1	PARCEL ID
T15X475.	
AMOUNT	
DUE	
TUOMA	0.00
PAID	0.00
Bal	
Due	

## TOWN OF READSBORO

**TAX YEAR** 023-2024

2ND	PAYMENT DUE					
12/	12/10/2023					
	OWNER NAME					
REEVES	KEITH					
	PARCEL ID					
T15X475	5.					
AMOUNT						
DUE						
TRUOMA	0.00					
PAID	0.00					
Bal						
Due						

#### TOWN OF READSBORO **TAX YEAR**023-2024

3RI	PAYMENT DUE				
03/10/2024					
	OWNER NAME				
REEVES	KEITH				
	PARCEL ID				
T15X47	5.				
AMOUNT					
DUE					
TRUOMA	0.00				
PAID	0.00				
Bal					
Due					

4TH	PAYMENT	DUE \			
05/10/2024					
C	WNER NAM	E			
REEVES K	EITH				
	PARCEL I	D			
T15X475.	,				
AMOUNT					
DUE					
AMOUNT		0.00			
PAID		0.00			
Bal					
Due					









## TOWN OF READSBORO

### PO BOX 187

### READSBORO VT 05350 clerk@readsborovt.org (802) 423-5405

Turn over to the new owner if you have sold this property.

PARCEL ID	BILL DATE	TAX YEAR
ALPS010.005	07/18/2023	2023-2024

TAXES UNPAID AFTER THE DUE DATE ARE DELINQUENT. MAXIMUM INTEREST AS ALLOWED BY LAW WILL BE CHARGED IN ADDITION TO A COLLECTORS FEE OF 8%. YOUR COOPERATION IS GREATLY APPRECIATED.

Description: LAND

Location: LEBENSDORF LANE

TAX BILL

REGAN JOHN & ELEANOR 325 OLD DEAL RD EASTONTOWN NJ 07724 SPAN # 513-161-10635 SCL CODE: 161 TOTAL PARCEL ACRES 1.50

FOR INCOME TAX PURPOSES

ASSESSED V	ALUE	NONHOMESTEAD
REAL	13,000	13,000
TOTAL TAXABLE VALUE	13,000	13,000
GRAND LIST VALUES	130.00	130.00
(#NITATELE		TRICARDOL MALINO

$\succeq$	MUNICIPAL TZ	VEC						ाज -	UCATIO	T TO TO TO	c .	==
TAX RATE NAME	TAX RATE	x GRAND	LIST =	TAXES	TAX	RATE	NAME		RATE		ND LIST =	TAXES
Municipal Local Agreement	1.0189 0.0103		30.00= 30.00=	132.46		OMESTE	AD EDU	JCATION	1.4391	-	x130.00=	187.08
								erse side for calculation				
						Payme	nts	TOTA	L EDUC	ATION	TAX	187.08
					1	09/	10/202	EDUCATION EDUCAT				
					2	12/	10/202	:3	לָנונ	AX SU	MMARY	
					3	03/	10/202				Education	
	TOTAL MUNI	CIPAL T	AX	133.80	Ü	00,	10,202	TOTAL ST		L TAX		320.88
M	UNICIPAL STAT MUNICIPAL NE				4	05/	10/202	TOTAL ST				

#### DETACH THE STUBS BELOW AND RETURN WITH YOUR PAYMENT

#### TOWN OF READSBORO **TAX YEAR** 023-2024

1ST	PAYMENT DUE			
09/2	10/2023			
(	OWNER NAME			
REGAN JO	HN & ELEANOR			
	PARCEL ID			
ALPS010.005				
AMOUNT				
DUE				
THUOMA	0.00			
PAID	0.00			
Bal				
Due				

#### TOWN OF READSBORO TAX YEAR 023-2024

2NE	PAYMENT DUE					
12/	12/10/2023					
	OWNER NAME					
REGAN C	JOHN & ELEANOR					
	PARCEL ID					
ALPS010	0.005					
AMOUNT						
DUE						
AMOUNT	0.00					
PAID	0.00					
Bal	_					
Due						

#### TOWN OF READSBORO **TAX YEAR**023-2024

3RI	PAYMENT DUE					
03,	03/10/2024					
	OWNER NAME					
REGAN J	OHN & ELEANOR					
	PARCEL ID					
ALPS01	0.005					
AMOUNT						
DUE						
AMOUNT	0.00					
PAID	0.00					
Bal						
Due						

4TH	PAYMENT	DUE
05,	/10/2024	
С	WNER NAM	<u>c</u>
REGAN JO	HN & ELEANC	R
	PARCEL II	)
ALPS010.	.005	
AMOUNT		
DUE		
AMOUNT		0.00
PAID		0.00
Bal		
Due		









### TOWN OF READSBORO

#### PO BOX 187

#### READSBORO VT 05350 clerk@readsborovt.org (802) 423-5405

Turn over to the new owner if you have sold this property.

PARCEL ID	BILL DATE	TAX YEAR
T09X200.	07/18/2023	2023-2024

TAXES UNPAID AFTER THE DUE DATE ARE DELINQUENT. MAXIMUM INTEREST AS ALLOWED BY LAW WILL BE CHARGED IN ADDITION TO A COLLECTORS FEE OF 8%. YOUR COOPERATION IS GREATLY APPRECIATED.

Description: LAND

Location: 895 BOSLEY HILL RD

TAX BILL

RENIEWICZ MICHAEL RUDOLPH ANDERSON TIA JORDAN 3672 COOLIDGE HWY GUILFORD VT 05301

SPAN # 513-161-10367 SCL CODE: 161 TOTAL PARCEL ACRES 48.80

FOR INCOME TAX PURPOSES

ASSESSED V	<b>/ALUE</b>	NONHOMESTEAD
REAL	75 <b>,</b> 700	75,700
EXEMPTION		
LAND USE	59,200	59 <b>,</b> 200
TOTAL TAXABLE VALUE	16,500	16,500
GRAND LIST VALUES	165.00	165.00

	MUNICIPAL T	AXES	•	•		•			EDU	CATIO	N TAXI	ES	•	
TAX RATE NAME	TAX RATE	x GRAND	LIST =	TAXES	TAX :	RATE	NAME		TAX I	RATE	x GR	AND LI	ST =	TAXES
Municipal Local Agreement	1.0189 0.0103		65.00= 65.00=	168.09 1.70		MESTE	AD EDU	CATION	1	.4391		x165.	.00=	237.45
								erse side calculat						
					1	Payme	nts	;	TOTAL	EDUC	ATIO	XAT I		237.45
					1		10/2023	EDUC	ATION	STAT	E PA	YMENT		
								ED	UCATIO	ON NE	T TA	K DUE		
					2	12/	10/2023	3		11	AX ST	JMMAR	Y	
									Mu	nici	pal -	+ Edu	cation	
				1.60.70	3	03/1	10/2024	4			L TAX			407.24
	TOTAL MUNI			169.79	_			тота:	L STA	TE PA	YMEN	г		
М	UNICIPAL STAT				4	05/1	10/2024	4						
	MUNICIPAL NE	T TAX D	UE					10	TAL N	CT TA	YY DOI	•		

#### DETACH THE STUBS BELOW AND RETURN WITH YOUR PAYMENT

#### TOWN OF READSBORO **TAX YEAR** 023-2024

1ST	PAYMENT DUE				
09/1	09/10/2023				
(	OWNER NAME				
RENIEWIC	Z MICHAEL RUDOLPH				
	PARCEL ID				
T09X200.					
AMOUNT					
DUE					
AMOUNT	0.00				
PAID	0.00				
Bal					
Due					

#### TOWN OF READSBORO TAX YEAR 023-2024

2NI	PAYMENT DUE					
	2ND PAIMENT DUE					
12/	10/2023					
	OWNER NAME					
RENIEW	CZ MICHAEL RUDOLPH					
	PARCEL ID					
T09X200	T09X200.					
AMOUNT						
DUE						
AMOUNT	0.00					
PAID	0.00					
Bal	_					
Due						

#### TOWN OF READSBORO TAX YEAR023-2024

PAYMENT DUE					
03/10/2024					
OWNER NAME					
CZ MICHAEL RUDOLPH					
PARCEL ID					
T09X200.					
0.00					
0.00					

( 4TH	PAYMENT DUE
05.	/10/2024
C	WNER NAME
RENIEWIC	Z MICHAEL RUDOLPH
	PARCEL ID
T09X200.	•
AMOUNT	
DUE	
AMOUNT	0.00
PAID	0.00
Bal	
Due	











### TOWN OF READSBORO

#### PO BOX 187

#### READSBORO VT 05350 clerk@readsborovt.org (802) 423-5405

Turn over to the new owner if you have sold this property.

PARCEL ID BILL DATE | TAX YEAR T01X730. 07/18/2023 2023-2024

TAXES UNPAID AFTER THE DUE DATE ARE DELINQUENT. MAXIMUM INTEREST AS ALLOWED BY LAW WILL BE CHARGED IN ADDITION TO A COLLECTORS FEE OF 8%. YOUR COOPERATION IS GREATLY APPRECIATED.

Description: LAND & DWELLING Location: 2045 VT ROUTE 100

TAX BILL

REYNOLDS KENNETH E JR 2045 VT ROUTE 100 READSBORO VT 05350

HOUSESITE TAX INFORMATION SPAN # 513-161-10611 SCL CODE: 161 TOTAL PARCEL ACRES 1.80 HOUSESITE VALUE 163,500 HOUSESITE EDUCATION TAX 2,164.25 HOUSESITE MUNICIPAL TAX 1,682.71 HOUSESITE TOTAL TAX 3,846.96

FOR INCOME TAX PURPOSES

					FOR INCOME 17	AV LOULOSES	
ASSESSED VALUE				HOMESTEA	D		
REAL		163,500		163,500			
TOTAL TAXABL	E VALUE	163,500		163,500			
GRAND LIST	VALUES	1,635.00		1,635.00			
	MUNICIPAL TA	XES			EDUCATION T	AXES	===
TAX RATE NAME	TAX RATE	x GRAND LIST =	TAXES	TAX RATE NAME	TAX RATE x	GRAND LIST =	TAXES
Municipal Local Agreement	1.0189 0.0103	x1,635.00= x1,635.00=	1,665.87 16.84	HOMESTEAD EDUCATIO	DN 1.3237	x1,635.00=	2,164.25
					se side for education alculation information		
				Payments	TOTAL EDUCAT	ION TAX	2,164.25
				1 09/10/2023	EDUCATION STATE		,
				1 09/10/2023	EDUCATION NET		
				2 12/10/2023		SUMMARY	
					Municipa	l + Educati	on
	TOTAL MUNIC	את זגמדי	1,682.71	3 03/10/2024	TOTAL !	rax xa:	3,846.96
	MUNICIPAL STAT		1,002.71	4	TOTAL STATE PAYM	ENT	
				4 05/10/2024	TOTAL NET TAX	חוופ	
	MUNICIPAL NET	T TWY DOF			TOTAL NET TAX		
	DET	ACH THE STURS I	BELOW AND	RETURN WITH YO	UR PAYMENT		

#### TOWN OF READSBORO **TAX YEAR** 023-2024

$\overline{}$	
1ST	PAYMENT DUE
09/1	0/2023
0	WNER NAME
REYNOLDS	KENNETH E JR
F	PARCEL ID
T01X730.	
AMOUNT	
DUE	
TRUOMA	0.00
PAID	0.00
Bal	
Due	

#### TOWN OF READSBORO **TAX YEAR** 023-2024

2ND	PAYMENT DUE					
12/10/2023						
	OWNER NAME					
REYNOLI	REYNOLDS KENNETH E JR					
	PARCEL ID					
T01X730	T01X730.					
AMOUNT						
DUE						
AMOUNT	0.00					
PAID						
Bal						
Due						

#### TOWN OF READSBORO **TAX YEAR**023-2024

PAYMENT DUE					
03/10/2024					
OWNER NAME					
S KENNETH E JR					
PARCEL ID					
T01X730.					
0.00					
0.00					

<b>4</b> TH	PAYMENT DUE			
05/10/2024				
C	WNER NAME			
REYNOLDS	KENNETH E JR			
	PARCEL ID			
T01X730.	,			
AMOUNT				
DUE				
AMOUNT	0.00			
PAID	0.00			
Bal				
Due				











### TOWN OF READSBORO

### PO BOX 187

### READSBORO VT 05350 clerk@readsborovt.org (802) 423-5405

Turn over to the new owner if you have sold this property.

PARCEL ID	BILL DATE	TAX YEAR
ALPS020.172	07/18/2023	2023-2024

TAXES UNPAID AFTER THE DUE DATE ARE DELINQUENT. MAXIMUM INTEREST AS ALLOWED BY LAW WILL BE CHARGED IN ADDITION TO A COLLECTORS FEE OF 8%. YOUR COOPERATION IS GREATLY APPRECIATED.

Description: LAND Location: OBERDORF RD

TAX BILL

REYNOLDS KEVIN 24 TILTON ROAD SAVOY MA 01256 
 SPAN # 513-161-10429
 SCL CODE: 161

 TOTAL PARCEL ACRES
 2.90

FOR INCOME TAX PURPOSES

ASSESSED VA	ALUE	NONHOMESTEAD		
REAL	14,900	14,900		
TOTAL TAXABLE VALUE	14,900	14,900		
GRAND LIST VALUES	149.00	149.00		
MIINTCTDAT, T	AYES	EDUCATION TAXES		

MUNICIPAL TAXES					EDUCATION TAXES								
TAX RATE NAME	TAX RATE	x GRAND	LIST =	TAXES	TAX	RATE	NAME		TAX RA	TE 2	k GRA	ND LIST =	TAXES
Municipal Local Agreement	1.0189 0.0103		49.00= 49.00=	151.80 1.53	NONH	OMESTE	AD EDU	JCATION	1.4	391		x149.00=	214.43
								erse side calculat					
						Payme	ents	<b>T</b>	OTAL E	DUCA	TION	TAX	214.43
					1	09/	10/202	3 EDUCA	ATION S	TATE	PAY	MENT	
								EDU	JCATION	NET	TAX	DUE	
					2	12/	10/202	3		TΑ	X SU	MMARY	
									Muni	cip	al +	Educati	.on
				152.22	3	03/	10/202	4		-	TAX		367.76
	TOTAL MUNI			153.33				тотат	L STATE	PAV	мемт		
	JNICIPAL STAT				4	05/	10/202	4					
	MUNICIPAL NE	ET TAX D	UE					TOT	TAL NET	TAX	DUE		

#### DETACH THE STUBS BELOW AND RETURN WITH YOUR PAYMENT

## TOWN OF READSBORO TAX YEAR 023-2024

1ST PAYMENT DUE

09/10/2023

OWNER NAME

REYNOLDS KEVIN

PARCEL ID

ALPS020.172

AMOUNT
DUE

AMOUNT
PAID

Bal

## TOWN OF READSBORO TAX YEAR 023-2024

2ND PAYMENT DUE

12/10/2023

OWNER NAME

REYNOLDS KEVIN

PARCEL ID

ALPS020.172

AMOUNT
DUE

AMOUNT
PAID

Bal
Due

## TOWN OF READSBORO TAX YEAR023-2024

3RD PAYMENT DUE

03/10/2024

OWNER NAME

REYNOLDS KEVIN

PARCEL ID

ALPS020.172

AMOUNT
DUE

AMOUNT
PAID

Bal
Due

## **TOWN OF READSBORO TAX YEAR** 2023-2024

4TH	PAYMENT	DUE
05	/10/2024	
C	WNER NAM	Œ
REYNOLDS	KEVIN	
	PARCEL I	D
ALPS020	.172	
AMOUNT		
DUE		
AMOUNT		0.00
PAID		0.00
Bal		
Due		



Due







## TOWN OF READSBORO

#### PO BOX 187

#### READSBORO VT 05350 clerk@readsborovt.org (802) 423-5405

Turn over to the new owner if you have sold this property.

 PARCEL ID
 BILL DATE
 TAX YEAR

 T26X650.
 07/18/2023
 2023-2024

TAXES UNPAID AFTER THE DUE DATE ARE DELINQUENT. MAXIMUM INTEREST AS ALLOWED BY LAW WILL BE CHARGED IN ADDITION TO A COLLECTORS FEE OF 8%. YOUR COOPERATION IS GREATLY APPRECIATED.

Description: LAND

Location: FREEZING HOLE DR

TAX BILL

REYNOLDS RICHARD & ELIZABETH

9 HARWOOD STREET

WILLIAMSTOWN MA 01267

 SPAN # 513-161-10874
 SCL CODE: 161

 TOTAL PARCEL ACRES
 53.00

FOR INCOME TAX PURPOSES

ASSESSED VA	LUE	NONHOMESTEAD
REAL	78,400	78,400
TOTAL TAXABLE VALUE	78,400	78,400
GRAND LIST VALUES	784.00	784.00
MUNICIPAL TA	AXES	EDUCATION TAXES
	- CD 117D T T CM	#3.420 #3.4 P3.#2 ***** #3.4 P3.#2 *** GP3.**

$\succeq$	MUNICIPAL TZ	AYES						E.I	UCATION	ι πανπ	٩	$\longrightarrow$
TAX RATE NAME	TAX RATE	x GRAND	LIST =	TAXES	TAX	RATE	NAME		RATE		ND LIST =	TAXES
Municipal Local Agreement	1.0189 0.0103		84.00= 84.00=	798.79 8.08		OMESTE	AD EDU	JCATION	1.4391		x784.00=	1,128.25
								verse side for e calculation :				
						Payme	nts	TOTA	L EDUC	ATION	TAX	1,128.25
					1	09/	10/202		N STAT			
					2	12/	10/202	23	11/2	AX SU	MMARY	
					3	03/	10/202				Educat	
	TOTAL MUNI	CIPAL T	AX	806.87	Ü	007	10,202	TOTAL ST		L TAX		1,935.12
M	UNICIPAL STAT MUNICIPAL NE				4	05/	10/202	24	NET TA			

#### DETACH THE STUBS BELOW AND RETURN WITH YOUR PAYMENT

## TOWN OF READSBORO TAX YEAR 023-2024

O9/10/2023
OWNER NAME
REYNOLDS RICHARD &
PARCEL ID
T26X650.

AMOUNT
DUE

THUUNA

PAID

Bal Due

## TOWN OF READSBORO

**TAX YEAR** 023-2024

PAYMENT DUE							
12/10/2023							
OWNER NAME							
REYNOLDS RICHARD &							
PARCEL ID							
T26X650.							
0.00							
0.00							

## TOWN OF READSBORO TAX YEAR023-2024

3RD PAYMENT DUE

03/10/2024

OWNER NAME

REYNOLDS RICHARD &

PARCEL ID

AMOUNT
DUE
AMOUNT

DUE	
AMOUNT PAID	0.00
Bal	
Due	

## **TOWN OF READSBORO TAX YEAR** 2023-2024

4TH	PAYMEN	T	DUE `					
05.	05/10/2024							
C	WNER N	AME	C					
REYNOLDS	RICHARD	&						
	PARCEL	II	)					
T26X650.								
AMOUNT								
DUE								
AMOUNT			0.00					
PAID			0.00					
Bal								
Due								



0.00







123007183

## TOWN OF READSBORO

#### PO BOX 187

#### READSBORO VT 05350 clerk@readsborovt.org (802) 423-5405

Turn over to the new owner if you have sold this property.

 PARCEL ID
 BILL DATE
 TAX YEAR

 T04X700.
 07/18/2023
 2023-2024

TAXES UNPAID AFTER THE DUE DATE ARE DELINQUENT. MAXIMUM INTEREST AS ALLOWED BY LAW WILL BE CHARGED IN ADDITION TO A COLLECTORS FEE OF 8%. YOUR COOPERATION IS GREATLY APPRECIATED.

Description: LAND & DWELLING Location: 2168 HOWE POND RD

TAX BILL

RICHARDSON DEREK & LORETTA

2168 HOWE POND RD READSBORO VT 05350 HOUSESITE TAX INFORMATION
SPAN # 513-161-10180 SCL CODE: 161
TOTAL PARCEL ACRES 10.16
HOUSESITE VALUE 204,400
HOUSESITE EDUCATION TAX 2,705.64
HOUSESITE MUNICIPAL TAX 2,103.68
HOUSESITE TOTAL TAX 4,809.32

FOR INCOME TAX PURPOSES

	ASSESSED VA	LUE		HOMESTE	AD.	
REAL		220,600		220,600		
TOTAL TAXABLE	VALUE	220,600		220,600		
GRAND LIST	VALUES	2,206.00		2,206.00		
TAX RATE NAME	MUNICIPAL TA TAX RATE	XES × GRAND LIST =	TAXES	TAX RATE NAME	EDUCATION TAXES  TAX RATE x GRAND LIST =	TAXES
Municipal Local Agreement	1.0189 0.0103	x2,206.00= x2,206.00=	2,247.68 22.72	HOMESTEAD EDUCATION	ON 1.3237 x2,206.00=	2,920.08
					rse side for education calculation information.	
				Payments	TOTAL EDUCATION TAX	2,920.08
				1 09/10/2023	EDUCATION STATE PAYMENT EDUCATION NET TAX DUE	
				2 12/10/2023	TAX SUMMARY	-
	TOTAL MUNI	CIPAL TAX	2,270.40	3 03/10/2024	Municipal + Education TOTAL TAX	5,190.48
м	UNICIPAL STAT MUNICIPAL NE			4 05/10/2024	TOTAL STATE PAYMENT TOTAL NET TAX DUE	

#### DETACH THE STUBS BELOW AND RETURN WITH YOUR PAYMENT

## TOWN OF READSBORO TAX YEAR 023-2024

_								
<b>1ST</b>	PAYMENT	DUE						
09/10/2023								
(	OWNER NAI	Æ						
RICHARDS	ON DEREK &	LORETTA						
PARCEL ID								
T04X700.								
AMOUNT								
DUE								
TUNOMA		0.00						
PAID		0.00						
Bal								
Due								

## TOWN OF READSBORO TAX YEAR 023-2024

2NE	PAYMENT DUE							
12/10/2023								
OWNER NAME								
RICHARDSON DEREK &								
PARCEL ID								
T04X700.								
AMOUNT								
DUE								
TRUOMA	0.00							
PAID								
Bal								
Due								

## TOWN OF READSBORO TAX YEAR023-2024

( 3RI	P	AYME	NT	DUE				
03,	/10	/202	24					
	OWNER NAME							
RICHARD	SON	DERE	K &	LORETTA				
	PA	RCE	ı	D				
T04X70	0.							
AMOUNT								
DUE								
AMOUNT				0.00				
PAID				0.00				
Bal								
Due								

<b>4</b> TH	P	AYN	Œ	ΙT	DUE		
05/10/2024							
C	WI)	IER	NZ	M	E		
RICHARDS	ON	DER	EK	&	LORETTA		
PARCEL ID							
T04X700.							
TRUOMA							
DUE							
TUUOMA					0.00		
PAID					0.00		
Bal							
Due							









004333

## TOWN OF READSBORO

### PO BOX 187

### READSBORO VT 05350 clerk@readsborovt.org (802) 423-5405

Turn over to the new owner if you have sold this property.

BILL DATE | TAX YEAR PARCEL ID T07X450. 07/18/2023 2023-2024

TAXES UNPAID AFTER THE DUE DATE ARE DELINQUENT. MAXIMUM INTEREST AS ALLOWED BY LAW WILL BE CHARGED IN ADDITION TO A COLLECTORS FEE OF 8%. YOUR COOPERATION IS GREATLY APPRECIATED.

Description: LAND & DWELLING Location: 1382 GOLD MINE RD

TAX BILL

RIDGEWAY ROMNEY RIDGEWAY DANIELLE 2726 ROUTE 100 WARDSBORO VT 05355

HOUSESITE TAX INFORMATION SPAN # 513-161-10203 SCL CODE: 161 TOTAL PARCEL ACRES 7.20 HOUSESITE VALUE 193,800 HOUSESITE EDUCATION TAX 2,565.33 HOUSESITE MUNICIPAL TAX 1,994.59 HOUSESITE TOTAL TAX 4,559.92

FOR INCOME TAX PURPOSES

ASSESSED VALUE			HOMESTEAD			
REAL		204,200		204,200		
TOTAL TAXABLE	VALUE	204,200		204,200		
GRAND LIST V	ALUES	2,042.00		2,042.00		
TAX RATE NAME	MUNICIPAL TAX TAX RATE 2	KES GRAND LIST =	TAXES	TAX RATE NAME	EDUCATION TAXES TAX RATE x GRAND LIST =	TAXES
Municipal Local Agreement	1.0189 0.0103	x2,042.00= x2,042.00=	2,080.57 21.03	See rever	2N 1.3237 x2,042.00=  se side for education calculation information.	2,703.00
				Payments 1 09/10/2023		2,703.00
				2 12/10/2023	TAX SUMMARY Municipal + Education	
	TOTAL MUNIC NICIPAL STATE MUNICIPAL NET	PAYMENT	2,101.60	3 03/10/2024 4 05/10/2024	TOTAL TAX 4 TOTAL STATE PAYMENT TOTAL NET TAX DUE	.,804.60

#### TOWN OF READSBORO **TAX YEAR** 023-2024

1ST	PAYMENT	DUE		
09/10/2023				
OWNER NAME				
RIDGEWAY	ROMNEY			
PARCEL ID				
T07X450.				
AMOUNT				
DUE				
THUOMA		0.00		
PAID				
Bal	•			
Due		,		

#### TOWN OF READSBORO **TAX YEAR** 023-2024

2NE	PAYMENT DUE			
12/10/2023				
OWNER NAME				
RIDGEWAY ROMNEY				
PARCEL ID				
T07X450.				
AMOUNT				
DUE				
AMOUNT	0.00			
PAID				
Bal				
Due				

#### TOWN OF READSBORO **TAX YEAR**023-2024

3RI	PAYMENT DUE			
03/10/2024				
OWNER NAME				
RIDGEWAY ROMNEY				
	PARCEL ID			
T07X450.				
AMOUNT				
DUE				
AMOUNT	0.00			
PAID	0.00			
Bal				
Due				

<b>4</b> TH	PAYMENT DUE		
05/10/2024			
OWNER NAME			
RIDGEWAY ROMNEY			
PARCEL ID			
T07X450.			
TRUOMA			
DUE			
AMOUNT	0.00		
PAID	0.00		
Bal			
Due			











## TOWN OF READSBORO

#### PO BOX 187

#### READSBORO VT 05350 clerk@readsborovt.org (802) 423-5405

Turn over to the new owner if you have sold this property.

 PARCEL ID
 BILL DATE
 TAX YEAR

 T04X370.
 07/18/2023
 2023-2024

TAXES UNPAID AFTER THE DUE DATE ARE DELINQUENT. MAXIMUM INTEREST AS ALLOWED BY LAW WILL BE CHARGED IN ADDITION TO A COLLECTORS FEE OF 8%. YOUR COOPERATION IS GREATLY APPRECIATED.

Description: LAND & DWELLING Location: 1932 HOWE POND RD

TAX BILL

RIGHI WAYNE J 1932 HOWE POND ROAD READSBORO VT 05350 HOUSESITE TAX INFORMATION
SPAN # 513-161-10639 SCL CODE: 161
TOTAL PARCEL ACRES 39.20
HOUSESITE VALUE 121,800
HOUSESITE EDUCATION TAX 1,612.27
HOUSESITE MUNICIPAL TAX 1,253.57
HOUSESITE TOTAL TAX 2,865.84

FOR INCOME TAX PURPOSES

ASSESSED VALUE				HOMESTEA	AD.	
REAL		193,400		193,400		
TOTAL TAXABLE	VALUE	193,400		193,400		
GRAND LIST V	ALUES	1,934.00		1,934.00		
TAX RATE NAME	MUNICIPAL TAX TAX RATE >	KES : GRAND LIST =	TAXES	TAX RATE NAME	EDUCATION TAXES  TAX RATE x GRAND LIST =	TAXES
Municipal Local Agreement	1.0189 0.0103	x1,934.00= x1,934.00=	1,970.52 19.92			,560.04
					TOTAL EDUCATION TAX  EDUCATION STATE PAYMENT  EDUCATION NET TAX DUE	560.04
				2 12/10/2023	TAX SUMMARY Municipal + Education	
	TOTAL MUNIC INICIPAL STATE MUNICIPAL NET	PAYMENT	1,990.44	3 03/10/2024 4 05/10/2024	TOTAL TAX 4,!  TOTAL STATE PAYMENT  TOTAL NET TAX DUE	550.48

#### DETACH THE STUBS BELOW AND RETURN WITH YOUR PAYMENT

# TOWN OF READSBORO TAX YEAR 023-2024

181	PAYMENT DUE			
09/	10/2023			
	OWNER NAME			
RIGHI 1	WAYNE J			
	PARCEL ID			
T04X370.				
AMOUN'	r			
DUE				
TUOMA	0.00			
PAID	0.00			
Bal				
Due				

# TOWN OF READSBORO TAX YEAR 023-2024

				20	
2NI	PAY	ME	NT	DUE	
12/	12/10/2023				
	OWNE	R	NAM	Œ	
RIGHI	WAYNE	;	J		
	PARC	ΈI	LI	D	
T04X370	T04X370.				
AMOUNT					
DUE					
TRUOMA				0.	00
PAID				٥.	
Bal				•	
Due					

# TOWN OF READSBORO TAX YEAR023-2024

3RI	PAYMENT DUE
03.	/10/2024
	OWNER NAME
RIGHI	WAYNE J
	PARCEL ID
T04X37	0.
AMOUNT	
DUE	
AMOUNT	0.00
PAID	0.00
Bal	
Due	

<b>4</b> TH	PAY	ME	T	DUE `	
05	05/10/2024				
C	WNE	NZ	ΔMI	2	
RIGHI W	AYNE	J			
	PARC	EL	II	)	
T04X370	,				
AMOUNT					
DUE					
THUOMA	AMOUNT		0.00		
PAID				0.00	
Bal					
Due					









3004213

## TOWN OF READSBORO

#### PO BOX 187

#### READSBORO VT 05350 clerk@readsborovt.org (802) 423-5405

Turn over to the new owner if you have sold this property.

PARCEL ID BILL DATE TAX YEAR T11X650. 07/18/2023 2023-2024

TAXES UNPAID AFTER THE DUE DATE ARE DELINQUENT. MAXIMUM INTEREST AS ALLOWED BY LAW WILL BE CHARGED IN ADDITION TO A COLLECTORS FEE OF 8%. YOUR COOPERATION IS GREATLY APPRECIATED.

Description: LAND & DWELLING Location: 1806 BOSLEY HILL RD

TAX BILL

RITCHER SAMANTHA C. 1806 BOSLEY HILL RD READSBORO VT 05350

HOUSESITE TAX INFORMATION SPAN # 513-161-10248 SCL CODE: 161 TOTAL PARCEL ACRES 10.10 HOUSESITE VALUE 142,200 HOUSESITE EDUCATION TAX 1,882.30 HOUSESITE MUNICIPAL TAX 1,463.52 HOUSESITE TOTAL TAX 3,345.82

FOR INCOME TAX PURPOSES

ASSESSED VALUE				HOMESTEA	D		
REAL		156,300		156,300			
TOTAL TAXABLE	VALUE	156,300		156,300			
GRAND LIST	VALUES	1,563.00		1,563.00			
TAX RATE NAME	MUNICIPAL TA TAX RATE	XES x GRAND LIST =	TAXES	TAX RATE NAME	EDUC TAX R	ATION TAXES ATE x GRAND LIST =	TAXES
Municipal Local Agreement	1.0189	x1,563.00= x1,563.00=	1,592.52 16.10	HOMESTEAD EDUCATIO	DN 1.	3237 x1,563.00=	2,068.94
					se side for ed alculation inf		
				Payments		EDUCATION TAX	2,068.94
				1 09/10/2023		STATE PAYMENT ON NET TAX DUE	
				2 12/10/2023	Mur	TAX SUMMARY nicipal + Educat	ion
			1,608.62	3 03/10/2024		TOTAL TAX	3,677.56
TOTAL MUNICIPAL TAX MUNICIPAL STATE PAYMENT		1,008.62		TOTAL STAT	E PAYMENT		
MUNICIPAL NET TAX DUE			4 05/10/2024	TOTAL NE	T TAX DUE		
	DEG	ACH THE CHIEC	DELON AND	PETTION WITH VO	ID DAVMENT		

#### TOWN OF READSBORO **TAX YEAR** 023-2024

_					
1ST PAYMENT DUE					
09/	09/10/2023				
(	OWNER NAME				
RITCHER	RITCHER SAMANTHA C.				
	PARCEL ID				
T11X650.					
AMOUNT					
DUE					
TUUOMA	0.00				
PAID	0.00				
Bal					
Due	l ,				

#### TOWN OF READSBORO **TAX YEAR** 023-2024

PAYMENT DUE					
12/10/2023					
OWNER NAME					
R SAMANTHA C.					
PARCEL ID					
T11X650.					
_					
0.00					
0.00					

#### TOWN OF READSBORO **TAX YEAR**023-2024

3RI	PAYMENT DUE				
03,	03/10/2024				
	OWNER NAME				
RITCHER	SAMANTHA C.				
	PARCEL ID				
T11X65	0.				
AMOUNT					
DUE					
AMOUNT	0.00				
PAID	0.00				
Bal					
Due					
Due					

<b>4</b> TH	PAYMENT DUE				
05,	05/10/2024				
C	WNER NAME				
RITCHER	SAMANTHA C.				
	PARCEL ID				
T11X650.	•				
AMOUNT					
DUE					
AMOUNT	0.00				
PAID	0.00				
Bal					
Due	<i></i>				









## TOWN OF READSBORO

### PO BOX 187

### READSBORO VT 05350 clerk@readsborovt.org (802) 423-5405

Turn over to the new owner if you have sold this property.

BILL DATE	TAX YEAR
07/18/2023	2023-2024
	<b>BILL DATE</b> 07/18/2023

TAXES UNPAID AFTER THE DUE DATE ARE DELINQUENT. MAXIMUM INTEREST AS ALLOWED BY LAW WILL BE CHARGED IN ADDITION TO A COLLECTORS FEE OF 8%. YOUR COOPERATION IS GREATLY APPRECIATED.

Description: LAND

Location: ALPENDORF AVE

TAX BILL

ROBIDOUX KENNETH 174 MAPLE ST

WETHERSFIELD CT 06109-3721

 SPAN # 513-161-10648
 SCL CODE: 161

 TOTAL PARCEL ACRES
 1.20

FOR INCOME TAX PURPOSES

ASSESSED VA	ALUE	NONHOMESTEAD
REAL	12,400	12,400
TOTAL TAXABLE VALUE	12,400	12,400
GRAND LIST VALUES	124.00	124.00
APPRICATE IN	31787	MAYOR MEDICAL

	MUNICIPAL T	AXES						El	UCATIO	N TAXE	S	
TAX RATE NAME	TAX RATE	x GRAND	LIST =	TAXES	TAX	RATE	NAME	TAX	RATE	x GRA	AND LIST =	TAXES
Municipal	1.0189	x1	24.00=	126.31								
Local Agreement	0.0103	x1	24.00=	1.28	NONHO	MESTE	AD EDU	CATION	1.4391		x124.00 =	178.45
						-		erse side for calculation				
						Payme	nts	TOTA	L EDUC	CATION	TAX	178.45
					1	09/	10/202	3 EDUCATIO	N STA	CE PA	MENT	
								EDUCAT	ION NE	CAT TA	K DUE	
					2	12/	10/202	3	11	AX SU	JMMARY	
								M	unici	pal +	- Education	
	TOTAL MUNI	CTDAT M	13 V	127.59	3	03/	10/202	4	TOTA	L TAX	(	306.04
M	UNICIPAL STA			127.55	1			TOTAL ST	ATE PA	AYMENT	ŗ	
M	MUNICIPAL NE				4	05/	10/202	4 TOTAL	NET T	אוזם א	2	
	MONICIPAL NE	I IAA D	OE.					TOTAL	., 11	2. DOI	•	

#### DETACH THE STUBS BELOW AND RETURN WITH YOUR PAYMENT

# TOWN OF READSBORO TAX YEAR 023-2024

		$\overline{}$	
1ST	PAYMENT	DUE	
09/1	0/2023		
OWNER NAME			
ROBIDOUX	KENNETH		
PARCEL ID			
ALPS010.073			
AMOUNT			
DUE			
TRUOMA		0.00	
PAID		0.00	
Bal			
Due		,	

# TOWN OF READSBORO TAX YEAR 023-2024

2NE	PAYMENT	DUE
12/10/2023		
	OWNER NAM	E
ROBIDOUX KENNETH		
	PARCEL II	)
ALPS010.073		
AMOUNT		
DUE		
AMOUNT		0.00
PAID		0.00
Bal		
Due		

# TOWN OF READSBORO TAX YEAR023-2024

3RI	PAYMENT DUE		
03,	/10/2024		
	OWNER NAME		
ROBIDOU	X KENNETH		
	PARCEL ID		
ALPS01	ALPS010.073		
AMOUNT			
DUE			
AMOUNT	0.00		
PAID	0.00		
Bal			
Due			

<b>4</b> TH	PAYMENT	DUE
05/10/2024		
C	WNER NAM	E
ROBIDOUX	KENNETH	
	PARCEL I	D
ALPS010.	.073	
TRUOMA		
DUE		
AMOUNT		0.00
PAID		0.00
Bal		
Due		









123000634

## TOWN OF READSBORO

### PO BOX 187

### READSBORO VT 05350 clerk@readsborovt.org (802) 423-5405

Turn over to the new owner if you have sold this property.

13.30

PARCEL ID	BILL DATE	TAX YEAR
T32X325.	07/18/2023	2023-2024

TAXES UNPAID AFTER THE DUE DATE ARE DELINQUENT. MAXIMUM INTEREST AS ALLOWED BY LAW WILL BE CHARGED IN ADDITION TO A COLLECTORS FEE OF 8%. YOUR COOPERATION IS GREATLY APPRECIATED.

Description: LAND & MHO Location: DAUBNEY DR

TAX BILL

SPAN # 513-161-10649 SCL CODE: 161 TOTAL PARCEL ACRES

ROBINSON TIMOTHY NAPOLEON ROBINSON MIRIAM

80 WEST ST

WENDELL MA 01379

FOR INCOME TAX PURPOSES

ASSESSED VA	LUE	NONHOMESTEAD
REAL	23,400	23,400
TOTAL TAXABLE VALUE	23,400	22.400
TOTAL TAXABLE VALUE	23,400	23,400
GRAND LIST VALUES	234.00	234.00
MUNICIPAL T	AXES	EDUCATION TAXES

( GRAND LIST V	ALUES	254.00			254.00	
	MUNICIPAL T	AXES			EDUCATION TAXES	$\overline{}$
TAX RATE NAME	TAX RATE	x GRAND LIST =	TAXES	TAX RATE NAME	TAX RATE x GRAND LIST =	TAXES
Municipal	1.0189	x234.00=	238.40			
Local Agreement	0.0103	x234.00 =	2.41	NONHOMESTEAD EDUC	ATION 1.4391 x234.00=	336.75
					rse side for education calculation information.	
				Payments	TOTAL EDUCATION TAX	336.75
				1 09/10/2023	EDUCATION STATE PAYMENT	
					EDUCATION NET TAX DUE	
				2 12/10/2023	TAX SUMMARY	
					Municipal + Education	
			0.4.0.01	3 03/10/2024	TOTAL TAX	577.56
		ICIPAL TAX	240.81	-	TOTAL STATE PAYMENT	
_	NICIPAL STAT			4 05/10/2024		
M	UNICIPAL NE	ET TAX DUE			TOTAL NET TAX DUE	

#### DETACH THE STUBS BELOW AND RETURN WITH YOUR PAYMENT

#### TOWN OF READSBORO **TAX YEAR** 023-2024

1ST	PAYMENT DUE
09/1	10/2023
(	WNER NAME
ROBINSON	TIMOTHY NAPOLEON
]	PARCEL ID
T32X325.	
AMOUNT	
DUE	
TRUOMA	0.00
PAID	0.00
Bal	
Due	

#### TOWN OF READSBORO TAX YEAR 023-2024

2NE	PAYMENT DUE		
12/	12/10/2023		
	OWNER NAME		
ROBINSO	ON TIMOTHY NAPOLEON		
PARCEL ID			
T32X325.			
AMOUNT			
DUE			
TRUOMA	0.00		
PAID	0.00		
Bal			
Due	/		

#### TOWN OF READSBORO **TAX YEAR**023-2024

3RI	PAYME	NT DUE		
03,	/10/202	2.4		
	OWNER	NAME		
ROBINSO	N TIMOTH	Y NAPOLEON		
	PARCEI	L ID		
T32X32	T32X325.			
AMOUNT				
DUE				
AMOUNT		0.00		
PAID		0.00		
Bal				
Due				

<b>4</b> TH	PAYMENT DUE			
05,	05/10/2024			
C	WNER NAME			
ROBINSON	TIMOTHY NAPOLEON			
	PARCEL ID			
T32X325.				
AMOUNT				
DUE				
TUUOMA	0.00			
PAID	0.00			
Bal				
Due				











## TOWN OF READSBORO

### PO BOX 187

#### READSBORO VT 05350 clerk@readsborovt.org (802) 423-5405

Turn over to the new owner if you have sold this property.

PARCEL ID	BILL DATE	TAX YEAR
VWHT250.	07/18/2023	2023-2024

TAXES UNPAID AFTER THE DUE DATE ARE DELINQUENT. MAXIMUM INTEREST AS ALLOWED BY LAW WILL BE CHARGED IN ADDITION TO A COLLECTORS FEE OF 8%. YOUR COOPERATION IS GREATLY APPRECIATED.

Description: LAND

Location: 7748 VT ROUTE 100

TAX BILL

ROJ ROBERT A, ROJ TADEUSZ A. 56 SCHULTZ STREET NEW BRITAIN CT 06051 SPAN # 513-161-10095 SCL CODE: 161 TOTAL PARCEL ACRES 15.00

FOR INCOME TAX PURPOSES

		1111 1 0111 0020
ASSESSED VALUE		NONHOMESTEAD
REAL	17,600	17,600
TOTAL TAXABLE VALUE	17,600	17,600
GRAND LIST VALUES	176.00	176.00

VALUES	170.00			170.00	
MUNICIPAL T	AXES			EDUCATION TAXES	
TAX RATE	x GRAND LIST =	TAXES	TAX RATE NAME	TAX RATE x GRAND LIST =	TAXES
1.0189	x176.00=	179.31			
0.0103	x176.00=	1.81	NONHOMESTEAD EDUCA	TION 1.4391 x176.00=	253.28
			Payments	TOTAL EDUCATION TAX	253.28
			1 09/10/2023	EDUCATION STATE PAYMENT	
				EDUCATION NET TAX DUE	
			2 12/10/2023	TAX SUMMARY	
				Municipal + Education	
		101 10	3 03/10/2024	TOTAL TAX	434.40
		181.12		TOTAL STATE DAVMENT	
UNICIPAL STAT	TE PAYMENT		4 05/10/2024		
MUNICIPAL NE	ET TAX DUE			TOTAL NET TAX DUE	
	MUNICIPAL TAX RATE  1.0189 0.0103  TOTAL MUNICIPAL STAY	MUNICIPAL TAXES TAX RATE x GRAND LIST =  1.0189 x176.00=	MUNICIPAL TAXES	MUNICIPAL TAXES   TAX RATE   X GRAND LIST =   TAXES   TAX RATE   NAME	MUNICIPAL TAXES TAX RATE x GRAND LIST = TAXES  1.0189 x176.00= 179.31 0.0103 x176.00= 1.81  NONHOMESTEAD EDUCATION 1.4391 x176.00=  See reverse side for education tax rate calculation information.  Payments 1 09/10/2023 EDUCATION TAXES TAX RATE x GRAND LIST =  TAXES TAX RATE NAME TAX RATE x GRAND LIST =  1.0189 x176.00=  See reverse side for education tax rate calculation information.  Payments 1 09/10/2023 EDUCATION TAXES TAX RATE x GRAND LIST =  1.0189 x176.00=  See reverse side for education tax rate calculation information.  TOTAL EDUCATION TAXES TOTAL EDUCATION TAXES TOTAL EDUCATION TAXES TOTAL EDUCATION TAXES TOTAL STATE PAYMENT  TOTAL STATE PAYMENT  TOTAL STATE PAYMENT

#### DETACH THE STUBS BELOW AND RETURN WITH YOUR PAYMENT

#### TOWN OF READSBORO **TAX YEAR** 023-2024

1ST	PAYMENT DUE
09/	10/2023
(	OWNER NAME
ROJ ROBE	ERT A,
	PARCEL ID
VWHT250.	
INUOMA	
DUE	
TRUOMA	0.00
PAID	0.00
Bal	
Due	)

#### TOWN OF READSBORO **TAX YEAR** 023-2024

PAYMENT DUE
10/2023
OWNER NAME
BERT A,
PARCEL ID
).
0.00
0.00

#### TOWN OF READSBORO **TAX YEAR**023-2024

3RI	D PAYMENT DUE
03,	/10/2024
	OWNER NAME
ROJ ROB	BERT A,
	PARCEL ID
VWHT25	0.
AMOUNT	
DUE	
AMOUNT	0.00
PAID	0.00
Bal	
Due	

<b>4</b> TH	PAYMENT	DUE
05,	/10/2024	
0	WNER NAM	Æ
ROJ ROBE	RT A,	
	PARCEL 1	ID
VWHT250.	•	
THUUMA		
DUE		
TUUOMA		0.00
PAID		0.00
Bal		
Due		











## TOWN OF READSBORO

#### PO BOX 187

### READSBORO VT 05350 clerk@readsborovt.org (802) 423-5405

Turn over to the new owner if you have sold this property.

PARCEL ID	BILL DATE	TAX YEAR
T03X560.	07/18/2023	2023-2024

TAXES UNPAID AFTER THE DUE DATE ARE DELINQUENT. MAXIMUM INTEREST AS ALLOWED BY LAW WILL BE CHARGED IN ADDITION TO A COLLECTORS FEE OF 8%. YOUR COOPERATION IS GREATLY APPRECIATED.

Description: LAND Location: VT ROUTE 8

TAX BILL

SPAN # 513-161-10650 SCL CODE: 161 TOTAL PARCEL ACRES 102.63

ROMEO WILLIAM TRUSTEE-SWEETBROOK DONALD MICHAEL ANTHONY PATRICIA RHONDA 1561 COLD SPRING ROAD WILLIAMSTOWN MA 01267

FOR INCOME TAX PURPOSES

ASSESSED	VALUE	NONHOMESTEAD
REAL	131,700	131,700
TOTAL TAXABLE VALUE	131,700	131,700
GRAND LIST VALUES	1,317.00	1,317.00

	MUNICIPAL T	AVEC			_			77.1	UCATIO	NT MAVE		$\overline{}$
TAX RATE NAME	TAX RATE	x GRAND	T T C M _	TAXES	mav	RATE	MANE		RATE		ND LIST	= TAXES
TAX RATE NAME	TAX KATE	x GRAND	T121 =	TAKES	TAX	KAIL	NAME	TAZ	KAIL	X GRAI	ND LIST	- TANES
Municipal	1.0189	x1,3	17.00=	1,341.86								
Local Agreement	0.0103	x1,3	17.00=	13.57	NONH	OMESTE	AD EDU	JCATION	1.4391	x.	1,317.00=	1,895.29
						S	ee rev	erse side for	educati	on		
						ta	x rate	calculation	informat	ion.		
						Payme	nts	TOTA	L EDUC	CATION	TAX	1,895.29
					1	09/	10/202	EDUCATIO	N STAT	re pay	MENT	
								EDUCAT	ION NE	ET TAX	DUE	
					2	12/	10/202	23	7	AX SII	MMARY	
								_				-
					2	02/	10/202		unter	рат т	Educa	LION
	TOTAL MUNI	СТРАТ. Т	ΔΥ	1,355.43	5	03/	10/202	.4	TOTA	L TAX		3,250.72
MT	IOIAL MONI UNICIPAL STAT			1,000.10	1			TOTAL ST	ATE PA	AYMENT		
M					4	05/	10/202					
	MUNICIPAL NE	TAX D	UE					TOTAL	NET TA	AX DUE		

#### DETACH THE STUBS BELOW AND RETURN WITH YOUR PAYMENT

#### TOWN OF READSBORO **TAX YEAR** 023-2024

1ST	PAYMENT	DUE
09/2	10/2023	
(	OWNER NAM	Æ
ROMEO WI	LLIAM	
	PARCEL I	D
r03x560.		
AMOUNT		
DUE		
MOUNT		0.00
PAID		0.00
Bal		
Due		

## TOWN OF READSBORO

TAX YEAR 023-2024

2NE	PAYMENT DUE		
12/	10/2023		
	OWNER NAME		
ROMEO V	VILLIAM		
	PARCEL ID		
T03X560.			
AMOUNT			
DUE			
AMOUNT	0.00		
PAID			
Bal			
Due			

#### TOWN OF READSBORO TAX YEAR023-2024

3RD PAYMENT DUE 03/10/2024 OWNER NAME ROMEO WILLIAM PARCEL ID T03X560. AMOUNT DUE AMOUNT 0.00 PAID Bal Due

<b>4</b> TH	PAYMEN	T DUE `						
05,	/10/2024	Į.						
C	WNER NA	ME						
ROMEO WI	LLIAM							
	PARCEL ID							
T03X560.	T03X560.							
AMOUNT								
DUE								
AMOUNT		0.00						
PAID		0.00						
Bal	·							
Due								











# TOWN OF READSBORO

#### PO BOX 187

### READSBORO VT 05350 clerk@readsborovt.org (802) 423-5405

Turn over to the new owner if you have sold this property.

PARCEL ID BILL DATE TAX YEAR ALPS080.016 07/18/2023 2023-2024

TAXES UNPAID AFTER THE DUE DATE ARE DELINQUENT. MAXIMUM INTEREST AS ALLOWED BY LAW WILL BE CHARGED IN ADDITION TO A COLLECTORS FEE OF 8%. YOUR COOPERATION IS GREATLY APPRECIATED.

Description: LAND & DWELLING

TAX BILL

Location: 378 HEARTWELLVILLE VIEW DR

RONDEAU DAVID T 378 HEARTWELLVILLE VIEW RD READSBORO VT 05350

HOUSESITE TAX INFORMATION SPAN # 513-161-10651 SCL CODE: 161 TOTAL PARCEL ACRES 4.65 HOUSESITE VALUE 154,200 HOUSESITE EDUCATION TAX 2,041.15 HOUSESITE MUNICIPAL TAX 1,587.03 HOUSESITE TOTAL TAX 3,628.18

FOR INCOME TAX PURPOSES

ASSESSED VALUE				HOMESTE	AD.	
REAL		158,800		158,800		
TOTAL TAXABLE	. VALUE	158,800		158,800		
GRAND LIST	VALUES	1,588.00		1,588.00		
TAX RATE NAME	MUNICIPAL TAX	XES k GRAND LIST =	TAXES	TAX RATE NAME	EDUCATION TAXES TAX RATE * GRAND LIST =	TAXES
Municipal Local Agreement	1.0189 0.0103	x1,588.00= x1,588.00=		HOMESTEAD EDUCATION		2,102.04
				Payments	TOTAL EDUCATION TAX 2	,102.04
				1 09/10/2023	EDUCATION STATE PAYMENT EDUCATION NET TAX DUE	
				2 12/10/2023	TAX SUMMARY Municipal + Education	
M	TOTAL MUNICIPAL STATE	E PAYMENT	1,634.36	3 03/10/2024 4 05/10/2024	_	736.40

TOWN OF READSBORO **TAX YEAR** 023-2024

1ST	PAYMENT	DUE				
09/1	10/2023					
(	OWNER NAM	Æ				
RONDEAU	DAVID T					
:	PARCEL II	)				
ALPS080.016						
AMOUNT						
DUE						
TUNOMA		0.00				
PAID						
Bal						
Due						

TOWN OF READSBORO

**TAX YEAR** 023-2024

2ND	PAYME	NT	DUE					
12/	12/10/2023							
	OWNER	NAM.	E					
RONDEAU	J DAVID	T						
	PARCEI	L II	)					
ALPS080	0.016							
AMOUNT								
DUE								
TRUOMA			0.00					
PAID			0.00					
Bal								
Due								

TOWN OF READSBORO **TAX YEAR**023-2024

3RI	PAYMENT DUE						
03.	03/10/2024						
	OWNER NAME						
RONDEAU	DAVID T						
	PARCEL ID						
ALPS08	ALPS080.016						
AMOUNT							
DUE							
AMOUNT	0.00						
PAID	0.00						
Bal							
Due							

4TH	PAYN	ÆNT.	DUE				
05	/10/2	024					
OWNER NAME							
RONDEAU	DAVID	Т					
	PARCE	EL II	)				
ALPS080	.016						
AMOUNT							
DUE							
AMOUNT			0.00				
PAID			0.00				
Bal							
Due				ر			











## TOWN OF READSBORO

### PO BOX 187

### READSBORO VT 05350 clerk@readsborovt.org (802) 423-5405

Turn over to the new owner if you have sold this property.

PARCEL ID	BILL DATE	TAX YEAR
ALPS080.032	07/18/2023	2023-2024

ADAMS MA 01220

TAXES UNPAID AFTER THE DUE DATE ARE DELINQUENT. MAXIMUM INTEREST AS ALLOWED BY LAW WILL BE CHARGED IN ADDITION TO A COLLECTORS FEE OF 8%. YOUR COOPERATION IS GREATLY APPRECIATED.

Description: LAND

Location: HEARTWELLVILLE VIEW DR

TAX BILL

RONDEAU REGINALD DUNLEAVY MCLEAR STEPHEN 8 BROWN ST

SCL CODE: 161 SPAN # 513-161-10532 TOTAL PARCEL ACRES 1.20

FOR INCOME TAX PURPOSES

	1010	111COIII 11111 1 OIG OODD
ASSESSED VALUE		NONHOMESTEAD
REAL	12,400	12,400
TOTAL TAXABLE VALUE	12,400	12,400
GRAND LIST VALUES	124.00	124.00

	MUNICIPAL T	AXES						E	DUCATIO	N TAXE	S	$\overline{}$
TAX RATE NAME	TAX RATE	x GRAND	LIST =	TAXES	TAX	RATE	NAME	TAX	K RATE	x GRA	ND LIST =	TAXES
Municipal Local Agreement	1.0189 0.0103		24.00= 24.00=	126.31 1.28	NONH	OMESTE	AD EDU	JCATION	1.4391		x124.00=	178.45
								erse side for calculation				
						Payme	nts	TOTA	L EDUC	ATION	TAX	178.45
					1	09/	10/202	3 EDUCATIO	ON STAT	E PAY	MENT	
								EDUCAT	CION NE	TAX	DUE	
					2	12/	10/202	3	77	AX SU	MMARY	
								M	funici	pal +	Education	า
				107.50	3	03/	10/202	4	TOTA	L TAX		306.04
	TOTAL MUNI			127.59				TOTAL ST	ГАТЕ РА	YMENT	,	
MU	UNICIPAL STAT				4	05/	10/202	4				
	MUNICIPAL NE	ET TAX D	UE					TOTAL	NET TA	X DUE	i	_

#### DETACH THE STUBS BELOW AND RETURN WITH YOUR PAYMENT

#### TOWN OF READSBORO **TAX YEAR** 023-2024

		$\overline{}$			
1ST	PAYMENT	DUE			
09/	10/2023				
(	OWNER NAM	Œ			
RONDEAU	REGINALD				
PARCEL ID					
ALPS080.032					
AMOUNT					
DUE					
TUNOMA		0.00			
PAID		0.00			
Bal					
Due					

#### TOWN OF READSBORO TAX YEAR 023-2024

PAYMENT DUE							
12/10/2023							
OWNER NAME							
J REGINALD							
PARCEL ID							
ALPS080.032							
0.00							
0.00							

#### TOWN OF READSBORO **TAX YEAR**023-2024

, I MIMBIN.	r due
/10/2024	
OWNER N	AME
REGINALD	
PARCEL	ID
0.032	
	0.00
	0.00
	OWNER NA REGINALD PARCEL

<b>4</b> TH	PAYMENT	DUE
05,	/10/2024	
C	WNER NAM	E
RONDEAU	REGINALD	
	PARCEL II	)
ALPS080.	.032	
AMOUNT		
DUE		
AMOUNT		0.00
PAID		0.00
Bal		•
Due		









# TOWN OF READSBORO

### PO BOX 187

#### READSBORO VT 05350 clerk@readsborovt.org (802) 423-5405

Turn over to the new owner if you have sold this property.

PARCEL ID	BILL DATE	TAX YEAR
ALPS080.034	07/18/2023	2023-2024

TAXES UNPAID AFTER THE DUE DATE ARE DELINQUENT. MAXIMUM INTEREST AS ALLOWED BY LAW WILL BE CHARGED IN ADDITION TO A COLLECTORS FEE OF 8%. YOUR COOPERATION IS GREATLY APPRECIATED.

Description: LAND

Location: HEARTWELLVILLE VIEW DR

TAX BILL

RONDEAU REGINALD
DUNLEAVY MCLEAR STEPHEN

8 BROWN ST ADAMS MA 01220 

 SPAN # 513-161-10114
 SCL CODE: 161

 TOTAL PARCEL ACRES
 2.40

FOR INCOME TAX PURPOSES

	TON TWOODE THE TONGODED
ASSESSED VALUE	NONHOMESTEAD
REAL 14,40	14,400
TOTAL TAXABLE VALUE 14,40	14,400
GRAND LIST VALUES 144.0	144.00

	MUNICIPAL T.	AXES							EDU	CATIO	1 TAXE	S	
TAX RATE NAME	TAX RATE	x GRAND	LIST =	TAXES	TAX	RATE	NAME		TAX	RATE	x GRA	ND LIST =	TAXES
Municipal Local Agreement	1.0189 0.0103		44.00= 44.00=	146.69 1.48		OMESTE	AD EDU	JCATION	1	1.4391		x144.00=	207.23
						_		erse side calculat					
						Payme	ents	T	COTAL	EDUC	ATION	TAX	207.23
					1	09/	10/202	3 EDUCA	ATION	STAT	E PAY	MENT	
								EDU	JCATI	ON NE	T TAX	DUE	
					2	12/	10/202	3		ı ı,	XX SU	MMARY	
									Mu	nicij	pal +	Education	
				148.17	3	03/	10/202	4		TOTA	L TAX		355.40
	TOTAL MUNI			140.17				— TOTAI	. STA	TE PA	YMENT	•	
M	UNICIPAL STA				4	05/	10/202	4					
	MUNICIPAL NE	ET TAX D	UE					TOT	LAL N	ET TA	X DUE	i	

#### DETACH THE STUBS BELOW AND RETURN WITH YOUR PAYMENT

# TOWN OF READSBORO TAX YEAR 023-2024

1ST	PAYMENT	DUE
09/1	10/2023	
(	OWNER NAM	Œ
RONDEAU	REGINALD	
	PARCEL II	D
ALPS080.	034	
AMOUNT		
DUE		
TUNOMA		0.00
PAID		0.00
Bal		
Due		

# TOWN OF READSBORO

**TAX YEAR** 023-2024

_		$\overline{}$				
2NE	PAYMENT	DUE				
12/10/2023						
OWNER NAME						
RONDEAU REGINALD						
	PARCEL I	D				
ALPS080	0.034					
AMOUNT						
DUE						
TRUOMA		0.00				
PAID		0.00				
Bal						
Due						

# TOWN OF READSBORO TAX YEAR023-2024

O3/10/2024

OWNER NAME

RONDEAU REGINALD

PARCEL ID

ALPS080.034

AMOUNT
DUE

AMOUNT
PAID

Bal
Due

4TH	I PAYMEN	T DUE
05	/10/2024	Į.
C	OWNER NA	ME
RONDEAU	REGINALD	
	PARCEL	ID
ALPS080	.034	
AMOUNT		
DUE		
AMOUNT		0.00
PAID		0.00
Bal		
Due		











TAX BILL

## TOWN OF READSBORO

### PO BOX 187

#### READSBORO VT 05350 clerk@readsborovt.org (802) 423-5405

Turn over to the new owner if you have sold this property.

PARCEL ID	BILL DATE	TAX YEAR
ALPS080.038	07/18/2023	2023-2024

TAXES UNPAID AFTER THE DUE DATE ARE DELINQUENT. MAXIMUM INTEREST AS ALLOWED BY LAW WILL BE CHARGED IN ADDITION TO A COLLECTORS FEE OF 8%. YOUR COOPERATION IS GREATLY APPRECIATED.

Description: LAND

Location: 928 HEARTWELLVILLE VIEW DR

RONDEAU REGINALD
DUNLEAVY MCLEAR STEPHEN
8 BROWN ST
ADAMS MA 01220

 SPAN # 513-161-10534
 SCL CODE: 161

 TOTAL PARCEL ACRES
 2.30

FOR INCOME TAX PURPOSES

		TON THEOMETHAN TONGODED
ASSESSED VALUE	UE	NONHOMESTEAD
REAL	14,300	14,300
TOTAL TAXABLE VALUE	14,300	14,300
GRAND LIST VALUES	143.00	143.00

	MUNICIPAL T	AXES						Ei	UCATIO	N TAXE	S	
TAX RATE NAME	TAX RATE	x GRAND	LIST =	TAXES	TAX	RATE	NAME	TAX	RATE	x GRA	AND LIST =	TAXES
Municipal	1.0189	x1	43.00=	145.70								
Local Agreement	0.0103	x1	43.00=	1.47	NONHO	OMESTE	AD EDU	CATION	1.4391		x143.00=	205.79
								erse side for calculation :				
						Payme	nts	TOTA	L EDUC	CATION	I TAX	205.79
					1	09/	10/202	3 EDUCATIO	N STAT	re Pay	MENT .	
								EDUCAT	ION NE	KAT TA	C DUE	
					2	12/	10/202	3	11	AX SU	JMMARY	
								N	unici	pal +	- Education	
	TOTAL MUNI	CTDAT T	יאי	147.17	3	03/	10/202	4	TOTA	L TAX	•	352.96
м	UNICIPAL STAT			117.17	4	/		TOTAL ST	ATE PA	AYMENT	ŗ	
M	MUNICIPAL NE				4	05/	10/202	4 TOTAL	NET TZ	אוזם א	7	
	MONICIPAL NE	I IAA D	OE					TOTAL	.,	L. DUE	•	

#### DETACH THE STUBS BELOW AND RETURN WITH YOUR PAYMENT

# TOWN OF READSBORO TAX YEAR 023-2024

15T	PAYMENT	DUE
09/2	10/2023	
(	OWNER NAM	Œ
RONDEAU	REGINALD	
	PARCEL II	)
ALPS080.	038	
AMOUNT		
DUE		
TUNOMA		0.00
PAID		0.00
Bal		
Due		,

# TOWN OF READSBORO TAX YEAR 023-2024

2ND	PAYMENT DUE				
12/10/2023					
OWNER NAME					
RONDEAU REGINALD					
	PARCEL ID				
ALPS080	0.038				
AMOUNT					
DUE					
AMOUNT	0.00				
PAID					
Bal					
Due					

# TOWN OF READSBORO TAX YEAR023-2024

PAYMEN'	r due `
/10/2024	
OWNER N	AME
REGINALD	
PARCEL	ID
0.038	
	0.00
	0.00
	/10/2024  OWNER NA REGINALD  PARCEL

4TH	I PAYMEN	T D	UE	`
05	/10/2024	1		
C	OWNER NA	ME		
RONDEAU	REGINALD			
	PARCEL	ID		
ALPS080	.038			
AMOUNT				
DUE				
AMOUNT			0.00	
PAID			0.00	
Bal				
Due			_	ر









## TOWN OF READSBORO

### PO BOX 187

### READSBORO VT 05350 clerk@readsborovt.org (802) 423-5405

Turn over to the new owner if you have sold this property.

 PARCEL ID
 BILL DATE
 TAX YEAR

 ALPS080.064
 07/18/2023
 2023-2024

TAXES UNPAID AFTER THE DUE DATE ARE DELINQUENT. MAXIMUM INTEREST AS ALLOWED BY LAW WILL BE CHARGED IN ADDITION TO A COLLECTORS FEE OF 8%. YOUR COOPERATION IS GREATLY APPRECIATED.

Description: LAND

Location: HEARTWELLVILLE VIEW DR

RONDEAU REGINALD 926 MOHAWK TRAIL

APT #2

TAX BILL

NORTH ADAMS MA 01247

 SPAN # 513-161-10757
 SCL CODE: 161

 TOTAL PARCEL ACRES
 5.30

FOR INCOME TAX PURPOSES

ASSESSED VA	LUE	NONHOMESTEAD
REAL	52,200	52,200
TOTAL TAXABLE VALUE	52,200	52,200
GRAND LIST VALUES	522.00	522.00

	MUNICIPAL T	AXES							EDU	CATION	1 TAXE	S		
TAX RATE NAME	TAX RATE	x GRAND	LIST =	TAXES	TAX	RATE	NAME	-	TAX I	RATE	x GRA	ND LIS	T =	TAXES
Municipal	1.0189	x52	22.00=	531.85										
Local Agreement	0.0103	x52	22.00=	5.38	NONH	OMESTE.	AD EDUC	ATION	1	.4391		x522.0	0=	751.21
								rse side : calculati						
						Payme	nts	_ TO	JATC	EDUC.	ATION	TAX		751.21
					1	09/	10/2023	EDUCA:						
								EDUC	CATI	ON NE	T TAX	DUE		
					2	12/	10/2023			14	XX SU	MMARY	4	
									Mu	nicip	pal +	Educ	ation	ì
	TOTAL MUN	CTDAT TO	N V	537.23	3	03/	10/2024			TOTA	L TAX			1,288.44
M	UNICIPAL STA			237,120	4	05/	10/2024	TOTAL	STA!	TE PA	YMENT	!		
	MUNICIPAL NE				-	037.	10/2024	TOTA	AL N	ET TA	X DUE	1		

#### DETACH THE STUBS BELOW AND RETURN WITH YOUR PAYMENT

# TOWN OF READSBORO TAX YEAR 023-2024

_		$\overline{}$
1ST	PAYMENT	DUE
09/	10/2023	
(	OWNER NAM	Œ
RONDEAU	REGINALD	
	PARCEL I	)
ALPS080.	064	
INUOMA		
DUE		
TUUOMA		0.00
PAID		0.00
Bal		
Due		,

# TOWN OF READSBORO TAX YEAR 023-2024

2NE	PAYMENT DUE
12/	10/2023
	OWNER NAME
RONDEAU	J REGINALD
	PARCEL ID
ALPS080	0.064
AMOUNT	
DUE	
AMOUNT	0.00
PAID	
Bal	
Due	)

# TOWN OF READSBORO TAX YEAR023-2024

PAYMENT DUE
/10/2024
OWNER NAME
REGINALD
PARCEL ID
0.064
0.00
0.00

<b>4</b> TH	PAYMENT	DUE
05	/10/2024	
C	WNER NAM	2
RONDEAU	REGINALD	
	PARCEL II	)
ALPS080	.064	
AMOUNT		
DUE		
AMOUNT		0.00
PAID		0.00
Bal		•
Due		









## TOWN OF READSBORO

### PO BOX 187

### READSBORO VT 05350 clerk@readsborovt.org (802) 423-5405

Turn over to the new owner if you have sold this property.

PARCEL ID	BILL DATE	TAX YEAR
T01X738.	07/18/2023	2023-2024

TAXES UNPAID AFTER THE DUE DATE ARE DELINQUENT. MAXIMUM INTEREST AS ALLOWED BY LAW WILL BE CHARGED IN ADDITION TO A COLLECTORS FEE OF 8%. YOUR COOPERATION IS GREATLY APPRECIATED.

Description: LAND & DWELLING

TAX BILL

Location: 59 GB DRIVE

RONDEAU RICHARD
RONDEAU REBECKA
59 GB DRIVE
READSBORO VT 05350

HOUSESITE TAX INFORMATION

 SPAN # 513-161-10291
 SCL CODE: 161

 TOTAL PARCEL ACRES
 1.58

HOUSESITE VALUE 149,300
HOUSESITE EDUCATION TAX 1,976.28
HOUSESITE MUNICIPAL TAX 1,536.60

HOUSESITE TOTAL TAX 3,512.88

			FOR INCOME TAX PURPOSES	
ASSESSED	VALUE	HOMESTEAD		
REAL	149,300	149,300		
TOTAL TAXABLE VALUE	149,300	149,300		
GRAND LIST VALUES	1,493.00	1,493.00		
MUNICIPAL	TAXES		EDUCATION TAXES	
דע אַ אַ אַ אַ אַ אַ אַ אַ אַ אַ אַ אַ אַ	E V CRAND LIST =	ТАХЕС ТАХ ВАТЕ МАМЕ	TAY BATE V CRAND LIGT =	TAYES

MUNICIPAL TAXES								EDI	JCATION	TAXES		
TAX RATE NAME	TAX RATE	x GRAND	LIST =	TAXES	TAX	RATE	NAME		RATE		D LIST =	TAXES
Municipal Local Agreement	1.0189 0.0103		93.00= 93.00=	1,521.22 15.38		STEAD	EDUCAT	TION	1.3237	x1	,493.00=	1,976.28
								verse side for e e calculation in				
						Payme	ents	TOTAL	EDUC	ATION	TAX	1,976.28
					1	09/	10/202	EDUCATION EDUCATI				
					2	12/	10/202	23	11/2	X SUN	<b>IMA</b> RY	
								Mu	nicip	al +	Educati	.on
	MOMBIT MINIT	CIDAL III	3.17	1,536.60	3	03/	10/202	2.4	TOTA	TAX		3,512.88
	TOTAL MUNI UNICIPAL STAT			1,556.60	4			TOTAL STA	TE PA	YMENT		
	MUNICIPAL NE				4	05/	10/202	TOTAL N	ET TA	X DUE		

#### DETACH THE STUBS BELOW AND RETURN WITH YOUR PAYMENT

# TOWN OF READSBORO TAX YEAR 023-2024

1ST	PAYMENT	DUE
09/1	10/2023	
(	OWNER NAM	Œ
RONDEAU	RICHARD	
:	PARCEL II	D
T01X738.		
AMOUNT		
DUE		
TUNOMA		0.00
PAID		0.00
Bal		
Due		

# TOWN OF READSBORO TAX YEAR 023-2024

2ND PAYMENT DUE

12/10/2023

OWNER NAME

RONDEAU RICHARD

PARCEL ID

T01X738.

AMOUNT
DUE

AMOUNT
PAID

Bal
Due

# TOWN OF READSBORO TAX YEAR023-2024

3RD PAYMENT DUE

03/10/2024

OWNER NAME

RONDEAU RICHARD

PARCEL ID

T01X738.

AMOUNT
DUE

AMOUNT
PAID

Bal
Due

<b>4</b> TH	PAYMENT	DUE `
05	/10/2024	
C	WNER NAM	Œ
RONDEAU	RICHARD	
	PARCEL I	:D
T01X738	3	
TRUOMA		
DUE		
THUUMA		0.00
PAID		0.00
Bal		
Due		









## TOWN OF READSBORO

### PO BOX 187

### READSBORO VT 05350 clerk@readsborovt.org (802) 423-5405

Turn over to the new owner if you have sold this property.

 PARCEL ID
 BILL DATE
 TAX YEAR

 DH0X00E.
 07/18/2023
 2023-2024

TAXES UNPAID AFTER THE DUE DATE ARE DELINQUENT. MAXIMUM INTEREST AS ALLOWED BY LAW WILL BE CHARGED IN ADDITION TO A COLLECTORS FEE OF 8%. YOUR COOPERATION IS GREATLY APPRECIATED.

Description: LAND & DWELLING Location: 816 RUE MADELINE

TAX BILL

RUE MADELINE SPAN # !
TOTAL P

 SPAN # 513-161-10363
 SCL CODE: 161

 TOTAL PARCEL ACRES
 10.10

ROSE ROBERT
ROSE PENNI
27 BRANFORD ROAD
NORTH BRANFORD CT 06471

FOR INCOME TAX PURPOSES

ALUE	NONHOMESTEAD
145,700	145,700
145 700	145 700
143,700	145,700
1,457.00	1,457.00
	145,700

GRAND LIST	VALUES	1,457.00							1,457.	00
	MUNICIPAL 1	TAXES				EL	UCATIO	TAXES		
TAX RATE NAME	TAX RATE	x GRAND LIST =	TAXES	TAX RA	TE NAME	TAX	RATE	x GRANI	D LIST :	= TAXES
Municipal Local Agreement	1.0189 0.0103	•	1,484.50 15.01		STEAD EDUC	CATION	1.4391	x1,	,457.00=	2,096.77
						erse side for calculation :				
				Pay	ments	TOTA	L EDUC	ATION '	TAX	2,096.77
				1 (	9/10/2023			E PAYM T TAX		
				2 1	12/10/2023	_		AX SUM	MARY Educat	ion
	TOTAL MUN	ICIPAL TAX	1,499.51	3 (	03/10/2024			L TAX	Educat	3,596.28
1	MUNICIPAL STA			4 (	05/10/2024	TOTAL ST	ATE PA	YMENT		
	MUNICIPAL N	ET TAX DUE			13/10/2025	TOTAL	NET TA	X DUE		

#### DETACH THE STUBS BELOW AND RETURN WITH YOUR PAYMENT

# TOWN OF READSBORO TAX YEAR 023-2024

1ST	PAYMENT	DUE
09/1	10/2023	
(	OWNER NAM	Œ
ROSE ROB	ERT	
1	PARCEL II	)
DH0X00E.		
AMOUNT		
DUE		
TRUOMA		0.00
PAID		0.00
Bal		
Due		

# TOWN OF READSBORO TAX YEAR 023-2024

2NI	PAYMENT DUE
12/	10/2023
	OWNER NAME
ROSE RO	DBERT
	PARCEL ID
DH0X00E	E.
AMOUNT	
DUE	
AMOUNT	0.00
PAID	
Bal	
Due	

# TOWN OF READSBORO TAX YEAR023-2024

3RI	PAYMENT DUE
03.	/10/2024
	OWNER NAME
ROSE RO	BERT
	PARCEL ID
DH0X00	Ε.
AMOUNT	
DUE	
AMOUNT	0.00
PAID	0.00
Bal	
Due	
	·

<b>4</b> TH	PAY	<b>ÆNT</b>	DUE	
05	/10/2	024		
0	WNER	NAMI	C	
ROSE ROB	ERT			
	PARCI	EL II	)	
DH0X00E	,			
AMOUNT				
DUE				
AMOUNT			0.00	
PAID			0.00	
Bal				
Due				ر









## TOWN OF READSBORO

### PO BOX 187

### READSBORO VT 05350 clerk@readsborovt.org (802) 423-5405

Turn over to the new owner if you have sold this property.

BILL DATE | TAX YEAR PARCEL ID JEMN509. 07/18/2023 2023-2024

TAXES UNPAID AFTER THE DUE DATE ARE DELINQUENT. MAXIMUM INTEREST AS ALLOWED BY LAW WILL BE CHARGED IN ADDITION TO A COLLECTORS FEE OF 8%. YOUR COOPERATION IS GREATLY APPRECIATED.

Description: LAND & DWELLING Location: 95 EAST MAIN ST

TAX BILL

ROUSE JOSEPH

219 THOMPSON STREET

PORT JEFFERSON NY 11777

TOTAL MUNICIPAL TAX

MUNICIPAL STATE PAYMENT

SPAN # 513-161-10027 SCL CODE: 161 TOTAL PARCEL ACRES 0.20

FOR INCOME TAX PURPOSES

EDUCATION NET TAX DUE

TOTAL STATE PAYMENT

TOTAL TAX

TAX SUMMARY Municipal + Education

1	ASSESSED VA	LUE				NONHOMESTEAD	
REAL		164,800				164,800	)
TOTAL TAXABLE	VALUE	164,800				164,800	)
GRAND LIST V	/ALUES	1,648.00				1,648.00	)
	MUNICIPAL T	AXES			EDUCATI	ON TAXES	$\overline{}$
TAX RATE NAME	TAX RATE	x GRAND LIST =	TAXES	TAX RATE NAME	TAX RATE	x GRAND LIST =	TAXES
Municipal Local Agreement	1.0189 0.0103	x1,648.00= x1,648.00=	1,679.15 16.97	NONHOMESTEAD EDUCATION	1.439	1 x1,648.00=	2,371.64
				See reverse s tax rate calcu	ide for educat lation informa		
				Payments 1 09/10/2023 ED	TOTAL EDU	CATION TAX	2,371.64

TOTAL NET TAX DUE MUNICIPAL NET TAX DUE DETACH THE STUBS BELOW AND RETURN WITH YOUR PAYMENT

1,696.12

#### TOWN OF READSBORO **TAX YEAR** 023-2024

1ST	PAYMENT	DUE
09/2	10/2023	
(	OWNER NAM	Œ
ROUSE JO	SEPH	
	PARCEL II	)
VEMN509.		
AMOUNT		
DUE		
TUNOMA		0.00
PAID		
Bal		
Due		

#### TOWN OF READSBORO TAX YEAR 023-2024

2NE	PAYMENT DUE
12/	10/2023
	OWNER NAME
ROUSE 3	JOSEPH
	PARCEL ID
VEMN509	9.
AMOUNT	
DUE	
AMOUNT	0.00
PAID	0.00
Bal	
Due	

#### TOWN OF READSBORO **TAX YEAR**023-2024

12/10/2023

03/10/2024

05/10/2024

( 3RI	PAYMENT DUE					
03/10/2024						
	OWNER NAME					
ROUSE J	OSEPH					
	PARCEL ID					
VEMN50	9.					
AMOUNT						
DUE						
AMOUNT	0.00					
PAID	0.00					
Bal						
Due						

#### TOWN OF READSBORO **TAX YEAR** 2023-2024

4,067.76

4TH	PAYN	ŒNT	DUE			
05/10/2024						
C	WNER	NAM	E			
ROUSE JO	SEPH					
	PARCE	L I	D			
VEMN509						
AMOUNT						
DUE						
AMOUNT			0.0	$\cap$		
PAID			0.0	U		
Bal		-				
Due						









## TOWN OF READSBORO

### PO BOX 187

### READSBORO VT 05350 clerk@readsborovt.org (802) 423-5405

Turn over to the new owner if you have sold this property.

PARCEL ID BILL DATE TAX YEAR T14X450.07 07/18/2023 2023-2024

TAXES UNPAID AFTER THE DUE DATE ARE DELINQUENT. MAXIMUM INTEREST AS ALLOWED BY LAW WILL BE CHARGED IN ADDITION TO A COLLECTORS FEE OF 8%. YOUR COOPERATION IS GREATLY APPRECIATED.

Description: LAND

Location: WEST HILL DR

TAX BILL

ROYCE WALTER S MARCUM DENISE 20 WEST HILL ROAD TOWNSHEND VT 05353 SPAN # 513-161-10185 SCL CODE: 161 TOTAL PARCEL ACRES 11.00

FOR INCOME TAX PURPOSES

ASSESSED VA	LUE	NONHOMESTEAD
REAL	41,400	41,400
TOTAL TAXABLE VALUE	41,400	41,400
GRAND LIST VALUES	414.00	414.00
MUNICIPAL TA	AXES	EDUCATION TAXES

( GKAND HIST	VALUES										
	MUNICIPAL T	AXES					Ei	UCATION	TAXE:	S	
TAX RATE NAME	TAX RATE	x GRAND	LIST =	TAXES	TAX RA	TE NAME	TAX	RATE	x GRA	ND LIST =	TAXES
Municipal	1.0189	x4	14.00=	421.83							
Local Agreement	0.0103	x4	14.00=	4.26	NONHOMES	STEAD EDUCA	ATION	1.4391		x414.00=	595.79
							se side for alculation				
					Pay	ments	TOTA	L EDUC	ATION	TAX	595.79
					1 0	9/10/2023	EDUCATIO	N STAT	E PAY	MENT	
							EDUCAT	ION NE	T TAX	DUE	
					2 1	2/10/2023		Į.	AX SU	MMARY	
							M	unici	pal +	Educati	on
				426.00		3/10/2024		TOTA	L TAX		1,021.88
	TOTAL MUN			426.09			TOTAL ST	יאידיגי אידיגי	YMENT		
	MUNICIPAL STA	TE PAYME	NT		4 0	5/10/2024					
	MUNICIPAL N	ET TAX D	UE				TOTAL	NET TA	X DUE		

#### DETACH THE STUBS BELOW AND RETURN WITH YOUR PAYMENT

#### TOWN OF READSBORO **TAX YEAR** 023-2024

1ST	PAYMENT	DUE			
09/	10/2023				
(	OWNER NAM	ΙE			
ROYCE WALTER S					
	PARCEL II	)			
T14X450.07					
AMOUNT					
DUE					
TUNOMA		0.00			
PAID		0.00			
Bal					
Due					

#### TOWN OF READSBORO **TAX YEAR** 023-2024

2NE	PAYMENT	DUE		
12/	10/2023			
	OWNER NAM	Œ		
ROYCE V	WALTER S			
	PARCEL I	D		
T14X450.07				
AMOUNT				
DUE				
AMOUNT		0.00		
PAID				
Bal				
Due				

#### TOWN OF READSBORO **TAX YEAR**023-2024

3RI	PAYMENT DUE					
03/10/2024						
	OWNER NAME					
ROYCE W	ALTER S					
	PARCEL ID					
T14X45	0.07					
AMOUNT						
DUE						
AMOUNT	0.00					
PAID	0.00					
Bal						
Due						

<b>4</b> TH	PAYMENT	DUE `				
05/10/2024						
0	WNER NAM	E				
ROYCE WA	LTER S					
	PARCEL I	D				
T14X450	.07					
AMOUNT						
DUE						
AMOUNT		0.00				
PAID		0.00				
Bal						
Due						











## TOWN OF READSBORO

#### PO BOX 187

#### READSBORO VT 05350 clerk@readsborovt.org (802) 423-5405

Turn over to the new owner if you have sold this property.

PARCEL ID BILL DATE TAX YEAR T25X590. 07/18/2023 2023-2024

TAXES UNPAID AFTER THE DUE DATE ARE DELINQUENT. MAXIMUM INTEREST AS ALLOWED BY LAW WILL BE CHARGED IN ADDITION TO A COLLECTORS FEE OF 8%. YOUR COOPERATION IS GREATLY APPRECIATED.

Description: LAND & DWELLING Location: 1623 POTTER HILL RD

TAX BILL

RUDE PEDER RUDE GRETCHEN 1623 POTTER HILL READSBORO VT 05350

HOUSESITE TAX INFORMATION SPAN # 513-161-10272 SCL CODE: 161 TOTAL PARCEL ACRES 9.00 HOUSESITE VALUE 131,400 HOUSESITE EDUCATION TAX 1,739.34 HOUSESITE MUNICIPAL TAX 1,352.37 HOUSESITE TOTAL TAX 3,091.71

FOR INCOME TAX PURPOSES

ASSESSED VALUE				HOMESTEA	D			
REAL		145,400		145,400				
TOTAL TAXABLE	VALUE	145,400		145,400				
GRAND LIST	VALUES	1,454.00		1,454.00				
TAX RATE NAME	MUNICIPAL TAX RATE	XXES x GRAND LIST =	TAXES	TAX RATE NAME	EDU TAX	CATION RATE :	TAXES  K GRAND LIST =	TAXES
Municipal Local Agreement	1.0189 0.0103	x1,454.00= x1,454.00=	1,481.46 14.98	HOMESTEAD EDUCATIO	ON 1	1.3237	x1,454.00=	1,924.66
					se side for e alculation in			
				Payments	TOTAL	EDUCA	TION TAX	1,924.66
				1 09/10/2023	EDUCATION EDUCATI		PAYMENT TAX DUE	
				2 12/10/2023	Mu		X SUMMARY al + Educati	on
			1,496.44	3 03/10/2024		TOTAL		3,421.10
м	TOTAL MUNI UNICIPAL STAT		1,490.44	4 05/10/2024	TOTAL STA	TE PAY	MENT	
	MUNICIPAL NE			- 05/10/2024	TOTAL N	ET TAX	DUE	
	DE	י ארש די פייוואכן	BELOW AND	DETTION WITH VO	ID DAVMENT			

TOWN OF READSBORO **TAX YEAR** 023-2024

15T	PAYM	ENT D	UE
09/2	10/202	23	
(	OWNER	NAME	
RUDE PE	DER		
	PARCE	L ID	
T25X590.			
AMOUNT			
DUE			
TUUOMA			0.00
PAID			0.00
Bal			
Due			

TOWN OF READSBORO **TAX YEAR** 023-2024

2NE	PAYMENT	DUE				
12/10/2023						
	OWNER NAM	Æ				
RUDE I	PEDER					
	PARCEL I	D				
T25X590	0.					
AMOUNT						
DUE						
AMOUNT		0.00				
PAID						
Bal						
Due						

TOWN OF READSBORO **TAX YEAR**023-2024

3RI	PAYMENT DUE					
03/10/2024						
	OWNER NAME					
RUDE P	EDER					
	PARCEL ID					
T25X59	0.					
AMOUNT						
DUE						
AMOUNT	0.00					
PAID	0.00					
Bal						
Due						

<b>4</b> TH	PAYME	T	DUE			
05/10/2024						
C	WNER N	AM!	C			
RUDE PE	DER					
	PARCEL	II	)			
T25X590.						
AMOUNT						
DUE						
AMOUNT			0.00			
PAID			0.00			
Bal						
Due						











## TOWN OF READSBORO

### PO BOX 187

### READSBORO VT 05350 clerk@readsborovt.org (802) 423-5405

Turn over to the new owner if you have sold this property.

PARCEL ID BILL DATE TAX YEAR ALPS080.000 07/18/2023 2023-2024

TAXES UNPAID AFTER THE DUE DATE ARE DELINQUENT. MAXIMUM INTEREST AS ALLOWED BY LAW WILL BE CHARGED IN ADDITION TO A COLLECTORS FEE OF 8%. YOUR COOPERATION IS GREATLY APPRECIATED.

Description: LAND

Location: HEARTWELLVILLE VIEW DR

TAX BILL

RUEBEL JOHN 19191 NY 22

PETERSBURG NY 12138

SPAN # 513-161-10122 SCL CODE: 161 TOTAL PARCEL ACRES 56.96

FOR INCOME TAX PURPOSES

A	SSESSED VA	LUE				NONHOMESTEAD	
REAL		91,800				91,800	
TOTAL TAXABLE V	VALUE	91,800				91,800	
GRAND LIST V	ALUES	918.00				918.00	
	MUNICIPAL T	AXES			EDUCATIO	N TAXES	$\overline{}$
TAX RATE NAME	TAX RATE	x GRAND LIST =	TAXES	TAX RATE NAME	TAX RATE	x GRAND LIST =	TAXES
Municipal	1.0189	x918.00=	935.33				
[oas] Narcoment	0 0103	₩Q1Q NN-		MONUOMECTEAD EDUCATION		010 00	1 221 00

MUNICIPAL TAXES					EDUCATION TAXES										
TAX RATE NAME	TAX RATE	x GRAND	LIST =	TAXES	TAX	RATE	NAME		TAX	RATE	хG	RAND	LIST :	=	TAXES
Municipal Local Agreement	1.0189 0.0103		18.00= 18.00=	935.33 9.46		OMESTE	AD EDU	CATION		1.4391		х	918.00=		1,321.09
								erse side calculat							
						Payme	nts	T	'OTA	L EDU	CATI	ON T	'AX		1,321.09
					1	09/	10/202			N STA					
					2	12/	10/202	3	Mi				MARY Educat	ion	
	TOTAL MUNI	CIPAL T	AX	944.79	3	03/	10/202			TOTA	AL T	ΑX			,265.88
MΩ	UNICIPAL STAT	TE PAYME	NT		4	05/	10/202	TOTAI	ST	ATE P	AYME:	NT			
	MUNICIPAL NE	TAX D	UE					TOT	'AL I	NET T	AX D	UE			

#### DETACH THE STUBS BELOW AND RETURN WITH YOUR PAYMENT

#### TOWN OF READSBORO **TAX YEAR** 023-2024

		$\overline{}$			
1ST	PAYMENT	DUE			
09/	10/2023				
(	OWNER NAM	E			
RUEBEL	JOHN				
	PARCEL II	)			
ALPS080.000					
AMOUNT					
DUE					
TUUOMA		0.00			
PAID		0.00			
Bal					
Due					

#### TOWN OF READSBORO **TAX YEAR** 023-2024

PAYMENT DUE
10/2023
OWNER NAME
JOHN
PARCEL ID
0.000
0.00

#### TOWN OF READSBORO TAX YEAR023-2024

PAYMENT DUE
/10/2024
OWNER NAME
JOHN
PARCEL ID
0.000
0.00
0.00
,

<b>4</b> TH	PAYMENT	DUE					
05	05/10/2024						
C	WNER NAM	E					
RUEBEL	JOHN						
	PARCEL I	D					
ALPS080	.000						
AMOUNT							
DUE							
THUOMA		0.00					
PAID		0.00					
Bal							
Due							









# TOWN OF READSBORO

#### PO BOX 187

#### READSBORO VT 05350 clerk@readsborovt.org (802) 423-5405

Turn over to the new owner if you have sold this property.

PARCEL ID	BILL DATE	TAX YEAR
T26X400.	07/18/2023	2023-2024

TAXES UNPAID AFTER THE DUE DATE ARE DELINQUENT. MAXIMUM INTEREST AS ALLOWED BY LAW WILL BE CHARGED IN ADDITION TO A COLLECTORS FEE OF 8%. YOUR COOPERATION IS GREATLY APPRECIATED.

Description: LAND & DWELLING Location: 642 FREEZING HOLE DR

TAX BILL

RUEBESAM GEORGE RUEBESAM SARAH

642 FREEZING HOLE DRIVE READSBORO VT 05350

HOUSESITE TAX INFORMATION

SPAN # 513-161-10657 SCL CODE: 161

TOTAL PARCEL ACRES 110.87 HOUSESITE VALUE 207,900

HOUSESITE EDUCATION TAX 2,751.97

HOUSESITE MUNICIPAL TAX 2,139.71
HOUSESITE TOTAL TAX 4,891.68

FOR INCOME TAX PURPOSES

ASSESSED V	ALUE	HOMESTEAD	
REAL	334,500	334,500	
EXEMPTION			
LAND USE	10,000	10,000	
TOTAL TAXABLE VALUE	324,500	324,500	
GRAND LIST VALUES	3,245.00	3,245.00	

MUNICIPAL TAXES					EDUCATION TAXES							
TAX RATE NAME	TAX RATE	x GRAND	LIST =	TAXES	TAX	RATE	NAME	TAX	RATE	x GRA	ND LIST =	TAXES
Municipal Local Agreement	1.0189 0.0103		45.00= 45.00=	3,306.33 33.42		STEAD	EDUCAT	CION	1.3237	X	3,245.00=	4,295.41
								erse side for calculation i				
						Payme	nts	TOTA	L EDUC	ATION	TAX	4,295.41
					1	09/	10/202	EDUCATION EDUCAT				
					2	12/	10/202	3	Į.	AX SU	MMARY	
									unicij	pal +	Educat	ion
	TOTAL MUNI	СТРАТ. Т	ΔY	3,339.75	3	03/	10/202	4	TOTA	L TAX		7,635.16
мт	JNICIPAL STAT			0,000,00	4	05/	10/202	TOTAL ST	ATE PA	YMENT	!	
	MUNICIPAL NE				1	05/	10/202	TOTAL 1	NET TA	X DUE	ł	

#### DETACH THE STUBS BELOW AND RETURN WITH YOUR PAYMENT

# TOWN OF READSBORO TAX YEAR 023-2024

1ST	PAYMENT	DUE
09/1	.0/2023	
C	WNER NAM	Œ
RUEBESAM	GEORGE	
]	PARCEL II	)
T26X400.		
AMOUNT		
DUE		
TUONA		0.00
PAID		0.00
Bal		
Due		

# TOWN OF READSBORO TAX YEAR 023-2024

2NE	PAYMENT DUE						
12/	12/10/2023						
	OWNER NAME						
RUEBESA	AM GEORGE						
	PARCEL ID						
T26X400	).						
AMOUNT							
DUE							
TUUOMA	0.00						
PAID	<b>0.00</b>						
Bal							
Due	)						

# TOWN OF READSBORO TAX YEAR023-2024

3RI	PAYMENT DUE
03.	/10/2024
	OWNER NAME
RUEBESA	M GEORGE
	PARCEL ID
T26X40	0.
AMOUNT	
DUE	
AMOUNT	0.00
PAID	0.00
Bal	
Due	

# TOWN OF READSBORO TAX YEAR 2023-2024

<b>4</b> TH	PAYMEN	T DUE '
05,	/10/202	4
C	WNER NA	ME
RUEBESAM	GEORGE	
	PARCEL	ID
T26X400.		
AMOUNT		
DUE		
AMOUNT		0.00
PAID		0.00
Bal		
Due		









123007113

## TOWN OF READSBORO

#### PO BOX 187

### READSBORO VT 05350 clerk@readsborovt.org (802) 423-5405

Turn over to the new owner if you have sold this property.

BILL DATE	TAX YEAR
07/18/2023	2023-2024

TAXES UNPAID AFTER THE DUE DATE ARE DELINQUENT. MAXIMUM INTEREST AS ALLOWED BY LAW WILL BE CHARGED IN ADDITION TO A COLLECTORS FEE OF 8%. YOUR COOPERATION IS GREATLY APPRECIATED.

Description: LAND

Location: VT ROUTE 100

TAX BILL

RUSH SETH RUSH CHERYL

7 KEEWAYDIN CIRCLE

PORT JEFFERSON NY 11777

 SPAN # 513-161-10658
 SCL CODE: 161

 TOTAL PARCEL ACRES
 11.00

FOR INCOME TAX PURPOSES

		NOVIOLEGEE D
ASSESSED V	ALUE	NONHOMESTEAD
REAL	31,100	31,100
TOTAL TAXABLE VALUE	31,100	31,100
GRAND LIST VALUES	311.00	311.00

MUNICIPAL TAXES							•		EDUC	CATIO	N TAXI	S		
TAX RATE NAME	TAX RATE	x GRAND	LIST =	TAXES	TAX I	RATE	NAME		TAX F	RATE	x GR	AND LI	ST =	TAXES
Municipal Local Agreement	1.0189 0.0103		11.00= 11.00=	316.88 3.20		MESTE.	AD EDU	CATION	1	.4391		x311.	.00=	447.56
								erse side calculat						
					I	Payme	nts	7	TOTAL	EDUC	ATIO	XAT I		447.56
					1		10/2023	EDUC2	ATION	STAT	E PA	YMENT		
								EDU	JCATIO	ON NE	T TA	K DUE		
					2	12/	10/2023	3		(נו	AX ST	JMMAR	Y	
									Mur	nici	pal -	+ Edu	cation	
				220.00	3	03/	10/2024	4		TOTA	L TAX	ζ.		767.64
	TOTAL MUNI			320.08	_			TOTAL	L STAT	TE PA	YMEN	г		
M	UNICIPAL STA				4	05/	10/2024	1	ral ne					
	MUNICIPAL NE	T TAX D	OE					10.	TWT ME	T IM	ry DOI	-		

#### DETACH THE STUBS BELOW AND RETURN WITH YOUR PAYMENT

# TOWN OF READSBORO TAX YEAR 023-2024

1ST	PAYMENT	DUE				
09/10/2023						
(	OWNER NAM	Æ				
RUSH SET	Н					
	PARCEL II	<u> </u>				
T01X980.						
AMOUNT						
DUE						
TUNOMA		0.00				
PAID						
Bal						
Due						

## TOWN OF READSBORO

TAX YEAR 023-2024

2NE	PAYMENT DUE						
12/	12/10/2023						
	OWNER NAME						
RUSH SI	ETH						
	PARCEL ID						
T01X980	).						
AMOUNT							
DUE							
AMOUNT	0.00						
PAID							
Bal							
Due							

## TOWN OF READSBORO

**TAX YEAR**023-2024

3 P.I	PAYMENT DUE						
Jiki	JIRIRENI DUE						
03.	03/10/2024						
	OWNER NAME						
RUSH SE	TH						
	PARCEL ID						
T01X98	0.						
AMOUNT							
DUE							
AMOUNT	0.00						
PAID	0.00						
Bal							
Due							

# **TOWN OF READSBORO TAX YEAR** 2023-2024

OS/10/2024

OWNER NAME
RUSH SETH

PARCEL ID

T01X980.

AMOUNT
DUE

AMOUNT
PAID

Bal
Due









## TOWN OF READSBORO

#### PO BOX 187

#### READSBORO VT 05350 clerk@readsborovt.org (802) 423-5405

Turn over to the new owner if you have sold this property.

PARCEL ID	BILL DATE	TAX YEAR
T25X290.	07/18/2023	2023-2024

TAXES UNPAID AFTER THE DUE DATE ARE DELINQUENT. MAXIMUM INTEREST AS ALLOWED BY LAW WILL BE CHARGED IN ADDITION TO A COLLECTORS FEE OF 8%. YOUR COOPERATION IS GREATLY APPRECIATED.

Description: LAND & DWELLING Location: 532 POTTER HILL RD

TAX BILL

SPAN # 513-161-10662 SCL CODE: 161 TOTAL PARCEL ACRES 7.94

RUSSUM , CHARLES W REVOCABLE TRUST 7 STANDISH DR. GLENMONT NY 12077

FOR INCOME TAX PURPOSES

ASSESSED V	ALUE	NONHOMESTEAD
REAL	171,500	171,500
TOTAL TAXABLE VALUE	171,500	171 500
TOTAL TAXABLE VALUE	1,1,300	171,500
GRAND LIST VALUES	1,715.00	1,715.00
MIINTCTDAT.	ጥልሂደር	EDUCATION TAXES

MUNICIPAL TAXES								ED	UCATIO	N TAXE	S	
TAX RATE NAME	TAX RATE	x GRAND	LIST =	TAXES	TAX	RATE	NAME	TAX	RATE	x GRA	ND LIST	= TAXES
Municipal Local Agreement	1.0189 0.0103		15.00= 15.00=	1,747.40 17.66		OMESTE	AD EDU	CATION	1.4391	x	:1,715.00=	2,468.06
								erse side for calculation i				
						Payme	nts	TOTAL	L EDUC	ATION	TAX	2,468.06
					1	09/1	0/202	EDUCATION EDUCAT				
					2	12/1	0/202	3	ıı,	AX SU	MMARY	
								Mt	unici	pal +	Educat	cion
	TOTAL MUNI	гстрат. Т	אַי	1,765.06	3	03/1	.0/202	4	TOTA	L TAX		4,233.12
м	UNICIPAL STAT			1,,00.00	4	0 E / 1	0/202	TOTAL ST	ATE PA	YMENT	!	
	MUNICIPAL NE	TAX D	UE		-	03/1	.0/202	TOTAL 1	NET TA	X DUE	ł	

#### DETACH THE STUBS BELOW AND RETURN WITH YOUR PAYMENT

#### TOWN OF READSBORO **TAX YEAR** 023-2024

$\overline{}$	_						
1ST	PAYMENT DUE						
09/1	09/10/2023						
(	OWNER NAME						
RUSSUM ,CHARLES W							
1	PARCEL ID						
T25X290.							
AMOUNT							
DUE							
TRUOMA	0.00						
PAID	0.00						
Bal							
Due							

#### TOWN OF READSBORO TAX YEAR 023-2024

2NE	PAYMENT DUE
12/	10/2023
	OWNER NAME
RUSSUM	, CHARLES W
	PARCEL ID
T25X290	0.
AMOUNT	
DUE	
TUUOMA	0.00
PAID	0.00
Bal	
Due	
_	

#### TOWN OF READSBORO **TAX YEAR**023-2024

3RI	PAYMENT DUE
03.	/10/2024
	OWNER NAME
RUSSUM	, CHARLES W
	PARCEL ID
T25X29	0.
AMOUNT	
DUE	
AMOUNT	0.00
PAID	0.00
Bal	
Due	

<b>4</b> TH	PAYMENT DUE					
05,	05/10/2024					
C	WNER NAME					
RUSSUM ,	CHARLES W					
	PARCEL ID					
T25X290.	,					
TRUOMA						
DUE						
AMOUNT	0.00					
PAID	0.00					
Bal						
Due						









## TOWN OF READSBORO

### PO BOX 187

### READSBORO VT 05350 clerk@readsborovt.org (802) 423-5405

Turn over to the new owner if you have sold this property.

 PARCEL ID
 BILL DATE
 TAX YEAR

 T01X550.
 07/18/2023
 2023-2024

TAXES UNPAID AFTER THE DUE DATE ARE DELINQUENT. MAXIMUM INTEREST AS ALLOWED BY LAW WILL BE CHARGED IN ADDITION TO A COLLECTORS FEE OF 8%. YOUR COOPERATION IS GREATLY APPRECIATED.

Description: LAND & DWELLING Location: 3541 VT ROUTE 100

TAX BILL

RUSTICO ROBERT
RUSTICO KAREN
24 MAIN STREET
EAST BERLIN CT 06023

 SPAN # 513-161-10598
 SCL CODE: 161

 TOTAL PARCEL ACRES
 9.00

FOR INCOME TAX PURPOSES

ASSESSED V	ALUE	NONHOMESTEAD
REAL	169,800	169,800
TOTAL TAXABLE VALUE	169,800	169,800
GRAND LIST VALUES	1,698.00	1,698.00
VANITATELY	M3.175.0	MAYOR MEANY MANUAC

	MUNICIPAL T	AVEC						EDUCATION TAXES	$\overline{}$
TAX RATE NAME	TAX RATE	x GRAND	LIST =	TAXES	TAX	RATE	NAME	TAX RATE x GRAND	LIST = TAXES
Municipal	1.0189	x1,6	98.00=	1,730.08					
Local Agreement	0.0103	•	98.00=			OMESTE	AD EDU	CATION 1.4391 x1.6	i98.00= 2,443.59
-									_,
								erse side for education	
						ta:	x rate	calculation information.	
						Payme	nts	TOTAL EDUCATION TA	<b>AX</b> 2,443.59
					1	09/	10/202	EDUCATION STATE PAYMEN	NT
					-	037	10/202	EDUCATION NET TAX DO	ता <b>र</b>
								EDUCATION NET TAX DO	<u></u>
					2	12/	10/202	TAX SUMM	ARY
								Municipal + E	ducation
					3	03/	10/202		
	TOTAL MUNI	CTDAT T	λV	1,747.57	5	037	10/202	TOTAL TAX	4,191.16
				1, / 1/ . 0 /				TOTAL STATE PAYMENT	
M	JNICIPAL STAT	LE PAYME	N.T.		4	05/	10/202		
	MUNICIPAL NE	TAX D	UE					TOTAL NET TAX DUE	

#### DETACH THE STUBS BELOW AND RETURN WITH YOUR PAYMENT

# TOWN OF READSBORO TAX YEAR 023-2024

1ST PAYMENT DUE

09/10/2023

OWNER NAME

RUSTICO ROBERT

PARCEL ID

T01X550.

AMOUNT
DUE

AMOUNT
PAID

Bal
Due

## TOWN OF READSBORO

**TAX YEAR** 023-2024

2NE	PAYMENT DUE					
12/	12/10/2023					
	OWNER NAME					
RUSTICO	) ROBERT					
	PARCEL ID					
T01X550	).					
AMOUNT						
DUE						
AMOUNT	0.00					
PAID	0.00					
Bal						
Due						

# TOWN OF READSBORO TAX YEAR023-2024

3RD PAYMENT DUE

03/10/2024

OWNER NAME

RUSTICO ROBERT

PARCEL ID

T01X550.

AMOUNT
DUE

AMOUNT
PAID

Bal
Due

# **TOWN OF READSBORO TAX YEAR** 2023-2024

OS/10/2024

OWNER NAME

RUSTICO ROBERT

PARCEL ID

T01X550.

AMOUNT
DUE

AMOUNT
PAID

Bal
Due









## TOWN OF READSBORO

### PO BOX 187

### READSBORO VT 05350 clerk@readsborovt.org (802) 423-5405

Turn over to the new owner if you have sold this property.

PARCEL ID BILL DATE TAX YEAR VMAN122. 07/18/2023 2023-2024

TAXES UNPAID AFTER THE DUE DATE ARE DELINQUENT. MAXIMUM INTEREST AS ALLOWED BY LAW WILL BE CHARGED IN ADDITION TO A COLLECTORS FEE OF 8%. YOUR COOPERATION IS GREATLY APPRECIATED.

Description: LAND & DWELLING

TAX BILL

Location: 6982 MAIN ST

RYAN JOHN P.O.BOX 223

READSBORO VT 05350

SPAN # 513-161-10059 SCL CODE: 161 TOTAL PARCEL ACRES 0.15

FOR INCOME TAX PURPOSES

ASSESSED V	ALUE	NONHOMESTEAD
REAL	169,500	169,500
TOTAL TAXABLE VALUE	169,500	169,500
GRAND LIST VALUES	1,695.00	1,695.00
MUNTCTPAL	TAXES	EDUCATION TAXES

MUNICIPAL TAXES					EDUCATION TAXES							
TAX RATE NAME	TAX RATE	x GRAND	LIST =	TAXES	TAX	RATE	NAME		RATE		ND LIST	= TAXES
Municipal Local Agreement	1.0189 0.0103		95.00= 95.00=	1,727.03 17.46		OMESTE	AD EDU	JCATION	1.4391	х	1,695.00	= 2,439.2
								verse side for e calculation				
						Payme	nts	TOTA	L EDUC	ATION	TAX	2,439.2
					1	09/	10/202	EDUCATION EDUCAT				
					2	12/	10/202	23	11,	AX SU	MMARY	
									unici	pal +	Educa	tion
	TOTAL MUNI	CIPAL T	AX	1,744.49	3	03/	10/202	2.4	TOTA	L TAX		4,183.7
MU	NICIPAL STAT			•	4	05/	10/202	TOTAL ST	ATE P	YMENT		
	MUNICIPAL NE	TAX D	UE			337	10,202	TOTAL	NET TA	X DUE		

#### DETACH THE STUBS BELOW AND RETURN WITH YOUR PAYMENT

#### TOWN OF READSBORO **TAX YEAR** 023-2024

1ST	PAYMENT	DUE
09/1	10/2023	
(	OWNER NAM	Œ
RYAN JO	HN	
:	PARCEL II	)
VMAN122.		
AMOUNT		
DUE		
TOUNT		0.00
PAID		0.00
Bal		
Due		

#### TOWN OF READSBORO **TAX YEAR** 023-2024

2NE	PAYMENT DUE					
12/	12/10/2023					
	OWNER NAME					
RYAN C	JOHN					
	PARCEL ID					
VMAN122	2.					
AMOUNT						
DUE						
AMOUNT	0.00					
PAID	<b>0.</b> 00					
Bal						
Due	<i></i>					

#### TOWN OF READSBORO TAX YEAR023-2024

PAYMENT DUE				
03/10/2024				
OWNER NAME				
OHN				
PARCEL ID				
2.				
0.00				
0.00				

<b>4</b> TH	PAYMEN	T DUE			
05,	05/10/2024				
C	OWNER NA	ME			
RYAN JO	HN				
	PARCEL	ID			
VMAN122.	•				
AMOUNT					
DUE					
AMOUNT		0.00			
PAID		0.00			
Bal					
Due					











## TOWN OF READSBORO

### PO BOX 187

### READSBORO VT 05350 clerk@readsborovt.org (802) 423-5405

Turn over to the new owner if you have sold this property.

BILL DATE	TAX YEAR
07/18/2023	2023-2024
	<b>BILL DATE</b> 07/18/2023

TAXES UNPAID AFTER THE DUE DATE ARE DELINQUENT. MAXIMUM INTEREST AS ALLOWED BY LAW WILL BE CHARGED IN ADDITION TO A COLLECTORS FEE OF 8%. YOUR COOPERATION IS GREATLY APPRECIATED.

Description: LAND & DWELLING Location: 94 ALPENWALD LANE

TAX BILL

RYAN VINCENT LORENZ MAUREEN 33-31 170TH STREET FLUSHING NY 11358 SPAN # 513-161-10709 SCL CODE: 161 TOTAL PARCEL ACRES 1.00

FOR INCOME TAX PURPOSES

ASSESSED V	ALUE	NONHOMESTEAD
REAL	133,800	133,800
TOTAL TAXABLE VALUE	133,800	133,800
GRAND LIST VALUES	1,338.00	1,338.00
MUNICIPAL	TAXES	EDUCATION TAXES

(	VALUES														
	MUNICIPAL T	AXES							EDU	CATIO	r no	AXES			
TAX RATE NAME	TAX RATE	x GRAND	LIST =	TAXES	TAX	RATE 1	NAME		'AX	RATE	x	GRANI	LIST	=	TAXES
Municipal Local Agreement	1.0189 0.0103		338.00= 338.00=	1,363.26 13.78		MESTEA	D EDUCA	ATION	1	.4391		x1,	338.00	=	1,925.52
								se side f alculatio				١.			
					1	Paymer	nts	т тс	TAL	EDU	CAT	ION :	XAT		1,925.52
					1	09/1	0/2023	EDUCAT EDUC				PAYMI TAX I			
					2	12/1	0/2023			11	'AX	SUM	MARY		
									Mu	nici	pa	1 + 1	Educa	tion	1
	TOTAL MUN	ICIPAL T	'AX	1,377.04	3	03/1	0/2024			TOTA	AL '	TAX			3,302.56
м	UNICIPAL STA			,	4	0E /1	0/2024	TOTAL	STA	TE P	AYM	ENT			
	MUNICIPAL NE				1	05/1	0/2024	TOTA				D			

#### DETACH THE STUBS BELOW AND RETURN WITH YOUR PAYMENT

#### TOWN OF READSBORO **TAX YEAR** 023-2024

1ST	PAYMENT	DUE				
09/	10/2023					
(	OWNER NAM	Œ				
RYAN VIN	RYAN VINCENT					
	PARCEL II	)				
ALPS010.242						
AMOUNT						
DUE						
TUNOMA		0.00				
PAID		0.00				
Bal		_				
Due						

#### TOWN OF READSBORO TAX YEAR 023-2024

2NE	PAYMENT	DUE					
12/	10/2023						
	OWNER NAM	Œ					
RYAN V	RYAN VINCENT						
	PARCEL I	D					
ALPS010	ALPS010.242						
AMOUNT							
DUE							
TRUOMA		0.00					
PAID							
Bal							
Due							

#### TOWN OF READSBORO **TAX YEAR**023-2024

3RI	PAYMENT DUE
03,	/10/2024
	OWNER NAME
RYAN VI	NCENT
	PARCEL ID
ALPS01	0.242
AMOUNT	
DUE	
AMOUNT	0.00
PAID	0.00
Bal	
Due	

<b>4</b> TH	PAYMENT DUE
05,	/10/2024
C	WNER NAME
RYAN VIN	CENT
	PARCEL ID
ALPS010.	.242
AMOUNT	
DUE	
AMOUNT	0.00
PAID	0.00
Bal	
Due	









## TOWN OF READSBORO

### PO BOX 187

### READSBORO VT 05350 clerk@readsborovt.org (802) 423-5405

Turn over to the new owner if you have sold this property.

PARCEL ID	BILL DATE	TAX YEAR
ALPS010.011	07/18/2023	2023-2024

TAXES UNPAID AFTER THE DUE DATE ARE DELINQUENT. MAXIMUM INTEREST AS ALLOWED BY LAW WILL BE CHARGED IN ADDITION TO A COLLECTORS FEE OF 8%. YOUR COOPERATION IS GREATLY APPRECIATED.

Description: LAND

Location: LEBENSDORF LANE

TAX BILL

SALERNO STEPHEN 6 JOSHUA COURT

ASSESSED VALUE

WADING RIVER NY 11792

TOTAL MUNICIPAL TAX

MUNICIPAL STATE PAYMENT

MUNICIPAL NET TAX DUE

SPAN # 513-161-10568

SCL CODE: 161

TOTAL PARCEL ACRES

1.90

FOR INCOME TAX PURPOSES

NONHOMESTEAD

REAL		13,800				13,800	
TOTAL TAXABLE	VALUE _	13,800				13,800	
GRAND LIST	VALUES	138.00				138.00	
TAX RATE NAME	MUNICIPAL TAXE TAX RATE ×	ES GRAND LIST =	TAXES	TAX RATE NAM		TION TAXES 'E x GRAND LIST =	TAXES
Municipal Local Agreement	1.0189 0.0103	x138.00= x138.00=	140.58	+			198.60
					everse side for educ ce calculation infor		
				Payments	TOTAL E	DUCATION TAX	198.60
				1 09/10/20	,25	FATE PAYMENT NET TAX DUE	
				2 12/10/20		TAX SUMMARY cipal + Educatio	on.
			142.00	3 03/10/20	124	TAL TAX	340.60

#### DETACH THE STUBS BELOW AND RETURN WITH YOUR PAYMENT

142.00

# TOWN OF READSBORO

**TAX YEAR** 023-2024

1ST	PAYMENT	DUE				
09/1	10/2023					
(	OWNER NAM	Œ				
SALERNO	STEPHEN					
	PARCEL I	D				
ALPS010.	ALPS010.011					
AMOUNT						
DUE						
TUOMA		6.49				
PAID		0.49				
Bal						
Due		)				

### TOWN OF READSBORO

TAX YEAR 023-2024

2NE	PAYMENT DUE
12/	10/2023
	OWNER NAME
SALERNO	) STEPHEN
	PARCEL ID
ALPS010	0.011
AMOUNT	
DUE	
AMOUNT	0.00
PAID	0.00
Bal	
Due	

#### TOWN OF READSBORO TAX YEAR023-2024

05/10/2024

TOTAL STATE PAYMENT

TOTAL NET TAX DUE

3RD PAYMENT DUE 03/10/2024 OWNER NAME SALERNO STEPHEN PARCEL ID ALPS010.011 AMOUNT DUE AMOUNT 0.00 PAID Bal Due

## TOWN OF READSBORO

**TAX YEAR** 2023-2024

<b>4</b> TH	PAYMENT DUE	`
05	/10/2024	
	WNER NAME	
SALERNO	STEPHEN	
	PARCEL ID	
ALPS010	.011	
AMOUNT		
DUE		
AMOUNT	0.00	
PAID	0.00	
Bal		
Dai		









## TOWN OF READSBORO

#### PO BOX 187

#### READSBORO VT 05350 clerk@readsborovt.org (802) 423-5405

Turn over to the new owner if you have sold this property.

PARCEL ID BILL DATE TAX YEAR Γ25X190. 07/18/2023 2023-2024

TAXES UNPAID AFTER THE DUE DATE ARE DELINQUENT. MAXIMUM INTEREST AS ALLOWED BY LAW WILL BE CHARGED IN ADDITION TO A COLLECTORS FEE OF 8%. YOUR COOPERATION IS GREATLY APPRECIATED.

Description: LAND & DWELLING Location: 394 POTTER HILL RD

TAX BILL

SANDERSON ROBERT SANDERSON SUSAN; ET AL 394 POTTER HILL RD READSBORO VT 05350

HOUSESITE TAX INFORMATION SPAN # 513-161-10667 SCL CODE: 161 11.50 TOTAL PARCEL ACRES HOUSESITE VALUE 185,100 HOUSESITE EDUCATION TAX 2,450.17 HOUSESITE MUNICIPAL TAX 1,905.05 HOUSESITE TOTAL TAX 4,355.22

FOR INCOME TAX PURPOSES HOMESTEAD ASSESSED VALUE REAL 200,900 200,900 TOTAL TAXABLE VALUE 200,900 200,900 2,009.00 2,009.00 GRAND LIST VALUES

MUNICIPAL TAXES							EDUCATION TAXES										
TAX RATE NAME	TAX R	ATE	ж	RAND	LIST	=	TAXES	TAX	RATE	NAME	TA	X RA	ΓE	x GRA	ND LI	ST =	TAXES
Municipal Local Agreement		0189 0103			009.00		2,046.96 20.69		STEAD	EDUCAT	CION	1.3	237	3	2,009.	. 0 0=	2,659.3
											erse side for calculation						
									Payme	nts	TOT	AL E	DUC	ATION	TAX		2,659.3
								1		10/202	EDUCATI EDUCA						
								2	12/	10/202		Muni			MMAR Edu	Y cati	on
	TOTAL	MUNI	CIE	PAL 1	TAX		2,067.65	3	03/	10/202			_	TAX			4,726.9
М	UNICIPAL	STAT	CE I	MYAS	ENT			4	05/	10/202	TOTAL S	TATE	PA	YMENT	!		
	MUNICIPA	AL NE	T T	I XA'I	OUE						TOTAL	NET	TAX	K DUE	ł		

#### DETACH THE STUBS BELOW AND RETURN WITH YOUR PAYMENT

#### TOWN OF READSBORO TAX YEAR 023-2024

1ST	PAYMENT DUE					
09/	09/10/2023					
(	OWNER NAME					
SANDERSON ROBERT						
PARCEL ID						
T25X190.						
AMOUNT						
DUE						
AMOUNT	0.00					
PAID	0.00					
Bal						
Due	l ,					

# TOWN OF READSBORO

TAX YEAR 023-2024

		$\overline{}$					
2NE	PAYMENT	DUE `					
12/	12/10/2023						
	OWNER NAM	Æ					
SANDERSON ROBERT							
	PARCEL ID						
T25X190	).						
AMOUNT							
DUE							
TUUOMA		0.00					
PAID		0.00					
Bal							
Due							

#### TOWN OF READSBORO TAX YEAR023-2024

3RD PAYMENT DUE 03/10/2024 OWNER NAME SANDERSON ROBERT PARCEL ID T25X190. AMOUNT DUE AMOUNT 0.00 PAID Bal Due

<b>4</b> TH	PAYMENT	DUE `				
05.	/10/2024					
C	OWNER NAME					
SANDERSO	N ROBERT					
	PARCEL II	D				
T25X190.						
AMOUNT						
DUE						
AMOUNT		0.00				
PAID		0.00				
Bal						
Due						









## TOWN OF READSBORO

### PO BOX 187

### READSBORO VT 05350 clerk@readsborovt.org (802) 423-5405

Turn over to the new owner if you have sold this property.

PARCEL ID BILL DATE TAX YEAR T29X450. 07/18/2023 2023-2024

TAXES UNPAID AFTER THE DUE DATE ARE DELINQUENT. MAXIMUM INTEREST AS ALLOWED BY LAW WILL BE CHARGED IN ADDITION TO A COLLECTORS FEE OF 8%. YOUR COOPERATION IS GREATLY APPRECIATED.

Description: LAND & CAMP

TAX BILL

Location: 1255 BAILEY HILL RD

SANTO SHERRIE E. 83 STONEY HILL ROAD BROOKFIELD CT 06804-0000 SPAN # 513-161-10681 SCL CODE: 161 TOTAL PARCEL ACRES 3.00

FOR INCOME TAX PURPOSES

ASSESSED VA	LUE	NONHOMESTEAD	
REAL	52,400	52,400	
TOTAL TAXABLE VALUE	52,400	52,400	
GRAND LIST VALUES	524.00	524.00	,
MUNICIPAL TA	AXES	EDUCATION TAXES	$\overline{}$

MUNICIPAL TAXES					EDUCATION TAXES						$\overline{}$			
TAX RATE NAME		GRAND I	LIST =	TAXES	TAX	RATE	NAME		AX RA		x GRA		ST =	TAXES
Municipal Local Agreement	1.0189 0.0103		4.00= 4.00=	533.87 5.40	NONH	OMESTE	AD EDU	JCATION	1	4391		x524.	00=	754.09
								rerse side for calculation						
						Payme	nts	TO	'AL I	EDUCA	TION	TAX		754.09
					1	09/	10/202	EDUCAT:						
					2	12/	10/202	:3			x su			
					2	02/	10/000	\ <u></u>	Mun	icip	al +	Edu	catio	n
	TOTAL MUNIC	CIPAL TA	X	539.27	3	03/	10/202	:4	7	IATO	TAX			1,293.36
M	UNICIPAL STATE				4	05/	10/202	TOTAL S	TAT	E PA	MENT	1		
	MUNICIPAL NET	TAX DU	JE			557	10,202	TOTAL	NE!	T TAX	C DUE			

#### DETACH THE STUBS BELOW AND RETURN WITH YOUR PAYMENT

#### TOWN OF READSBORO **TAX YEAR** 023-2024

		_
1s <sup>,</sup>	T PAYMENT DUE	_
09.	/10/2023	
	OWNER NAME	
SANTO	SHERRIE E.	
	PARCEL ID	
T29X450	).	
AMOUN	IT	
DUE		
AMOUN'	0.00	
PAID	0.00	
Bal		
Due		

# TOWN OF READSBORO

**TAX YEAR** 023-2024

2NE	PAYMEN	NT DUE	
12/	10/2023	3	
	OWNER N	IAME	
SANTO	SHERRIE	E.	
	PARCEL	ID	
T29X450	).		
AMOUNT			
DUE			
TRUOMA		0.00	
PAID		0.00	
Bal		·	
Due			

#### TOWN OF READSBORO **TAX YEAR**023-2024

3RD PAYMENT DUE 03/10/2024 OWNER NAME SANTO SHERRIE E. PARCEL ID T29X450.

AMOUNT	
DUE	
TUNOMA	0.00
PAID	0.00
Bal	

### TOWN OF READSBORO **TAX YEAR** 2023-2024

<b>4</b> TH	I PAYM	ENT	DUE
05	/10/20	024	
	WNER	NAM	2
SANTO S	HERRIE	Ε.	
	PARCE	L II	)
T29X450			
AMOUNT			
DUE			
AMOUNT			0.00
PAID			0.00
Bal			
Due			







Due



# TOWN OF READSBORO

#### PO BOX 187

#### READSBORO VT 05350 clerk@readsborovt.org (802) 423-5405

Turn over to the new owner if you have sold this property.

BILL DATE | TAX YEAR PARCEL ID T19X450. 07/18/2023 2023-2024

TAXES UNPAID AFTER THE DUE DATE ARE DELINQUENT. MAXIMUM INTEREST AS ALLOWED BY LAW WILL BE CHARGED IN ADDITION TO A COLLECTORS FEE OF 8%. YOUR COOPERATION IS GREATLY APPRECIATED.

Description: LAND & CAMP

TAX BILL

Location: 634 WILEY MOUNTAIN DR

SANTOS JACK R. SANTOS DONNA E. TRUSTEES

38 MARGUERITE STREET FAIRHAVEN MA 02719

SPAN # 513-161-10152 SCL CODE: 161

TOTAL PARCEL ACRES 28.14

FOR INCOME TAX PURPOSES

ASSESSED '	ALUE	NONHOMESTEAD
REAL	107,900	107,900
EXEMPTION		
LAND USE	31,500	31 <b>,</b> 500
TOTAL TAXABLE VALUE	76,400	76,400
GRAND LIST VALUES	764.00	764.00

	MUNICIPAL T	AXES						EI	UCATIO	N TAXE	IS	
TAX RATE NAME	TAX RATE	x GRAND	LIST =	TAXES	TAX	RATE	NAME	TAX	RATE	x GRA	AND LIST =	TAXES
Municipal	1.0189	x7	64.00=	778.42								
Local Agreement	0.0103	x7	64.00=	7.87	NONHO	OMESTE	AD EDU	CATION	1.4391		x764.00=	1,099.47
								erse side for calculation				
						Payme	nts	TOTA	L EDUC	CATION	TAX	1,099.47
					1	09/	10/202	3 EDUCATIO	N STA	re Pay	MENT	
								EDUCAT	ION NE	ET TA	C DUE	
					2	12/	10/202	3	45	AX SU	JMMARY	
								M	unici	pal +	Educat:	ion
	TOTAL MUNI	CTDAT TO	אי	786.29	3	03/	10/202	4	TOTA	L TAX		1,885.76
м	UNICIPAL STAT			.00.23	4			TOTAL ST	ATE PA	AYMENT	ŗ	
P	MUNICIPAL NE				4	05/	10/202	TOTAL	NET TZ	אוזם א	7.	
	MUNICIPAL NE	I IAX D	UE					IOIAL	1451 IL	AA DUE	•	

#### DETACH THE STUBS BELOW AND RETURN WITH YOUR PAYMENT

#### TOWN OF READSBORO **TAX YEAR** 023-2024

1ST	PAYMENT	DUE					
09/	10/2023						
(	OWNER NAME						
SANTOS J	ACK R.						
	PARCEL II	)					
Т19Х450.							
TUOMA							
DUE							
TUNOMA		0.00					
PAID		0.00					
Bal							
Due							

# TOWN OF READSBORO

TAX YEAR 023-2024

2NE	PAYMENT DUE
12/	10/2023
	OWNER NAME
SANTOS	JACK R.
	PARCEL ID
T19X450	).
AMOUNT	
DUE	
AMOUNT	0.00
PAID	
Bal	
Due	

## TOWN OF READSBORO

**TAX YEAR**023-2024

3RI	PAYMENT DUE
03,	/10/2024
	OWNER NAME
SANTOS	JACK R.
	PARCEL ID
T19X45	0.
AMOUNT	
DUE	
AMOUNT	0.00
PAID	0.00
Bal	
Due	

#### TOWN OF READSBORO **TAX YEAR** 2023-2024

4TH PAYMENT DUE 05/10/2024 OWNER NAME SANTOS JACK R. PARCEL ID T19X450. AMOUNT DUE AMOUNT 0.00 PAID Bal Due









## TOWN OF READSBORO

### PO BOX 187

#### READSBORO VT 05350 clerk@readsborovt.org (802) 423-5405

Turn over to the new owner if you have sold this property.

PARCEL ID BILL DATE TAX YEAR T18X215. 07/18/2023 2023-2024

TAXES UNPAID AFTER THE DUE DATE ARE DELINQUENT. MAXIMUM INTEREST AS ALLOWED BY LAW WILL BE CHARGED IN ADDITION TO A COLLECTORS FEE OF 8%. YOUR COOPERATION IS GREATLY APPRECIATED.

Description: LAND & DWELLING Location: 540 SMITH DRIVE

TAX BILL

SAUSVILLE PAUL J SAUSVILLE COLLEEN F 82 OAKES STREET BENNINGTON VT 05201 SPAN # 513-161-10140 SCL CODE: 161 TOTAL PARCEL ACRES 10.95

FOR INCOME TAX PURPOSES

ASSESSED V	ALUE	NONHOMESTEAD
REAL	132,100	132,100
TOTAL TAXABLE VALUE	132,100	132,100
GRAND LIST VALUES	1,321.00	1,321.00
MUNICIPAL	TAXES	EDUCATION TAXES

MUNICIPAL TAXES			EDUCATION TAXES												
TAX RATE NAME	TAX RATE	x GRANI	D LIST =	TAXES	TAX	RATE	NAME		TAX	RATE	x	GRAN	ND LIS	T =	TAXES
Municipal Local Agreement	1.0189 0.0103		321.00=	1,345.94 13.61		OMESTE	AD EDU	CATION		1.4391	L	x1	1,321.0	0=	1,901.05
								erse side calculat				1.			
						Payme	nts	T	OTA	L EDU	CAT	ION	TAX		1,901.05
					1	09/1	10/202			N STA ION N					
					2	12/1	10/202	3	Mi				MMARY Educ		<u> </u>
	TOTAL MUN	ICIPAL	TAX	1,359.55	3	03/1	10/202			TOT	AL	TAX			3,260.60
M	UNICIPAL STA	TE PAYM	ENT		4	05/1	10/202	TOTAI	ST	ATE P	AYM	ENT			
	MUNICIPAL N	ET TAX	DUE					TOT	'AL	NET T	AX	DUE			

#### DETACH THE STUBS BELOW AND RETURN WITH YOUR PAYMENT

#### TOWN OF READSBORO **TAX YEAR** 023-2024

1ST	PAYMENT	DUE								
09/1	09/10/2023									
	WNER NAM	E								
SAUSVILL	E PAUL J									
1	PARCEL II	)								
T18X215.										
AMOUNT										
DUE										
TRUOMA		0.00								
PAID		0.00								
Bal										
Due		,								

#### TOWN OF READSBORO **TAX YEAR** 023-2024

2NE	PAYMENT DUE								
12/10/2023									
	OWNER NAME								
SAUSVII	LLE PAUL J								
	PARCEL ID								
T18X215	5.								
AMOUNT									
DUE									
AMOUNT	0.00								
PAID									
Bal									
Due									

#### TOWN OF READSBORO **TAX YEAR**023-2024

3RI	P	AYMEN	Т	DUE					
03/10/2024									
	OW	NER N	ΑN	Æ					
SAUSVIL	LE	PAUL 3	J						
	P	ARCEL	I	D					
T18X21	5.								
AMOUNT									
DUE									
AMOUNT				0.00					
PAID				0.00					
Bal									
Due									

<b>4</b> TH	PAYMENT	DUE						
05/10/2024								
C	WNER NAM	C						
SAUSVILL	E PAUL J							
	PARCEL II	)						
T18X215.								
TUUOMA								
DUE								
TUUOMA		0.00						
PAID		0.00						
Bal								
Due								









## TOWN OF READSBORO

#### PO BOX 187

#### READSBORO VT 05350 clerk@readsborovt.org (802) 423-5405

Turn over to the new owner if you have sold this property.

 PARCEL ID
 BILL DATE
 TAX YEAR

 T11X500.
 07/18/2023
 2023-2024

TAXES UNPAID AFTER THE DUE DATE ARE DELINQUENT. MAXIMUM INTEREST AS ALLOWED BY LAW WILL BE CHARGED IN ADDITION TO A COLLECTORS FEE OF 8%. YOUR COOPERATION IS GREATLY APPRECIATED.

Description: LAND & DWELLING Location: 1426 BOSLEY HILL RD

TAX BILL

SAYLOR MARTIN R SAYLOR SUSAN G 1426 BOSLEY HILL RD READSBORO VT 05350 HOUSESITE TAX INFORMATION
SPAN # 513-161-10660 SCL CODE: 161
TOTAL PARCEL ACRES 2.10
HOUSESITE VALUE 114,000
HOUSESITE EDUCATION TAX 1,509.02
HOUSESITE MUNICIPAL TAX 1,173.29
HOUSESITE TOTAL TAX 2,682.31

FOR INCOME TAX PURPOSES

ASSESSED V	ALUE		HOMESTEA	D
REAL	114,300		114,300	
TOTAL TAXABLE VALUE	114,300		114,300	
GRAND LIST VALUES	1,143.00		1,143.00	
MUNICIPAL				EDUCATION TAXES
TAX RATE NAME TAX RATE	x GRAND LIST =	TAXES	TAX RATE NAME	TAX RATE x GRAND LIST = TAXES
Municipal 1.0189 Local Agreement 0.0103	x1,143.00= x1,143.00=	1,164.60 11.77	HOMESTEAD EDUCATIO	N 1.3237 x1,143.00= 1,512.9
				se side for education valculation information.
			Payments	TOTAL EDUCATION TAX 1,512.9
			1 09/10/2023	EDUCATION STATE PAYMENT EDUCATION NET TAX DUE
			2 12/10/2023	TAX SUMMARY
				Municipal + Education
			3 03/10/2024	TOTAL TAX 2,689.3
	ICIPAL TAX	1,176.37		TOTAL STATE PAYMENT
MUNICIPAL STA			4 05/10/2024	
MUNICIPAL N	ET TAX DUE			TOTAL NET TAX DUE

#### DETACH THE STUBS BELOW AND RETURN WITH YOUR PAYMENT

# TOWN OF READSBORO TAX YEAR 023-2024

O9/10/2023

OWNER NAME

SAYLOR MARTIN R

PARCEL ID

T11X500.

1111000.	
AMOUNT	
DUE	
TUNOMA	0.00
PAID	0.00
Bal	
\Due	

## TOWN OF READSBORO

TAX YEAR 023-2024

2NE	PAYMENT DUE
12/	10/2023
	OWNER NAME
SAYLOR	MARTIN R
	PARCEL ID
T11X500	).
AMOUNT	
DUE	
AMOUNT	0.00
PAID	0.00
Bal	
Due	

## TOWN OF READSBORO

**TAX YEAR**023-2024

3RI	PAYMENT DUE
03,	/10/2024
	OWNER NAME
SAYLOR	MARTIN R
	PARCEL ID
T11X50	0.
AMOUNT	
DUE	
TRUOMA	0.00
PAID	0.00
Bal	
Due	
-	

# TOWN OF READSBORO TAX YEAR 2023-2024

OS/10/2024

OWNER NAME

SAYLOR MARTIN R

PARCEL ID

T11X500.

AMOUNT
DUE

AMOUNT
PAID

Bal
Due









## TOWN OF READSBORO

#### PO BOX 187

### READSBORO VT 05350 clerk@readsborovt.org (802) 423-5405

Turn over to the new owner if you have sold this property.

4,952.86

 PARCEL ID
 BILL DATE
 TAX YEAR

 T23X150.
 07/18/2023
 2023-2024

TAXES UNPAID AFTER THE DUE DATE ARE DELINQUENT. MAXIMUM INTEREST AS ALLOWED BY LAW WILL BE CHARGED IN ADDITION TO A COLLECTORS FEE OF 8%. YOUR COOPERATION IS GREATLY APPRECIATED.

HOUSESITE TOTAL TAX

Description: LAND & DWELLING Location: 527 KING HILL RD

TAX BILL

SCAIA ALFRED & MARION SCAIA ANN, SCAIA MAE LIFE ESTATE 28C HERITAGE CREST

SOUTHBURY CT 06488

HOUSESITE TAX INFORMATION

SPAN # 513-161-10669 SCL CODE: 161

TOTAL PARCEL ACRES 20.00 HOUSESITE VALUE 210,500

HOUSESITE VALUE 210,500 HOUSESITE EDUCATION TAX 2,786.39

HOUSESITE MUNICIPAL TAX 2,166.47

FOR INCOME TAX PURPOSES

ASSESSED VALUE			HOMESTEA	ND .	
REAL	236,800		236,800		
TOTAL TAXABLE VALUE	236,800		236,800		
GRAND LIST VALUES	2,368.00		2,368.00		
MUNICIPA TAX RATE NAME TAX RA		TAXES	TAX RATE NAME	EDUCATION TAXES TAX RATE * GRAND LIST =	TAXES
Municipal 1.0 Local Agreement 0.0	189 x2,368.00=		HOMESTEAD EDUCATION		3,134.52
				rse side for education calculation information.	
			Payments	TOTAL EDUCATION TAX	3,134.52
			1 09/10/2023	EDUCATION STATE PAYMENT EDUCATION NET TAX DUE	
			2 12/10/2023	TAX SUMMARY Municipal + Educati	on
TOTAL N	MUNICIPAL TAX	2,437.12	3 03/10/2024	TOTAL TAX	5,571.64
	STATE PAYMENT L NET TAX DUE		4 05/10/2024	TOTAL STATE PAYMENT TOTAL NET TAX DUE	

#### DETACH THE STUBS BELOW AND RETURN WITH YOUR PAYMENT

# TOWN OF READSBORO TAX YEAR 023-2024

_	
1ST	PAYMENT DUE
09/1	10/2023
	OWNER NAME
SCAIA AL	FRED & MARION
	PARCEL ID
T23X150.	
AMOUNT	
DUE	
TUOMA	0.00
PAID	0.00
Bal	
Due	

## TOWN OF READSBORO

TAX YEAR 023-2024

2NE	PAYMENT DUE
12/	10/2023
	OWNER NAME
SCAIA A	ALFRED & MARION
	PARCEL ID
T23X150	).
AMOUNT	
DUE	
AMOUNT	0.00
PAID	0.00
Bal	
Due	

# TOWN OF READSBORO TAX YEAR023-2024

3RD PAYMENT DUE

03/10/2024

OWNER NAME

SCAIA ALFRED & MARION

PARCEL ID

T23X150.

AMOUNT
DUE

AMOUNT
PAID

Bal
Due

( 4TH	PAYMENT DUE
05	/10/2024
	WNER NAME
SCAIA AL	FRED & MARION
	PARCEL ID
T23X150	•
AMOUNT	
DUE	
AMOUNT	0.00
PAID	0.00
Bal	
Due	











## TOWN OF READSBORO

### PO BOX 187

### READSBORO VT 05350 clerk@readsborovt.org (802) 423-5405

Turn over to the new owner if you have sold this property.

PARCEL ID	BILL DATE	TAX YEAR
ALPS020.159	07/18/2023	2023-2024

TAXES UNPAID AFTER THE DUE DATE ARE DELINQUENT. MAXIMUM INTEREST AS ALLOWED BY LAW WILL BE CHARGED IN ADDITION TO A COLLECTORS FEE OF 8%. YOUR COOPERATION IS GREATLY APPRECIATED.

Description: LAND

Location: ALPENWALD LANE

TAX BILL

SCHERER RYAN P SCHERER WAYNE D 34 JENNIFER DRIVE HOWELL NJ 07731

SPAN # 513-161-10518 SCL CODE: 161 TOTAL PARCEL ACRES 1.70

FOR INCOME TAX PURPOSES

		1011 111001111 11111 10112 0020
ASSESSED VA	LUE	NONHOMESTEAD
REAL	13,400	13,400
TOTAL TAXABLE VALUE	13,400	13,400
GRAND LIST VALUES	134.00	134.00
MINICIDAL TO	AVEC	EDUCATION TAYES

MUNICIPAL TAXES								E	DUCATIO	N TAXE	S	$\overline{}$
TAX RATE NAME	TAX RATE	x GRAND	LIST =	TAXES	TAX	RATE	NAME	TA	X RATE	x GRA	AND LIST =	TAXES
Municipal Local Agreement	1.0189 0.0103		34.00= 34.00=	136.50 1.38		OMESTE	AD EDU	JCATION	1.4391		x134.00=	192.84
								erse side for calculation				
						Payme	nts	TOTA	AL EDUC	CATION	TAX	192.84
					1	09/	10/202	3 EDUCATION	ON STAT	CE PAY	MENT	
								EDUCA!	TION NE	TAX	DUE	
					2	12/	10/202	:3	Ц	AX SU	JMMARY	
								N	<b>Munici</b>	pal +	- Education	
				137.88	3	03/	10/202	4	TOTA	L TAX		330.72
M	TOTAL MUNI INICIPAL STA			137.00	4			TOTAL S	TATE PA	AYMENT		
	MUNICIPAL SIA.				4	05/	10/202		NET TA	אוזת א	:	
_	MONICIPAL NE	II IAA D	05					TOTAL		DOL	•	

#### DETACH THE STUBS BELOW AND RETURN WITH YOUR PAYMENT

#### TOWN OF READSBORO **TAX YEAR** 023-2024

1ST PAYMENT DUE 09/10/2023 OWNER NAME SCHERER RYAN P PARCEL ID ALPS020.159 AMOUNT DUE THUUNA 0.00 PAID Bal

# TOWN OF READSBORO

**TAX YEAR** 023-2024

2NE	PAYMENT DUE
12/	10/2023
	OWNER NAME
SCHERE	R RYAN P
	PARCEL ID
ALPS020	0.159
AMOUNT	
DUE	
AMOUNT	0.00
PAID	
Bal	
Due	

#### TOWN OF READSBORO **TAX YEAR**023-2024

3RI	PAYMEN	T DUE
03.	/10/2024	1
	OWNER N	IAME
SCHERER	RYAN P	
	PARCEL	ID
ALPS02	0.159	
AMOUNT		
DUE		
AMOUNT		0.00
PAID		0.00
Bal		
Due		

### TOWN OF READSBORO **TAX YEAR** 2023-2024

<b>4</b> TH	PAYMENT	DUE
05	/10/2024	
C	WNER NAM	E
SCHERER	RYAN P	
	PARCEL I	D
ALPS020	.159	
TRUOMA		
DUE		
THUUMA		0.00
PAID		0.00
Bal		
Due		



Due





## TOWN OF READSBORO

### PO BOX 187

#### READSBORO VT 05350 clerk@readsborovt.org (802) 423-5405

Turn over to the new owner if you have sold this property.

PARCEL ID BILL DATE TAX YEAR T06X260. 07/18/2023 2023-2024

TAXES UNPAID AFTER THE DUE DATE ARE DELINQUENT. MAXIMUM INTEREST AS ALLOWED BY LAW WILL BE CHARGED IN ADDITION TO A COLLECTORS FEE OF 8%. YOUR COOPERATION IS GREATLY APPRECIATED.

Description: LAND & DWELLING

TAX BILL

Location: 904 CASE LANE

SCHIEL BRIAN 5 PHEASANT LANE LLOYD HARBOR NY 11743 SPAN # 513-161-10136 SCL CODE: 161 TOTAL PARCEL ACRES 46.50

FOR INCOME TAX PURPOSES

ASSESSED V	ALUE	NONHOMESTEAD
REAL	310,200	310,200
EXEMPTION		
LAND USE	33,900	33 <b>,</b> 900
TOTAL TAXABLE VALUE	276,300	276,300
GRAND LIST VALUES	2,763.00	2,763.00

(	VALUES	,	, 05.00									_	,	• 0 0	
	MUNICIPAL	TAXES							ED	UCATIO	N T	AXES			
TAX RATE NAME	TAX RATE	x GRANI	LIST =	TAXES	TAX	RATE	NAME		TAX	RATE	x	GRAND	LIST	=	TAXES
Municipal Local Agreement	1.0189 0.0103		763.00= 763.00=	2,815.19 28.46		OMESTE	AD EDU	CATION		1.4391		x2,	763.00	=	3,976.23
								erse side calculat				•			
						Payme				L EDU					3,976.23
					1	09/	10/202			N STA					
					2	12/	10/202	3	-			SUM			•
					3	N3 /	10/202	1	M	unici	-		Educa		
	TOTAL MUN	ICIPAL	TAX	2,843.65		03/	10,202	1		TOTA	AL I	'AX			6,819.88
М	UNICIPAL STA	ATE PAYM	ENT		4	05/	10/202	TOTA	L ST	ATE P	AYMI	ENT			
	MUNICIPAL N	ET TAX	DUE			007	,	l l	ral :	NET T	AX I	DUE			

#### DETACH THE STUBS BELOW AND RETURN WITH YOUR PAYMENT

#### TOWN OF READSBORO **TAX YEAR** 023-2024

1ST	PAYMENT DUE
09/1	10/2023
(	OWNER NAME
SCHIEL B	RIAN
	PARCEL ID
T06X260.	
AMOUNT	
DUE	
AMOUNT	0.00
PAID	0.00
Bal	
Due	,

# TOWN OF READSBORO

**TAX YEAR** 023-2024

2NE	PAYMENT DUE
12/	10/2023
	OWNER NAME
SCHIEL	BRIAN
	PARCEL ID
T06X260	).
AMOUNT	
DUE	
TRUOMA	0.00
PAID	0.00
Bal	
Due	

#### TOWN OF READSBORO **TAX YEAR**023-2024

3RI	PAYMENT DUE
03.	/10/2024
	OWNER NAME
SCHIEL	BRIAN
	PARCEL ID
T06X26	0.
AMOUNT	
DUE	
AMOUNT	0.00
PAID	0.00
Bal	
Due	

<b>4</b> TH	PAYMENT DUE						
05/10/2024							
C	WNER NAME						
SCHIEL B	RIAN						
	PARCEL ID						
T06X260.	,						
TRUOMA							
DUE							
AMOUNT	0.00						
PAID	0.00						
Bal							
Due							









## TOWN OF READSBORO

### PO BOX 187

### READSBORO VT 05350 clerk@readsborovt.org (802) 423-5405

Turn over to the new owner if you have sold this property.

PARCEL ID BILL DATE TAX YEAR T04X600. 07/18/2023 2023-2024

TAXES UNPAID AFTER THE DUE DATE ARE DELINQUENT. MAXIMUM INTEREST AS ALLOWED BY LAW WILL BE CHARGED IN ADDITION TO A COLLECTORS FEE OF 8%. YOUR COOPERATION IS GREATLY APPRECIATED.

Description: LAND & CAMP Location: 2197 HOWE POND RD

TAX BILL

SCHMID JEREMY J SCHMID ZACHARY R 27 GLEN VALLEY DRIVE NORTH CAMBRIDGE VT 05444 SPAN # 513-161-10676 SCL CODE: 161 TOTAL PARCEL ACRES 15.05

FOR INCOME TAX PURPOSES

ASSESSED V	ALUE	NONHOMESTEAD
REAL	119,600	119,600
TOTAL TAXABLE VALUE	119,600	119,600
GRAND LIST VALUES	1,196.00	1,196.00
MUNICIPAL	TAXES	EDUCATION TAXES

	MUNICIPAL T	AVEC			_			771	OUCATIO	NT MAVE		$\overline{}$
, ,,,,,,,,,,,,,,,,,,,,,,,,,,,,,,,,,,,,			T.T.C.M	MAYEG	mav	D3.00	37334E					
TAX RATE NAME	TAX RATE	x GRAND	LIST =	TAXES	TAX	RATE	NAME	TAX	RATE	X GRAI	ND LIST	= TAXES
Municipal	1.0189	x1,1	96.00=	1,218.60								
Local Agreement	0.0103	x1,1	96.00=	12.32	NONH	OMESTE	AD EDU	JCATION	1.4391	x	1,196.00=	1,721.16
								erse side for				
						ta	x rate	e calculation	informat	ion.		
						_			T EDITO	13 III C 11	mav	1,721.16
						Payme	nts		L EDUC			1, /21.10
					1	09/	10/202	EDUCATIO	ON STAI	E PAY	MENT	
								EDUCAT	ION NE	TAX	DUE	
					2	12/	10/202	:3	11	AX SU	MMARY	
								M	unici	pal +	Educa	tion
					3	03/	10/202	2.4	тота	L TAX		2,952.08
	TOTAL MUNI	CIPAL T	AX	1,230.92								2,332.00
M	UNICIPAL STAT	TE PAYME	NT		4	05/	10/202	TOTAL ST	TATE PA	AYMENT		
	MUNICIPAL NE	TAX D	UE			007	,	TOTAL	NET TA	X DUE		
		D	<u>-</u>					30000				

#### DETACH THE STUBS BELOW AND RETURN WITH YOUR PAYMENT

#### TOWN OF READSBORO **TAX YEAR** 023-2024

1ST PAYMENT DUE 09/10/2023 OWNER NAME SCHMID JEREMY J PARCEL ID T04X600. TUUOMA DUE THUUNA 0.00 PAID Bal Due

#### TOWN OF READSBORO **TAX YEAR** 023-2024

2NE	PAYMENT DUE							
12/	12/10/2023							
	OWNER NAME							
SCHMID	JEREMY J							
	PARCEL ID							
T04X600	).							
AMOUNT								
DUE								
TRUOMA	0.00							
PAID								
Bal								
Due								

#### TOWN OF READSBORO **TAX YEAR**023-2024

3RI	PAYM	ENT	DUE	
03.	/10/20	24		
	OWNER	NAM	Œ	
SCHMID	JEREMY (	J		
	PARCE	LI	D	
T04X60	0.			
AMOUNT				
DUE				
AMOUNT			0.00	
PAID			0.00	
Bal				
Due				ر
				_

4TH	PAY	MEN'	DUE			
05/10/2024						
C	WNER	NAI	ME			
SCHMID J	EREMY	J				
	PARC	EL ]	[D			
T04X600.						
AMOUNT						
DUE						
AMOUNT			0.00			
PAID			0.00			
Bal						
Due						











## TOWN OF READSBORO

## PO BOX 187

### READSBORO VT 05350 clerk@readsborovt.org (802) 423-5405

Turn over to the new owner if you have sold this property.

PARCEL ID	BILL DATE	TAX YEAR
T22X250.	07/18/2023	2023-2024
(		1

TAXES UNPAID AFTER THE DUE DATE ARE DELINQUENT. MAXIMUM INTEREST AS ALLOWED BY LAW WILL BE CHARGED IN ADDITION TO A COLLECTORS FEE OF 8%. YOUR COOPERATION IS GREATLY APPRECIATED.

Description: LAND Location: PHELPS LANE

TAX BILL

SCHMIDT BARBARA CANALE 1244 PHELPS LN

READSBORO VT 05350

 SPAN # 513-161-10677
 SCL CODE: 161

 TOTAL PARCEL ACRES
 36.00

FOR INCOME TAX PURPOSES

ASSESSED V	/ALUE		NONHOMESTEAD
REAL	55,200		55,200
MOMAT MANADIE MATUE			55,000
TOTAL TAXABLE VALUE	55,200		55,200
GRAND LIST VALUES	552.00		552.00
MUNICIPAL	TAXES		EDUCATION TAXES
ייבע אמייב אמאיב ייבע אמייב	Y CRAND TITET =	TAYES TAY BATE I	NAME TAY DATE V CDAND T.TST = TAYES

MUNICIPAL TAXES						EDUCATION TAXES
TAX RATE NAME	TAX RATE x (	GRAND LIST =	TAXES	TAX RATE	NAME	
Municipal Local Agreement	1.0189 0.0103	x552.00= x552.00=	562.41 5.69	NONHOMEST	EAD EDU	UCATION 1.4391 x552.00= 794.38
						verse side for education e calculation information.
				Paym	ents	TOTAL EDUCATION TAX 794.38
				1 09,	10/202	EDUCATION STATE PAYMENT EDUCATION NET TAX DUE
				2 12,	10/202	
				3 03	10/202	Municipal + Education
	TOTAL MUNICI	PAL TAX	568.10	5 05,	10/202	TOTAL TAX 1,362.48
MU	NICIPAL STATE	PAYMENT		4 05,	10/202	
	MUNICIPAL NET	FAX DUE				TOTAL NET TAX DUE

#### DETACH THE STUBS BELOW AND RETURN WITH YOUR PAYMENT

# TOWN OF READSBORO TAX YEAR 023-2024

1ST	PAYMENT DUE
09/2	10/2023
(	OWNER NAME
SCHMIDT	BARBARA CANALE
	PARCEL ID
T22X250.	
AMOUNT	
DUE	
THUOMA	0.00
PAID	0.00
Bal	
Due	,

# TOWN OF READSBORO TAX YEAR 023-2024

2NE	PAYMENT DUE				
12/	12/10/2023				
	OWNER NAME				
SCHMID	I BARBARA CANALE				
	PARCEL ID				
T22X250.					
AMOUNT					
DUE					
TRUOMA	0.00				
PAID	0:00				
Bal					
Due					

# TOWN OF READSBORO TAX YEAR023-2024

3RI	PAYMENT DUE			
03,	/10/2024			
	OWNER NAME			
SCHMIDT	BARBARA CANALE			
	PARCEL ID			
T22X25	T22X250.			
AMOUNT				
DUE				
AMOUNT	0.00			
PAID	0.00			
Bal				
Due				

<b>4</b> TH	PAYMENT DUE
05.	/10/2024
C	WNER NAME
SCHMIDT	BARBARA CANALE
	PARCEL ID
T22X250.	
AMOUNT	
DUE	
AMOUNT	0.00
PAID	0.00
Bal	
Due	









## TOWN OF READSBORO

#### PO BOX 187

#### READSBORO VT 05350 clerk@readsborovt.org (802) 423-5405

Turn over to the new owner if you have sold this property.

PARCEL ID BILL DATE TAX YEAR VGLN604. 07/18/2023 2023-2024

TAXES UNPAID AFTER THE DUE DATE ARE DELINQUENT. MAXIMUM INTEREST AS ALLOWED BY LAW WILL BE CHARGED IN ADDITION TO A COLLECTORS FEE OF 8%. YOUR COOPERATION IS GREATLY APPRECIATED.

Description: LAND & DWELLING

TAX BILL

Location: 106 GLEN AVE

SCHOFIELD CHRISTOPHER SCHOFIELD ELAINE 103 GLEN AVE

READSBORO VT 05350

HOUSESITE TAX INFORMATION

SPAN # 513-161-10290 SCL CODE: 161

TOTAL PARCEL ACRES 0.45 HOUSESITE VALUE

129,500 HOUSESITE EDUCATION TAX 1,714.19

HOUSESITE MUNICIPAL TAX 1,332.81 HOUSESITE TOTAL TAX 3,047.00

FOR INCOME TAX PURPOSES

				TON INCOME TAX TONIOSES
ASSESSED	VALUE	2	HOMESTEAD	
REAL		129 <b>,</b> 500	129,500	
EXEMPTION				
VETERANS		40,000	 40,000	
TOTAL TAXABLE VALUE		89,500	89,500	
GRAND LIST VALUES		895.00	895.00	
MUNTCTPA	T. TAXES	3		EDUCATION TAXES

MUNICIPAL TAXES								ED	UCATIO	N TAXE	S	
TAX RATE NAME	TAX RATE	x GRAND	LIST =	TAXES	TAX	RATE	NAME	TAX	RATE	x GRA	ND LIST	= TAXES
Municipal Local Agreement	1.0189 0.0103		95.00= 95.00=	911.91 9.22		STEAD	EDUCAT	TION	1.3237		x895.00=	1,184.71
								verse side for e calculation i				
						Payme	nts	TOTA	L EDUC	ATION	TAX	1,184.71
					1	09/	10/202	EDUCATION EDUCAT				
					2	12/	10/202				MMARY	
					3	03/	10/202			pal - L TAX	- Educa	2,105.84
	TOTAL MUNI			921.13				TOTAL ST				2,103.04
M	UNICIPAL STAT				4	05/	10/202	24				
	MUNICIPAL NE	T TAX D	UE					TOTAL 1	NET TA	X DUE	i	

#### DETACH THE STUBS BELOW AND RETURN WITH YOUR PAYMENT

#### TOWN OF READSBORO **TAX YEAR** 023-2024

1ST	PAYMENT DUE			
09/1	09/10/2023			
(	OWNER NAME			
SCHOFIEL	D CHRISTOPHER			
:	PARCEL ID			
VGLN604.				
AMOUNT				
DUE				
TUNOMA	0.00			
PAID	0.00			
Bal				
Due				

#### TOWN OF READSBORO TAX YEAR 023-2024

PAYMENT DUE			
10/2023			
OWNER NAME			
ELD CHRISTOPHER			
PARCEL ID			
VGLN604.			
0.00			

#### TOWN OF READSBORO **TAX YEAR**023-2024

(3RI	PAYMENT DUE
03,	/10/2024
	OWNER NAME
SCHOFIE	LD CHRISTOPHER
	PARCEL ID
VGLN60	4.
AMOUNT	
DUE	
AMOUNT	0.00
PAID	0.00
Bal	
Due	

<b>4</b> TH	PAYMENT DUE				
05/10/2024					
C	WNER NAME				
SCHOFIEL	D CHRISTOPHER				
	PARCEL ID				
VGLN604.	,				
TRUOMA					
DUE					
AMOUNT	0.00				
PAID	0.00				
Bal					
Due					









# TOWN OF READSBORO

#### PO BOX 187

### READSBORO VT 05350 clerk@readsborovt.org (802) 423-5405

Turn over to the new owner if you have sold this property.

PARCEL ID BILL DATE | TAX YEAR VDP0805. 07/18/2023 2023-2024

TAXES UNPAID AFTER THE DUE DATE ARE DELINQUENT. MAXIMUM INTEREST AS ALLOWED BY LAW WILL BE CHARGED IN ADDITION TO A COLLECTORS FEE OF 8%. YOUR COOPERATION IS GREATLY APPRECIATED.

Description: LAND & DWELLING

TAX BILL

Location: 101 DEPOT ST

SCOTT DEAN SCOTT DAWN 101 DEPOT STREET READSBORO VT 05350 HOUSESITE TAX INFORMATION

SPAN # 513-161-10379 SCL CODE: 161 0.33

TOTAL PARCEL ACRES HOUSESITE VALUE 97,700

HOUSESITE EDUCATION TAX 1,293.25 HOUSESITE MUNICIPAL TAX 1,005.51

HOUSESITE TOTAL TAX 2,298.76 FOR INCOME TAX PURPOSES

	ASSESSED VALU	JE		HOMESTEA	D	
REAL		97,700		97,700		
TOTAL TAXABLE	VALUE	97,700		97 <b>,</b> 700		
GRAND LIST	VALUES	977.00		977.00		
TAX RATE NAME	MUNICIPAL TAX TAX RATE x	ES GRAND LIST =	TAXES	TAX RATE NAME	EDUCATION TAXES TAX RATE x GRAND LIST =	TAXES
Municipal Local Agreement	1.0189 0.0103	x977.00= x977.00=	995.45 10.06	HOMESTEAD EDUCATIO	N 1.3237 x977.00=	1,293.25
					se side for education alculation information.	
				Payments	TOTAL EDUCATION TAX	1,293.25
				1 09/10/2023	EDUCATION STATE PAYMENT EDUCATION NET TAX DUE	
				2 12/10/2023	TAX SUMMARY Municipal + Educati	on
14	TOTAL MUNIC		1,005.51	3 03/10/2024	TOTAL TAX TOTAL STATE PAYMENT	2,298.76
	MUNICIPAL STATE			4 05/10/2024	TOTAL NET TAX DUE	

#### DETACH THE STUBS BELOW AND RETURN WITH YOUR PAYMENT

#### TOWN OF READSBORO **TAX YEAR** 023-2024

1ST	PAYMENT	DUE		
09/	10/2023			
(	OWNER NAM	Œ		
SCOTT DE	AN			
	PARCEL II	<u> </u>		
VDP0805.				
AMOUNT				
DUE				
TUNOMA		0.00		
PAID		0.00		
Bal				
Due		)		

#### TOWN OF READSBORO TAX YEAR 023-2024

2NI	PAYMENT DUE				
12/	12/10/2023				
	OWNER NAME				
SCOTT I	DEAN				
	PARCEL ID				
VDP080!	VDP0805.				
AMOUNT					
DUE					
THUUMA	0.00				
PAID	0.00				
Bal					
Due	<i>,</i>				

#### TOWN OF READSBORO TAX YEAR023-2024

3RI	PAYMENT DUE	
03/10/2024		
OWNER NAME		
SCOTT DEAN		
PARCEL ID		
VDP0805.		
AMOUNT		
DUE		
AMOUNT	0.00	
PAID	0.00	
Bal		
Due		

<b>4</b> TH	PAYMEN	T DUE	
05/10/2024			
OWNER NAME			
SCOTT DE	AN		
PARCEL ID			
VDP0805.			
AMOUNT			
DUE			
AMOUNT		0.00	
PAID		0.00	
Bal	·		
Due			











## TOWN OF READSBORO

### PO BOX 187

### READSBORO VT 05350 clerk@readsborovt.org (802) 423-5405

Turn over to the new owner if you have sold this property.

BILL DATE	TAX YEAR
07/18/2023	2023-2024
	<b>BILL DATE</b> 07/18/2023

TAXES UNPAID AFTER THE DUE DATE ARE DELINQUENT. MAXIMUM INTEREST AS ALLOWED BY LAW WILL BE CHARGED IN ADDITION TO A COLLECTORS FEE OF 8%. YOUR COOPERATION IS GREATLY APPRECIATED.

Description: LAND & CAMP

TAX BILL

Location: 479 JOHNNY CAKE HILL LN

BOX 21

SCOTT ROBERT SCOTT DEAN, SCOTT LEE, PARKER HEIDI

READSBORO VT 05350

 SPAN # 513-161-10678
 SCL CODE: 161

 TOTAL PARCEL ACRES
 11.60

FOR INCOME TAX PURPOSES

		TON THOOLE THE TONE OFFE
ASSESSED V	NONHOMESTEAD	
REAL	49,100	49,100
TOTAL TAXABLE VALUE	49,100	49,100
GRAND LIST VALUES	491.00	491.00

MUNICIPAL TAXES					,	•		EDUC	CATIO	1 TAXE	S	•	_	
TAX RATE NAME	TAX RATE	x GRAND	LIST =	TAXES	TAX	RATE	NAME		TAX R	ATE	x GRA	ND LIST	= TAX	KES
Municipal Local Agreement	1.0189 0.0103		91.00= 91.00=	500.26 5.06		OMESTE	AD EDU	CATION	1	.4391		x491.00	= 706	6.60
								erse side calculat:						
						Payme	nts	T	OTAL	EDUC	ATION	TAX	706	.60
					1		10/202	3 EDUCA	MOITA	STAT	E PAY	MENT		
								EDU	CATIC	N NE	T TAX	DUE		
					2	12/	10/202	3		לָּנוּנ	AX SU	MMARY		
									Mur	nici	pal +	Educa	ation	
	MOM31 MINI	CIDAL M	13.9	505.32	3	03/	10/202	4		TOTA	L TAX		1,211	. 92
M	TOTAL MUNI 'UNICIPAL STA			303.32				TOTAL	STAT	E PA	YMENT	!		
P	MUNICIPAL SIA				4	05/	10/202		'AL NE	.т та	אוזם א	!		
	MONICIPAL NE	II IAA D	-OE					101						

#### DETACH THE STUBS BELOW AND RETURN WITH YOUR PAYMENT

## TOWN OF READSBORO TAX YEAR 023-2024

1ST	PAYMENT	DUE
09/1	10/2023	
(	OWNER NAM	Æ
SCOTT RO	BERT	
:	PARCEL II	)
T37X750.		
AMOUNT		
DUE		
TOUOMA		0.00
PAID		
Bal		
Due		

## TOWN OF READSBORO TAX YEAR 023-2024

2NE	PAYMENT DUE
12/	10/2023
	OWNER NAME
SCOTT I	ROBERT
	PARCEL ID
T37X750	0.
AMOUNT	
DUE	
AMOUNT	0.00
PAID	0.00
Bal	
Due	_

## TOWN OF READSBORO TAX YEAR023-2024

3RI	PAYMENT DUE
03.	/10/2024
	OWNER NAME
SCOTT R	OBERT
	PARCEL ID
T37X75	0.
AMOUNT	
DUE	
AMOUNT	0.00
PAID	0.00
Bal	
Due	

## TOWN OF READSBORO TAX YEAR 2023-2024

<b>4</b> TH	PAYMENT DUE						
05,	05/10/2024						
C	WNER NAME						
SCOTT RO	BERT						
	PARCEL ID						
T37X750.							
THUUMA							
DUE							
TUUOMA	0.00						
PAID	0.00						
Bal							
Due							









## TOWN OF READSBORO

#### PO BOX 187

### READSBORO VT 05350 clerk@readsborovt.org (802) 423-5405

Turn over to the new owner if you have sold this property.

PARCEL ID BILL DATE TAX YEAR VTNL031. 07/18/2023 2023-2024

TAXES UNPAID AFTER THE DUE DATE ARE DELINQUENT. MAXIMUM INTEREST AS ALLOWED BY LAW WILL BE CHARGED IN ADDITION TO A COLLECTORS FEE OF 8%. YOUR COOPERATION IS GREATLY APPRECIATED.

Description: LAND & DWELLING

TAX BILL

Location: 231 TUNNEL ST

SCOTT ROBERT D SCOTT CHERYL A, PO BOX 21 READSBRO VT 05350

HOUSESITE TAX INFORMATION SPAN # 513-161-10679 SCL CODE: 161

0.93 TOTAL PARCEL ACRES HOUSESITE VALUE 139,100

HOUSESITE EDUCATION TAX 1,841.27 HOUSESITE MUNICIPAL TAX 1,431.61 HOUSESITE TOTAL TAX 3,272.88

FOR INCOME TAX PURPOSES

	ASSESSED VA	LUE		HOMESTE	AD			
REAL		139,100		139,100				
TOTAL TAXABLE	VALUE	139,100		139,100				
GRAND LIST	VALUES	1,391.00		1,391.00				
	MUNICIPAL T	AXES			ED	UCATION	TAXES	
TAX RATE NAME	TAX RATE	x GRAND LIST =	TAXES	TAX RATE NAME	TAX	RATE	x GRAND LIST =	TAXES
Municipal Local Agreement	1.0189 0.0103	x1,391.00= x1,391.00=	1,417.28 14.33	HOMESTEAD EDUCATI	ION	1.3237	x1,391.00=	1,841.27
					rse side for calculation i			
				Payments	TOTA	L EDUC	ATION TAX	1,841.27
				1 09/10/2023			E PAYMENT F TAX DUE	
				2 12/10/2023			X SUMMARY al + Educati	on
	TOTAL MUN	CIPAL TAX	1,431.61	3 03/10/2024		TOTAL		3,272.88
M	JNICIPAL STA	TE PAYMENT		4 05/10/2024	TOTAL ST	ATE PA	YMENT	
	MUNICIPAL N	TAX DUE		33/10/2021	TOTAL	NET TAX	K DUE	
	DE	TACH THE STUBS	BELOW AND	RETURN WITH YO	OUR PAYMEN'	r		

#### TOWN OF READSBORO **TAX YEAR** 023-2024

1ST	PAYMENT	DUE
09/2	10/2023	
(	OWNER NAM	Æ
SCOTT RO	BERT D	
	PARCEL II	)
VTNL031.		
AMOUNT		
DUE		
TUUOMA		0.00
PAID		0.00
Bal		
Due		

#### TOWN OF READSBORO **TAX YEAR** 023-2024

2ND PAYMENT DUE 12/10/2023 OWNER NAME SCOTT ROBERT D PARCEL ID VTNL031. AMOUNT DUE THUUMA 0.00 PAID Bal

#### TOWN OF READSBORO **TAX YEAR**023-2024

3RI	PAYMENT DUE
03.	/10/2024
	OWNER NAME
SCOTT R	OBERT D
	PARCEL ID
VTNL03	1.
AMOUNT	
DUE	
AMOUNT	0.00
PAID	0.00
Bal	
Due	

#### TOWN OF READSBORO **TAX YEAR** 2023-2024

<b>4</b> TH	PAYMENT	DUE				
05/10/2024						
C	WNER NAM	C				
SCOTT RO	BERT D					
	PARCEL II	)				
VTNL031						
AMOUNT						
DUE						
AMOUNT		0.00				
PAID		0.00				
Bal						
Due						





Due





## TOWN OF READSBORO

#### PO BOX 187

### READSBORO VT 05350 clerk@readsborovt.org (802) 423-5405

Turn over to the new owner if you have sold this property.

PARCEL ID	BILL DATE	TAX YEAR
T01X860.	07/18/2023	2023-2024

TAXES UNPAID AFTER THE DUE DATE ARE DELINQUENT. MAXIMUM INTEREST AS ALLOWED BY LAW WILL BE CHARGED IN ADDITION TO A COLLECTORS FEE OF 8%. YOUR COOPERATION IS GREATLY APPRECIATED.

Description: LAND & DWELLING Location: 1583 VT ROUTE 100

TAX BILL

SCOTTI III ANTHONY V SCOTTI LAURIE ANN 258 OAKLAND ST BRISTOL CT 06010

SPAN # 513-161-10193 SCL CODE: 161 TOTAL PARCEL ACRES 1.30

FOR INCOME TAX PURPOSES

ASSESSED V	ALUE	NONHOMESTEAD
REAL	104,900	104,900
TOTAL TAXABLE VALUE	104,900	104,900
GRAND LIST VALUES	1,049.00	1,049.00
MIINTCTPAT.	TAXES	EDUCATION TAXES

$\succeq$	MUNICIPAL T	AXES						ED	UCATIO	N TAXE	S		$\longrightarrow$
TAX RATE NAME	TAX RATE	x GRAND	LIST =	TAXES	TAX	RATE	NAME		RATE		ND LIST	· =	TAXES
Municipal Local Agreement	1.0189 0.0103		49.00= 49.00=	1,068.82 10.80		OMESTE.	AD EDU	JCATION	1.4391	х	1,049.00	)= 1	,509.62
								verse side for e calculation i					
						Payme	nts	TOTA	L EDUC	ATION	TAX	1,	509.62
					1	09/	10/202	EDUCATION EDUCAT					
					2	12/	10/202	:3	ψ	AX SU	MMARY		
					3	03/	10/202				Educ		
	TOTAL MUNI	CIPAL T	AX	1,079.62	5	557.	10,202			L TAX		2,5	589.24
M	JNICIPAL STAT MUNICIPAL NE				4	05/	10/202	TOTAL ST					
	MONICIPAL NE	II IAA D	011					101111			!		

#### DETACH THE STUBS BELOW AND RETURN WITH YOUR PAYMENT

#### TOWN OF READSBORO **TAX YEAR** 023-2024

1ST PAYMENT DUE 09/10/2023 OWNER NAME SCOTTI III ANTHONY V PARCEL ID T01X860. TUUOMA DUE THUUNA 0.00 PAID Bal Due

#### TOWN OF READSBORO **TAX YEAR** 023-2024

2NE	PAYMENT DUE				
12/10/2023					
	OWNER NAME				
SCOTTI	III ANTHONY V				
	PARCEL ID				
T01X860	).				
AMOUNT					
DUE					
AMOUNT	0.00				
PAID					
Bal					
Due					

#### TOWN OF READSBORO **TAX YEAR**023-2024

3RI	P	AYMEN	Т	DUE
03,	/10	/2024		
	OWI	NER N	AM	E
SCOTTI	III	ANTHON	1Y	V
	PA	RCEL	II	)
T01X86	0.			
AMOUNT				
DUE				
AMOUNT				0.00
PAID				0.00
Bal				
Due				

<b>4</b> TH	PAYMENT	DUE `	١
05.	/10/2024		-
C	WNER NAM	<u>c</u>	
SCOTTI I	II ANTHONY	V	
	PARCEL II	)	
T01X860.	,		
AMOUNT			
DUE			
AMOUNT		0.00	
PAID		0.00	
Bal			
Due			,











## TOWN OF READSBORO

### PO BOX 187

### READSBORO VT 05350 clerk@readsborovt.org (802) 423-5405

Turn over to the new owner if you have sold this property.

PARCEL ID	BILL DATE	TAX YEAR
VTNL045.	07/18/2023	2023-2024

TAXES UNPAID AFTER THE DUE DATE ARE DELINQUENT. MAXIMUM INTEREST AS ALLOWED BY LAW WILL BE CHARGED IN ADDITION TO A COLLECTORS FEE OF 8%. YOUR COOPERATION IS GREATLY APPRECIATED.

Description: LAND & DWELLING

TAX BILL

Location: 313 TUNNEL ST

SEARS DENISE 313 TUNNEL ST

READSBORO VT. 05350

 SPAN # 513-161-10552
 SCL CODE: 161

 TOTAL PARCEL ACRES
 0.88

FOR INCOME TAX PURPOSES

ASSESSED VA	LUE	NONHOMESTEAD
REAL	115,200	115,200
TOTAL TAXABLE VALUE	115,200	115,200
GRAND LIST VALUES	1,152.00	1,152.00
MUNICIPAL T	AXES	EDUCATION TAXES

	MUNICIPAL T	N V T C						ा	TICATITO	N TAXES	,	
TAX RATE NAME	TAX RATE	x GRAND	LIST =	TAXES	TAX	RATE	NAME		RATE		ND LIST	= TAXES
Municipal Local Agreement	1.0189	x1,1	52.00= 52.00=	1,173.77				JCATION	1.4391		1,152.00=	
								erse side for calculation				
						Payme	nts	TOTA	L EDUC	CATION	TAX	1,657.84
					1	09/	10/202	EDUCATION EDUCATION				
					2	12/	10/202	:3	11	AX SUI	MMARY	
					3	03/	10/202				Educa	
	TOTAL MUNI	CIPAL T	AX	1,185.64			,			L TAX		2,843.48
M	UNICIPAL STAT MUNICIPAL NE				4	05/	10/202	TOTAL ST				
	MONICIPAL NE	II IAA D	OE.					TOTAL	IF	2. DOE		

#### DETACH THE STUBS BELOW AND RETURN WITH YOUR PAYMENT

## TOWN OF READSBORO TAX YEAR 023-2024

		_
1ST_	PAYMENT DUE	
09/1	10/2023	
(	OWNER NAME	
SEARS DE	NISE	
	PARCEL ID	
VTNL045.		
AMOUNT		
DUE		
TUUOMA	0.00	
PAID	0.00	
Bal		
Due		

## TOWN OF READSBORO TAX YEAR 023-2024

PAYMENT DUE
10/2023
OWNER NAME
DENISE
PARCEL ID
5.
0.00
0:00
,

## TOWN OF READSBORO TAX YEAR023-2024

3RI	PAYMENT DUE				
03/10/2024					
	OWNER NAME				
SEARS D	ENISE				
	PARCEL ID				
VTNL04	5.				
AMOUNT					
DUE					
AMOUNT	0.00				
PAID	0.00				
Bal					
Due					

<b>4</b> TH	PAYMENT	DUE
05	/10/2024	
0	WNER NAM	E
SEARS DE	NISE	
	PARCEL I	D
VTNL045		
AMOUNT		
DUE		
AMOUNT		0.00
PAID		0.00
Bal		•
Due		









## TOWN OF READSBORO

#### PO BOX 187

#### READSBORO VT 05350 clerk@readsborovt.org (802) 423-5405

Turn over to the new owner if you have sold this property.

PARCEL ID BILL DATE TAX YEAR VGLN606. 07/18/2023 2023-2024

TAXES UNPAID AFTER THE DUE DATE ARE DELINQUENT. MAXIMUM INTEREST AS ALLOWED BY LAW WILL BE CHARGED IN ADDITION TO A COLLECTORS FEE OF 8%. YOUR COOPERATION IS GREATLY APPRECIATED.

Description: LAND & DWELLING

TAX BILL

Location: 152 GLEN AVE

SHAW, JR TIMOTHY J 133 STRONG AVE

PITTSFIELD MA 01201

HOUSESITE TAX INFORMATION

SPAN # 513-161-10249 SCL CODE: 161

0.28 TOTAL PARCEL ACRES HOUSESITE VALUE 123,400

HOUSESITE EDUCATION TAX 1,633.45 HOUSESITE MUNICIPAL TAX

1,270.03 HOUSESITE TOTAL TAX 2,903.48

FOR INCOME TAX PURPOSES

ASSESSED VALUE			HOMESTEA	D.		
REAL	123,400		123,400			
TOTAL TAXABLE VALUE	123,400		123,400			
GRAND LIST VALUES	1,234.00		1,234.00			
MUNICIPAL TAX RATE NAME TAX RAT		TAXES	TAX RATE NAME	EDUCA TAX RA	TION TAXES TE x GRAND LIST =	TAXES
Municipal 1.018 Local Agreement 0.010	•	1,257.32 12.71	HOMESTEAD EDUCATION	DN 1.3	x1,234.00=	1,633.45
				se side for edu alculation info		
			Payments	TOTAL E	DUCATION TAX	1,633.45
			1 09/10/2023		STATE PAYMENT NET TAX DUE	
			2 12/10/2023	Mun	TAX SUMMARY cipal + Educat:	on
TOTAL MI	UNICIPAL TAX	1,270.03	3 03/10/2024		OTAL TAX	2,903.48
	TATE PAYMENT		4 05/10/2024	TOTAL STATE	PAYMENT	
MUNICIPAL	NET TAX DUE			TOTAL NET	TAX DUE	

#### TOWN OF READSBORO **TAX YEAR** 023-2024

1ST	PAYMENT	DUE
09/1	10/2023	
(	WNER NAM	E
SHAW, JR	TIMOTHY J	
]	PARCEL II	)
VGLN606.		
AMOUNT		
DUE		
TRUOMA		0.00
PAID		0.00
Bal		
Due		

## TOWN OF READSBORO

**TAX YEAR** 023-2024

2NE	PAYMENT DUE							
12/	12/10/2023							
	OWNER NAME							
SHAW,	JR TIMOTHY J							
	PARCEL ID							
VGLN60	5.							
AMOUNT								
DUE								
TRUOMA	0.00							
PAID	0.00							
Bal								
Due								

#### TOWN OF READSBORO **TAX YEAR**023-2024

3RI	PAYME	NT DUE					
03/10/2024							
OWNER NAME							
SHAW, J	R TIMOTH	YЈ					
	PARCEL	LID					
VGLN60	6.						
AMOUNT							
DUE							
AMOUNT		0.00					
PAID		0.00					
Bal							
Due							

### TOWN OF READSBORO **TAX YEAR** 2023-2024

4TH PAYMENT DUE 05/10/2024 OWNER NAME SHAW, JR TIMOTHY J PARCEL ID VGLN606. AMOUNT DUE AMOUNT 0.00 PAID Bal Due









## TOWN OF READSBORO

### PO BOX 187

#### READSBORO VT 05350 clerk@readsborovt.org (802) 423-5405

Turn over to the new owner if you have sold this property.

PARCEL ID BILL DATE TAX YEAR ALPS020.115 07/18/2023 2023-2024

TAXES UNPAID AFTER THE DUE DATE ARE DELINQUENT. MAXIMUM INTEREST AS ALLOWED BY LAW WILL BE CHARGED IN ADDITION TO A COLLECTORS FEE OF 8%. YOUR COOPERATION IS GREATLY APPRECIATED.

Description: LAND Location: OBERDORF RD

TAX BILL

SHEPPEARD DREVAUGHN 3505 21ST STREET APT 6H ASTORIA NY 11106

SPAN # 513-161-10540 SCL CODE: 161 TOTAL PARCEL ACRES 1.10

FOR INCOME TAX PURPOSES

ASSESSED VALUE					NONHOMESTEAD			
REAL		11,000				11,000		
TOTAL TAXABLE	VALUE	11,000				11,000		
GRAND LIST V	ALUES	110.00				110.00		
	MUNICIPAL T	AXES			EDUCATIO	N TAXES	$\overline{}$	
TAX RATE NAME	TAX RATE	x GRAND LIST =	TAXES	TAX RATE NAME	TAX RATE	x GRAND LIST =	TAXES	
Municipal	1.0189	×110.00=	112.05		·	·		

	MUNICIPAL T	AXES							ED	JCATIO	N TAX	ES		
TAX RATE NAME	TAX RATE	x GRAND	LIST =	TAXES	TAX	RATE	NAME		TAX	RATE	x GR	RAND	LIST =	TAXES
Municipal Local Agreement	1.0189 0.0103		10.00= 10.00=	112.05 1.13		OMESTE	AD EDU	JCATION		1.4391		×1	10.00=	158.30
								erse side calculat						
						Payme	nts	7	COTAI	EDUC	CATIO	N TA	X	158.30
					1	09/	10/202	J		N STAT				
					2	12/	10/202	3		4	AX S	UMM	ARY	
									Mι	ınici	pal	+ E	ducation	
	TOTAL MUNI	CIPAL T	AX	113.18	3	03/	10/202	4		TOTA	L TA	х		271.48
MU	UNICIPAL STAT	E PAYME	NT		4	05/	10/202	TOTA1	L ST	ATE PA	AYMEN	ΙT		
	MUNICIPAL NE	TAX D	UE						ral 1	NET T	AX DU	E		

#### DETACH THE STUBS BELOW AND RETURN WITH YOUR PAYMENT

#### TOWN OF READSBORO **TAX YEAR** 023-2024

1ST	PAYMENT DUE			
09/2	10/2023			
(	OWNER NAME			
SHEPPEAR	D DREVAUGHN			
:	PARCEL ID			
ALPS020.115				
AMOUNT				
DUE				
AMOUNT	0.00			
PAID	0.00			
Bal				
Due				

#### TOWN OF READSBORO TAX YEAR 023-2024

PAYMENT DUE
10/2023
OWNER NAME
ARD DREVAUGHN
PARCEL ID
0.115
0.00
0.00

#### TOWN OF READSBORO **TAX YEAR**023-2024

514	PAYMENT DUE					
03/10/2024						
	OWNER NAME					
SHEPPEA	RD DREVAUGHN					
	PARCEL ID					
ALPS02	0.115					
AMOUNT						
DUE						
AMOUNT	0.00					
PAID	0.00					
Bal						
Due						

<b>4</b> TH	PAYMENT	DUE					
05,	05/10/2024						
C	WNER NAM	2					
SHEPPEAR	D DREVAUGHN	i					
	PARCEL II	)					
ALPS020.	.115						
AMOUNT							
DUE							
AMOUNT		0.00					
PAID		0.00					
Bal							
Due							







## TOWN OF READSBORO

### PO BOX 187

### READSBORO VT 05350 clerk@readsborovt.org (802) 423-5405

Turn over to the new owner if you have sold this property.

PARCEL ID	BILL DATE	TAX YEAR
T27X500.	07/18/2023	2023-2024

TAXES UNPAID AFTER THE DUE DATE ARE DELINQUENT. MAXIMUM INTEREST AS ALLOWED BY LAW WILL BE CHARGED IN ADDITION TO A COLLECTORS FEE OF 8%. YOUR COOPERATION IS GREATLY APPRECIATED.

Description: LAND

Location: COLLINS DRIVE

TAX BILL

SHORT RUSS PRISON OF HULL 75 ST - FRANCOIS

GATINEAU QC CANADA J9A 1B4

SPAN # 513-161-10686 SCL CODE: 161 TOTAL PARCEL ACRES 14.00

FOR INCOME TAX PURPOSES

ASSESSED VA	LUE	NONHOMESTEAD
REAL	39,900	39,900
TOTAL TAXABLE VALUE	39,900	39,900
GRAND LIST VALUES	399.00	399.00

GRAND LIST	VALUES	399.00				399.00
	MUNICIPAL T	AXES			EDUCATION TAXES	5
TAX RATE NAME	TAX RATE	x GRAND LIST =	TAXES	TAX RATE NAME	TAX RATE x GRAN	ND LIST = TAXES
Municipal	1.0189	x399.00=	406.53			
Local Agreement	0.0103	x399.00=	4.11	NONHOMESTEAD EDUCAT	TION 1.4391	x399.00= 574.20
					se side for education alculation information.	
				Payments	TOTAL EDUCATION	<b>TAX</b> 574.20
				1 09/10/2023	EDUCATION STATE PAYN	MENT
					EDUCATION NET TAX	DUE
				2 12/10/2023	TAX SU	MMARY
					Municipal +	Education
	TOTAL MINI	ICIPAL TAX	410.64	3 03/10/2024	TOTAL TAX	984.84
N	TOTAL MON. AUNICIPAL STA		410.04		TOTAL STATE PAYMENT	
-	MUNICIPAL N			4 05/10/2024	TOTAL NET TAX DUE	
		<b></b>				

#### DETACH THE STUBS BELOW AND RETURN WITH YOUR PAYMENT

#### TOWN OF READSBORO **TAX YEAR** 023-2024

1ST	PAYMENT	DUE
09/1	10/2023	
(	OWNER NAM	Œ
SHORT RU	SS	
	PARCEL II	)
T27X500.		
AMOUNT		
DUE		
TUNOMA		0.00
PAID		
Bal		
Due		

#### TOWN OF READSBORO TAX YEAR 023-2024

2NI	PAYMENT DUE
12/	10/2023
	OWNER NAME
SHORT I	RUSS
	PARCEL ID
T27X50	0.
AMOUNT	
DUE	
AMOUNT	0.00
PAID	0.00
Bal	
Due	,

#### TOWN OF READSBORO **TAX YEAR**023-2024

3RI	PAYMENT DUE
03,	/10/2024
	OWNER NAME
SHORT R	USS
	PARCEL ID
T27X50	0.
AMOUNT	
DUE	
AMOUNT	0.00
PAID	0.00
Bal	
Due	

<b>4</b> TH	PAYM	ENT	DUE	
05	/10/20	)24		
C	WNER	NAM	C	
SHORT RU	SS			
	PARCE	L II	)	
T27X500				
AMOUNT				
DUE				
AMOUNT			0.00	
PAID			0.00	
Bal				
Due				











## TOWN OF READSBORO

#### PO BOX 187

### READSBORO VT 05350 clerk@readsborovt.org (802) 423-5405

Turn over to the new owner if you have sold this property.

PARCEL ID	BILL DATE	TAX YEAR
T25X130.	07/18/2023	2023-2024

TAXES UNPAID AFTER THE DUE DATE ARE DELINQUENT. MAXIMUM INTEREST AS ALLOWED BY LAW WILL BE CHARGED IN ADDITION TO A COLLECTORS FEE OF 8%. YOUR COOPERATION IS GREATLY APPRECIATED.

Description: LAND & DWELLING Location: 51 POTTER HILL RD

TAX BILL

SIMONETTI SARA L
BERNARD RICHARD I
51 POTTER HILL RD
READSBORO VT 05350

HOUSESITE TAX INFORMATION
SPAN # 513-161-10697 SCL CODE: 161
TOTAL PARCEL ACRES 1.80
HOUSESITE VALUE 142,200

HOUSESITE EDUCATION TAX 1,882.30 HOUSESITE MUNICIPAL TAX 1,463.50 HOUSESITE TOTAL TAX 3,345.80

FOR INCOME TAX PURPOSES

ASSESSED VALUE				HOMESTEA	D.	
REAL		142,200		142,200		
TOTAL TAXABLE	VALUE	142,200		142,200		
GRAND LIST	VALUES	1,422.00		1,422.00		
TAX RATE NAME	MUNICIPAL TA TAX RATE	XES x GRAND LIST =	TAXES	TAX RATE NAME	EDUCATION TAXES  TAX RATE x GRAND LIST =	TAXES
Municipal Local Agreement	1.0189	x1,422.00= x1,422.00=	1,448.85 14.65		ON 1.3237 x1,422.00=	1,882.30
				tax rate o	TOTAL EDUCATION TAX	1,882.30
				Payments 1 09/10/2023	EDUCATION STATE PAYMENT EDUCATION NET TAX DUE	1,002.30
				2 12/10/2023	TAX SUMMARY Municipal + Education	on
м	TOTAL MUNICUNICIPAL STAT		1,463.50		TOTAL TAX TOTAL STATE PAYMENT	3,345.80
	MUNICIPAL NE			4 05/10/2024	TOTAL NET TAX DUE	

#### DETACH THE STUBS BELOW AND RETURN WITH YOUR PAYMENT

TOWN OF READSBORO
TAX YEAR 023-2024

15T	PAYMENT DUE
09/1	10/2023
(	OWNER NAME
SIMONETT	I SARA L
1	PARCEL ID
T25X130.	
AMOUNT	
DUE	
TUONA	0.00
PAID	0.00
Bal	
Due	

TOWN OF READSBORO
TAX YEAR 023-2024

2ND PAYMENT DUE

12/10/2023

OWNER NAME

SIMONETTI SARA L

PARCEL ID

T25X130.

AMOUNT
DUE

AMOUNT
PAID

Bal
Due

TOWN OF READSBORO
TAX YEAR023-2024

						_
3RI	P	AYME	NT	Di	UE	
03.	/10	/202	24			
	OW	NER	NA	ΜE		
SIMONET	TI	SAR	A	L		
	PA	RCE	LI	D		
T25X13	0.					
AMOUNT						
DUE						
THUUMA		-		(	0.00	)
PAID						
Bal						
Due						

4TH	PA	MEN'	r D	UE	
05,	/10/	2024			
C	WNE	R NA	ME		
SIMONETT	I S	ARA	L		
	PARC	CEL :	ID		
T25X130.					
AMOUNT					
DUE					
AMOUNT				0.00	
PAID				0.00	
Bal					
Due					ر











## TOWN OF READSBORO

## PO BOX 187

### READSBORO VT 05350 clerk@readsborovt.org (802) 423-5405

Turn over to the new owner if you have sold this property.

 PARCEL ID
 BILL DATE
 TAX YEAR

 T04X330.
 07/18/2023
 2023-2024

TAXES UNPAID AFTER THE DUE DATE ARE DELINQUENT. MAXIMUM INTEREST AS ALLOWED BY LAW WILL BE CHARGED IN ADDITION TO A COLLECTORS FEE OF 8%. YOUR COOPERATION IS GREATLY APPRECIATED.

Description: LAND

Location: 1900 HOWE POND RD

TAX BILL

SIROIS KEVIN SIROIS ANNA 10 TOLL GATE ROAD BERLIN CT 06037 
 SPAN # 513-161-10182
 SCL CODE: 161

 TOTAL PARCEL ACRES
 9.70

FOR INCOME TAX PURPOSES

		101(11(001111 11111 1 0111 00110
ASSESSED VAI	UE	NONHOMESTEAD
REAL	34,500	34,500
TOTAL TAXABLE VALUE	34,500	34 500
GRAND LIST VALUES	345.00	345.00
		34,500 345.00

MUNICIPAL TA	XES					1	EDUCATION	ON TAXE	S	
TAX RATE	x GRAND LIS	ST = TA	AXES	TAX RAT	E NAME	TZ	X RATE	x GRA	AND LIST =	TAXES
1.0189	x345.	00= 3	351.52							
0.0103	x345.	00=	3.55	NONHOMES	TEAD EDU	CATION	1.4391		x345.00=	496.49
				Pay	ments	TOT	AL EDU	CATION	I TAX	496.49
				1 0	9/10/202	3 EDUCAT	ON STA	TE PAY	MENT	
						EDUC	TION N	ET TAX	K DUE	
				2 1	2/10/202	3	į	'AX SU	JMMARY	
							Munici	pal +	- Education	
		2.5	07	3 0	3/10/202	4	TOT	AL TAX		851.56
		33	55.07			TOTAL S	ያጥልጥ <b>ም</b> D	<b>AVMEN</b> T	r ·	
NICIPAL STAT	E PAYMENT			4 0	5/10/202	4				
MUNICIPAL NE	T TAX DUE					TOTAL	NET T	AX DUE	E	
	TAX RATE  1.0189 0.0103  TOTAL MUNI	TAX RATE x GRAND LIS	TAX RATE * GRAND LIST = T.  1.0189	TAX RATE x GRAND LIST = TAXES  1.0189	TAX RATE	TAX RATE	TAX RATE x GRAND LIST = TAXES TAX RATE NAME TAX  1.0189	TAX RATE   x GRAND LIST =   TAXES   TAX RATE NAME   TAX RATE	TAX RATE   x GRAND LIST =   TAXES   TAX RATE   NAME   TAX RATE   x GRANT	TAX RATE   x GRAND LIST =   TAXES   TAX RATE   NAME   TAX RATE   x GRAND LIST =

#### DETACH THE STUBS BELOW AND RETURN WITH YOUR PAYMENT

## TOWN OF READSBORO TAX YEAR 023-2024

1ST	PAYMENT DUE							
09/10/2023								
OWNER NAME								
SIROIS K	EVIN							
	PARCEL ID							
T04X330.								
AMOUNT								
DUE								
TUNOMA	0.00							
PAID	0.00							
Bal								
Due								

## TOWN OF READSBORO TAX YEAR 023-2024

	$\overline{}$
PAYMENT	DUE
10/2023	
OWNER NAM	Œ
KEVIN	
PARCEL I	D
).	
	0.00
	0.00
	10/2023 OWNER NAM

## TOWN OF READSBORO TAX YEAR023-2024

3RI	PAYMENT DUE
03,	/10/2024
	OWNER NAME
SIROIS	KEVIN
	PARCEL ID
T04X33	0.
AMOUNT	
DUE	
AMOUNT	0.00
PAID	0.00
Bal	
Due	

## TOWN OF READSBORO TAX YEAR 2023-2024

<b>4</b> TH	PAY	MENT	DUE	
05	/10/2	024		
C	WNER	NAM	E	
SIROIS K	EVIN			
	PARCI	EL I	D	
T04X330				
AMOUNT				
DUE				
AMOUNT			0.0	Λ
PAID			0.0	U
Bal				
Due				









123004194

## TOWN OF READSBORO

#### PO BOX 187

#### READSBORO VT 05350 clerk@readsborovt.org (802) 423-5405

Turn over to the new owner if you have sold this property.

PARCEL ID BILL DATE | TAX YEAR T01X950. 07/18/2023 2023-2024

TAXES UNPAID AFTER THE DUE DATE ARE DELINQUENT. MAXIMUM INTEREST AS ALLOWED BY LAW WILL BE CHARGED IN ADDITION TO A COLLECTORS FEE OF 8%. YOUR COOPERATION IS GREATLY APPRECIATED.

Description: LAND & DWELLING Location: 117 VT ROUTE 100

TAX BILL

SLADE THOMAS SLADE LAURA 117 ROUTE 100

READSBORO VT 05350

HOUSESITE TAX INFORMATION SPAN # 513-161-10535 SCL CODE: 161

TOTAL PARCEL ACRES 9.20 HOUSESITE VALUE 273,200 HOUSESITE EDUCATION TAX 3,616.35 HOUSESITE MUNICIPAL TAX 2,811.77 HOUSESITE TOTAL TAX 6,428.12

FOR INCOME TAX PURPOSES

	ASSESSED VA	LUE		HOMESTE	AD			
REAL		287,600		287,600				
TOTAL TAXABLE	VALUE	287,600		287,600				
GRAND LIST	VALUES	2,876.00		2,876.00				
	MUNICIPAL T					CATION		
TAX RATE NAME	TAX RATE	x GRAND LIST =	TAXES	TAX RATE NAME	TAX	RATE :	x GRAND LIST =	TAXES
Municipal Local Agreement	1.0189 0.0103	x2,876.00= x2,876.00=	2,930.34 29.62	HOMESTEAD EDUCATION	ON	1.3237	x2,876.00=	3,806.96
					rse side for e calculation in			
				Payments	TOTAL	EDUCA	TION TAX	3,806.96
				1 09/10/2023	EDUCATION EDUCATI		PAYMENT TAX DUE	
				2 12/10/2023	Mu		X SUMMARY al + Educati	on
	TOTAL MUNI	CIPAL TAX	2,959.96	3 03/10/2024	TOTAL STA	TOTAL	TAX	6,766.92
М	JNICIPAL STA: MUNICIPAL NE			4 05/10/2024	TOTAL N			
	DE	ACH THE STURS	BELOW AND	RETURN WITH YO	IIR PAYMENT			

#### TOWN OF READSBORO **TAX YEAR** 023-2024

1ST	PAYMENT	DUE
09/1	10/2023	
(	OWNER NAM	Œ
SLADE TH	OMAS	
	PARCEL II	)
T01X950.		
AMOUNT		
DUE		
TRUOMA		0.00
PAID		
Bal		
Due		,

#### TOWN OF READSBORO **TAX YEAR** 023-2024

2NE	PAYMENT DUE
12/	10/2023
	OWNER NAME
SLADE 3	THOMAS
	PARCEL ID
T01X950	0.
AMOUNT	
DUE	
AMOUNT	0.00
PAID	0.00
Bal	
Due	,

#### TOWN OF READSBORO **TAX YEAR**023-2024

3RI	PAYMENT DUE
03,	/10/2024
	OWNER NAME
SLADE T	HOMAS
	PARCEL ID
T01X95	0.
AMOUNT	
DUE	
AMOUNT	0.00
PAID	0.00
Bal	
Due	

<b>4</b> TH	PAYMENT DUE
05,	/10/2024
C	WNER NAME
SLADE TH	OMAS
	PARCEL ID
T01X950.	
AMOUNT	
DUE	
TUNOMA	0.00
PAID	0.00
Bal	
Due	









## TOWN OF READSBORO

### PO BOX 187

### READSBORO VT 05350 clerk@readsborovt.org (802) 423-5405

Turn over to the new owner if you have sold this property.

PARCEL ID	BILL DATE	TAX YEAR
VBRA718.	07/18/2023	2023-2024

TAXES UNPAID AFTER THE DUE DATE ARE DELINQUENT. MAXIMUM INTEREST AS ALLOWED BY LAW WILL BE CHARGED IN ADDITION TO A COLLECTORS FEE OF 8%. YOUR COOPERATION IS GREATLY APPRECIATED.

Description: LAND & DWELLING

TAX BILL

Location: 70 CANAL DR

SLOUGH ANASTASIA 70 CANAL DRIVE READSBORO VT 05350 
 SPAN # 513-161-10457
 SCL CODE: 161

 TOTAL PARCEL ACRES
 0.44

FOR INCOME TAX PURPOSES

	ASSESSED VA	LUE					NONHOMESTEAD	
REAL		114,500					114,500	
TOTAL TAXABLE	VALUE	114,500					114,500	
GRAND LIST	VALUES	1,145.00					1,145.00	
	MUNICIPAL T	AXES			EDI	UCATIO	N TAXES	$\overline{}$
TAX RATE NAME	TAX RATE	x GRAND LIST =	TAXES	TAX RATE NAME	TAX	RATE	x GRAND LIST =	TAXES
Municipal	1.0189	x1,145.00=	1,166.64					

MUNICIPAL TAXES									EDU	JCATIC	N T	AXES			$\overline{}$
TAX RATE NAME	TAX RATE	x GRAND	LIST =	TAXES	TAX	RATE	NAME		TAX	RATE	x	GRAN	D LIST	=	TAXES
Municipal Local Agreement	1.0189 0.0103		15.00= 15.00=	1,166.64 11.79		OMESTE.	AD EDU	JCATION		1.4391		x1,	,145.00=	- 1,	,647.77
								erse side calculati				١.			
						Payme	nts	T	OTAI	EDU	CAT:	ION	TAX	1,	647.77
					1	09/1	10/202			N STA					
					2	12/	10/202	3		11	'AX	SUM	MARY		
									Mι	ınici	.pal	1 +	Educa	tion	
	TOTAL MUNI	CIPAL T	AX	1,178.43	3	03/1	10/202	4		TOT	AL I	TAX		2,8	26.20
M	UNICIPAL STAT			,	4	05/	10/202	TOTAL	ST	ATE P	AYM	ENT			
	MUNICIPAL NE	ET TAX D	JE			037.	10/202		AL N	ET T	AX I	DUE			

#### DETACH THE STUBS BELOW AND RETURN WITH YOUR PAYMENT

## TOWN OF READSBORO TAX YEAR 023-2024

$\overline{}$								
1ST	PAYMENT	DUE						
09/10/2023								
OWNER NAME								
SLOUGH ANASTASIA								
:	PARCEL II	)						
VBRA718.								
AMOUNT								
DUE								
TUNOMA		0.00						
PAID		0.00						
Bal								
Due								

## TOWN OF READSBORO TAX YEAR 023-2024

	$\overline{}$						
PAYMENT	DUE						
10/2023							
OWNER NAM	Œ						
ANASTASIA							
PARCEL ID							
3.							
	0.00						
	0.00						
	10/2023 OWNER NAM ANASTASIA PARCEL I						

## TOWN OF READSBORO TAX YEAR023-2024

3RI	PAYMENT DUE
03,	/10/2024
	OWNER NAME
SLOUGH	ANASTASIA
	PARCEL ID
VBRA71	8.
AMOUNT	
DUE	
AMOUNT	0.00
PAID	0.00
Bal	
Due	

4TH	PAYMEN	T D	UE	`
05	/10/2024	1		
C	WNER NA	ME		
SLOUGH A	NASTASIA			
	PARCEL	ID		
VBRA718				
AMOUNT				
DUE				
AMOUNT			0.00	
PAID			0.00	
Bal		·	•	
Due				









## TOWN OF READSBORO

### PO BOX 187

### READSBORO VT 05350 clerk@readsborovt.org (802) 423-5405

Turn over to the new owner if you have sold this property.

 PARCEL ID
 BILL DATE
 TAX YEAR

 VINL015.
 07/18/2023
 2023-2024

TAXES UNPAID AFTER THE DUE DATE ARE DELINQUENT. MAXIMUM INTEREST AS ALLOWED BY LAW WILL BE CHARGED IN ADDITION TO A COLLECTORS FEE OF 8%. YOUR COOPERATION IS GREATLY APPRECIATED.

Description: LAND & GARAGE Location: 90 TUNNEL ST

TAX BILL

SMITH OMAR F SMITH RHONDA E P.O. BOX 16

READSBORO VT 05350

 SPAN # 513-161-10390
 SCL CODE: 161

 TOTAL PARCEL ACRES
 0.25

FOR INCOME TAX PURPOSES

ASSESSED VA	LUE	NONHOMESTEAD
REAL	54,300	54,300
TOTAL TAXABLE VALUE	54,300	54,300
GRAND LIST VALUES	543.00	543.00
MUNICIPAL TA	XES	EDUCATION TAXES
	- CD333D T.TCM	#3.17.0 #3.17.0 #3.17.0 #3.17.0 #3.17.0 #3.17.0 #3.17.0 #3.17.0 #3.17.0 #3.17.0 #3.17.0 #3.17.0 #3.17.0 #3.17.0

MUNICIPAL TAXES									DUCATIO	איד וו	S		$\longrightarrow$
TAX RATE NAME	TAX RATE	x GRAND	LIST =	TAXES	TAX	RATE	NAME		X RATE		ND LIS	T =	TAXES
Municipal Local Agreement	1.0189 0.0103		43.00= 43.00=	553.26 5.59		OMESTE	AD EDU	JCATION	1.4391		x543.0	0=	781.43
								erse side for calculation					
						Payme	nts	TOT	AL EDU	CATION	TAX		781.43
					1	09/	10/202		ON STAT				
					2	12/	10/202	:3	П	AX SU	JMMARY	•	
					2	00.7	10/000		Munici	pal +	- Educ	ation	
	TOTAL MUNI	CIPAL T	AX	558.85	3	03/	10/202	.4	TOT	L TAX	:		1,340.28
Μ	UNICIPAL STAT	E PAYME	NT		4	05/	10/202	TOTAL S	TATE P	AYMENT	?		
	MUNICIPAL NE	T TAX D	UE					TOTAL	NET T	AX DUE			

#### DETACH THE STUBS BELOW AND RETURN WITH YOUR PAYMENT

## TOWN OF READSBORO TAX YEAR 023-2024

						_			
1ST	PA	YME	NT	DU	JΕ				
09/10/2023									
OWNER NAME									
SMITH (	OMAR	F							
	PAR	CEI	. II	<u> </u>					
VTNL015									
AMOUN'	C								
DUE									
TUUOMA					0.0	n			
PAID					0.0	O			
Bal									
Due						,			

## TOWN OF READSBORO TAX YEAR 023-2024

2NI	PAYMENT DUE								
12/10/2023									
	OWNER NAME								
SMITH	OMAR F								
	PARCEL ID								
VTNL01	VTNL015.								
AMOUNT									
DUE									
TRUDOMA	0.00								
PAID	0.00								
Bal									
Due	,								

## TOWN OF READSBORO TAX YEAR023-2024

3RI	PA	ME	NT	DUE	<u> </u>				
03/10/2024									
	OWNE	ER	NAN	Æ					
SMITH	OMAR	F							
	PAR	CEI	I	D					
VTNL01	5.								
AMOUNT									
DUE									
AMOUNT				0.	00				
PAID				0.	00				
Bal									
Due									

# TOWN OF READSBORO TAX YEAR 2023-2024

4TH	I PA	YME	T	DUE						
05/10/2024										
(	OWNER NAME									
SMITH C	MAR	F								
	PAR	CEL	II	)						
VTNL015										
TRUOMA										
DUE										
THUOMA				0.00						
PAID				0.00						
Bal										
Due										









3009213

## TOWN OF READSBORO

#### PO BOX 187

#### READSBORO VT 05350 clerk@readsborovt.org (802) 423-5405

Turn over to the new owner if you have sold this property.

PARCEL ID BILL DATE TAX YEAR VGLN602. 07/18/2023 2023-2024

TAXES UNPAID AFTER THE DUE DATE ARE DELINQUENT. MAXIMUM INTEREST AS ALLOWED BY LAW WILL BE CHARGED IN ADDITION TO A COLLECTORS FEE OF 8%. YOUR COOPERATION IS GREATLY APPRECIATED.

Description: LAND Location: 48 GLEN AVE

TAX BILL

SMITH J RHONDA & EILERS J RAYMOND

EILERS JOSEPH & AUDREY

PO BOX 216

READSBORO VT 05350

SPAN # 513-161-10257 SCL CODE: 161 TOTAL PARCEL ACRES 0.93

FOR INCOME TAX PURPOSES

ASSESSED VA	LUE	NONHOMESTEAD
REAL	34,400	34,400
TOTAL TAXABLE VALUE	34,400	34,400
GRAND LIST VALUES	344.00	344.00

MUNICIPAL TAXES									EDUC	ATION	TAXE	S	
TAX RATE NAME	TAX RATE	x GRAND	LIST =	TAXES	TAX	RATE	NAME	7	'AX RA	ATE	x GRA	ND LIST =	TAXES
Municipal	1.0189	<b>x</b> 3	44.00=	350.49									
Local Agreement	0.0103	x3	44.00=	3.54	NONHO	OMESTE	AD EDU	CATION	1.	4391		x344.00=	495.05
						-		erse side f calculatio					
						Payme	nts	то	TAL 1	EDUCA	ATION	TAX	495.05
					1	09/	10/202	3 EDUCAT	ION :	STATE	E PAY	MENT	
								EDUC	ATIO	N NET	TAX	DUE	
					2	12/	10/202	3		ΠΆ	X SU	MMARY	
									Mun	icip	al +	Education	
	TOTAL MUNI	CTDAT M	13 V	354.03	3	03/	10/202	4	7	IATO	TAX		849.08
M	UNICIPAL STA			331.03	4			TOTAL	STAT	E PA	MENT	!	
141	MUNICIPAL NE				-1	05/	10/202		L NE	υ ሞΔ3	אוות ז	1	
	MUNICIPAL NE	TI IAN D	OE					1012	L NE.	. IA2	. DOE	1	

#### DETACH THE STUBS BELOW AND RETURN WITH YOUR PAYMENT

## TOWN OF READSBORO

**TAX YEAR** 023-2024

1ST	PAYMENT DUE
09/1	10/2023
(	OWNER NAME
SMITH J	RHONDA & EILERS J
	PARCEL ID
VGLN602.	
AMOUNT	
DUE	
AMOUNT	0.00
PAID	0.00
Bal	
Due	

## TOWN OF READSBORO

**TAX YEAR** 023-2024

2NE	PAYMENT DUE
12/	10/2023
	OWNER NAME
SMITH	J RHONDA & EILERS J
	PARCEL ID
VGLN602	2.
AMOUNT	
DUE	
TUUOMA	0.00
PAID	0.00
Bal	
Due	

## TOWN OF READSBORO

**TAX YEAR**023-2024

201	D D S VANCES IIII	DITE
3RI	PAYMENT	DUE
03.	/10/2024	
	OWNER NAM	Æ
SMITH J	RHONDA & E	ILERS J
	PARCEL I	D
VGLN60	2.	
AMOUNT		
DUE		
TUOMA		0.00
PAID		0.00
Bal		
Due		
	·	

<b>4</b> TH	PAYMENT DUE
05.	/10/2024
C	WNER NAME
SMITH J	RHONDA & EILERS J
	PARCEL ID
VGLN602.	,
TRUOMA	
DUE	
TUUOMA	0.00
PAID	0.00
Bal	
Due	









## TOWN OF READSBORO

#### PO BOX 187

#### READSBORO VT 05350 clerk@readsborovt.org (802) 423-5405

Turn over to the new owner if you have sold this property.

PARCEL ID	BILL DATE	TAX YEAR
VDP0801.	07/18/2023	2023-2024

TAXES UNPAID AFTER THE DUE DATE ARE DELINQUENT. MAXIMUM INTEREST AS ALLOWED BY LAW WILL BE CHARGED IN ADDITION TO A COLLECTORS FEE OF 8%. YOUR COOPERATION IS GREATLY APPRECIATED.

Description: OFFICE BUILDING/EQUIPMENT BUILDING

Location: 55 DEPOT ST

TAX BILL

SMITH J RHONDA & EILERS RAYMOND PO BOX 216 READSBORO VT 05350

 SPAN # 513-161-10940
 SCL CODE: 161

 TOTAL PARCEL ACRES
 1.73

FOR INCOME TAX PURPOSES

ASSESSED V	ALUE	NONHOMESTEAD
REAL	198,100	198,100
TOTAL TAXABLE VALUE	198,100	198,100
GRAND LIST VALUES	1,981.00	1,981.00
MUNICIPAL	TAXES	EDUCATION TAXES

$\succeq$	MUNICIPAL T	AVEC						וס	DUCATIO	ለ ጥኢኒዮ	<u> </u>	
TAX RATE NAME	TAX RATE	x GRAND	LIST =	TAXES	TAX	RATE	NAME		RATE		ND LIST	= TAXES
Municipal Local Agreement	1.0189	x1,98	81.00= 81.00=	2,018.42				JCATION	1.4391		1,981.00	
								verse side for e calculation				
						Payme	nts	TOTA	L EDUC	ATION	TAX	2,850.8
					1	09/	10/202		N STAT			
					2	12/	10/202	23	לוו	AX SU	MMARY	
					3	03/	10/202				Educa	
	TOTAL MUNI	CIPAL T	AX	2,038.82	5	03/	10,202			L TAX		4,889.6
M	JNICIPAL STAT	E PAYME	NT		4	05/	10/202	TOTAL SI	ATE PA	YMENT	1	
	MUNICIPAL NE	TAX D	UE					TOTAL	NET TA	X DUE		

#### DETACH THE STUBS BELOW AND RETURN WITH YOUR PAYMENT

## TOWN OF READSBORO TAX YEAR 023-2024

15T	PAYMENT DUE
09/	10/2023
(	OWNER NAME
SMITH J	RHONDA & EILERS
	PARCEL ID
VDP0801.	
TUNOMA	
DUE	
TUNOMA	0.00
PAID	0.00
Bal	
Due	

## TOWN OF READSBORO

**TAX YEAR** 023-2024

2ND	PAYMENT DUE					
12/	10/2023					
	OWNER NAME					
SMITH 3	J RHONDA & EILERS					
	PARCEL ID					
VDP0801	VDP0801.					
AMOUNT						
DUE						
TRUOMA	0.00					
PAID	0.00					
Bal						
Due						

## TOWN OF READSBORO TAX YEAR023-2024

3RI	PAYMENT DUE
03.	/10/2024
	OWNER NAME
SMITH J	RHONDA & EILERS
	PARCEL ID
VDP080	1.
AMOUNT	
DUE	
AMOUNT	0.00
PAID	0.00
Bal	
Due	

<b>4</b> TH	PAYMENT DUE
05,	/10/2024
C	WNER NAME
SMITH J	RHONDA & EILERS
	PARCEL ID
VDP0801.	•
AMOUNT	
DUE	
AMOUNT	0.00
PAID	0.00
Bal	
Due	









123008193

## TOWN OF READSBORO

### PO BOX 187

### READSBORO VT 05350 clerk@readsborovt.org (802) 423-5405

Turn over to the new owner if you have sold this property.

PARCEL ID BILL DATE TAX YEAR T18X340. 07/18/2023 2023-2024

TAXES UNPAID AFTER THE DUE DATE ARE DELINQUENT. MAXIMUM INTEREST AS ALLOWED BY LAW WILL BE CHARGED IN ADDITION TO A COLLECTORS FEE OF 8%. YOUR COOPERATION IS GREATLY APPRECIATED.

Description: LAND & DWELLING Location: 2979 WEST HILL DR

TAX BILL

SMITH OMAR F. SMITH RHONDA E. PO BOX 16

READSBORO VT 05350

HOUSESITE TAX INFORMATION SPAN # 513-161-10694 SCL CODE: 161 TOTAL PARCEL ACRES 38.78

HOUSESITE VALUE 323,400 HOUSESITE EDUCATION TAX 4,280.85 HOUSESITE MUNICIPAL TAX 3,328.43 HOUSESITE TOTAL TAX 7,609.28

FOR INCOME TAX PURPOSES

Ì		D	HOMESTEAL		ALUE	ASSESSED VA	
			391,200		391,200		REAL
			391,200		391,200	VALUE	TOTAL TAXABLE
			3,912.00		3,912.00	VALUES	GRAND LIST
$\overline{}$	EDUCATION TAXES	EDUC		NICIPAL TAXES		MUNICIPAL T	
T = TAXES	AX RATE x GRAND LIST =	TAX R	X RATE NAME	TAXES	x GRAND LIST =	TAX RATE	TAX RATE NAME
0= 5,178.31	1.3237 x3,912.00=	N 1	MESTEAD EDUCATION	3,985.92 40.29	•	1.0189 0.0103	Municipal Local Agreement
		se side for ed alculation inf					
5,178.31	AL EDUCATION TAX	TOTAL	Payments	-			
	ON STATE PAYMENT ATION NET TAX DUE		09/10/2023	-			
	TAX SUMMARY Municipal + Educati	Mur	12/10/2023	-			
9,204.52	TOTAL TAX		03/10/2024	4,026.21	NICIPAL TAX	TOTAL MINI	
	STATE PAYMENT	TOTAL STAT				TOTAL MUNI UNICIPAL STAT	1.
	NET TAX DUE	TOTAL NE	05/10/2024			MUNICIPAL SIA	
,	. HLI IAA DUE	IOIAL NE			WEI IMA DUE	MONICIPAL NE	(

#### TOWN OF READSBORO **TAX YEAR** 023-2024

1ST	PAYMENT DUE
09/	10/2023
(	OWNER NAME
SMITH OM	AR F.
	PARCEL ID
T18X340.	
AMOUNT	
DUE	
TUUOMA	0.00
PAID	0.00
Bal	
Due	

#### TOWN OF READSBORO **TAX YEAR** 023-2024

PAYMENT	DUE `
10/2023	
OWNER NAM	Œ
DMAR F.	
PARCEL II	D
).	
	0.00
	0.00
	10/2023 <b>OWNER NAM</b> OMAR F.

#### TOWN OF READSBORO **TAX YEAR**023-2024

24 NAME
NAME
EL ID
0.00
0.00

PAYMEN	T DUE
/10/2024	1
WNER NA	ME
AR F.	
PARCEL	ID
	0.00
	0.00
	)
	/10/2024 DWNER NA AR F. PARCEL











## TOWN OF READSBORO

### PO BOX 187

#### READSBORO VT 05350 clerk@readsborovt.org (802) 423-5405

Turn over to the new owner if you have sold this property.

PARCEL ID	BILL DATE	TAX YEAR
T16X400.	07/18/2023	2023-2024

TAXES UNPAID AFTER THE DUE DATE ARE DELINQUENT. MAXIMUM INTEREST AS ALLOWED BY LAW WILL BE CHARGED IN ADDITION TO A COLLECTORS FEE OF 8%. YOUR COOPERATION IS GREATLY APPRECIATED.

Description: LAND

Location: JOHNNY CAKE HILL LN

TAX BILL

SMITH WAYNE & KAREN PO BOX 280 LANESBORO MA 01237 
 SPAN # 513-161-10696
 SCL CODE: 161

 TOTAL PARCEL ACRES
 50.00

FOR INCOME TAX PURPOSES

		FOR INCOME TAX FOR USES
ASSESSED	VALUE	NONHOMESTEAD
REAL	69,900	69,900
EXEMPTION		
LAND USE	60,900	60,900
TOTAL TAXABLE VALUE	9,000	9,000
GRAND LIST VALUES	90.00	90.00

GRAND LIST	VALUES	30.00			30.00	
	MUNICIPAL T	AXES			EDUCATION TAXES	
TAX RATE NAME	TAX RATE	x GRAND LIST =	TAXES	TAX RATE NAME	TAX RATE x GRAND LIST =	TAXES
Municipal	1.0189	x90.00=	91.67			
Local Agreement	0.0103	x90.00=	0.93	NONHOMESTEAD EDUCA	TION 1.4391 x90.00=	129.52
					se side for education alculation information.	
				Payments	TOTAL EDUCATION TAX	129.52
				1 09/10/2023	EDUCATION STATE PAYMENT	
					EDUCATION NET TAX DUE	
				2 12/10/2023	TAX SUMMARY	
					Municipal + Education	
	momat Mini	CIDAL MAY	92.60	3 03/10/2024	TOTAL TAX	222.12
	TOTAL MUNI MUNICIPAL STAT	ICIPAL TAX	92.00		TOTAL STATE PAYMENT	
P	MUNICIPAL SIA			4 05/10/2024	TOTAL NET TAX DUE	
	MONICIPAL NE	TI IMA DUE			TOTAL NEI TAA DOE	_

#### DETACH THE STUBS BELOW AND RETURN WITH YOUR PAYMENT

## TOWN OF READSBORO TAX YEAR 023-2024

$\overline{}$			
1ST PAYMENT DUE			
09/2	10/2023		
(	WNER NAME		
SMITH WA	YNE & KAREN		
PARCEL ID			
Г16Х400.			
AMOUNT			
DUE			
TOUOMA	0.00		
PAID	0.00		
Bal			
Due			

## TOWN OF READSBORO TAX YEAR 023-2024

2NE	PAYMENT DUE
12/	10/2023
	OWNER NAME
SMITH V	NAYNE & KAREN
	PARCEL ID
T16X400	).
AMOUNT	
DUE	
TRUOMA	0.00
PAID	0:00
Bal	
Due	

## TOWN OF READSBORO TAX YEAR023-2024

3RI	PAYMENT DUE
03,	/10/2024
	OWNER NAME
SMITH W	AYNE & KAREN
	PARCEL ID
T16X40	0.
AMOUNT	
DUE	
AMOUNT	0.00
PAID	0.00
Bal	
Due	

4TH	PA	YME	NT	DUE	
05	/10/	202	24		
C	WNE	R N	AME	Ľ	
SMITH WA	YNE	& KA	REN		
	PAR	CEL	II	)	
T16X400					
AMOUNT					
DUE					
AMOUNT				0.0	<b>1</b> 0
PAID				0.0	<i>3</i> 0
Bal					
Due					











## TOWN OF READSBORO

### PO BOX 187

### READSBORO VT 05350 clerk@readsborovt.org (802) 423-5405

Turn over to the new owner if you have sold this property.

PARCEL ID	BILL DATE	TAX YEAR
T01X992.	07/18/2023	2023-2024

TAXES UNPAID AFTER THE DUE DATE ARE DELINQUENT. MAXIMUM INTEREST AS ALLOWED BY LAW WILL BE CHARGED IN ADDITION TO A COLLECTORS FEE OF 8%. YOUR COOPERATION IS GREATLY APPRECIATED.

Description: LAND

Location: 886 SPORTSMAN'S ROAD

TAX BILL

SOK SONNY D. 139 NORRIS ROAD TYNGSBORO MA 01879 SPAN # 513-161-10422 SCL CODE: 161 TOTAL PARCEL ACRES 12.89

FOR INCOME TAX PURPOSES

ASSESSED VAL	UE	NONHOMESTEAD
REAL	21,400	21,400
TOTAL TAXABLE VALUE	21,400	21,400
GRAND LIST VALUES	214.00	214.00

	MUNICIPAL T	AXES						E	DUCAT	ON '	TAXES		
TAX RATE NAME	TAX RATE	x GRAND	LIST =	TAXES	TAX	RATE	NAME	TA	X RATE	×	GRAN	D LIST =	TAXES
Municipal	1.0189	x2	14.00=	218.03									
Local Agreement	0.0103	x2	14.00=	2.20	NONHO	MESTE	AD EDU	CATION	1.439	1	:	x214.00=	307.97
						-		erse side for calculation			n.		
					-	Payme	nts	TOT	AL ED	JCAT	ION	TAX	307.97
					1	09/	10/202	3 EDUCATI	ON ST	ATE	PAYM	ENT	
								EDUCA	TION 1	NET	TAX	DUE	
					2	12/	10/202	3		TAX	SUM	MARY	
								[	Munic	ipa	1 +	Education	
	TOTAL MUNI	CTDAT TO	אי	220.23	3	03/	10/202	4	TOT	'AL	TAX		528.20
M	UNICIPAL STAT			220,20	4	/		TOTAL S	TATE :	PAYM	ENT		
14	MUNICIPAL NE				7	05/	10/202	4 TOTAL	NET '	TAX	DUE		
	MONICIPAL NE	II IAA D	-OE					TOTAL					

#### DETACH THE STUBS BELOW AND RETURN WITH YOUR PAYMENT

#### TOWN OF READSBORO **TAX YEAR** 023-2024

_							_	
1ST	P	AYM	EN	Т	DÜ	E		`
09/	10/	/20	23					
	OWNER NAME							
SOK SON	NY	D.						
	PA	RCE	L	ID	)			_
T01X992.								
AMOUNT								
DUE								
TUUOMA						0.0	าก	
PAID						•	<i>-</i>	
Bal								_
Due								

#### TOWN OF READSBORO **TAX YEAR** 023-2024

2NE	PAYMENT	DUE
12/	10/2023	
	OWNER NAM	Œ
SOK SO	ONNY D.	
	PARCEL I	D
T01X992	2.	
AMOUNT		
DUE		
AMOUNT		0.00
PAID		0.00
Bal		
Due		

#### TOWN OF READSBORO **TAX YEAR**023-2024

3RI	) P	MYA	ENT	DUE
03	/10,	/20	24	
	OWN	IER	NAI	ME
SOK SO	NNY	D.		
	PA	RCE	L I	D
T01X99	2.			
AMOUNT				
DUE				
AMOUNT				0.00
PAID				0.00
Bal				
Due				

4TE	I P	AYM	ENT	DUE
05	/10	/20	24	
(	NWC	ER :	MAM	E
SOK SON	NY	D.		
	PA	RCE:	LI	D
T01X992				
AMOUNT				
DUE				
AMOUNT				0.00
PAID				0.00
Bal				
Due				









## TOWN OF READSBORO

### PO BOX 187

#### READSBORO VT 05350 clerk@readsborovt.org (802) 423-5405

Turn over to the new owner if you have sold this property.

PARCEL ID	BILL DATE	TAX YEAR
T14X490.	07/18/2023	2023-2024
(		1

TAXES UNPAID AFTER THE DUE DATE ARE DELINQUENT. MAXIMUM INTEREST AS ALLOWED BY LAW WILL BE CHARGED IN ADDITION TO A COLLECTORS FEE OF 8%. YOUR COOPERATION IS GREATLY APPRECIATED.

Description: LAND

Location: WEST HILL DR

TAX BILL

SOUER JODY
SOUER OWEN
15 PLAINFIELD ST
ENFIELD CT 06082

 SPAN # 513-161-10699
 SCL CODE: 161

 TOTAL PARCEL ACRES
 8.30

FOR INCOME TAX PURPOSES

ASSESSED	VALUE	NONHOMESTEAD
REAL	37,900	37,900
TOTAL TAXABLE VALUE	37,900	37,900
GRAND LIST VALUES	379.00	379.00

( GRAND LIST	VALUES	373.00			373:00	
	MUNICIPAL T				EDUCATION TAXES	
TAX RATE NAME	TAX RATE	x GRAND LIST =	TAXES	TAX RATE NAME	TAX RATE x GRAND LIST =	TAXES
Municipal	1.0189	x379.00=	386.16			
Local Agreement	0.0103	x379.00=	3.90	NONHOMESTEAD EDUCA	TION 1.4391 x379.00=	545.42
					se side for education alculation information.	
				Payments	TOTAL EDUCATION TAX	545.42
				1 09/10/2023	EDUCATION STATE PAYMENT	
					EDUCATION NET TAX DUE	
				2 12/10/2023	TAX SUMMARY	
					Municipal + Education	
				3 03/10/2024	TOTAL TAX	935.48
	TOTAL MUNI	ICIPAL TAX	390.06			955.40
M	UNICIPAL STAT	TE PAYMENT		4 05/10/2024	TOTAL STATE PAYMENT	
	MUNICIPAL NE	ET TAX DUE		03/10/2024	TOTAL NET TAX DUE	
						_

#### DETACH THE STUBS BELOW AND RETURN WITH YOUR PAYMENT

## TOWN OF READSBORO TAX YEAR 023-2024

<b>1ST</b>	PAYMENT	DUE
09/2	10/2023	
(	OWNER NAM	Œ
SOUER JO	DY	
	PARCEL II	)
T14X490.		
AMOUNT		
DUE		
TUNOMA		0.00
PAID		
Bal		_
Due		

## TOWN OF READSBORO TAX YEAR 023-2024

2NI	PAYMENT DUE					
12/	10/2023					
	OWNER NAME					
SOUER	SOUER JODY					
	PARCEL ID					
T14X490	ο.					
AMOUNT						
DUE						
TRUDOMA	0.00					
PAID	<b>0.</b> 00					
Bal						
Due	<i>,</i>					

## TOWN OF READSBORO TAX YEAR023-2024

PAYMENT DUE
/10/2024
OWNER NAME
ODY
PARCEL ID
0.
0.00
0.00

<b>4</b> TH	PAYMENT	DUE
05	/10/2024	
0	WNER NA	ΜE
SOUER JO	DY	
	PARCEL 1	ID
T14X490		
AMOUNT		
DUE		
AMOUNT		0.00
PAID		0.00
Bal		
Due		









## TOWN OF READSBORO

### PO BOX 187

### READSBORO VT 05350 clerk@readsborovt.org (802) 423-5405

Turn over to the new owner if you have sold this property.

PARCEL ID		BILL	DATE	TAX	YEAR
T09X585.	(	07/18	/2023	2023-	-2024
					,

TAXES UNPAID AFTER THE DUE DATE ARE DELINQUENT. MAXIMUM INTEREST AS ALLOWED BY LAW WILL BE CHARGED IN ADDITION TO A COLLECTORS FEE OF 8%. YOUR COOPERATION IS GREATLY APPRECIATED.

Description: LAND/ & COMMUNITY CLUB

Location: 1359 BOSLEY HILL RD

TAX BILL

SOUTH READSBORO COMMUNITY CLUB C/O PRISCILLA THAYER

12 WEST HILL DRIVE READSBORO VT 05350

 SPAN # 513-161-10700
 SCL CODE: 161

 TOTAL PARCEL ACRES
 42.56

FOR INCOME TAX PURPOSES

ASSESSED VALUE	NONHOMESTEAD
REAL 175,900	175,900
<b>EXEMPTION</b> CONTRACT 175,900	175,900
TOTAL TAXABLE VALUE 0	0
GRAND LIST VALUES 0.00	0.00
MUNICIPAL TAXES  TAX RATE NAME TAX RATE x GRAND LIST = TAX	EDUCATION TAXES  KES TAX RATE NAME TAX RATE * GRAND LIST = TAXES
	See reverse side for education
	tax rate calculation information.
	Payments
	1 09/10/2023 EDUCATION STATE PAYMENT
	2 12/10/2023 TAX SUMMARY Municipal + Education
TOTAL MUNICIPAL TAX	3 03/10/2024 TOTAL TAX 0.00
MUNICIPAL STATE PAYMENT	4 05/10/2024 TOTAL STATE PAYMENT
MINICIPAL NET TAX DIE	TOTAL NET TAX DUE

#### DETACH THE STUBS BELOW AND RETURN WITH YOUR PAYMENT

TOWN OF READSBORO
TAX YEAR 023-2024

1ST PAYMENT DUE
09/10/2023

OWNER NAME
SOUTH READSBORD COMMUNITY

PARCEL ID
T09X585.

AMOUNT
DUE
AMOUNT
PAID

Bal

TOWN OF READSBORO
TAX YEAR 023-2024

2ND PAYMENT DUE

12/10/2023

OWNER NAME

SOUTH READSBORD COMMUNITY

PARCEL ID

T09X585.

AMOUNT
DUE

AMOUNT
PAID

Bal
Due

TOWN OF READSBORO
TAX YEAR023-2024

3RD PAYMENT DUE

03/10/2024

OWNER NAME

SOUTH READSBORO COMMUNITY

PARCEL ID

T09X585.

AMOUNT
DUE

AMOUNT
PAID

Bal
Due

TOWN OF READSBORO
TAX YEAR 2023-2024

4TH	PAYMENT DUE
05	/10/2024
0	WNER NAME
SOUTH RE	ADSBORO COMMUNITY
	PARCEL ID
T09X585	,
AMOUNT	
DUE	
AMOUNT	0.00
PAID	0.00
Bal	
Due	)



Due







## TOWN OF READSBORO

#### PO BOX 187

#### READSBORO VT 05350 clerk@readsborovt.org (802) 423-5405

Turn over to the new owner if you have sold this property.

1,247.39

 PARCEL ID
 BILL DATE
 TAX YEAR

 T15X200.
 07/18/2023
 2023-2024

TAXES UNPAID AFTER THE DUE DATE ARE DELINQUENT. MAXIMUM INTEREST AS ALLOWED BY LAW WILL BE CHARGED IN ADDITION TO A COLLECTORS FEE OF 8%. YOUR COOPERATION IS GREATLY APPRECIATED.

HOUSESITE MUNICIPAL TAX

Description: LAND & DWELLING

TAX BILL

Location: 89 LEE RD

SPEER GARRETT S 89 LEE RD

READSBORO VT 05350-9531

HOUSESITE TAX INFORMATION

SPAN # 513-161-10704 SCL CODE: 161

TOTAL PARCEL ACRES 2.40 HOUSESITE VALUE 121,200

HOUSESITE EDUCATION TAX 1,604.32

HOUSESITE TOTAL TAX 2,851.71

FOR INCOME TAX PURPOSES

	ASSESSED VA	LUE		HOMESTE	AD.	
REAL		122,200		122,200		
TOTAL TAXABLE	E VALUE	122,200		122,200		
GRAND LIST	VALUES	1,222.00		1,222.00		
TAX RATE NAME	MUNICIPAL TA TAX RATE	XES x GRAND LIST =	TAXES	TAX RATE NAME	EDUCATION TAXES  TAX RATE x GRAND LIST =	TAXES
Municipal Local Agreement	1.0189 0.0103	x1,222.00= x1,222.00=	1,245.09 12.59	HOMESTEAD EDUCATION		1,617.56
					rse side for education calculation information.	
				Payments	TOTAL EDUCATION TAX	1,617.56
				1 09/10/2023	EDUCATION STATE PAYMENT EDUCATION NET TAX DUE	
				2 12/10/2023	TAX SUMMARY Municipal + Educati	on
	TOTAL MUNI	CIPAL TAX	1,257.68	3 03/10/2024	TOTAL TAX	2,875.24
,	MUNICIPAL STAT MUNICIPAL NE			4 05/10/2024	TOTAL STATE PAYMENT TOTAL NET TAX DUE	

#### DETACH THE STUBS BELOW AND RETURN WITH YOUR PAYMENT

## TOWN OF READSBORO TAX YEAR 023-2024

1ST PAYMENT DUE 09/10/2023 OWNER NAME

PARCEL ID

SPEER GARRETT S

Due

AMOUNT
DUE

AMOUNT
PAID

Bal

## TOWN OF READSBORO

**TAX YEAR** 023-2024

	$\overline{}$
PAYMENT	DUE
10/2023	
OWNER NA	ME
GARRETT S	
PARCEL 1	D
).	
	0.00
	0.00
	OWNER NA GARRETT S

## TOWN OF READSBORO

TAX YEAR023-2024

3RI	PAYMENT	DUE
03	/10/2024	
	OWNER NAM	Æ
SPEER G	ARRETT S	
	PARCEL I	D
T15X20	0.	
AMOUNT		
DUE		
AMOUNT		0.00
PAID		0.00
Bal		
Due		

<b>4</b> TH	PAYMENT	DUE
05,	/10/2024	
C	WNER NAM	E
SPEER GA	RRETT S	
	PARCEL II	)
T15X200.	,	
AMOUNT		
DUE		
AMOUNT		0.00
PAID		0.00
Bal		•
Due		











## TOWN OF READSBORO

#### PO BOX 187

#### READSBORO VT 05350 clerk@readsborovt.org (802) 423-5405

Turn over to the new owner if you have sold this property.

 PARCEL ID
 BILL DATE
 TAX YEAR

 ALPS010.016
 07/18/2023
 2023-2024

TAXES UNPAID AFTER THE DUE DATE ARE DELINQUENT. MAXIMUM INTEREST AS ALLOWED BY LAW WILL BE CHARGED IN ADDITION TO A COLLECTORS FEE OF 8%. YOUR COOPERATION IS GREATLY APPRECIATED.

Description: LAND

Location: LEBENSDORF LANE

TAX BILL

SPOONER CRYSTAL
SPOONER BLAKE
388 LEBENSDORF LANE
READSBORO VT 05350

 SPAN # 513-161-10084
 SCL CODE: 161

 TOTAL PARCEL ACRES
 1.00

FOR INCOME TAX PURPOSES

		101: 11:00111 1111 10111 0010
ASSESSED VA	LUE	NONHOMESTEAD
REAL	9,600	9,600
TOTAL TAXABLE VALUE	9,600	9,600
GRAND LIST VALUES	96.00	96.00
MUNICIPAL T	AXES	EDUCATION TAXES

	MUNICIPAL T	AXES			EDUCATION TAXES							$\overline{}$
TAX RATE NAME	TAX RATE	x GRAND	LIST =	TAXES	TAX	RATE	NAME		X RATE		ND LIST =	TAXES
Municipal Local Agreement	1.0189 0.0103		x96.00= x96.00=	97.78 0.99		OMESTE	AD EDU	CATION	1.4391		x96.00=	138.15
								erse side for calculation				
						Payme	nts	TOTA	AL EDU	CATION	TAX	138.15
					1	09/	10/202	3 EDUCATION	ON STA	TE PAY	MENT	
								EDUCA!	rion n	ET TAX	DUE	
					2	12/	10/202	3	11	AX SU	MMARY	
								1	Munici	pal +	- Education	
	TOTAL MUNI	CTDAT T	17 V	98.77	3	03/	10/202	4	TOTA	L TAX		236.92
м	UNICIPAL STAT			30.77	4	0.5.7	10/000	TOTAL S	TATE P	AYMENT		
	MUNICIPAL NE				1	05/	10/202		NET T	AX DUE	1	

#### DETACH THE STUBS BELOW AND RETURN WITH YOUR PAYMENT

## TOWN OF READSBORO TAX YEAR 023-2024

1ST PAYMENT DUE

09/10/2023

OWNER NAME

SPOONER CRYSTAL

PARCEL ID

ALPS010.016

AMOUNT
DUE

AMOUNT
PAID

Bal
Due

## TOWN OF READSBORO TAX YEAR 023-2024

2ND PAYMENT DUE

12/10/2023

OWNER NAME

SPOONER CRYSTAL

PARCEL ID

ALPS010.016

AMOUNT
DUE

AMOUNT
PAID

Bal
Due

## TOWN OF READSBORO TAX YEAR023-2024

3RD PAYMENT DUE

03/10/2024

OWNER NAME

SPOONER CRYSTAL

PARCEL ID

ALPS010.016

AMOUNT
DUE

AMOUNT
PAID

Bal
Due

4TH	PAYMEN	1T	DUE `
05	/10/202	4	
C	WNER N	\MI	C
SPOONER	CRYSTAL		
	PARCEL	II	)
ALPS010	.016		
AMOUNT			
DUE			
AMOUNT			0.00
PAID			0.00
Bal			
Due			









## TOWN OF READSBORO

#### PO BOX 187

#### READSBORO VT 05350 clerk@readsborovt.org (802) 423-5405

Turn over to the new owner if you have sold this property.

 PARCEL ID
 BILL DATE
 TAX YEAR

 VTNL064.
 07/18/2023
 2023-2024

TAXES UNPAID AFTER THE DUE DATE ARE DELINQUENT. MAXIMUM INTEREST AS ALLOWED BY LAW WILL BE CHARGED IN ADDITION TO A COLLECTORS FEE OF 8%. YOUR COOPERATION IS GREATLY APPRECIATED.

Description: LAND & DWELLING

TAX BILL

Location: 476 TUNNEL ST

SPRAGUE KEVIN & KEITH & KRIS

WHEELER KELLY

PO BOX 56

READSBORO VT 05350

HOUSESITE TAX INFORMATION

SPAN # 513-161-10706 SCL CODE: 161

TOTAL PARCEL ACRES 2.00

HOUSESITE VALUE 124,300

HOUSESITE EDUCATION TAX 1,645.36 HOUSESITE MUNICIPAL TAX 1,279.28

HOUSESITE TOTAL TAX 2,924.64

ASSESSED VALUE HOMESTEAD

REAL 124,300 124,300

TOTAL TAXABLE VALUE 124,300 1,243.00

GRAND LIST VALUES 1,243.00 1,243.00

	S	AXES	ר אכ	UCATIO	ED							KES	PAL T	MUNICIE	
TAXES	ND LIST =	GRAN	х	RATE	TAX	NAME	RATE	TAX	TAXES	ST =	LIS	k GRAND	ATE	TAX R	TAX RATE NAME
1,645.36	1,243.00=	x1		1.3237		EDUCATION	STEAD		1,266.48 12.80		243.0 243.0		0189		Municipal Local Agreement
		ı <b>.</b>			e side for lculation i										
1,645.36	TAX	ION	CAT	L EDUC	TOTA	nts	Payme								
					EDUCATION EDUCAT	0/2023	09/	1							
on	MMARY Educati				M	.0/2023	12/	2							
2,924.64			-	TOTA	-	0/2024	03/	3	1,279.28			CIPAL T	MUNI	TOTAL	
		ENT	AYM	ATE PA	TOTAL ST	0/2024	05/	4			ENT	E PAYMI	STAT	MUNICIPAL	
		DUE	ΑX	NET TA	TOTAL 1	,	007				OUE	' TAX I	AL NE	MUNICIPA	

#### DETACH THE STUBS BELOW AND RETURN WITH YOUR PAYMENT

TOWN OF READSBORO
TAX YEAR 023-2024

1ST	PAYMENT DUE
09/	10/2023
(	OWNER NAME
SPRAGUE	KEVIN & KEITH &
	PARCEL ID
VTNL064.	
AMOUNT	
DUE	
AMOUNT	0.00
PAID	0.00
Bal	
Due	_

TOWN OF READSBORO

**TAX YEAR** 023-2024

2NE	PAYM	ENT	DUE	
12/	10/20	23		
	OWNER	NAM	Œ	
SPRAGUE	E KEVIN	& KI	EITH 8	¢
	PARCE	LI	D	
VTNL064	1.			
AMOUNT				
DUE				
TRUOMA		_	0.0	.0
PAID			0.0	

TOWN OF READSBORO
TAX YEAR023-2024

3RI	PAYMENT DUE							
03/10/2024								
	OWNER NAME							
SPRAGUE	KEVIN & KEITH &							
	PARCEL ID							
VTNL06	4.							
AMOUNT								
DUE								
AMOUNT	0.00							
PAID	0.00							
Bal								
Due								

**TOWN OF READSBORO TAX YEAR** 2023-2024

<b>4TH</b>	I PAYMENT DUE								
05	05/10/2024								
	WNER NAME								
SPRAGUE	KEVIN & KEITH &								
	PARCEL ID								
VTNL064									
AMOUNT									
DUE									
AMOUNT	0.00								
PAID	0.00								
Bal									
Due									





Bal Due





## TOWN OF READSBORO

#### PO BOX 187

#### READSBORO VT 05350 clerk@readsborovt.org (802) 423-5405

Turn over to the new owner if you have sold this property.

BILL DATE | TAX YEAR PARCEL ID T23X850. 07/18/2023 2023-2024

TAXES UNPAID AFTER THE DUE DATE ARE DELINQUENT. MAXIMUM INTEREST AS ALLOWED BY LAW WILL BE CHARGED IN ADDITION TO A COLLECTORS FEE OF 8%. YOUR COOPERATION IS GREATLY APPRECIATED.

Description: LAND & DWELLING Location: 1858 KING HILL RD

TAX BILL

SPRAGUE LOGAN G SPRAGUE CARALINE M 1858 KING HILL ROAD READSBORO VT 05350

HOUSESITE TAX INFORMATION SPAN # 513-161-10280 SCL CODE: 161 7.58 TOTAL PARCEL ACRES HOUSESITE VALUE 237,000 HOUSESITE EDUCATION TAX 3,137.17 HOUSESITE MUNICIPAL TAX 2,439.20 HOUSESITE TOTAL TAX 5,576.37

FOR INCOME TAX PURPOSES

ASSESSED VALUE				HOMESTEA	D			
REAL		246,800		246,800				
TOTAL TAXABLE	VALUE	246,800		246,800				
GRAND LIST	VALUES	2,468.00		2,468.00				
TAX RATE NAME	MUNICIPAL TAX RATE	XES x GRAND LIST =	TAXES	TAX RATE NAME	EDU TAX I	CATION RATE >	TAXES GRAND LIST =	TAXES
Municipal Local Agreement	1.0189 0.0103	x2,468.00= x2,468.00=	2,514.65 25.42	HOMESTEAD EDUCATION	N 1	.3237	x2,468.00=	3,266.89
					se side for e alculation in			
				Payments	TOTAL	EDUCA	TION TAX	3,266.89
				1 09/10/2023	EDUCATION EDUCATION		PAYMENT TAX DUE	
				2 12/10/2023	Mu		X SUMMARY al + Educati	on
			2,540.07	3 03/10/2024		TOTAL		5,806.96
MT	TOTAL MUNI JNICIPAL STAT		2,340.07	4 05/10/2024	TOTAL STA	TE PAY	MENT	
	MUNICIPAL NE			- 03/10/2024	TOTAL N	ET TAX	DUE	
	DET	יארט שטי פייווים ני	BELOW AND	PETTION WITH VO	ID DAVMENT			

#### TOWN OF READSBORO TAX YEAR 023-2024

1ST	PAYMENT	DUE
09/1	10/2023	
	OWNER NAM	Œ
SPRAGUE	LOGAN G	
:	PARCEL II	)
T23X850.		
AMOUNT		
DUE		
THUOMA		0.00
PAID		0.00
Bal		
Due		,

#### TOWN OF READSBORO **TAX YEAR** 023-2024

2ND PAYMENT DUE 12/10/2023 OWNER NAME SPRAGUE LOGAN G PARCEL ID T23X850. AMOUNT DUE THUUMA 0.00 PAID Bal Due

#### TOWN OF READSBORO **TAX YEAR**023-2024

3RI	PAYMENT DUE
03.	/10/2024
	OWNER NAME
SPRAGUE	LOGAN G
	PARCEL ID
T23X85	0.
AMOUNT	
DUE	
AMOUNT	0.00
PAID	0.00
Bal	
Due	

4TH	PAYME	NT	DUE	
05	/10/202	24		
C	WNER N	AΜ	Е	
SPRAGUE	LOGAN G			
	PARCEL	II	D	
T23X850				
AMOUNT				
DUE				
AMOUNT			0.00	
PAID			0.00	
Bal				
Due				J









## TOWN OF READSBORO

#### PO BOX 187

#### READSBORO VT 05350 clerk@readsborovt.org (802) 423-5405

Turn over to the new owner if you have sold this property.

PARCEL ID BILL DATE TAX YEAR VDP0802. 07/18/2023 2023-2024

TAXES UNPAID AFTER THE DUE DATE ARE DELINQUENT. MAXIMUM INTEREST AS ALLOWED BY LAW WILL BE CHARGED IN ADDITION TO A COLLECTORS FEE OF 8%. YOUR COOPERATION IS GREATLY APPRECIATED.

Description: LAND & DWELLING

TAX BILL

Location: 106 DEPOT ST

SPRAGUE MARSHALL SPRAGUE LUCILLE

**BOX 35** 

READSBORO VT 05350

HOUSESITE TAX INFORMATION

SPAN # 513-161-10707 SCL CODE: 161

0.30 TOTAL PARCEL ACRES HOUSESITE VALUE 102,900

HOUSESITE EDUCATION TAX 1,362.09 HOUSESITE MUNICIPAL TAX

1,059.03 HOUSESITE TOTAL TAX 2,421.12

FOR INCOME TAX PURPOSES

ASSESSED VALUE				HOME	ESTEAD	D
REAL		102,900		102,90	00	
TOTAL TAXABLE	E VALUE	102,900		102,90		
GRAND LIST	VALUES	1,029.00		1,029.0	00	
TAX RATE NAME	MUNICIPAL TAX RATE	AXES x GRAND LIST =	TAXES	TAX RATE N	IAME	EDUCATION TAXES  TAX RATE × GRAND LIST = TAXES
Municipal Local Agreement	1.0189 0.0103	x1,029.00= x1,029.00=	1,048.43 10.60	HOMESTEAD EI	DUCATION	ON 1.3237 x1,029.00= 1,362.09
						se side for education valculation information.
				Paymen	ts	TOTAL EDUCATION TAX 1,362.09
				1 09/10	0/2023	EDUCATION STATE PAYMENT EDUCATION NET TAX DUE
				2 12/10	0/2023	TAX SUMMARY Municipal + Education
	TOTAL MUNI		1,059.03	3 03/10	0/2024	TOTAL TAX 2,421.12
N	MUNICIPAL STAT			4 05/10	)/2024	TOTAL STATE PAYMENT TOTAL NET TAX DUE

#### DETACH THE STUBS BELOW AND RETURN WITH YOUR PAYMENT

TOWN OF READSBORO TAX YEAR 023-2024

1ST PAYMENT DUE 09/10/2023 OWNER NAME SPRAGUE MARSHALL PARCEL ID VDP0802. TUUOMA DUE TUUOMA 0.00 PAID Bal

TOWN OF READSBORO

TAX YEAR 023-2024

	$\overline{}$
PAYMENT	DUE
10/2023	
OWNER NAM	Œ
E MARSHALL	
PARCEL I	D
2.	
	0.00
	0WNER NAME MARSHALL

TOWN OF READSBORO **TAX YEAR**023-2024

3RD PAYMENT DUE 03/10/2024 OWNER NAME SPRAGUE MARSHALL PARCEL ID VDP0802. AMOUNT DUE AMOUNT 0.00 PAID Bal Due

TOWN OF READSBORO **TAX YEAR** 2023-2024

4TH	PAYMEN'	r due `
05	/10/2024	
C	WNER NA	ME
SPRAGUE	MARSHALL	
	PARCEL :	[D
VDP0802	,	
AMOUNT		
DUE		
AMOUNT		0.00
PAID		0.00
Bal		
Due		



Due







## TOWN OF READSBORO

#### PO BOX 187

#### READSBORO VT 05350 clerk@readsborovt.org (802) 423-5405

Turn over to the new owner if you have sold this property.

PARCEL ID BILL DATE | TAX YEAR T01X765. 07/18/2023 2023-2024

TAXES UNPAID AFTER THE DUE DATE ARE DELINQUENT. MAXIMUM INTEREST AS ALLOWED BY LAW WILL BE CHARGED IN ADDITION TO A COLLECTORS FEE OF 8%. YOUR COOPERATION IS GREATLY APPRECIATED.

Description: LAND & CAMP

TAX BILL

Location: STAMFORD / READSBORO LINE

SPAN # 513-161-10866 SCL CODE: 161 TOTAL PARCEL ACRES 2.39

ST MICHAEL ORGANIZATION LLC TRUSTEE 105 RONDEAU ROAD

STAMFORD VT 05352

MUNICIPAL NET TAX DUE

FOR INCOME TAX PURPOSES

	ASSESSED VALUE	E				NONE	HOMESTEAD	
REAL		78 <b>,</b> 300					78,300	
TOTAL TAXABLE	-	78,300					78,300	
GRAND LIST		783.00					783.00	
TAX RATE NAME	MUNICIPAL TAXE TAX RATE x	S GRAND LIST =	TAXES	TAX RATE NAME	EDU TAX	CATION TAXE RATE x GRA	S ND LIST =	TAXES
Municipal Local Agreement	1.0189 0.0103	x783.00= x783.00=	797.80 8.06	NONHOMESTEAD EDUC	CATION :	1.4391	x783.00=	1,126.82
				tax rate	calculation in		. mav	1,126.82
				Payments 1 09/10/2023	EDUCATION	STATE PAY	MENT	1,120.02
				2 12/10/2023		TAX SU		on
	TOTAL MUNICI		805.86	3 03/10/2024		TOTAL TAX		1,932.68
l M	MUNICIPAL STATE	PAYMENT		4 05/10/2024	TOTAL STA	TE PAYMENT		

#### DETACH THE STUBS BELOW AND RETURN WITH YOUR PAYMENT

TOWN OF READSBORO **TAX YEAR** 023-2024

1ST	PAYMENT DUE						
09/10/2023							
(	OWNER NAME						
ST MICHA	EL ORGANIZATION						
1	PARCEL ID						
T01X765.							
AMOUNT							
DUE							
TUOMA	0.00						
PAID	0.00						
Bal							
Due							

TOWN OF READSBORO TAX YEAR 023-2024

PAYMENT DUE							
12/10/2023							
OWNER NAME							
HAEL ORGANIZATION							
PARCEL ID							
T01X765.							
0.00							
<b>0.00</b>							

TOWN OF READSBORO **TAX YEAR**023-2024

TOTAL NET TAX DUE

05/10/2024

3RI	PAYMENT DUE							
03/10/2024								
OWNER NAME								
ST MICH	AEL ORGANIZATION							
	PARCEL ID							
T01X76	5.							
AMOUNT								
DUE								
AMOUNT	0.00							
PAID	0.00							
Bal								
Due								

<b>4TH</b>	PAYMENT DUE						
05/10/2024							
C	WNER NAME						
ST MICHA	EL ORGANIZATION						
	PARCEL ID						
T01X765.	,						
AMOUNT							
DUE							
AMOUNT	0.00						
PAID	0.00						
Bal							
Due							









## TOWN OF READSBORO

#### PO BOX 187

#### READSBORO VT 05350 clerk@readsborovt.org (802) 423-5405

Turn over to the new owner if you have sold this property.

PARCEL ID BILL DATE TAX YEAR ALPS080.036 07/18/2023 2023-2024

TAXES UNPAID AFTER THE DUE DATE ARE DELINQUENT. MAXIMUM INTEREST AS ALLOWED BY LAW WILL BE CHARGED IN ADDITION TO A COLLECTORS FEE OF 8%. YOUR COOPERATION IS GREATLY APPRECIATED.

HOUSESITE MUNICIPAL TAX

Description: LAND & DWELLING

TAX BILL

Location: 900 HEARTWELLVILLE VIEW DR

STACY BARBARA PO BOX 773

WILLIAMSTOWN MA 01267

HOUSESITE TAX INFORMATION

SPAN # 513-161-10647 SCL CODE: 161

TOTAL PARCEL ACRES 1.20 HOUSESITE VALUE 176,200

HOUSESITE EDUCATION TAX 2,332.36

1,813.44 HOUSESITE TOTAL TAX 4,145.80

FOR INCOME TAX PURPOSES

	ASSESSED VA	LUE			HOMESTEA	D			
REAL		176,200			176,200				
TOTAL TAXABLE	. VALUE	176,200			176 <b>,</b> 200				
GRAND LIST	VALUES	1,762.00		1	,762.00				
TAX RATE NAME	MUNICIPAL TA	XES x GRAND LIST =	TAXES	TAX	RATE NAME		EDUCATION TAX RATE	N TAXES x GRAND LIST =	TAXES
	1.0189 0.0103	x1,762.00= x1,762.00=	1,795.29 18.15	HOME:	STEAD EDUCATIO	N	1.3237	x1,762.00=	2,332.36
					See rever tax rate c		for education informa		
					Payments	7 <b>T</b> (	TAL EDU	CATION TAX	2,332.36
				1	09/10/2023			TE PAYMENT ET TAX DUE	
				2	12/10/2023			AX SUMMARY pal + Educat:	ion
	TOTAL MUNI		1,813.44	3	03/10/2024	попат		AL TAX	4,145.80
M	MUNICIPAL STAT MUNICIPAL NE			4	05/10/2024		STATE P.		

#### DETACH THE STUBS BELOW AND RETURN WITH YOUR PAYMENT

TOWN OF READSBORO **TAX YEAR** 023-2024

1ST	PAYMENT	DUE
09/1	10/2023	
(	OWNER NAM	Æ
STACY BA	RBARA	
1	PARCEL II	)
ALPS080.	036	
AMOUNT		
DUE		
TUOMA		0.00
PAID		0.00
Bal		
Due		

TOWN OF READSBORO

**TAX YEAR** 023-2024

PAYMENT DUE
10/2023
OWNER NAME
BARBARA
PARCEL ID
0.036
0.00
0.00
,

TOWN OF READSBORO TAX YEAR023-2024

3RI	PAYMENT DUE						
03/10/2024							
	OWNER NAME						
STACY B	ARBARA						
	PARCEL ID						
ALPS08	0.036						
AMOUNT							
DUE							
AMOUNT	0.00						
PAID	0.00						
Bal							
Due							

4TH	I PAYN	<b>T</b> IMENT	DUE	
05	/10/2	024		
C	WNER	NAM	E	
STACY BA	RBARA			
	PARCE	EL I	D	
ALPS080	.036			
AMOUNT				
DUE				
AMOUNT			0.0	١٥
PAID			0.0	0
Bal				
Due				











## TOWN OF READSBORO

### PO BOX 187

### READSBORO VT 05350 clerk@readsborovt.org (802) 423-5405

Turn over to the new owner if you have sold this property.

PARCEL ID	BILL DATE	TAX YEAR
T14X510.	07/18/2023	2023-2024

TAXES UNPAID AFTER THE DUE DATE ARE DELINQUENT. MAXIMUM INTEREST AS ALLOWED BY LAW WILL BE CHARGED IN ADDITION TO A COLLECTORS FEE OF 8%. YOUR COOPERATION IS GREATLY APPRECIATED.

Description: LAND

Location: WEST HILL DR

TAX BILL

STASISHIN OLGA 61-69 69TH PLACE MIDDLE VILLAGE NY 11379 SPAN # 513-161-10443 SCL CODE: 161 TOTAL PARCEL ACRES 13.59

FOR INCOME TAX PURPOSES

ASSESSED VA	LUE	NONHOMESTEAD
REAL	65,000	65,000
mama. mawana watun		55.000
TOTAL TAXABLE VALUE	65,000	65,000
GRAND LIST VALUES	650.00	650.00
MUNICIPAL T	AXES	EDUCATION TAXES

MUNICIPAL TAXES								E	DUCATIO	T TAYE	٩	$\overline{}$
TAX RATE NAME	TAX RATE	x GRAND	LIST =	TAXES	TAX	RATE	NAME		RATE		ND LIST =	TAXES
Municipal Local Agreement	1.0189 0.0103		50.00= 50.00=	662.28 6.70		OMESTE	AD EDU	JCATION	1.4391		x650.00=	935.42
								verse side for e calculation				
						Payme	nts		L EDUC			935.42
					1	09/	10/202		N STAT			
					2	12/	10/202				MMARY	
					3	03/	10/202			pal + L TAX	Educat	ion 1,604.40
	TOTAL MUNI			668.98	4			TOTAL ST				1,001.10
M	UNICIPAL STAT MUNICIPAL NE				4	05/	10/202		NET TA	X DUE		

#### DETACH THE STUBS BELOW AND RETURN WITH YOUR PAYMENT

#### TOWN OF READSBORO **TAX YEAR** 023-2024

1ST	PAYMENT DUE							
09/2	10/2023							
OWNER NAME								
STASISHIN OLGA								
	PARCEL ID							
T14X510.								
AMOUNT								
DUE								
TUUOMA	0.00							
PAID	0.00							
Bal								
Due								

#### TOWN OF READSBORO TAX YEAR 023-2024

2NI	PAYMENT	DUE						
12/	10/2023							
OWNER NAME								
STASIS	STASISHIN OLGA							
	PARCEL II	)						
T14X51	0.							
AMOUNT								
DUE								
TUOMA		0.00						
PAID								
Bal								
Due								

#### TOWN OF READSBORO **TAX YEAR**023-2024

3RI	PAYMENT DUE
03,	/10/2024
	OWNER NAME
STASISH	IN OLGA
	PARCEL ID
T14X51	0.
AMOUNT	
DUE	
AMOUNT	0.00
PAID	0.00
Bal	
Due	

<b>4</b> TH	PA	YME	T	DUE	
05.	/10	/202	4		
C	WNE	R N	AMI	C	
STASISHI	N OI	ιGΑ			
	PAR	CEL	II	)	
T14X510.					
TRUOMA					
DUE					
AMOUNT				0.0	۱0
PAID				0.0	, 0
Bal					
Due					











## TOWN OF READSBORO

#### PO BOX 187

#### READSBORO VT 05350 clerk@readsborovt.org (802) 423-5405

Turn over to the new owner if you have sold this property.

PARCEL ID	BILL DATE	TAX YEAR
T32X430.	07/18/2023	2023-2024

TAXES UNPAID AFTER THE DUE DATE ARE DELINQUENT. MAXIMUM INTEREST AS ALLOWED BY LAW WILL BE CHARGED IN ADDITION TO A COLLECTORS FEE OF 8%. YOUR COOPERATION IS GREATLY APPRECIATED.

Description: LAND & CAMP Location: 1131 DAUBNEY DR

TAX BILL

SPAN # 513-161-10829 SCL CODE: 161 TOTAL PARCEL ACRES 57.00

STATE STREET GROUP INTERNATIONAL LLC

PO BOX 90

SHELBURNE FALLS MA 01370

FOR INCOME TAX PURPOSES

	ASSESSED VA	ALUE				NONHOMESTEAD	
REAL		191,400				191,400	
TOTAL TAXABLE	VALUE	191,400				191,400	
GRAND LIST	VALUES	1,914.00				1,914.00	
	MUNICIPAL T	AXES			EDUCATIO	N TAXES	$\longrightarrow$
TAX RATE NAME	TAX RATE	x GRAND LIST =	TAXES	TAX RATE NAME	TAX RATE	x GRAND LIST =	TAXES
Municipal	1 0189	v1 914 00=	1 950 17				

MUNICIPAL TAXES						EDUCATION TAXES							
TAX RATE NAME	TAX RATE	x GRAND	LIST =	TAXES	TAX	RATE	NAME	TA	X RATE	×	GRAN	D LIST :	= TAXES
Municipal Local Agreement	1.0189 0.0103		14.00= 14.00=	1,950.17 19.71		OMESTE	AD EDU	JCATION	1.439	91	x1	,914.00=	2,754.4
								erse side for calculation					
					-	Payme	nts	TOT	AL ED	JCA!	TION	TAX	2,754.4
					1	09/1	10/202	EDUCATI EDUCA					
					2	12/1	10/202					MARY	
					3	02/1	10/202		Munic	ipa	al +	Educat	
	TOTAL MUNI	CIPAL T	AX	1,969.88	_	03/1	10/202	.4	TO:	ľAL	TAX		4,724.3
MU	JNICIPAL STA	TE PAYME	NT		4	05/1	10/202	TOTAL S	TATE	PAY	MENT		
	MUNICIPAL NE	TAX D	JE			33/ 1	20,202	TOTAL	NET '	TAX	DUE		

#### DETACH THE STUBS BELOW AND RETURN WITH YOUR PAYMENT

#### TOWN OF READSBORO **TAX YEAR** 023-2024

1ST PAYMENT DUE 09/10/2023 OWNER NAME STATE STREET GROUP PARCEL ID T32X430. **AMOUNT** DUE THUUNA 0.00 PAID Bal Due

## TOWN OF READSBORO

**TAX YEAR** 023-2024

2NE	PAYMENT DUE							
12/10/2023								
OWNER NAME								
STATE STREET GROUP								
	PARCEL ID							
T32X430	).							
AMOUNT								
DUE								
AMOUNT	0.00							
PAID	0.00							
Bal	_							
Due								

## TOWN OF READSBORO

**TAX YEAR**023-2024

3RI	PAY	MENT	DUE	1
03.	/10/2	024		
	OWNE	R NAM	E	_
STATE S	TREET	GROUP		
	PARC	EL II	)	
T32X43	0.			
AMOUNT				
DUE				
AMOUNT			0.00	
PAID			0.00	
Bal				
Due			_	J

<b>4</b> TH	PAYMENT	DUE	`
05.	/10/2024		
O	WNER NAM	Œ	
STATE ST	REET GROUP		
	PARCEL II	)	
T32X430.			
AMOUNT			
DUE			
AMOUNT		0.00	
PAID		0.00	
Bal			
Due			J









## TOWN OF READSBORO

#### PO BOX 187

#### READSBORO VT 05350 clerk@readsborovt.org (802) 423-5405

Turn over to the new owner if you have sold this property.

 PARCEL ID
 BILL DATE
 TAX YEAR

 ALPS010.031
 07/18/2023
 2023-2024

TAXES UNPAID AFTER THE DUE DATE ARE DELINQUENT. MAXIMUM INTEREST AS ALLOWED BY LAW WILL BE CHARGED IN ADDITION TO A COLLECTORS FEE OF 8%. YOUR COOPERATION IS GREATLY APPRECIATED.

Description: LAND

Location: LEBENSDORF LANE

TAX BILL

STETSON MICHAEL J. 28 HOLLY LANE SHIRLEY NY 11967-0000 
 SPAN # 513-161-10622
 SCL CODE: 161

 TOTAL PARCEL ACRES
 1.00

FOR INCOME TAX PURPOSES

ASSESSED VA	LUE	NONHOMESTEAD
REAL	12,000	12,000
TOTAL TAXABLE VALUE	12,000	12,000
GRAND LIST VALUES	120.00	120.00
1/11/17/27/27	31197	HOUGH HEAVE HEAVED

MUNICIPAL TAXES									EDUCATI	ON TAX	ES		$\overline{}$
TAX RATE NAME	TAX RATE	x GRAND	LIST =	TAXES	TAX	RATE	NAME	T	AX RATE	x GR	AND LIST	=	TAXES
Municipal Local Agreement	1.0189 0.0103		20.00= 20.00=	122.23 1.24		OMESTE	AD EDU	CATION	1.439	1	x120.00	=	172.69
								erse side fo calculation					
						Payme	nts	TO	AL EDU	CATIO	N TAX		172.69
					1	09/	10/202	3 EDUCAT:	ON STA	TE PA	YMENT		
								EDUC	ATION N	ET TA	X DUE		
					2	12/	10/202	3		TAX S	UMMARY		
									Munic	ipal	+ Educa	ation	
				100 47	3	03/	10/202	4	TOT	AL TA	K		296.16
	TOTAL MUNI			123.47	_			TOTAL S	STATE E	AYMEN	т		
MU	JNICIPAL STAT				4	05/	10/202	4					
	MUNICIPAL NE	ET TAX D	UE					TOTAL	L NET 1	AX DU.	E		

#### DETACH THE STUBS BELOW AND RETURN WITH YOUR PAYMENT

TOWN OF READSBORO
TAX YEAR 023-2024

1ST	PAYMENT DUE
09/1	10/2023
(	WNER NAME
STETSON	MICHAEL J.
1	PARCEL ID
ALPS010.	031
AMOUNT	
DUE	
TUONA	0.00
PAID	0.00
Bal	
Due	

TOWN OF READSBORO
TAX YEAR 023-2024

2ND PAYMENT DUE

12/10/2023

OWNER NAME

STETSON MICHAEL J.

PARCEL ID

ALPS010.031

AMOUNT
DUE

AMOUNT
PAID

Bal
Due

TOWN OF READSBORO
TAX YEAR023-2024

3RI	PAYMENT DUE
03.	/10/2024
	OWNER NAME
STETSON	MICHAEL J.
	PARCEL ID
ALPS01	0.031
AMOUNT	
DUE	
AMOUNT	0.00
PAID	0.00
Bal	
Due	

<b>4</b> TH	PAYMEN	T D	UE	`
05/10/2024				
	WNER NA	ME.		
STETSON	MICHAEL	J.		
	PARCEL	ID		
ALPS010	.031			
AMOUNT				
DUE				
AMOUNT			0.00	
PAID			0.00	
Bal	·			
Due				









## TOWN OF READSBORO

### PO BOX 187

### READSBORO VT 05350 clerk@readsborovt.org (802) 423-5405

Turn over to the new owner if you have sold this property.

PARCEL ID	BILL DATE	TAX YEAR
ALPS010.020	07/18/2023	2023-2024

TAXES UNPAID AFTER THE DUE DATE ARE DELINQUENT. MAXIMUM INTEREST AS ALLOWED BY LAW WILL BE CHARGED IN ADDITION TO A COLLECTORS FEE OF 8%. YOUR COOPERATION IS GREATLY APPRECIATED.

Description: LAND

Location: MATTENBERG AVE

TAX BILL

STETSON MICHAEL J. 28 HOLLY LANE SHIRLEY NY 11967 

 SPAN # 513-161-10304
 SCL CODE: 161

 TOTAL PARCEL ACRES
 2.20

FOR INCOME TAX PURPOSES

ASSESSED V	ALUE	NONHOMESTEAD
REAL	14,200	14,200
TOTAL TAXABLE VALUE	14,200	14,200
GRAND LIST VALUES	142.00	142.00

$\succ$	MUNICIPAL TAXE	7.5				EDUCATION TAXES	$\overline{}$
TAX RATE NAME		GRAND LIST =	TAXES	TAX RATI	NAME		TAXES
Municipal Local Agreement	1.0189 0.0103	x142.00= x142.00=	144.67 1.46	NONHOMEST	EAD EDU	UCATION 1.4391 x142.00=	204.35
						verse side for education e calculation information.	
				Payn	ents	TOTAL EDUCATION TAX	204.35
				1 09	/10/202	EDUCATION STATE PAYMENT EDUCATION NET TAX DUE	
				2 12	/10/202	TAX SUMMARY	
				2	/ /	Municipal + Education	
	TOTAL MUNICI	IPAL TAX	146.13	3 03	/10/202	TOTAL TAX	350.48
MU	JNICIPAL STATE			4 05	/10/202	TOTAL STATE PAYMENT	
	MUNICIPAL NET	TAX DUE				TOTAL NET TAX DUE	

#### DETACH THE STUBS BELOW AND RETURN WITH YOUR PAYMENT

## TOWN OF READSBORO TAX YEAR 023-2024

		$\overline{}$	
1ST	PAYMENT	DUE	
09/	10/2023		
(	OWNER NAM	Œ	
STETSON	MICHAEL J.		
	PARCEL II	)	
ALPS010.020			
AMOUNT			
DUE			
TRUOMA		0.00	
PAID		0.00	
Bal			
Due		,	

## TOWN OF READSBORO TAX YEAR 023-2024

2NE	PAYMENT DUE			
12/	12/10/2023			
	OWNER NAME			
STETSO	N MICHAEL J.			
	PARCEL ID			
ALPS010	0.020			
AMOUNT	_			
DUE				
TUUOMA	0.00			
PAID	0.00			
Bal				
Due				

## TOWN OF READSBORO TAX YEAR023-2024

3RI	PAYMENT DUE
03,	/10/2024
	OWNER NAME
STETSON	MICHAEL J.
	PARCEL ID
ALPS01	0.020
AMOUNT	
DUE	
AMOUNT	0.00
PAID	0.00
Bal	
Due	

<b>4</b> TH	PAYMENT DUE
05	/10/2024
	WNER NAME
STETSON	MICHAEL J.
	PARCEL ID
ALPS010	.020
AMOUNT	
DUE	
AMOUNT	0.00
PAID	0.00
Bal	
Due	









123000173

## TOWN OF READSBORO

### PO BOX 187

### READSBORO VT 05350 clerk@readsborovt.org (802) 423-5405

Turn over to the new owner if you have sold this property.

PARCEL ID	BILL DATE	TAX YEAR
T15X303.	07/18/2023	2023-2024

TAXES UNPAID AFTER THE DUE DATE ARE DELINQUENT. MAXIMUM INTEREST AS ALLOWED BY LAW WILL BE CHARGED IN ADDITION TO A COLLECTORS FEE OF 8%. YOUR COOPERATION IS GREATLY APPRECIATED.

Description: LAND

Location: 459 BILL T DRIVE

TAX BILL

STEWART JOHN 54 PALISADE AVE

TRUMBULL CT 06611-3041

SPAN # 513-161-10918 SCL CODE: 161 TOTAL PARCEL ACRES 5.30

FOR INCOME TAX PURPOSES

ASSESSED VA	LUE	NONHOMESTEAD
REAL	35,400	35,400
TOTAL TAXABLE VALUE	35,400	35,400
GRAND LIST VALUES	354.00	354.00
MINICIPAL T	AXES	EDUCATION TAXES

	MUNICIPAL T	AXES						I	DUCATIO	N TAXE	ES	$\overline{}$
TAX RATE NAME	TAX RATE	x GRAND	LIST =	TAXES	TAX	RATE	NAME	TA	X RATE	x GRA	AND LIST =	TAXES
Municipal Local Agreement	1.0189 0.0103		54.00= 54.00=	360.67 3.65	NONH	OMESTE	AD EDU	CATION	1.4391		x354.00=	509.44
								erse side for calculation				
						Payme	nts	TOT	AL EDU	CATION	TAX	509.44
					1	09/	10/202		ON STA			
					2	12/	10/202				JMMARY	
				364.32	3	03/	10/202			pal - AL TAX	F Educati	on 873.76
MU	TOTAL MUNI NICIPAL STAT			304.32	4	05/	10/202	TOTAL S	TATE P.	AYMENT	r	
	MUNICIPAL NE	TAX D	UE			007	10,202		NET T	AX DUE	E	

#### DETACH THE STUBS BELOW AND RETURN WITH YOUR PAYMENT

#### TOWN OF READSBORO **TAX YEAR** 023-2024

1ST PAYMENT DUE 09/10/2023 OWNER NAME STEWART JOHN PARCEL ID T15X303. **AMOUNT** DUE THUUNA 150.58 PAID Bal Due

## TOWN OF READSBORO

**TAX YEAR** 023-2024

2NE	PAYMENT DUE
12/	10/2023
	OWNER NAME
STEWART	T JOHN
	PARCEL ID
T15X303	3.
AMOUNT	
DUE	
TRUOMA	0.00
PAID	0.00
Bal	
Due	

#### TOWN OF READSBORO **TAX YEAR**023-2024

3RD PAYMENT DUE 03/10/2024 OWNER NAME STEWART JOHN PARCEL ID T15X303. AMOUNT DUE AMOUNT 0.00 PAID Bal Due

4TH	PAY	MENT	DUE					
05	/10/2	024						
OWNER NAME								
STEWART	JOHN							
	PARC	EL I	D					
T15X303								
AMOUNT								
DUE								
AMOUNT			0.0	<b>1</b> 0				
PAID			0.0	<i>3</i> 0				
Bal								
Due								









## TOWN OF READSBORO

#### PO BOX 187

### READSBORO VT 05350 clerk@readsborovt.org (802) 423-5405

Turn over to the new owner if you have sold this property.

PARCEL ID	BILL DATE	TAX YEAR
T18X140.	07/18/2023	2023-2024

TAXES UNPAID AFTER THE DUE DATE ARE DELINQUENT. MAXIMUM INTEREST AS ALLOWED BY LAW WILL BE CHARGED IN ADDITION TO A COLLECTORS FEE OF 8%. YOUR COOPERATION IS GREATLY APPRECIATED.

Description: LAND Location: SMITH DRIVE

TAX BILL

STILLWAUGH JORDAN S STILLWAUGH ERICA A 171 WELLS AVE

NORTH ADAMS MA 01247

SPAN # 513-161-10860 SCL CODE: 161 TOTAL PARCEL ACRES 32.00

FOR INCOME TAX PURPOSES

į	SSESSED VA	TOE					NONHOMESTEAD	
REAL		49,600					49,600	
TOTAL TAXABLE	VALUE	49,600					49,600	
GRAND LIST V	ALUES	496.00					496.00	
	MUNICIPAL T	AXES			ED	UCATIO	N TAXES	$\overline{}$
TAX RATE NAME	TAX RATE	x GRAND LIST =	TAXES	TAX RATE NAME	TAX	RATE	x GRAND LIST =	TAXES
Municipal Local Agreement	1.0189 0.0103	x496.00= x496.00=	505.34 5.11	NONHOMESTEAD EDUCATION		1.4391	x496.00=	713.79
				See reverse si tax rate calcul				
								-40 -0

	TOTAL MUNICIP. ICIPAL STATE P. UNICIPAL NET T.	AYMENT	510.45	4	05/10/2024	TOTAL STA	TE PAYMEN		·
			E10 4E	3	03/10/2024		TOTAL TAX		1,224.24
				2	12/10/2023	Mu		UMMARY + Educati	on
				1	09/10/2023	EDUCATION EDUCATION	STATE PA ON NET TA		
						se side for e alculation in TOTAL		N TAX	713.79
Municipal Local Agreement	1.0189	x496.00= x496.00=	505.34 5.11	NONE	HOMESTEAD EDUCA	_	.4391	x496.00=	713.79

#### DETACH THE STUBS BELOW AND RETURN WITH YOUR PAYMENT

#### TOWN OF READSBORO **TAX YEAR** 023-2024

1ST PAYMENT DUE 09/10/2023 OWNER NAME STILLWAUGH JORDAN S PARCEL ID T18X140. TUUOMA DUE THUUNA 0.00 PAID Bal Due

## TOWN OF READSBORO

**TAX YEAR** 023-2024

					_		
2NE	PA	YMEN	T	DUE			
12/10/2023							
OWNER NAME							
STILLWA	AUGH	JORDA	ΛN	S			
	PAF	RCEL	II	)			
T18X140	).						
AMOUNT							
DUE							
TRUOMA				0.0	0.0		
PAID							
Bal							
Due							

#### TOWN OF READSBORO **TAX YEAR**023-2024

3RD PAYMENT DUE 03/10/2024 OWNER NAME STILLWAUGH JORDAN S PARCEL ID T18X140. AMOUNT DUE AMOUNT 0.00 PAID Bal Due

<b>4</b> TH	P	AYN	4EN	T	DUE	)	
05.	/10	)/2	024	1			
OWNER NAME							
STILLWAU	GH	JOR	DAN	S			
	PA	RCI	EL.	ID	1		
T18X140.							
AMOUNT							
DUE							
AMOUNT					0.00		
PAID					0.00		
Bal							
Due						J	











## TOWN OF READSBORO

### PO BOX 187

### READSBORO VT 05350 clerk@readsborovt.org (802) 423-5405

Turn over to the new owner if you have sold this property.

PARCEL ID	BILL DATE	TAX YEAR
T15X700.	07/18/2023	2023-2024

TAXES UNPAID AFTER THE DUE DATE ARE DELINQUENT. MAXIMUM INTEREST AS ALLOWED BY LAW WILL BE CHARGED IN ADDITION TO A COLLECTORS FEE OF 8%. YOUR COOPERATION IS GREATLY APPRECIATED.

Description: LAND & DWELLING Location: 194 BILL T DRIVE

TAX BILL

TOTAL PARCEL ACRES

SPAN # 513-161-10799 SCL CODE: 161

1.00

STODDARD **JOSHUA** STODDARD JULIA 564 MAIN STREET

SOUTH WINDSOR CT 06074

FOR INCOME TAX PURPOSES

ASSESSED V	ALUE	NONHOMESTEAD
REAL	106,200	106,200
TOTAL TAXABLE VALUE	106,200	106,200
GRAND LIST VALUES	1,062.00	1,062.00
MUNICIPAL	TAXES	EDUCATION TAXES

	MUNICIPAL '	TAXES							ED	UCATIO	I NC	'AXES	5		
TAX RATE NAME	TAX RATE	x GRAN	D LIST =	TAXES	TAX	RATE	NAME		TAX	RATE	x	GRAN	D LIS	T =	TAXES
Municipal Local Agreement	1.0189 0.0103		,062.00= ,062.00=	1,082.06 10.94		OMESTE	AD EDU	JCATION		1.4391		x1	,062.0	0=	1,528.32
								erse side calculat				1.			
						Payme	nts	<b>T</b>	OTA	L EDU	CAT	ION	TAX		1,528.32
					1	09/	10/202			N STA ION N					
					2	12/	10/202	3	Mi				MARY Educ	atio	
	TOTAL MUN	IICIPAL	TAX	1,093.00	3	03/	10/202			TOT	AL '	TAX			2,621.32
MΩ	UNICIPAL STA	TE PAYN	MENT		4	05/	10/202	TOTAI	ST	ATE P	AYM	ENT			
	MUNICIPAL N	ET TAX	DUE					TOT	'AL I	NET T	AX	DUE			

#### DETACH THE STUBS BELOW AND RETURN WITH YOUR PAYMENT

#### TOWN OF READSBORO **TAX YEAR** 023-2024

1ST	PAYMENT	T DUE
09/1	0/2023	
C	WNER NA	AME
STODDARD	JOSHUA	7
]	PARCEL :	ID
T15X700.		
AMOUNT		
DUE		
TUONA		0.00
PAID		0.00
Bal		
Due		

#### TOWN OF READSBORO TAX YEAR 023-2024

2NE	) P.	AYMEN'	r DUE	_				
12/10/2023								
	OWI	NER NA	ME					
STODDA	RD	JOSHU	A					
	PA	RCEL	ID					
T15X700	٠.							
AMOUNT								
DUE								
TRUOMA			0.00					
PAID			0.00					
Bal								
Due				ر				

#### TOWN OF READSBORO **TAX YEAR**023-2024

3RI	D PAYMENT DUE
03,	/10/2024
	OWNER NAME
STODDAR	D JOSHUA
	PARCEL ID
T15X70	0.
AMOUNT	
DUE	
AMOUNT	0.00
PAID	0.00
Bal	
Due	

<b>4</b> TH	PAYMENT	DUE
05,	/10/2024	
C	WNER NAM	C.
STODDARD	JOSHUA	
	PARCEL II	)
T15X700.		
AMOUNT		
DUE		
AMOUNT		0.00
PAID		0.00
Bal		
Due		









## TOWN OF READSBORO

#### PO BOX 187

### READSBORO VT 05350 clerk@readsborovt.org (802) 423-5405

Turn over to the new owner if you have sold this property.

PARCEL ID	BILL DATE	TAX YEAR
ALPS010.078	07/18/2023	2023-2024

TAXES UNPAID AFTER THE DUE DATE ARE DELINQUENT. MAXIMUM INTEREST AS ALLOWED BY LAW WILL BE CHARGED IN ADDITION TO A COLLECTORS FEE OF 8%. YOUR COOPERATION IS GREATLY APPRECIATED.

Description: LAND

Location: ALPENDORF AVE

TAX BILL

STOLESON SCOTT STOLESON MARK 114 SANDERS ROAD SUGAR GROVE PA 16350 SPAN # 513-161-10715 SCL CODE: 161 TOTAL PARCEL ACRES 1.20

FOR INCOME TAX PURPOSES

		101(11(001111 11111 10111 00110
ASSESSED VA	LUE	NONHOMESTEAD
REAL	9,900	9,900
TOTAL TAXABLE VALUE	9,900	9,900
GRAND LIST VALUES	99.00	99.00
MIINTOTDAT TO	AVEC	Philoapton Payes

$\succeq$	MUNICIPAL TAXE	٩				EDUCATION TAX	7.0	$\overline{}$
TAX RATE NAME		GRAND LIST =	TAXES	TAX RATE	NAME		AND LIST =	TAXES
Municipal Local Agreement	1.0189 0.0103	x99.00= x99.00=	100.87	NONHOMESTI	EAD EDU	CATION 1.4391	x99.00=	142.47
						erse side for education calculation information.		
				Paym	ents	TOTAL EDUCATION		142.47
				1 09/	10/202	EDUCATION STATE PARE EDUCATION NET TAX		
				2 12/	10/202		JMMARY	
			101.00	3 03,	10/202		+ Education	244.36
M	TOTAL MUNICI UNICIPAL STATE		101.89	4 05.	10/202	TOTAL STATE PAYMEN		
	MUNICIPAL NET			- 05/	10/202	TOTAL NET TAX DU	C	

#### DETACH THE STUBS BELOW AND RETURN WITH YOUR PAYMENT

#### TOWN OF READSBORO **TAX YEAR** 023-2024

1ST	PAYMENT	DUE
09/1	L0/2023	
(	OWNER NAM	Œ
STOLESON	SCOTT	
1	PARCEL II	)
ALPS010.	078	
AMOUNT		
DUE		
TUNOMA		0.00
PAID		0.00
Bal		
Due		

#### TOWN OF READSBORO **TAX YEAR** 023-2024

2NE	PAYMENT	DUE				
12/	10/2023					
	OWNER NAM	E				
STOLES	ON SCOTT					
	PARCEL II	<b>o</b>				
ALPS010.078						
AMOUNT						
DUE						
TRUOMA		0.00				
PAID						
Bal						
Due						

#### TOWN OF READSBORO **TAX YEAR**023-2024

3RI	PAYMENT DUE
03,	/10/2024
	OWNER NAME
STOLESO	N SCOTT
	PARCEL ID
ALPS01	0.078
AMOUNT	
DUE	
AMOUNT	0.00
PAID	0.00
Bal	
Due	

<b>4</b> TH	PAYMENT	DUE
05	/10/2024	
0	WNER NAM	2
STOLESON	SCOTT	
	PARCEL II	)
ALPS010	.078	
AMOUNT		
DUE		
AMOUNT		0.00
PAID		0.00
Bal		
Due		









## TOWN OF READSBORO

### PO BOX 187

### READSBORO VT 05350 clerk@readsborovt.org (802) 423-5405

Turn over to the new owner if you have sold this property.

 PARCEL ID
 BILL DATE
 TAX YEAR

 ALPS020.239
 07/18/2023
 2023-2024

TAXES UNPAID AFTER THE DUE DATE ARE DELINQUENT. MAXIMUM INTEREST AS ALLOWED BY LAW WILL BE CHARGED IN ADDITION TO A COLLECTORS FEE OF 8%. YOUR COOPERATION IS GREATLY APPRECIATED.

Description: LAND

Location: ALPENWALD LANE

TAX BILL

STOLESON SCOTT STOLESON MARK 114 SANDERS ROAD SUGAR GROVE PA 16350 
 SPAN # 513-161-10716
 SCL CODE: 161

 TOTAL PARCEL ACRES
 1.20

FOR INCOME TAX PURPOSES

ASSESSED	VALUE	NONHOMESTEAD
REAL	12,400	12,400
TOTAL TAXABLE VALUE	12,400	12,400
GRAND LIST VALUES	124.00	124.00

MUNICIPAL TAXES					EDUCATION TAXES						$\overline{}$	
TAX RATE NAME	TAX RATE	x GRAND	LIST =	TAXES	TAX	RATE	NAME	TAX	K RATE	x GRA	ND LIST =	TAXES
Municipal Local Agreement	1.0189 0.0103		24.00= 24.00=	126.31 1.28	NONH	OMESTE	AD EDU	JCATION	1.4391		x124.00=	178.45
								erse side for calculation				
						Payme	nts	TOTA	L EDUC	ATION	TAX	178.45
					1	09/	10/202	3 EDUCATIO	ON STAT	E PAY	MENT	
								EDUCAT	CION NE	TAX	DUE	
					2	12/	10/202	3	77	AX SU	MMARY	
								M	funici	pal +	Education	า
				107.50	3	03/	10/202	4	TOTA	L TAX		306.04
	TOTAL MUNI			127.59				TOTAL ST	ГАТЕ РА	YMENT	,	
MU	UNICIPAL STAT				4	05/	10/202	4				
	MUNICIPAL NE	ET TAX D	UE					TOTAL	NET TA	X DUE	i	_

#### DETACH THE STUBS BELOW AND RETURN WITH YOUR PAYMENT

## TOWN OF READSBORO TAX YEAR 023-2024

1ST PAYMENT DUE

09/10/2023

OWNER NAME

STOLESON SCOTT

PARCEL ID

ALPS020.239

AMOUNT
DUE

AMOUNT
PAID

Bal
Due

## TOWN OF READSBORO TAX YEAR 023-2024

2ND PAYMENT DUE

12/10/2023

OWNER NAME

STOLESON SCOTT

PARCEL ID

ALPS020.239

AMOUNT
DUE

AMOUNT
PAID

Bal
Due

## TOWN OF READSBORO TAX YEAR023-2024

3RD PAYMENT DUE

03/10/2024

OWNER NAME

STOLESON SCOTT

PARCEL ID

ALPS020.239

AMOUNT
DUE

AMOUNT
PAID

Bal
Due

4TH	PAYMENT DUE						
05/10/2024							
OWNER NAME							
STOLESON	SCOTT						
	PARCEL ID						
ALPS020.	.239						
AMOUNT							
DUE							
AMOUNT	0.00						
PAID	0.00						
Bal							
Due							









## TOWN OF READSBORO

### PO BOX 187

#### READSBORO VT 05350 clerk@readsborovt.org (802) 423-5405

Turn over to the new owner if you have sold this property.

PARCEL ID BILL DATE TAX YEAR ALPS010.151A 07/18/2023 2023-2024

TAXES UNPAID AFTER THE DUE DATE ARE DELINQUENT. MAXIMUM INTEREST AS ALLOWED BY LAW WILL BE CHARGED IN ADDITION TO A COLLECTORS FEE OF 8%. YOUR COOPERATION IS GREATLY APPRECIATED.

Description: LAND & DWELLING Location: 331 OBERDORF RD

TAX BILL

STRAFACI MARK STRAFACI MARGARET 21 TABERNACLE AVENUE NIANTIC CT 06357

SCL CODE: 161 SPAN # 513-161-10333 TOTAL PARCEL ACRES 2.10

FOR INCOME TAX PURPOSES

ASSESSED V	ALUE		NONHOMESTEAD				
REAL	164,800		164,800				
TOTAL TAXABLE VALUE	164,800		164,800				
GRAND LIST VALUES	1,648.00		1,648.00				
MUNICIPAL	TAXES	EDUCATI	ON TAXES				

MUNICIPAL TAXES			EDUCATION TAXES												
TAX RATE NAME	TAX RATE	x GRAND	LIST =	TAXES	TAX	RATE	NAME	т	'ΑΧ	RATE	x	GRAN	D LIS	T =	TAXES
Municipal Local Agreement	1.0189 0.0103		18.00= 18.00=	1,679.15 16.97		OMESTE	AD EDU	JCATION	:	1.4391		x1	,648.0	0=	2,371.64
								erse side f calculatio				1.			
						Payme	nts	TO	TAL	EDU	CAT	ION	TAX		2,371.64
					1	09/1	10/202	EDUCAT EDUC							
					2	12/	10/202	:3	Mas				MARY	atio	2
	TOTAL MUNI	CIPAL T	AX	1,696.12	3	03/1	10/202	4	V(C	TOT	_		Educ	acio	4,067.76
тм	UNICIPAL STA	TE PAYME	NT		4	05/2	10/202	TOTAL	STA	TE P	AYM	ENT			
	MUNICIPAL NE	TAX D	JE			, , ,	.,	TOTA	L N	ET T	ΑX	DUE			

#### DETACH THE STUBS BELOW AND RETURN WITH YOUR PAYMENT

#### TOWN OF READSBORO **TAX YEAR** 023-2024

1ST PAYMENT DUE 09/10/2023 OWNER NAME STRAFACI MARK PARCEL ID ALPS010.151A **AMOUNT** DUE THUUNA 0.00 PAID Bal Due

## TOWN OF READSBORO

**TAX YEAR** 023-2024

2NE	P	AYME	NT	DUE			
12/	10	/202	3				
OWNER NAME							
STRAFAC	CI	MARK					
	PA	RCEL	I	D			
ALPS010	0.15	51A					
AMOUNT							
DUE							
AMOUNT				0.00			
PAID				0.00			
Bal							
Due							

#### TOWN OF READSBORO **TAX YEAR**023-2024

3RD PAYMENT DUE 03/10/2024 OWNER NAME STRAFACI MARK PARCEL ID ALPS010.151A AMOUNT DUE AMOUNT 0.00 PAID

#### TOWN OF READSBORO **TAX YEAR** 2023-2024

4TH	PAYM	ENT	DUE	`
05.	/10/20	24		
C	WNER	NAM	C.	
STRAFACI	MARK			
	PARCE	L II	)	
ALPS010.	.151A			
AMOUNT				
DUE				
AMOUNT			0.00	١
PAID			0.00	
Bal				
Due				ر







Bal

Due





# TOWN OF READSBORO

# PO BOX 187

# READSBORO VT 05350 clerk@readsborovt.org (802) 423-5405

Turn over to the new owner if you have sold this property.

PARCEL ID	BILL DATE	TAX YEAR
ALPS020.139	07/18/2023	2023-2024

TAXES UNPAID AFTER THE DUE DATE ARE DELINQUENT. MAXIMUM INTEREST AS ALLOWED BY LAW WILL BE CHARGED IN ADDITION TO A COLLECTORS FEE OF 8%. YOUR COOPERATION IS GREATLY APPRECIATED.

Description: LAND

Location: BERGRUCKEN LANE

TAX BILL

STRAFACI ANGELA
ELLIOTT LANDON
11 N BEECHWOOD RD
NIANTIC CT 06357-1421

 SPAN # 513-161-10115
 SCL CODE: 161

 TOTAL PARCEL ACRES
 2.30

FOR INCOME TAX PURPOSES

ASSESSED	VALUE	NONHOMESTEAD
REAL	12,900	12,900
TOTAL TAXABLE VALUE	12,900	12,900
GRAND LIST VALUES	129.00	129.00

	MUNICIPAL T	AXES			EDUCATION TAXES							
TAX RATE NAME	TAX RATE	x GRAND	LIST =	TAXES	TAX	RATE	NAME	TAX	K RATE	x GR	AND LIST =	TAXES
Municipal	1.0189		29.00=	131.43								
Local Agreement	0.0103	x1	29.00=	1.33	NONHO	MESTE	AD EDU	CATION	1.4391		x129.00=	185.64
						-		erse side for calculation				
						Payme	nts	TOTA	L EDU	CATION	YAX	185.64
					1	09/	10/202	3 EDUCATIO	ON STA	TE PA	YMENT	
								EDUCAT	CION N	ET TA	K DUE	
					2	12/	10/202	3	П	'AX ST	JMMARY	
								N	funici	pal -	+ Education	
	TOTAL MUNI	ГСТВАТ. Т	יאצ	132.76	3	03/	10/202	4	TOTA	AL TAX	\$	318.40
м	UNICIPAL STAT			102.70	4	05/	10/000	TOTAL ST	TATE P	AYMEN'	r	
	MUNICIPAL NE				-1	05/	10/202	TOTAL	NET T	AX DUI	2	

#### DETACH THE STUBS BELOW AND RETURN WITH YOUR PAYMENT

# TOWN OF READSBORO TAX YEAR 023-2024

1ST PAYMENT DUE
09/10/2023

OWNER NAME
STRAFACI ANGELA

PARCEL ID
ALPS020.139

AMOUNT
DUE
AMOUNT
PAID
Bal

# TOWN OF READSBORO

**TAX YEAR** 023-2024

2NE	PAYMENT DUE					
12/10/2023						
	OWNER NAME					
STRAFA	CI ANGELA					
	PARCEL ID					
ALPS020	0.139					
AMOUNT						
DUE						
TUNOMA	0.00					
PAID	0.00					
Bal						
Due	<i></i>					

# TOWN OF READSBORO TAX YEAR023-2024

3RD PAYMENT DUE

03/10/2024

OWNER NAME

STRAFACI ANGELA

PARCEL ID

ALPS020.139

AMOUNT
DUE

AMOUNT
PAID

Bal
Due

# **TOWN OF READSBORO TAX YEAR** 2023-2024

4TH	PAYMENT	DUE `			
05/10/2024					
C	WNER NAM	Œ			
STRAFACI	ANGELA				
	PARCEL I	D			
ALPS020.	.139				
TRUOMA					
DUE					
AMOUNT		0.00			
PAID		0.00			
Bal					
Due					



Due







10000054

# TOWN OF READSBORO

# PO BOX 187

# READSBORO VT 05350 clerk@readsborovt.org (802) 423-5405

Turn over to the new owner if you have sold this property.

PARCEL ID BILL DATE TAX YEAR T23X210. 07/18/2023 2023-2024

TAXES UNPAID AFTER THE DUE DATE ARE DELINQUENT. MAXIMUM INTEREST AS ALLOWED BY LAW WILL BE CHARGED IN ADDITION TO A COLLECTORS FEE OF 8%. YOUR COOPERATION IS GREATLY APPRECIATED.

Description: LAND & DWELLING Location: 891 KING HILL RD

TAX BILL

STRAGGAS NICHOLAS J DESIMONI JENNA M 891 KING HILL ROAD READSBORO VT 05350

SPAN # 513-161-10653 SCL CODE: 161 TOTAL PARCEL ACRES 2.50

FOR INCOME TAX PURPOSES

ASSESSED V	ALUE	NONHOMESTEAD
REAL	135,800	135,800
TOTAL TAXABLE VALUE	135,800	135,800
GRAND LIST VALUES	1,358.00	1,358.00

MUNICIPAL TAXES					EDUCATION TAXES							
TAX RATE NAME	TAX RATE	x GRAND	LIST =	TAXES	TAX	RATE	NAME	TAX	RATE	x GRA	ND LIST =	TAXES
Municipal Local Agreement	1.0189 0.0103	•	58.00= 58.00=	1,383.63 13.99		OMESTE	AD EDU	CATION	1.4391	x	:1,358.00=	1,954.30
								erse side for calculation				
						Payme	nts	TOTA	L EDUC	CATION	TAX	1,954.30
					1		10/202	EDUCATION EDUCAT				
					2	12/	10/202	3	1,	AX SU	MMARY	
					_				unici	pal +	Educat	ion
	TOTAL MUNI	СТРАТ. Т	AX	1,397.62	3	03/1	10/202	4	TOTA	L TAX		3,351.92
M	UNICIPAL STAT			,	4	05/	10/202	TOTAL ST	ATE PA	YMENT	!	
	MUNICIPAL NE	TAX D	UE			03/.	10/202	TOTAL	NET TA	X DUE	1	

#### DETACH THE STUBS BELOW AND RETURN WITH YOUR PAYMENT

### TOWN OF READSBORO **TAX YEAR** 023-2024

1ST	PAYMENT	DUE
09/1	.0/2023	
C	WNER NAM	Æ
STRAGGAS	NICHOLAS	J
1	PARCEL II	<u> </u>
T23X210.		
AMOUNT		
DUE		
TRUOMA		0.00
PAID		0.00
Bal		
Due		

### TOWN OF READSBORO **TAX YEAR** 023-2024

2NE	PAYMENT	DUE
12/	10/2023	
	OWNER NAM	E
STRAGGA	AS NICHOLAS	J
	PARCEL II	)
T23X210	).	
AMOUNT		
DUE		
TRUOMA		0.00
PAID		0.00
Bal		
Due		

### TOWN OF READSBORO **TAX YEAR**023-2024

3RI	PAYMENT DUE
03,	/10/2024
	OWNER NAME
STRAGGA	S NICHOLAS J
	PARCEL ID
T23X21	0.
AMOUNT	
DUE	
AMOUNT	0.00
PAID	0.00
Bal	
Due	

<b>4</b> TH	PAYMENT	DUE
05,	/10/2024	
C	WNER NAM	E
STRAGGAS	NICHOLAS	J
	PARCEL II	)
T23X210.	,	
TRUOMA		
DUE		
TUUOMA		0.00
PAID		0.00
Bal		
Due		











# TOWN OF READSBORO

# PO BOX 187

# READSBORO VT 05350 clerk@readsborovt.org (802) 423-5405

Turn over to the new owner if you have sold this property.

 PARCEL ID
 BILL DATE
 TAX YEAR

 ALPS050.262
 07/18/2023
 2023-2024

TAXES UNPAID AFTER THE DUE DATE ARE DELINQUENT. MAXIMUM INTEREST AS ALLOWED BY LAW WILL BE CHARGED IN ADDITION TO A COLLECTORS FEE OF 8%. YOUR COOPERATION IS GREATLY APPRECIATED.

Description: LAND

Location: VALLEY VIEW DR

TAX BILL

STRAUB RONALD 1309 EAST KRISTA WAY TEMPE AZ 85284 
 SPAN # 513-161-10717
 SCL CODE: 161

 TOTAL PARCEL ACRES
 1.00

FOR INCOME TAX PURPOSES

				TOR INCOME INTO	. 0111 0000	
ASSESSED VAI	ASSESSED VALUE N					
REAL	9,600				9,600	
TOTAL TAXABLE VALUE	9,600				9,600	
GRAND LIST VALUES	96.00				96.00	
MUNICIPAL TA	XES			EDUCATION TAXES	,	
TAX RATE NAME TAX RATE	x GRAND LIST =	TAXES T	AX RATE NAME	TAX RATE x GRAN	ID LIST = TAXES	

$\succeq$	\#******** #\$***						*****	· maire	-	
MUNICIPAL TAXES							DUCATION			`
TAX RATE NAME	TAX RATE x	GRAND LIST =	TAXES	TAX RA	TE NAME	KAT 2	RATE	x GRA	ND LIST =	TAXES
Municipal	1.0189	x96.00=	97.78							
Local Agreement	0.0103	x96.00=	0.99	NONHOME	STEAD EI	DUCATION	1.4391		x96.00=	138.15
						everse side for ce calculation				
				Pa	yments	TOTA	L EDUC	ATION	TAX	138.15
				1	<u>-</u> 09/10/20	EDUCATIO	N STAT	E PAY	MENT	
					,,	-	ION NE	T TAX	DUE	
				2	12/10/20	)23	ĮŲ.	AX SU	MMARY	
							unici	pal +	Education	
			98.77	3	03/10/20	024	TOTA	L TAX		236.92
	TOTAL MUNICI		30.11			TOTAL ST	ATE PA	YMENT		
M	UNICIPAL STATE			4	05/10/20	124				
	MUNICIPAL NET	TAX DUE				TOTAL	NET TA	X DUE		,

#### DETACH THE STUBS BELOW AND RETURN WITH YOUR PAYMENT

# TOWN OF READSBORO TAX YEAR 023-2024

1ST	PAYMENT	DUE
09/2	10/2023	
(	OWNER NAM	Œ
STRAUB R	ONALD	
:	PARCEL II	<u> </u>
ALPS050.	262	
AMOUNT		
DUE		
TUNOMA		0.00
PAID		
Bal		
Due		

# TOWN OF READSBORO TAX YEAR 023-2024

	$\overline{}$					
PAYMENT	DUE					
12/10/2023						
OWNER NAM	Œ					
RONALD						
PARCEL I	D					
0.262						
	0.00					
	0.00					
	10/2023 OWNER NAM RONALD PARCEL I					

# TOWN OF READSBORO TAX YEAR023-2024

(3RI	PAYMENT DUE							
03.	03/10/2024							
	OWNER NAME							
STRAUB	RONALD							
	PARCEL ID							
ALPS05	0.262							
AMOUNT								
DUE								
AMOUNT	0.00							
PAID	0.00							
Bal								
Due								
$\overline{}$								

<b>4TH</b>	PAYMENT DUE						
05.	05/10/2024						
C	WNER NAME						
STRAUB R	ONALD						
	PARCEL ID						
ALPS050.	.262						
AMOUNT							
DUE							
AMOUNT	0.00						
PAID	0.00						
Bal							
Due							







# TOWN OF READSBORO

## PO BOX 187

# READSBORO VT 05350 clerk@readsborovt.org (802) 423-5405

Turn over to the new owner if you have sold this property.

BILL DATE | TAX YEAR PARCEL ID T10X750. 07/18/2023 2023-2024

TAXES UNPAID AFTER THE DUE DATE ARE DELINQUENT. MAXIMUM INTEREST AS ALLOWED BY LAW WILL BE CHARGED IN ADDITION TO A COLLECTORS FEE OF 8%. YOUR COOPERATION IS GREATLY APPRECIATED.

Description: LAND & MHO Location: 706 JOHN BIRCH DR

TAX BILL

STROM-HENRIKSEN HELYN PO BOX 157 READSBORO VT 05350

MUNICIPAL NET TAX DUE

HOUSESITE TAX INFORMATION SPAN # 513-161-10718 SCL CODE: 161 TOTAL PARCEL ACRES 93.21 HOUSESITE VALUE 94,600 HOUSESITE EDUCATION TAX 1,252.22 HOUSESITE MUNICIPAL TAX 973.62 HOUSESITE TOTAL TAX 2,225.84

						FOR INCOME TAX	PURPOSES	
1	ASSESSED VA	LUE		HC	MESTEA	D		
REAL		301,800		301,	,800			
EXEMPTION								
LAND USE		_ 99,700		99,	,700			
TOTAL TAXABLE	VALUE	202,100		202	,100			
GRAND LIST V	ALUES	2,021.00		2,02	1.00			
TAX RATE NAME	MUNICIPAL TA	XES x GRAND LIST =	TAXES	TAX RATI	E NAME	EDUCATION TAX TAX RATE x GR	ES AND LIST =	TAXES
Municipal Local Agreement	1.0189 0.0103	x2,021.00= x2,021.00=	2,059.18 20.82	HOMESTEAD	EDUCATIO	N 1.3237	x2,021.00=	2,675.20
						se side for education alculation information.		
				Paym	ents	TOTAL EDUCATION	TAX	2,675.20
				1 09	/10/2023	EDUCATION STATE PA EDUCATION NET TA		
				2 12	/10/2023	TAX Si Municipal	JMMARY	
	TOTAL MUNI	CIPAL TAX	2,080.00		/10/2024	TOTAL TAX		4,755.20
MU	NICIPAL STAT	E PAYMENT		4 05	/10/2024	TOTAL STATE PAYMEN	c	

#### DETACH THE STUBS BELOW AND RETURN WITH YOUR PAYMENT

TOWN OF READSBORO **TAX YEAR** 023-2024

1ST	PAYMENT DUE					
09/10/2023						
(	OWNER NAME					
STROM-HE	NRIKSEN HELYN					
:	PARCEL ID					
T10X750.						
AMOUNT						
DUE						
TUNOMA	0.00					
PAID	0.00					
Bal						
Due						

TOWN OF READSBORO TAX YEAR 023-2024

2NE	PAYMENT DUE
12/	10/2023
	OWNER NAME
STROM-	HENRIKSEN HELYN
	PARCEL ID
T10X750	).
AMOUNT	
DUE	
AMOUNT	0.00
PAID	
Bal	
Due	

TOWN OF READSBORO **TAX YEAR**023-2024

TOTAL NET TAX DUE

3RI	PAYMENT DUE
03,	/10/2024
	OWNER NAME
STROM-H	ENRIKSEN HELYN
	PARCEL ID
T10X75	0.
AMOUNT	
DUE	
AMOUNT	0.00
PAID	0.00
Bal	
Due	

<b>4</b> TH	PAYMENT DUE						
05,	05/10/2024						
C	WNER NAME						
STROM-HE	NRIKSEN HELYN						
	PARCEL ID						
T10X750.	,						
TRUOMA							
DUE							
TUUOMA	0.00						
PAID	0.00						
Bal							
Due							











# TOWN OF READSBORO

## PO BOX 187

# READSBORO VT 05350 clerk@readsborovt.org (802) 423-5405

Turn over to the new owner if you have sold this property.

 PARCEL ID
 BILL DATE
 TAX YEAR

 ALPS010.045
 07/18/2023
 2023-2024

TAXES UNPAID AFTER THE DUE DATE ARE DELINQUENT. MAXIMUM INTEREST AS ALLOWED BY LAW WILL BE CHARGED IN ADDITION TO A COLLECTORS FEE OF 8%. YOUR COOPERATION IS GREATLY APPRECIATED.

Description: LAND & DWELLING Location: 953 VT ROUTE 100

TAX BILL

 SPAN # 513-161-10484
 SCL CODE: 161

 TOTAL PARCEL ACRES
 1.00

STURTEVANT ROBERT J. STURTEVANT MELISSA C. 43 SACHEM ROAD

LAKE HOPATCONG NJ 07849

FOR INCOME TAX PURPOSES

ASSESSED V	ALUE	NONHOMESTEAD
REAL	142,400	142,400
TOTAL TAXABLE VALUE	142,400	142,400
GRAND LIST VALUES	1,424.00	1,424.00

GRAND LIST	VALUES	1,424.00				1,424.00	,
MUNICIPAL TAXES			EDUCATION TAXES				
TAX RATE NAME	TAX RATE	x GRAND LIST =	TAXES	TAX RATE NAME	TAX RATE x (	GRAND LIST =	TAXES
Municipal Local Agreement	1.0189 0.0103	x1,424.00= x1,424.00=	1,450.89 14.67	NONHOMESTEAD EDUCA	TION 1.4391	x1,424.00=	2,049.28
					se side for education alculation information.		
				Payments	TOTAL EDUCATI	ON TAX	2,049.28
				1 09/10/2023	EDUCATION STATE I		
				2 12/10/2023		SUMMARY	_
				3 03/10/2024		. + Educatio	
	TOTAL MUN	ICIPAL TAX	1,465.56		TOTAL T	'AX	3,514.84
N	MUNICIPAL STA	TE PAYMENT		4 05/10/2024	TOTAL STATE PAYME	ENT	
	MUNICIPAL N	ET TAX DUE		15, 10, 2021	TOTAL NET TAX I	OUE	

#### DETACH THE STUBS BELOW AND RETURN WITH YOUR PAYMENT

# TOWN OF READSBORO TAX YEAR 023-2024

<b>1ST</b>	PAYMENT DUE
09/2	10/2023
(	OWNER NAME
STURTEVA	NT ROBERT J.
	PARCEL ID
ALPS010.	045
AMOUNT	
DUE	
THUOMA	0.00
PAID	0.00
Bal	
Due	

# TOWN OF READSBORO TAX YEAR 023-2024

2NE	PAYMENT DUE				
12/	10/2023				
	OWNER NAME				
STURTE	ANT ROBERT J.				
	PARCEL ID				
ALPS010.045					
AMOUNT					
DUE					
AMOUNT	0.00				
PAID					
Bal					
Due					

# TOWN OF READSBORO TAX YEAR023-2024

_
)

<b>4</b> TH	PAYMENT DUE						
05/10/2024							
O	WNER NAME						
STURTEVA	NT ROBERT J.						
	PARCEL ID						
ALPS010.045							
THUUMA							
DUE							
TUUOMA	0.00						
PAID	0.00						
Bal							
Due							









# TOWN OF READSBORO

# PO BOX 187

# READSBORO VT 05350 clerk@readsborovt.org (802) 423-5405

Turn over to the new owner if you have sold this property.

PARCEL ID BILL DATE TAX YEAR T15X301. 07/18/2023 2023-2024

TAXES UNPAID AFTER THE DUE DATE ARE DELINQUENT. MAXIMUM INTEREST AS ALLOWED BY LAW WILL BE CHARGED IN ADDITION TO A COLLECTORS FEE OF 8%. YOUR COOPERATION IS GREATLY APPRECIATED.

Description: LAND & CAMP Location: 611 BILL T DRIVE

TAX BILL

SUCHARA RONALD 46 BERWYN STREET MILFORD CT 06461

ASSESSED VALUE

SPAN # 513-161-10916 SCL CODE: 161 TOTAL PARCEL ACRES 5.30

FOR INCOME TAX PURPOSES

NONHOMESTEAD

REAL		101,800						101,80	0
TOTAL TAXABI	E VALUE	101,800						101,80	0
GRAND LIST	VALUES	1,018.00						1,018.0	0
	MUNICIPAL 1						EDUCATIO		
TAX RATE NAME	TAX RATE	x GRAND LIST =	TAXES	TAX	RATE NAME		TAX RATE	x GRAND LIST =	TAXES
Municipal Local Agreement	1.0189 0.0103	x1,018.00= x1,018.00=	1,037.23 10.49	1	MESTEAD EDUCA	ATION	1.4391	x1,018.00=	1,465.00
							for educat ion informa		
				- 1	Payments	т т	OTAL EDU	CATION TAX	1,465.00
				1	09/10/2023			TE PAYMENT ET TAX DUE	
				2	12/10/2023			'AX SUMMARY pal + Educati	on
	TOTAL MUN	ICIPAL TAX	1,047.72	3	03/10/2024	1		AL TAX	2,512.72
	MUNICIPAL STA			4	05/10/2024	TOTAL	STATE P	AYMENT	
	MUNICIPAL N	ET TAX DUE				TOT	AL NET T	AX DUE	

#### DETACH THE STUBS BELOW AND RETURN WITH YOUR PAYMENT

### TOWN OF READSBORO **TAX YEAR** 023-2024

1ST	PAYMENT	DUE
09/	10/2023	
(	OWNER NAM	Œ
SUCHARA	RONALD	
	PARCEL II	)
T15X301.		
AMOUNT		
DUE		
THUUMA		0.00
PAID		0.00
Bal		
Due		

### TOWN OF READSBORO TAX YEAR 023-2024

PAYMENT DUE
10/2023
OWNER NAME
A RONALD
PARCEL ID
1.
0.00

### TOWN OF READSBORO **TAX YEAR**023-2024

3RI	PAYMENT DUE						
03/10/2024							
	OWNER NAME						
SUCHARA	RONALD						
	PARCEL ID						
T15X30	1.						
AMOUNT							
DUE							
AMOUNT	0.00						
PAID	0.00						
Bal	_						
Due							

<b>4</b> TH	PAYMEN	T DUE					
05/10/2024							
C	WNER NA	ME					
SUCHARA	RONALD						
	PARCEL	ID					
T15X301.	,						
AMOUNT							
DUE							
AMOUNT		0.00					
PAID		0.00					
Bal	·						
Due							











# TOWN OF READSBORO

# PO BOX 187

# READSBORO VT 05350 clerk@readsborovt.org (802) 423-5405

Turn over to the new owner if you have sold this property.

PARCEL ID	BILL DATE	TAX YEAR
ALPS010.148	07/18/2023	2023-2024

TAXES UNPAID AFTER THE DUE DATE ARE DELINQUENT. MAXIMUM INTEREST AS ALLOWED BY LAW WILL BE CHARGED IN ADDITION TO A COLLECTORS FEE OF 8%. YOUR COOPERATION IS GREATLY APPRECIATED.

Description: LAND & DWELLING Location: 148 OBERDORF RD

TAX BILL

SPAN # 513-161-10524 SCL CODE: 161 TOTAL PARCEL ACRES 3.30

SULLIVAN CHRISTOPHER, TRUSTEE **502 NW 103 AVENUE** PLANTATION FL 33324

FOR INCOME TAX PURPOSES

ASSESSED	VALUE	NONHOMESTEAD
REAL	212,200	212,200
TOTAL TAXABLE VALUE	212,200	212,200
GRAND LIST VALUES	2,122.00	2,122.00

MUNICIPAL TAXES								EL	UCATIO	N TAXE:	S	
TAX RATE NAME	TAX RATE	x GRAND	LIST =	TAXES	TAX	RATE	NAME	TAX	RATE	x GRA	ND LIST =	= TAXES
Municipal	1.0189		22.00=	2,162.09								
Local Agreement	0.0103	x2,1	22.00=	21.86	NONHO	OMESTE	AD EDU	CATION	1.4391	x	2,122.00=	3,053.77
						-		erse side for calculation :				
						Payme	nts	TOTA	L EDUC	CATION	TAX	3,053.77
					1	09/	10/202	3 EDUCATIO	N STA	CE PAY	MENT	
								EDUCAT	ION NE	ET TAX	DUE	
					2	12/	10/202	3	Ц	AX SU	MMARY	
								M	unici	pal +	Educat	ion
	TOTAL MUNI	CTDAT M	7.7	2,183.95	3	03/	10/202	4	TOTA	L TAX		5,237.72
v	TOTAL MONI UNICIPAL STA			2,103.33				TOTAL ST	ATE PA	AYMENT		
М	MUNICIPAL NE				4	05/	10/202	4 TOTAL	NET TZ	אוות א		
	MONICIPAL NE	I IAA D	OE					IOIAH	., 11	2. DOB		

#### DETACH THE STUBS BELOW AND RETURN WITH YOUR PAYMENT

### TOWN OF READSBORO **TAX YEAR** 023-2024

1ST	PAYMENT	DUE
09/2	10/2023	
(	OWNER NAM	Œ
SULLIVAN		
	PARCEL II	)
ALPS010.	148	
AMOUNT		
DUE		
THUOMA		0.00
PAID		0.00
Bal		
Due		

### TOWN OF READSBORO TAX YEAR 023-2024

2NE	PAYMENT DUE						
12/10/2023							
	OWNER NAME						
SULLIVA	/N						
	PARCEL ID						
ALPS010.148							
AMOUNT							
DUE							
TRUOMA	0.00						
PAID							
Bal							
Due							

#### TOWN OF READSBORO **TAX YEAR**023-2024

3RI	PAYMENT DUE
03.	/10/2024
	OWNER NAME
SULLIVA	N
	PARCEL ID
ALPS01	0.148
AMOUNT	
DUE	
AMOUNT	0.00
PAID	0.00
Bal	
Due	

4TH	PAYMENT	r DUE `					
05/10/2024							
OWNER NAME							
SULLIVAN							
	PARCEL 1	[D					
ALPS010	.148						
AMOUNT							
DUE							
AMOUNT		0.00					
PAID		0.00					
Bal							
Due							











# TOWN OF READSBORO

# PO BOX 187

# READSBORO VT 05350 clerk@readsborovt.org (802) 423-5405

Turn over to the new owner if you have sold this property.

 PARCEL ID
 BILL DATE
 TAX YEAR

 ALPS020.171
 07/18/2023
 2023-2024

TAXES UNPAID AFTER THE DUE DATE ARE DELINQUENT. MAXIMUM INTEREST AS ALLOWED BY LAW WILL BE CHARGED IN ADDITION TO A COLLECTORS FEE OF 8%. YOUR COOPERATION IS GREATLY APPRECIATED.

Description: LAND & DWELLING Location: 773 OBERDORF RD

TAX BILL

SULLO MICHAEL
SULLO SARAH
268 WILLOW STREET

HAMDEN CT 06518

 SPAN # 513-161-10802
 SCL CODE: 161

 TOTAL PARCEL ACRES
 1.10

FOR INCOME TAX PURPOSES

ASSESSEI	VALUE	NONHOMESTEAD
REAL	180,900	180,900
TOTAL TAXABLE VALUE	180,900	180,900
GRAND LIST VALUES	1,809.00	1,809.00

	MUNICIPAL T.	AXES						El	UCATIO	N TA	XES	
TAX RATE NAME	TAX RATE	x GRAND	LIST =	TAXES	TAX I	RATE 1	NAME	TAX	RATE	жG	RAND LIST	= TAXES
Municipal Local Agreement	1.0189 0.0103		09.00= 09.00=	1,843.16 18.63	NONHO	MESTEA	D EDUC	CATION	1.4391		x1,809.00	= 2,603.33
								rse side for calculation				
					F	aymer	nts	TOTA	L EDU	CATIO	ON TAX	2,603.33
					1	-	0/2023	EDUCATIO EDUCAT				
					2	12/1	0/2023		7	'AX S	SUMMARY	
								M	unici	pal	+ Educa	tion
	TOTAL MUNI	CIDAI M	13.9	1,861.79	3	03/1	0/2024	_	TOTA	AL TA	ΑX	4,465.12
N	UNICIPAL STA			1,001.75	4	05/5	0 (000	TOTAL ST	ATE P	AYMEI	NT	
	MUNICIPAL NE				1	05/1	0/2024	TOTAL	NET T	AX DI	UE	

#### DETACH THE STUBS BELOW AND RETURN WITH YOUR PAYMENT

# TOWN OF READSBORO TAX YEAR 023-2024

1ST	PAYMENT	DUE				
09/1	10/2023					
(	OWNER NAM	Œ				
SULLO MI	CHAEL					
	PARCEL II	)				
ALPS020.171						
AMOUNT						
DUE						
AMOUNT		0.00				
PAID		<b>0.00</b>				
Bal						
Due						

# TOWN OF READSBORO TAX YEAR 023-2024

2NE	PAYMENT	DUE
12/	10/2023	
	OWNER NAM	Œ
SULLO N	MICHAEL	
	PARCEL I	D
ALPS020	0.171	
AMOUNT		
DUE		
TRUOMA		0.00
PAID		
Bal		
Due		

# TOWN OF READSBORO TAX YEAR023-2024

3RI	PAYMENT DUE						
03/10/2024							
	OWNER NAME						
SULLO M	ICHAEL						
	PARCEL ID						
ALPS02	0.171						
AMOUNT							
DUE							
AMOUNT	0.00						
PAID	0.00						
Bal							
Due							

4TH	PAYN	ÆNT	DUE	
05	/10/2	024		
C	WNER	NAM	E	
SULLO MI	CHAEL			
	PARCE	EL I	D	
ALPS020	.171			
AMOUNT				
DUE				
AMOUNT			0.0	$\cap$
PAID			0.0	0
Bal				
Due				ر
				_









# TOWN OF READSBORO

# PO BOX 187

# READSBORO VT 05350 clerk@readsborovt.org (802) 423-5405

Turn over to the new owner if you have sold this property.

PARCEL ID BILL DATE TAX YEAR VJRV914. 07/18/2023 2023-2024

TAXES UNPAID AFTER THE DUE DATE ARE DELINQUENT. MAXIMUM INTEREST AS ALLOWED BY LAW WILL BE CHARGED IN ADDITION TO A COLLECTORS FEE OF 8%. YOUR COOPERATION IS GREATLY APPRECIATED.

Description: LAND & DWELLING Location: 154 JARVIS HILL RD

TAX BILL

SUTERS WHITNEY SUTERS MONIQUE

38 EAST QUINCY STREET NORTH ADAMS MA 01247

SCL CODE: 161 SPAN # 513-161-10459 TOTAL PARCEL ACRES 0.21

FOR INCOME TAX PURPOSES

ASSESSED V	ALUE	NONHOMESTEAD
REAL	138,300	138,300
TOTAL TAXABLE VALUE	138,300	138,300
GRAND LIST VALUES	1,383.00	1,383.00
MUNTCTPAT.	TAXES	EDUCATION TAXES

	MUNICIPAL T	AXES						E	DUCATIO	N TAXE	S	
TAX RATE NAME	TAX RATE	x GRAND	LIST =	TAXES	TAX	RATE	NAME	TAX	RATE	x GRA	ND LIST	= TAXE
Municipal Local Agreement	1.0189 0.0103	•	83.00= 83.00=	1,409.12 14.24		OMESTE	AD EDU	JCATION	1.4391	2	k1,383.00	= 1,990.
								erse side for calculation				
						Payme	nts	TOTA	L EDUC	CATION	TAX	1,990.
					1	09/	10/202	EDUCATION EDUCAT				
					2	12/	10/202	3	11	AX SU	JMMARY	
								M	lunici	pal +	- Educa	ation
	TOTAL MUNI	СТРАТ. Т	'AX	1,423.36	3	03/	10/202	4	TOTA	L TAX	:	3,413.
м	UNICIPAL STAT			,	4	05/	10/202	TOTAL ST	ATE P	AYMENT	ľ	
	MUNICIPAL NE	TAX D	UE		_	037.	10/202	TOTAL	NET T	X DUE	E	

#### DETACH THE STUBS BELOW AND RETURN WITH YOUR PAYMENT

### TOWN OF READSBORO **TAX YEAR** 023-2024

1ST	PAYMENT	DUE
09/2	10/2023	
(	OWNER NAM	Œ
SUTERS W	HITNEY	
:	PARCEL II	)
VJRV914.		
AMOUNT		
DUE		
AMOUNT		0.00
PAID		0.00
Bal		
Due		

### TOWN OF READSBORO **TAX YEAR** 023-2024

	$\overline{}$
PAYMENT	DUE `
10/2023	
OWNER NAM	Œ
WHITNEY	
PARCEL I	D
1.	
	0.00
	0.00
	10/2023  OWNER NAM WHITNEY  PARCEL I

### TOWN OF READSBORO **TAX YEAR**023-2024

D PAYMENT DUE								
03/10/2024								
OWNER NAME								
WHITNEY								
PARCEL ID								
4.								
0.00								
0.00								

<b>4</b> TH	PAYMENT	DUE
05	/10/2024	
	WNER NAM	ME
SUTERS W	HITNEY	
	PARCEL 1	ID
VJRV914		
AMOUNT		
DUE		
AMOUNT		0.00
PAID		0.00
Bal		
Due		









# TOWN OF READSBORO

# PO BOX 187

# READSBORO VT 05350 clerk@readsborovt.org (802) 423-5405

Turn over to the new owner if you have sold this property.

PARCEL ID	BILL DATE	TAX YEAR
T18X250.01	07/18/2023	2023-2024

TAXES UNPAID AFTER THE DUE DATE ARE DELINQUENT. MAXIMUM INTEREST AS ALLOWED BY LAW WILL BE CHARGED IN ADDITION TO A COLLECTORS FEE OF 8%. YOUR COOPERATION IS GREATLY APPRECIATED.

Description: LAND

Location: 3628 WEST HILL DR

TAX BILL

SWEET MARK

125 PROTECTION AVE NORTH ADAMS MA 01247 SPAN # 513-161-10897 SCL CODE: 161 TOTAL PARCEL ACRES 10.30

FOR INCOME TAX PURPOSES

ASSESSED VA	LUE	NONHOMESTEAD
REAL	66,400	66,400
TOTAL TAXABLE VALUE	66,400	66,400
GRAND LIST VALUES	664.00	664.00

MUNICIPAL TAXES									EDUCATION	ON TAX	ES		$\longrightarrow$
TAX RATE NAME	TAX RATE	x GRAND	LIST =	TAXES	TAX	RATE	NAME	T?	X RATE	x GR	AND LIST	' <b>=</b>	TAXES
Municipal Local Agreement	1.0189 0.0103		64.00= 64.00=	676.52 6.84		OMESTE	AD EDU	JCATION	1.4391		x664.00	)=	955.56
								erse side fo calculation					
						Payme	nts	TOT	AL EDU	CATIO	XAT N		955.56
					1	09/	10/202	3 EDUCATI	ON STA	TE PA	YMENT		
								EDUCA	TION N	ET TA	X DUE		
					2	12/	10/202	3	į	'AX SI	UMMARY		
									Munici	pal ·	+ Educa	ation	
				602.26	3	03/	10/202	4	TOT	AL TAX	K	1,6	638.92
	TOTAL MUNI			683.36				TOTAL S	TATE P	AYMEN'	т	•	
MU	UNICIPAL STAT				4	05/	10/202	4					
	MUNICIPAL NE	T TAX D	JE					TOTAL	NET T	AX DU	Ľ		

#### DETACH THE STUBS BELOW AND RETURN WITH YOUR PAYMENT

### TOWN OF READSBORO **TAX YEAR** 023-2024

1ST	PAYMENT	DUE							
09/	10/2023								
(	OWNER NAME								
SWEET MA	RK								
;	PARCEL II	)							
T18X250.	01								
AMOUNT									
DUE									
TUNOMA		0.00							
PAID		0.00							
Bal									
Due									

# TOWN OF READSBORO

**TAX YEAR** 023-2024

2NE	PAYMENT DUE
12/	10/2023
	OWNER NAME
SWEET N	MARK
	PARCEL ID
T18X250	0.01
AMOUNT	
DUE	
AMOUNT	0.00
PAID	<b>0.00</b>
Bal	
Due	

### TOWN OF READSBORO **TAX YEAR**023-2024

3RD PAYMENT DUE 03/10/2024 OWNER NAME SWEET MARK PARCEL ID T18X250.01 AMOUNT DUE AMOUNT 0.00 PAID

# TOWN OF READSBORO **TAX YEAR** 2023-2024

4TH	PAYMENT DUE							
05/10/2024								
C	OWNER NAME							
SWEET MA	RK							
	PARCEL ID							
T18X250.	.01							
AMOUNT								
DUE								
AMOUNT	0.00							
PAID	0.00							
Bal								
Due								







Bal Due



# TOWN OF READSBORO

# PO BOX 187

# READSBORO VT 05350 clerk@readsborovt.org (802) 423-5405

Turn over to the new owner if you have sold this property.

BILL DATE | TAX YEAR PARCEL ID T06X350. 07/18/2023 2023-2024

TAXES UNPAID AFTER THE DUE DATE ARE DELINQUENT. MAXIMUM INTEREST AS ALLOWED BY LAW WILL BE CHARGED IN ADDITION TO A COLLECTORS FEE OF 8%. YOUR COOPERATION IS GREATLY APPRECIATED.

Description: LAND & DWELLING

TAX BILL

Location: 367 CASE LANE

SWEETMAN DENMAN SWEETMAN BEVERLY 1134 WASHINGTON ST CAPE MAY NJ 08204

SCL CODE: 161 SPAN # 513-161-10722 TOTAL PARCEL ACRES 0.35

FOR INCOME TAX PURPOSES

ASSESSED V	ALUE				NONHOMESTEAD	
REAL	78,400				78,400	
TOTAL TAXABLE VALUE	78,400				78,400	
GRAND LIST VALUES	784.00				784.00	
MUNICIPAL	TAXES			El	DUCATION TAXES	$\overline{}$
TAX RATE NAME TAX RATE	x GRAND LIST =	TAXES	TAX RATE NAME	TAX	K RATE x GRAND LIST =	TAXES

MUNICIPAL TAXES								T:1	DUCATION	אצע די	S	
TAX RATE NAME		x GRAND	LIST =	TAXES	TAX	RATE	NAME		RATE		ND LIST	= TAXES
Municipal Local Agreement	1.0189 0.0103		34.00= 34.00=	798.79 8.08		OMESTE	AD EDU	UCATION	1.4391		x784.00=	1,128.25
								verse side for e calculation				
						Payme	nts	TOTA	L EDUC	ATION	TAX	1,128.25
					1	09/	10/202		N STAT			
					2	12/	10/202	_			MMARY	
					3	03/	10/202				Educa	
	TOTAL MUNI	CIPAL T	AX	806.87	-	007	,,			L TAX		1,935.12
MU	JNICIPAL STAT				4	05/	10/202					
	MUNICIPAL NE	T TAX D	JE					TOTAL	NET TA	Y DOE		_

#### DETACH THE STUBS BELOW AND RETURN WITH YOUR PAYMENT

### TOWN OF READSBORO TAX YEAR 023-2024

1ST PAYMENT DUE 09/10/2023 OWNER NAME SWEETMAN DENMAN PARCEL ID T06X350. TUUOMA DUE THUUMA 0.00 PAID Bal Due

### TOWN OF READSBORO **TAX YEAR** 023-2024

2ND PAYMENT DUE 12/10/2023 OWNER NAME SWEETMAN DENMAN PARCEL ID T06X350. AMOUNT DUE THUUMA 0.00 PAID Bal Due

#### TOWN OF READSBORO **TAX YEAR**023-2024

3RD PAYMENT DUE 03/10/2024 OWNER NAME SWEETMAN DENMAN PARCEL ID T06X350. AMOUNT DUE AMOUNT 0.00 PAID Bal Due

<b>4</b> TH	PAYMEN	ΙT	DUE	
05.	/10/202	4		
C	WNER N	ΔMI	C	
SWEETMAN	DENMAN			
	PARCEL	II	)	
T06X350.				
TRUOMA				
DUE				
AMOUNT			0.00	١
PAID			0.00	
Bal				
Due				











# TOWN OF READSBORO

### PO BOX 187

# READSBORO VT 05350 clerk@readsborovt.org (802) 423-5405

Turn over to the new owner if you have sold this property.

PARCEL ID	BILL DATE	TAX YEAR
T18X175.	07/18/2023	2023-2024

TAXES UNPAID AFTER THE DUE DATE ARE DELINQUENT. MAXIMUM INTEREST AS ALLOWED BY LAW WILL BE CHARGED IN ADDITION TO A COLLECTORS FEE OF 8%. YOUR COOPERATION IS GREATLY APPRECIATED.

Description: LAND & DWELLING Location: 3712 WEST HILL DR

TAX BILL

SWITZ DAVID & CHARLENE LIFE ESTATE DAVID SWITZ 111, GREGORY SWITZ 3712 WEST HILL DR

READSBORO VT 05350

HOUSESITE TAX INFORMATION

SPAN # 513-161-10723 SCL CODE: 161

13.50 TOTAL PARCEL ACRES HOUSESITE VALUE

187,100 HOUSESITE EDUCATION TAX

2,476.64 HOUSESITE MUNICIPAL TAX 1,925.63

HOUSESITE TOTAL TAX 4,402.27

					FOR IN	COME TAX	PURPOSES	
	ASSESSED VA	LUE		HOMESTEA	VD.			
REAL		205,400		205,400				
TOTAL TAXAB	LE VALUE	205,400		205,400				
GRAND LIS		2,054.00		2,054.00				
TAX RATE NAME	MUNICIPAL T TAX RATE	AXES × GRAND LIST =	TAXES	TAX RATE NAME	EDU TAX 1	CATION TAXE RATE * GRA	S ND LIST =	TAXES
Municipal Local Agreement	1.0189 0.0103	x2,054.00= x2,054.00=	2,092.80 21.16		rse side for e	ducation	2,054.00=	2,718.88
				Payments 1 09/10/2023	EDUCATION	EDUCATION STATE PAY ON NET TAX	MENT	2,718.88
				2 12/10/2023	Mu	TAX SU nicipal +		
	TOTAL MUNICIPAL STAMMUNICIPAL NE		2,113.96	3 03/10/2024 4 05/10/2024		TOTAL TAX TE PAYMENT ET TAX DUE	!	4,832.84
	DE:	PACH THE STIES	BELOW AND	PETTION WITH VA	TID DAVMENT			

### TOWN OF READSBORO **TAX YEAR** 023-2024

1ST PAYMENT DUE 09/10/2023 OWNER NAME SWITZ DAVID & CHARLENE PARCEL ID T18X175. TUUOMA DUE THUUMA 0.00 PAID Bal Due

# TOWN OF READSBORO

**TAX YEAR** 023-2024

2NE	PAYMENT DUE							
12/	12/10/2023							
	OWNER NAME							
SWITZ I	DAVID & CHARLENE							
	PARCEL ID							
T18X175	5.							
AMOUNT								
DUE								
AMOUNT	0.00							
PAID								
Bal								
Due								

### TOWN OF READSBORO **TAX YEAR**023-2024

3RI	PAYMENT DUE
03	/10/2024
	OWNER NAME
SWITZ D	AVID & CHARLENE
	PARCEL ID
T18X17	5.
AMOUNT	
DUE	
AMOUNT	0.00
PAID	0.00
Bal	
Due	_

4TH	PAYMENT DUE
05.	/10/2024
C	WNER NAME
SWITZ DA	VID & CHARLENE
	PARCEL ID
T18X175.	•
AMOUNT	
DUE	
AMOUNT	0.00
PAID	0.00
Bal	
Due	,









# TOWN OF READSBORO

# PO BOX 187

READSBORO VT 05350 clerk@readsborovt.org (802) 423-5405 Turn over to the new owner if you have sold this property.

 PARCEL ID
 BILL DATE
 TAX YEAR

 T29X370.
 07/18/2023
 2023-2024

TAXES UNPAID AFTER THE DUE DATE ARE DELINQUENT. MAXIMUM INTEREST AS ALLOWED BY LAW WILL BE CHARGED IN ADDITION TO A COLLECTORS FEE OF 8%. YOUR COOPERATION IS GREATLY APPRECIATED.

Description: LAND & CAMP Location: 845 BAILEY HILL RD

TAX BILL

SZOZDA STEFAN SZOZDA KRISTEN P.O.BOX 322 CAYUGA NY 12034 
 SPAN # 513-161-10506
 SCL CODE: 161

 TOTAL PARCEL ACRES
 0.50

FOR INCOME TAX PURPOSES

ASSESSED VA	LUE	NONHOMESTEAD
REAL	32,800	32,800
TOTAL TAXABLE VALUE	32,800	32,800
GRAND LIST VALUES	328.00	328.00
MUNICIPAL T	AXES	EDUCATION TAXES

$\geq$	MUNICIPAL T	AVEC							FF	UCATIO	אידי זאר	VEC		
TAX RATE NAME	TAX RATE	x GRAND	LIST =	TAXES	TAX	RATE	NAME			RATE			LIST =	TAXES
Municipal Local Agreement	1.0189 0.0103		28.00= 28.00=	334.20 3.38		OMESTE	AD EDU	JCATION		1.4391		х	328.00=	472.02
								verse sid e calcula						
						Payme	nts		TOTA	L EDU	CATI	ON I	'AX	472.02
					1	09/	10/202			N STA ION N				
					2	12/	10/202	23					MARY	
					3	03/	10/202	24	М				Education	000 66
	TOTAL MUNI			337.58				поп.		TOT. ATE P	AL T			809.60
M	JNICIPAL STAT MUNICIPAL NE				4	05/	10/202	24		ATE P NET T				

#### DETACH THE STUBS BELOW AND RETURN WITH YOUR PAYMENT

# TOWN OF READSBORO TAX YEAR 023-2024

1ST	PAYMENT	DUE
09/1	10/2023	
(	OWNER NAM	Œ
SZOZDA S	TEFAN	
1	PARCEL II	)
T29X370.		
AMOUNT		
DUE		
TRUOMA		0.00
PAID		0.00
Bal		
Due		

# TOWN OF READSBORO TAX YEAR 023-2024

2NE	PAYMENT DUE
12/	10/2023
	OWNER NAME
SZOZDA	STEFAN
	PARCEL ID
T29X370	).
AMOUNT	
DUE	
TRUOMA	0.00
PAID	0.00
Bal	
Due	

# TOWN OF READSBORO TAX YEAR023-2024

(3RI	PAYMENT DUE
03.	/10/2024
	OWNER NAME
SZOZDA	STEFAN
	PARCEL ID
T29X37	0.
AMOUNT	
DUE	
AMOUNT	0.00
PAID	0.00
Bal	
Due	

<b>4</b> TH	PAYMENT	DUE
05,	/10/2024	
C	WNER NAM	2
SZOZDA S	TEFAN	
	PARCEL II	)
T29X370.		
AMOUNT		
DUE		
AMOUNT		0.00
PAID		0.00
Bal		
Due		









# TOWN OF READSBORO

# PO BOX 187

# READSBORO VT 05350 clerk@readsborovt.org (802) 423-5405

Turn over to the new owner if you have sold this property.

BILL DATE	TAX YEAR
07/18/2023	2023-2024

TAXES UNPAID AFTER THE DUE DATE ARE DELINQUENT. MAXIMUM INTEREST AS ALLOWED BY LAW WILL BE CHARGED IN ADDITION TO A COLLECTORS FEE OF 8%. YOUR COOPERATION IS GREATLY APPRECIATED.

Description: LAND

Location: BRANCH HILL RD

TAX BILL

TADDEO MICHAEL TADDEO MARY 59 ASHBURN LANE MILFORD CT 06460 SPAN # 513-161-10328 SCL CODE: 161 TOTAL PARCEL ACRES 11.10

FOR INCOME TAX PURPOSES

ASSESSED VA	LUE	NONHOMESTEAD
REAL	43,900	43,900
TOTAL TAXABLE VALUE	43,900	43,900
GRAND LIST VALUES	439.00	439.00
MUNICIPAL TA	AXES	EDUCATION TAXES

MUNICIPAL TAXES								T .	DUCATIO	א דע איד	· c		$\overline{}$
TAX RATE NAME		x GRAND I	LIST =	TAXES	TAX	RATE	NAME		X RATE		ND LIS	ST =	TAXES
Municipal Local Agreement	1.0189 0.0103		9.00= 9.00=	447.28 4.52	NONHC	MESTE	AD EDU	UCATION	1.4391		x439.	00=	631.76
								verse side for e calculation					
					1	Payme	nts 10/202	EDUCATI		re Pay	MENT		631.76
					2	12/	10/202	23		AX SU	JMMAR		•
	TOTAL MUNIC			451.80	3	03/	10/202			L TAX			1,083.56
M	UNICIPAL STATI MUNICIPAL NET				4	05/	10/202	24	NET TA				

#### DETACH THE STUBS BELOW AND RETURN WITH YOUR PAYMENT

### TOWN OF READSBORO **TAX YEAR** 023-2024

1ST	PAYMENT	DUE
09/1	10/2023	
(	OWNER NAM	Æ
TADDEO M	ICHAEL	
1	PARCEL II	<u> </u>
T30X360.		
AMOUNT		
DUE		
TUNOMA		0.00
PAID		0.00
Bal		
Due		

## TOWN OF READSBORO **TAX YEAR** 023-2024

2ND PAYMENT DUE 12/10/2023 OWNER NAME TADDEO MICHAEL PARCEL ID T30X360. AMOUNT DUE TUNOMA 0.00 PAID

### TOWN OF READSBORO TAX YEAR023-2024

3RD PAYMENT DUE 03/10/2024 OWNER NAME TADDEO MICHAEL PARCEL ID T30X360. AMOUNT DUE AMOUNT 0.00 PAID Bal Due

# TOWN OF READSBORO **TAX YEAR** 2023-2024

4TH	PAYMEN	T DUI	Œ `
05.	/10/202	4	
C	WNER NA	AME	
TADDEO M	ICHAEL		
	PARCEL	ID	
T30X360.			
AMOUNT			
DUE			
AMOUNT		Λ	.00
PAID		0.	. 0 0
Bal			
Due			





Bal

Due





# TOWN OF READSBORO

## PO BOX 187

# READSBORO VT 05350 clerk@readsborovt.org (802) 423-5405

Turn over to the new owner if you have sold this property.

7,317.52

PARCEL ID BILL DATE TAX YEAR T25X560. 07/18/2023 2023-2024

TAXES UNPAID AFTER THE DUE DATE ARE DELINQUENT. MAXIMUM INTEREST AS ALLOWED BY LAW WILL BE CHARGED IN ADDITION TO A COLLECTORS FEE OF 8%. YOUR COOPERATION IS GREATLY APPRECIATED.

HOUSESITE TOTAL TAX

Description: LAND & DWELLING Location: 1135 POTTER HILL RD

TAX BILL

TAGLIAFERRO JOHN A PO BOX 306

READSBORO VT 05350

HOUSESITE TAX INFORMATION SPAN # 513-161-10724 SCL CODE: 161 TOTAL PARCEL ACRES 112.47 HOUSESITE VALUE 311,000 HOUSESITE EDUCATION TAX 4,116.71 HOUSESITE MUNICIPAL TAX 3,200.81

FOR INCOME TAX PURPOSES

ASSESSED	VALUE	HOMESTEAD	
REAL	420,500	420,500	
EXEMPTION			
LAND USE	85,400	85,400	
TOTAL TAXABLE VALUE	335,100	335,100	
GRAND LIST VALUES	3,351.00	3,351.00	

MUNICIPAL TAXES								EDUCATION TAXES
TAX RATE NAME	TAX RATE	x GRAND	LIST =	TAXES	TAX	RATE	NAME	TAX RATE x GRAND LIST = TAXES
Municipal Local Agreement	1.0189 0.0103	•	351.00= 351.00=	3,414.32 34.52		STEAD	EDUCAT	TION 1.3237 x3,351.00= 4,435.72
								verse side for education e calculation information.
					-	Payme	nts	TOTAL EDUCATION TAX 4,435.72
					1	09/	10/2023	EDUCATION STATE PAYMENT EDUCATION NET TAX DUE
					2	12/	10/2023	TAX SUMMARY
								Municipal + Education
	TOTAL MUNI	CIDAL	17.5	3,448.84	3	03/	10/2024	TOTAL TAX 7,884.56
м	TOTAL MONI UNICIPAL STAT			5,440.04	4	05 /	10/000	TOTAL STATE PAYMENT
	MUNICIPAL NE				4	05/	10/2024	TOTAL NET TAX DUE

#### DETACH THE STUBS BELOW AND RETURN WITH YOUR PAYMENT

#### TOWN OF READSBORO **TAX YEAR** 023-2024

_							
1ST	PAYMENT DUE						
09/	09/10/2023						
(	OWNER NAME						
TAGLIAFE	RRO JOHN A						
	PARCEL ID						
T25X560.							
AMOUNT							
DUE							
TUNOMA	0.00						
PAID	0.00						
Bal							
Due							

## TOWN OF READSBORO **TAX YEAR** 023-2024

2NI	PAYMENT DUE						
12/	12/10/2023						
	OWNER NAME						
TAGLIA	FERRO JOHN A						
	PARCEL ID						
T25X560	T25X560.						
AMOUNT							
DUE							
TRUOMA	0.00						
PAID	0.00						
Bal							
Due	<i>,</i>						

#### TOWN OF READSBORO **TAX YEAR**023-2024

				DUE				
03/10/2024								
	OWNER NAME							
TAGLIAF	ERRO	JOHN	Α					
	PAF	RCEL	II	D				
T25X560	).							
AMOUNT								
DUE								
AMOUNT				0.00				
PAID				0.00				
Bal								
Due								

<b>4</b> TH	PAYMENT DUE						
05.	05/10/2024						
C	WNER NAME						
TAGLIAFE	RRO JOHN A						
	PARCEL ID						
T25X560.	•						
AMOUNT							
DUE							
AMOUNT	0.00						
PAID	0.00						
Bal							
Due							











# TOWN OF READSBORO

## PO BOX 187

# READSBORO VT 05350 clerk@readsborovt.org (802) 423-5405

Turn over to the new owner if you have sold this property.

PARCEL ID	BILL DATE	TAX YEAR
ALPS020.153	07/18/2023	2023-2024

TAXES UNPAID AFTER THE DUE DATE ARE DELINQUENT. MAXIMUM INTEREST AS ALLOWED BY LAW WILL BE CHARGED IN ADDITION TO A COLLECTORS FEE OF 8%. YOUR COOPERATION IS GREATLY APPRECIATED.

Description: LAND & DWELLING Location: 364 OBERDORF RD

TAX BILL

TANNENBAUM LINDA L TOPAL RACHEL, TOPAL SIMONE 188A NORTH MAIN STREET SOUTH DEERFIELD MASS 01373 SPAN # 513-161-10409 SCL CODE: 161 TOTAL PARCEL ACRES 1.10

FOR INCOME TAX PURPOSES

ASSESSED V	ALUE	NONHOMESTEAD	
REAL	124,300	124,300	
	104.000		
TOTAL TAXABLE VALUE	124,300	124,300	
GRAND LIST VALUES	1,243.00	1,243.00	
MUNICIPAL	TAXES	EDUCATION TAXES	$\overline{}$

( GRAND LIST	VALUES	-,	245.00									_	, 2 10	• • •	
	MUNICIPAL	TAXES							ED	UCATIO	ON TA	AXES			
TAX RATE NAME	TAX RATE	x GRANI	LIST =	TAXES	TAX	RATE	NAME		TAX	RATE	ж	GRAND	LIST	=	TAXES
Municipal Local Agreement	1.018 0.010		243.00= 243.00=	1,266.48 12.80		OMESTE	AD EDU	CATION		1.4391		x1,2	243.00=	=	1,788.80
								erse side calculat							
						Payme	nts			L EDU					1,788.80
					1	09/	10/202			N STA					
					2	12/	10/202	3	М	unici		SUMM		tior	J
	TOTAL MU	NICIPAL	TAX	1,279.28	3	03/	10/202	4			AL T		ducu		3,068.08
N	MUNICIPAL ST	ATE PAYM	ENT		4	05/	10/202	TOTA	L ST	ATE P	AYME	ENT			
	MUNICIPAL	NET TAX	DUE			037	10,202		TAL :	NET T	AX I	UE			

#### DETACH THE STUBS BELOW AND RETURN WITH YOUR PAYMENT

### TOWN OF READSBORO **TAX YEAR** 023-2024

$\overline{}$							
1ST	PA	YMENT	DUE				
09/	09/10/2023						
(	NWC	ER NAM	E				
TANNENBA	UM	LINDA	L				
	PAR	CEL ID	)				
ALPS020.	153						
AMOUNT							
DUE							
TUNOMA			0.00				
PAID			0.00				
Bal							
Due							

### TOWN OF READSBORO **TAX YEAR** 023-2024

2NI	PAYMENT DUE
12/	10/2023
	OWNER NAME
TANNEN	BAUM LINDA L
	PARCEL ID
ALPS020	1.153
AMOUNT	
DUE	
AMOUNT	0.00
PAID	0.00
Bal	
Due	

#### TOWN OF READSBORO **TAX YEAR**023-2024

3RI	PA	YMENT	DUE	`		
03/10/2024						
	OWN	ER NAI	ΜE			
TANNENB	AUM	LINDA	L			
	PAF	RCEL I	D			
ALPS02	0.153	3				
AMOUNT						
DUE						
AMOUNT			0.00			
PAID			0.00			
Bal						
Due				ر		
Bal						

<b>4</b> TH	PA	YMEN	T	DUE `		
05/10/2024						
C	WNE	ER NA	M	C		
TANNENBA	UM	LINI	DΑ	L		
	PAR	CEL	II	)		
ALPS020.	153					
AMOUNT						
DUE						
AMOUNT				0.00		
PAID				0.00		
Bal						
Due						











# TOWN OF READSBORO

# PO BOX 187

# READSBORO VT 05350 clerk@readsborovt.org (802) 423-5405

Turn over to the new owner if you have sold this property.

PARCEL ID	BILL DATE	TAX YEAR
T04X150.	07/18/2023	2023-2024

TAXES UNPAID AFTER THE DUE DATE ARE DELINQUENT. MAXIMUM INTEREST AS ALLOWED BY LAW WILL BE CHARGED IN ADDITION TO A COLLECTORS FEE OF 8%. YOUR COOPERATION IS GREATLY APPRECIATED.

Description: LAND & DWELLING Location: 516 HOWE POND RD

TAX BILL

TASTAD RENEE L
PERRONCEL LINEE
12 LORRAINE ST
HOLYOKE MA 01040

 SPAN # 513-161-10405
 SCL CODE: 161

 TOTAL PARCEL ACRES
 42.20

FOR INCOME TAX PURPOSES

ASSESSED V	ALUE	NONHOMESTEAD
REAL	155,500	155,500
TOTAL TAXABLE VALUE	155,500	155,500
GRAND LIST VALUES	1,555.00	1,555.00

	MUNICIPAL T	AXES					•	EDUCATION TAXES
TAX RATE NAME	TAX RATE	x GRAND	LIST =	TAXES	TAX	RATE	NAME	TAX RATE $\times$ GRAND LIST = TAXES
Municipal	1.0189		55.00=	1,584.38				
Local Agreement	0.0103	x1,5	55.00=	16.02	NONH	OMESTE	AD EDU	UCATION 1.4391 x1,555.00= 2,237.80
								verse side for education e calculation information.
						Payme	nts	TOTAL EDUCATION TAX 2,237.80
					1	09/	10/202	EDUCATION STATE PAYMENT
								EDUCATION NET TAX DUE
					2	12/	10/202	TAX SUMMARY
								Municipal + Education
	TOTAL MUNI	CTDAT. T	ΔY	1,600.40	3	03/	10/202	TOTAL TAX 3,838.20
м	UNICIPAL STAT			2,000.10	4	0.5.7	10/000	TOTAL STATE PAYMENT
	MUNICIPAL NE					05/	10/202	TOTAL NET TAX DUE
	MONICIPAL NE	II IAA D	<u></u>					

#### DETACH THE STUBS BELOW AND RETURN WITH YOUR PAYMENT

# TOWN OF READSBORO TAX YEAR 023-2024

1ST	PAYMENT	DUE					
09/1	09/10/2023						
	OWNER NAM	ΙE					
TASTAD RENEE L							
:	PARCEL II	)					
T04X150.							
AMOUNT							
DUE							
TOUOMA		0.00					
PAID		0.00					
Bal							
Due							

# TOWN OF READSBORO TAX YEAR 023-2024

2370	DAVNENII DIIE
ZNL	PAYMENT DUE
12/	10/2023
	OWNER NAME
TASTAD	RENEE L
	PARCEL ID
T04X150	).
AMOUNT	
DUE	
TRUOMA	0.00
PAID	0.00
Bal	
Due	

# TOWN OF READSBORO TAX YEAR023-2024


3RI	PAYMENT DUE				
03/10/2024					
	OWNER NAME				
TASTAD	RENEE L				
	PARCEL ID				
T04X15	0.				
AMOUNT					
DUE					
AMOUNT	0.00				
PAID	0.00				
Bal					
Due					
	·				

# TOWN OF READSBORO TAX YEAR 2023-2024

<b>4</b> TH	PA:	YME	T	DUE \				
05,	/10/	202	4					
C	OWNER NAME							
TASTAD R	ENEE	L						
	PAR	CEL	II	)				
T04X150.								
TRUOMA								
DUE								
AMOUNT				0.00				
PAID				0.00				
Bal				•				
Due								









# TOWN OF READSBORO

# PO BOX 187

# READSBORO VT 05350 clerk@readsborovt.org (802) 423-5405

Turn over to the new owner if you have sold this property.

 PARCEL ID
 BILL DATE
 TAX YEAR

 VMAN153.
 07/18/2023
 2023-2024

TAXES UNPAID AFTER THE DUE DATE ARE DELINQUENT. MAXIMUM INTEREST AS ALLOWED BY LAW WILL BE CHARGED IN ADDITION TO A COLLECTORS FEE OF 8%. YOUR COOPERATION IS GREATLY APPRECIATED.

Description: LAND & DWELLING

TAX BILL

Location: 7053 MAIN ST

TATE WESLEY PO BOX 74

READSBORO VT 05350

 SPAN # 513-161-10056
 SCL CODE: 161

 TOTAL PARCEL ACRES
 3.35

FOR INCOME TAX PURPOSES

ASSESSED	VALUE	NONHOMESTEAD
REAL	235,100	235,100
TOTAL TAXABLE VALUE	235,100	235,100
GRAND LIST VALUES	2,351.00	2,351.00

MUNICIPAL TAXES							Ei	UCATIO	N TAXE	S		
TAX RATE NAME	TAX RATE	x GRAND	LIST =	TAXES	TAX	RATE	NAME	TAX	RATE	x GRA	ND LIST =	TAXES
Municipal Local Agreement	1.0189 0.0103		51.00= 51.00=	2,395.42 24.22		OMESTE.	AD EDU	CATION	1.4391	X	2,351.00=	3,383.32
								erse side for calculation				
						Payme	nts	TOTA	L EDUC	CATION	TAX	3,383.32
					1		10/202	3 EDUCATIO	N STA	TE PAY	MENT	
								EDUCAT	ION NE	ET TAX	DUE	
					2	12/	10/202	3	15	AX SU	MMARY	
								M	unici	pal +	Educat	ion
				0 410 64	3	03/	10/202	4	TOTA	L TAX		5,802.96
	TOTAL MUNI			2,419.64				TOTAL ST	АТЕ РА	AYMENT		
М	UNICIPAL STA				4	05/	10/202	4				
	MUNICIPAL NE	ET TAX D	UE					TOTAL	NET TA	AX DUE	i	

#### DETACH THE STUBS BELOW AND RETURN WITH YOUR PAYMENT

# TOWN OF READSBORO TAX YEAR 023-2024

1ST	PAYMENT	DUE
09/1	10/2023	
(	OWNER NAM	Æ
TATE WES	LEY	
	PARCEL II	D
VMAN153.		
AMOUNT		
DUE		
TOUOMA		0.00
PAID		
Bal		
Due		

# TOWN OF READSBORO TAX YEAR 023-2024

PAYMENT DUE
10/2023
OWNER NAME
ESLEY
PARCEL ID
3.
0.00
0:00
,

# TOWN OF READSBORO TAX YEAR023-2024

PAYMENT DUE						
03/10/2024						
OWNER NAME						
SLEY						
PARCEL ID						
3.						
0.00						
0.00						
_						

<b>4</b> TH	PAYN	ÆNT	DUE
05,	/10/2	024	
C	WNER	NAME	ı
TATE WES	LEY		
	PARCE	EL ID	
VMAN153.	,		
AMOUNT			
DUE			
AMOUNT			0.00
PAID			0.00
Bal		•	·
Due			









# TOWN OF READSBORO

# PO BOX 187

# READSBORO VT 05350 clerk@readsborovt.org (802) 423-5405

Turn over to the new owner if you have sold this property.

BILL DATE	TAX YEAR
07/18/2023	2023-2024
	<b>BILL DATE</b> 07/18/2023

TAXES UNPAID AFTER THE DUE DATE ARE DELINQUENT. MAXIMUM INTEREST AS ALLOWED BY LAW WILL BE CHARGED IN ADDITION TO A COLLECTORS FEE OF 8%. YOUR COOPERATION IS GREATLY APPRECIATED.

Description: LAND

Location: BERGWELT LANE

TAX BILL

TEEBAGY GLEN 23 GREENWOOD RD BURLINGTON MA 01803

ASSESSED VALUE

MUNICIPAL STATE PAYMENT

MUNICIPAL NET TAX DUE

SPAN # 513-161-10105 SCL CODE: 161 TOTAL PARCEL ACRES 1.00

FOR INCOME TAX PURPOSES

NONHOMESTEAD

		<b>'</b>				
REAL		9,600			9,60	0
TOTAL TAXABLE		9,600			9,60	
GRAND LIST						<u> </u>
TAX RATE NAME	MUNICIPAL TAX TAX RATE x	≦S GRAND LIST =	TAXES	TAX RATE NAME	EDUCATION TAXES  TAX RATE * GRAND LIST =	TAXES
Municipal Local Agreement	1.0189 0.0103	x96.00= x96.00=	97.78 0.99	NONHOMESTEAD EDUCA	ATION 1.4391 x96.00=	138.15
					rse side for education calculation information.	
				Payments	TOTAL EDUCATION TAX	138.15
				1 09/10/2023	EDUCATION STATE PAYMENT EDUCATION NET TAX DUE	
				2 12/10/2023	TAX SUMMARY	
	TOTAL MUNIC	IPAL TAX	98.77	3 03/10/2024	Municipal + Educati TOTAL TAX	236.92

#### DETACH THE STUBS BELOW AND RETURN WITH YOUR PAYMENT

### TOWN OF READSBORO **TAX YEAR** 023-2024

1ST	PAYMENT DUE
09/1	10/2023
(	OWNER NAME
TEEBAGY	GLEN
	PARCEL ID
ALPS030.	067
AMOUNT	
DUE	
AMOUNT	0.00
PAID	0.00
Bal	
Due	

# TOWN OF READSBORO

**TAX YEAR** 023-2024

2NE	PAYMENT DUE
12/	10/2023
	OWNER NAME
TEEBAGY	Y GLEN
	PARCEL ID
ALPS030	0.067
AMOUNT	
DUE	
AMOUNT	0.00
PAID	0.00
Bal	
Due	

# TOWN OF READSBORO TAX YEAR023-2024

05/10/2024

TOTAL STATE PAYMENT

TOTAL NET TAX DUE

3RI	PAYMENT DUE	١
03.	/10/2024	
	OWNER NAME	
TEEBAGY	GLEN	
	PARCEL ID	
ALPS03	0.067	
AMOUNT		
DUE		
AMOUNT	0.00	
PAID	0.00	
Bal		
Due		,

4TH	PAY	MENT	DUE	
05	/10/2	024		
C	WNER	NAM	E	
TEEBAGY	GLEN			
	PARCI	EL I	D	
ALPS030	.067			
TRUOMA				
DUE				
AMOUNT			0.0	Λ
PAID			0.0	0
Bal				
Due				









# TOWN OF READSBORO

# PO BOX 187

# READSBORO VT 05350 clerk@readsborovt.org (802) 423-5405

Turn over to the new owner if you have sold this property.

 PARCEL ID
 BILL DATE
 TAX YEAR

 T18X250.CMP
 07/18/2023
 2023-2024

TAXES UNPAID AFTER THE DUE DATE ARE DELINQUENT. MAXIMUM INTEREST AS ALLOWED BY LAW WILL BE CHARGED IN ADDITION TO A COLLECTORS FEE OF 8%. YOUR COOPERATION IS GREATLY APPRECIATED.

Description: LAND & CAMP Location: 3157 WEST HILL DR

TAX BILL

TELKER EUGENE & KAREN

14 POMONA AVE MILFORD CT 06460 

 SPAN # 513-161-10447
 SCL CODE: 161

 TOTAL PARCEL ACRES
 49.50

FOR INCOME TAX PURPOSES

ASSESSED V	ALUE				NONHOMESTEAD	
REAL	215,600				215,600	
TOTAL TAXABLE VALUE	215,600				215,600	
GRAND LIST VALUES	2,156.00				2,156.00	
MUNICIPAL 1	TAXES			EDUC	ATION TAXES	
TAX RATE NAME TAX RATE	x GRAND LIST =	TAXES T	AX RATE NAME	TAX RA	TE x GRAND LIST =	TAXES

MUNICIPAL TAXES				EDUCATION TAXES											
TAX RATE NAME	TAX RATE	x GRAND	LIST =	TAXES	TAX	RATE	NAME		TAX	RATE	×	GRAN	D LIST	! =	TAXES
Municipal Local Agreement	1.0189 0.0103		56.00= 56.00=	2,196.73 22.21		OMESTE	AD EDU	CATION		1.4391		x2	,156.00	)=	3,102.70
								erse side calculati				1.			
						Payme	nts	TO	IATC	EDU	CAT	ION	TAX		3,102.70
					1	09/1	10/202			STA					
					2	12/1	10/202	3	Va				MARY		•
	TOTAL MUNI	CIPAL T	AX	2,218.94	3	03/1	10/202	4	Νt	TOTA	_		Educ		∐ 5,321.64
M	UNICIPAL STA			•	4	05/1	10/202	TOTAL	STA	ATE P	AYM	ENT			
	MUNICIPAL NE	TAX D	JE			55/1	10,202		AL N	ET T	AX	DUE			

#### DETACH THE STUBS BELOW AND RETURN WITH YOUR PAYMENT

# TOWN OF READSBORO TAX YEAR 023-2024

<b>1ST</b>	PAYMENT DUE				
09/10/2023					
OWNER NAME					
TELKER EUGENE & KAREN					
PARCEL ID					
T18X250.CMP					
AMOUNT					
DUE					
TOUNMA	0.00				
PAID					
Bal					
Due					

# TOWN OF READSBORO TAX YEAR 023-2024

2NE	PAYMENT DUE						
12/	12/10/2023						
OWNER NAME							
TELKER	EUGENE & KAREN						
PARCEL ID							
T18X250.CMP							
AMOUNT							
DUE							
TRUOMA	0.00						
PAID	0:00						
Bal							
Due	/						

# TOWN OF READSBORO TAX YEAR023-2024

3RI	PAYMENT DUE					
03/10/2024						
	OWNER NAME					
TELKER	EUGENE & KAREN					
	PARCEL ID					
T18X25	0.CMP					
AMOUNT						
DUE						
AMOUNT	0.00					
PAID	0.00					
Bal						
Due						

# TOWN OF READSBORO TAX YEAR 2023-2024

<b>4</b> TH	PAYMENT DUE					
05/10/2024						
C	WNER NAME					
TELKER E	UGENE & KAREN					
	PARCEL ID					
T18X250.	.CMP					
AMOUNT						
DUE						
AMOUNT	0.00					
PAID	0.00					
Bal						
Due						









# TOWN OF READSBORO

# PO BOX 187

# READSBORO VT 05350 clerk@readsborovt.org (802) 423-5405

Turn over to the new owner if you have sold this property.

 PARCEL ID
 BILL DATE
 TAX YEAR

 T15X450.
 07/18/2023
 2023-2024

TAXES UNPAID AFTER THE DUE DATE ARE DELINQUENT. MAXIMUM INTEREST AS ALLOWED BY LAW WILL BE CHARGED IN ADDITION TO A COLLECTORS FEE OF 8%. YOUR COOPERATION IS GREATLY APPRECIATED.

Description: LAND & CAMP Location: 290 BILL T DRIVE

TAX BILL

SPAN #513-161-10849 TOTAL PARCEL ACRES

SCL CODE: 161

TOTAL PA

37.00

TETREAU ROLAND E. JR.
TETREAU HEIDI JO
81 KILLDEER ISLAND ROAD
WEBSTER MA 01570-0000

FOR INCOME TAX PURPOSES

ASSESSED	VALUE	NONHOMESTEAD
REAL	86,400	86,400
EXEMPTION		
LAND USE	44,100	44,100
TOTAL TAXABLE VALUE	42,300	42,300
GRAND LIST VALUES	423.00	423.00

GKAND LIST	VALUES	_												
	MUNICIPAL T	'AXES							EDU	CATIO	N TAXI	ES		
TAX RATE NAME	TAX RATE	x GRAND	LIST =	TAXES	TAX	RATE	NAME		TAX :	RATE	x GR	AND LIS	ST =	TAXES
Municipal	1.0189	x4	23.00=	430.98										
Local Agreement	0.0103	x4	23.00=	4.36	NONHO	MESTE	AD EDUCA	TION	1	.4391		x423.	00=	608.74
								se side alculati						
					1	Payme	nts	7 1	'OTAL	EDUC	CATION	XAT I		608.74
					1	09/1	0/2023	EDUCA	TION	STAT	re Pa	YMENT		
								EDU	CATI	ON NE	ET TA	K DUE		
					2	12/1	0/2023			114	AX ST	JMMAR	Y	
									Mu	nici	pal -	- Edu	catio	on
				425 24	3	03/1	0/2024			TOTA	L TAX	ζ		1,044.08
_	TOTAL MUN			435.34				TOTAL	. ста	TE DI	YMEN	r		
1	MUNICIPAL STA	TE PAYME	NT		4	05/1	0/2024							
	MUNICIPAL N	ET TAX D	UE					TOT	'AL N	ET TA	XX DUI	E		

#### DETACH THE STUBS BELOW AND RETURN WITH YOUR PAYMENT

# TOWN OF READSBORO TAX YEAR 023-2024

		$\overline{}$
1ST	PAYMENT	DUE
09/1	10/2023	
(	WNER NAM	Œ
TETREAU	ROLAND E.	JR.
]	PARCEL II	)
T15X450.		
AMOUNT		
DUE		
TRUOMA		28.82
PAID		20.02
Bal		_
Due		

# TOWN OF READSBORO TAX YEAR 023-2024

$\overline{}$							
2NE	PAYMENT DUE						
12/10/2023							
	OWNER NAME						
TETREAU	J ROLAND E. JR.						
PARCEL ID							
T15X450	).						
AMOUNT							
DUE							
AMOUNT	0.00						
PAID	0.00						
Bal							
Due							

# TOWN OF READSBORO TAX YEAR023-2024

3RI	PAYMENT DUE
03,	/10/2024
	OWNER NAME
TETREAU	ROLAND E. JR.
	PARCEL ID
T15X45	0.
AMOUNT	
DUE	
AMOUNT	0.00
PAID	0.00
Bal	_
Due	

<b>4</b> TH	PAYMENT DUE				
05/10/2024					
C	WNER NAME				
TETREAU	ROLAND E. JR.				
	PARCEL ID				
T15X450.	,				
TRUOMA					
DUE					
AMOUNT	0.00				
PAID	0.00				
Bal					
Due					







# TOWN OF READSBORO

## PO BOX 187

# READSBORO VT 05350 clerk@readsborovt.org (802) 423-5405

Turn over to the new owner if you have sold this property.

PARCEL ID BILL DATE TAX YEAR T30X500. 07/18/2023 2023-2024

TAXES UNPAID AFTER THE DUE DATE ARE DELINQUENT. MAXIMUM INTEREST AS ALLOWED BY LAW WILL BE CHARGED IN ADDITION TO A COLLECTORS FEE OF 8%. YOUR COOPERATION IS GREATLY APPRECIATED.

Description: LAND & DWELLING Location: 1621 BRANCH HILL RD

TAX BILL

THAYER CRAIG THAYER JOHANNE 1621 BRANCH HILL RD. READSBORO VT 05350

HOUSESITE TAX INFORMATION SPAN # 513-161-10465 SCL CODE: 161 TOTAL PARCEL ACRES 4.10 HOUSESITE VALUE 190,700 HOUSESITE EDUCATION TAX 2,524.30 HOUSESITE MUNICIPAL TAX 1,962.68 HOUSESITE TOTAL TAX 4,486.98

FOR INCOME TAX PURPOSES

	ASSESSED VAI	.UE		HOMESTEA	AD.	
REAL		194,900		194,900		
TOTAL TAXABLE	. VALUE	194,900		194,900		
GRAND LIST	VALUES	1,949.00		1,949.00		
	MUNICIPAL TA	XES k GRAND LIST =	TAXES	TAX RATE NAME	EDUCATION TAXES  TAX RATE x GRAND LIST =	TAXES
-	1.0189 0.0103	x1,949.00= x1,949.00=		HOMESTEAD EDUCATION		2,579.89
				Payments	TOTAL EDUCATION TAX	2,579.89
				1 09/10/2023	EDUCATION STATE PAYMENT EDUCATION NET TAX DUE	
				2 12/10/2023	TAX SUMMARY Municipal + Education	n
м	TOTAL MUNICUNICIPAL STATE	E PAYMENT	2,005.91	3 03/10/2024 4 05/10/2024	TOTAL TAX TOTAL STATE PAYMENT TOTAL NET TAX DUE	4,585.80

#### TOWN OF READSBORO **TAX YEAR** 023-2024

$\overline{}$		
1ST	PAYMENT	DUE
09/	10/2023	
	OWNER NA	ME
THAYER	CRAIG	
	PARCEL I	ID
r30X500		
AMOUN:	C	
DUE		
TUONE		0.00
PAID		0.00
Bal		
Due		

### TOWN OF READSBORO **TAX YEAR** 023-2024

PAYMENT DUE
10/2023
OWNER NAME
CRAIG
PARCEL ID
).
0.00

### TOWN OF READSBORO **TAX YEAR**023-2024

3RI	PAYMENT DUE
03.	/10/2024
	OWNER NAME
THAYER	CRAIG
	PARCEL ID
T30X50	0.
AMOUNT	
DUE	
AMOUNT	0.00
PAID	0.00
Bal	
Due	
	<u> </u>

<b>4</b> TH	PAYM	ENT	DUE		
05/10/2024					
C	WNER	NAMI	C		
THAYER	CRAIG				
	PARCE	L II			
T30X500					
TRUOMA					
DUE					
AMOUNT			0.00		
PAID			0.00		
Bal					
Due					











# TOWN OF READSBORO

## PO BOX 187

# READSBORO VT 05350 clerk@readsborovt.org (802) 423-5405

Turn over to the new owner if you have sold this property.

PARCEL ID BILL DATE TAX YEAR T30X670. 07/18/2023 2023-2024

TAXES UNPAID AFTER THE DUE DATE ARE DELINQUENT. MAXIMUM INTEREST AS ALLOWED BY LAW WILL BE CHARGED IN ADDITION TO A COLLECTORS FEE OF 8%. YOUR COOPERATION IS GREATLY APPRECIATED.

Description: LAND & DWELLING Location: 1456 BRANCH HILL RD

TAX BILL

THAYER KIM THAYER NICOLE 1454 BRANCH HILL RD READSBORO VT 05350

HOUSESITE TAX INFORMATION SPAN # 513-161-10733 SCL CODE: 161 TOTAL PARCEL ACRES 22.50 HOUSESITE VALUE 407,900 HOUSESITE EDUCATION TAX 5,399.37 HOUSESITE MUNICIPAL TAX 4,198.11 HOUSESITE TOTAL TAX 9,597.48

FOR INCOME TAX PURPOSES

	ASSESSED VA	LUE		HOMESTE	AD
REAL		462,600		462,600	
TOTAL TAXABLE	E VALUE	462,600		462,600	
GRAND LIST	VALUES	4,626.00		4,626.00	
TAX RATE NAME	MUNICIPAL T. TAX RATE	AXES x GRAND LIST =	TAXES	TAX RATE NAME	EDUCATION TAXES  TAX RATE × GRAND LIST = TAXES
Municipal Local Agreement	1.0189 0.0103	x4,626.00= x4,626.00=	4,713.43 47.65	HOMESTEAD EDUCATI	ON 1.3237 x4,626.00= 6,123.44
					rse side for education calculation information.
				Payments	TOTAL EDUCATION TAX 6,123.44
				1 09/10/2023	EDUCATION STATE PAYMENT EDUCATION NET TAX DUE
				2 12/10/2023	
	TOTAL MUNI	CIPAL TAX	4,761.08	3 03/10/2024	TOTAL TAX 10,884.52
1	MUNICIPAL STA: MUNICIPAL NE			4 05/10/2024	TOTAL STATE PAYMENT TOTAL NET TAX DUE

#### DETACH THE STUBS BELOW AND RETURN WITH YOUR PAYMENT

#### TOWN OF READSBORO **TAX YEAR** 023-2024

1ST	PAYMENT	DUE
09/1	10/2023	
(	OWNER NAM	ΙE
THAYER K	IM	
:	PARCEL II	)
r30x670.		
AMOUNT		
DUE		
TRUDOMA		0.00
PAID		
Bal		
Due		

#### TOWN OF READSBORO TAX YEAR 023-2024

2NI	PAYMENT DUE			
12/	10/2023			
	OWNER NAME			
THAYER	KIM			
	PARCEL ID			
T30X670.				
AMOUNT				
DUE				
TRUDOMA	0.00			
PAID	0:00			
Bal				
Due	,			

#### TOWN OF READSBORO TAX YEAR023-2024

( 3RI	PAYMENT DUE
03.	/10/2024
	OWNER NAME
THAYER	KIM
	PARCEL ID
T30X67	0.
AMOUNT	
DUE	
AMOUNT	0.00
PAID	0.00
Bal	
Due	

<b>4</b> TH	PAYMENT DUE				
05/10/2024					
C	WNER NAME				
THAYER K	IM				
	PARCEL ID				
T30X670.	,				
AMOUNT					
DUE					
AMOUNT	0.00				
PAID	0.00				
Bal					
Due					











# TOWN OF READSBORO

## PO BOX 187

# READSBORO VT 05350 clerk@readsborovt.org (802) 423-5405

Turn over to the new owner if you have sold this property.

BILL DATE | TAX YEAR PARCEL ID T30X570. 07/18/2023 2023-2024

TAXES UNPAID AFTER THE DUE DATE ARE DELINQUENT. MAXIMUM INTEREST AS ALLOWED BY LAW WILL BE CHARGED IN ADDITION TO A COLLECTORS FEE OF 8%. YOUR COOPERATION IS GREATLY APPRECIATED.

Description: LAND & MHO Location: 12 WEST HILL DR

TAX BILL

THAYER MELISSA THAYER SUSAN THAYER PRISCILLA

12 WEST HILL DRIVE READSBORO VT 05350

HOUSESITE TAX INFORMATION SPAN # 513-161-10734 SCL CODE: 161

10.10 TOTAL PARCEL ACRES HOUSESITE VALUE 70,900

HOUSESITE EDUCATION TAX 938.50 HOUSESITE MUNICIPAL TAX 729.70 HOUSESITE TOTAL TAX 1,668.20

FOR INCOME TAX PURPOSES

	ASSESSED VAL	UE		HOMESTEA	D			
REAL		87,000		87 <b>,</b> 000				
TOTAL TAXABLE	VALUE	87,000		87,000				
GRAND LIST	VALUES	870.00		870.00				
TAX RATE NAME	MUNICIPAL TAX TAX RATE >	KES k GRAND LIST =	TAXES	TAX RATE NAME	EDU TAX	CATION RATE :	TAXES  K GRAND LIST =	TAXES
Municipal Local Agreement	1.0189 0.0103	x870.00= x870.00=	886.42 8.96	HOMESTEAD EDUCATION	DN 1	1.3237	x870.00=	1,151.62
					se side for e alculation in			
				Payments	TOTAL	EDUCA	TION TAX	1,151.62
				1 09/10/2023	EDUCATION EDUCATI		PAYMENT TAX DUE	
				2 12/10/2023	Mu		X SUMMARY al + Educati	on
			895.38	3 03/10/2024		TOTAL		2,047.00
м	TOTAL MUNIC UNICIPAL STATE		093.30	4 05/10/2024	TOTAL STA	TE PAY	MENT	
	MUNICIPAL NET			4 05/10/2024	TOTAL N	ET TAX	DUE	
	משמע	CH THE STIES BE	TLOW AND	DETIIDN WITH VO	ID DAVMENT			

#### TOWN OF READSBORO TAX YEAR 023-2024

1ST	PAYMENT	DUE		
09/	10/2023			
(	OWNER NAM	Æ		
THAYER M	ELISSA			
	PARCEL II	)		
T30X570.				
AMOUNT				
DUE				
TUNOMA		0.00		
PAID				
Bal				
Due		)		

### TOWN OF READSBORO **TAX YEAR** 023-2024

2ND PAYMENT DUE 12/10/2023 OWNER NAME THAYER MELISSA PARCEL ID

AMOUNT	
DUE	
TUNOMA	0.00
PAID	0.00
Ral	

T30X570.

Due

### TOWN OF READSBORO **TAX YEAR**023-2024

3RI	PAYMENT	DUE
03.	/10/2024	
	OWNER NAM	Œ
THAYER	MELISSA	
	PARCEL I	D
T30X57	0.	
AMOUNT		
DUE		
AMOUNT		0.00
PAID		0.00
Bal		
Due		

<b>4</b> TH	PAYMENT DUE				
05,	05/10/2024				
C	WNER NAME				
THAYER M	ELISSA				
	PARCEL ID				
T30X570.	•				
AMOUNT					
DUE					
AMOUNT	0.00				
PAID	0.00				
Bal					
Due					









# TOWN OF READSBORO

## PO BOX 187

# READSBORO VT 05350 clerk@readsborovt.org (802) 423-5405

Turn over to the new owner if you have sold this property.

PARCEL ID BILL DATE TAX YEAR T14X170. 07/18/2023 2023-2024

TAXES UNPAID AFTER THE DUE DATE ARE DELINQUENT. MAXIMUM INTEREST AS ALLOWED BY LAW WILL BE CHARGED IN ADDITION TO A COLLECTORS FEE OF 8%. YOUR COOPERATION IS GREATLY APPRECIATED.

Description: LAND

Location: WEST HILL DR

TAX BILL

THAYER SUSAN 363 SHEER RD

AVERILL PARK NY 12018-3009

SPAN # 513-161-10735 SCL CODE: 161 TOTAL PARCEL ACRES 11.10

FOR INCOME TAX PURPOSES

ASSESSED VA	LUE	NONHOMESTEAD
REAL	36,300	36,300
TOTAL TAXABLE VALUE	36,300	36,300
GRAND LIST VALUES	363.00	363.00

MUNICIPAL TAXES									EDUCA	TION	TAXES		
TAX RATE NAME	TAX RATE	x GRAND	LIST =	TAXES	TAX	RATE	NAME	5	TAX RA	TE 2	K GRAN	D LIST =	TAXES
Municipal Local Agreement	1.0189 0.0103		363.00= 363.00=	369.83 3.74		OMESTE	AD EDU	CATION	1.4	1391		x363.00=	522.39
								erse side f calculatio					
						Payme	nts	TC	TAL E	DUCA	TION	TAX	522.39
					1		0/202		CATION				
					2	12/1	.0/202	3	Mun			MARY Education	
	TOTAL MUNI	CIPAL T	'AX	373.57	3	03/1	.0/202		Т	OTAL	TAX		895.96
M	UNICIPAL STAT MUNICIPAL NE				4	05/1	0/202		STATE L NET				

#### DETACH THE STUBS BELOW AND RETURN WITH YOUR PAYMENT

### TOWN OF READSBORO **TAX YEAR** 023-2024

_		
1ST	PAYMENT	DUE
09/1	10/2023	
(	OWNER NAM	Œ
THAYER S	USAN	
:	PARCEL II	<b>)</b>
T14X170.		
AMOUNT		
DUE		
TUNOMA		0.00
PAID		
Bal		
Due		,

# TOWN OF READSBORO

**TAX YEAR** 023-2024

2ND	PAYMENT DUE		
12/	10/2023		
	OWNER NAME		
THAYER	SUSAN		
	PARCEL ID		
T14X170.			
AMOUNT			
DUE			
AMOUNT	0.00		
PAID			
Bal			
Due			

# TOWN OF READSBORO

**TAX YEAR**023-2024

(3RI	PAYMENT DUE			
03/10/2024				
	OWNER NAME			
THAYER	SUSAN			
	PARCEL ID			
T14X17	T14X170.			
AMOUNT				
DUE				
AMOUNT	0.00			
PAID	0.00			
Bal				
Due				

<b>4</b> TH	PAYMENT	DUE `		
05/10/2024				
C	WNER NAM	2		
THAYER S	USAN			
	PARCEL II	)		
T14X170.				
TRUOMA				
DUE				
AMOUNT		0.00		
PAID		0.00		
Bal				
Due				







# TOWN OF READSBORO

# PO BOX 187

# READSBORO VT 05350 clerk@readsborovt.org (802) 423-5405

Turn over to the new owner if you have sold this property.

PARCEL ID BILL DATE TAX YEAR T32X260. 07/18/2023 2023-2024

TAXES UNPAID AFTER THE DUE DATE ARE DELINQUENT. MAXIMUM INTEREST AS ALLOWED BY LAW WILL BE CHARGED IN ADDITION TO A COLLECTORS FEE OF 8%. YOUR COOPERATION IS GREATLY APPRECIATED.

Description: LAND & CAMP Location: 400 DAUBNEY DR

TAX BILL

THE C4 BOULTON FAMILY TRUST

TOTAL MUNICIPAL TAX

MUNICIPAL STATE PAYMENT

MUNICIPAL NET TAX DUE

4518 BARBARITA CT GILBERT AZ 85234 SPAN # 513-161-10404 SCL CODE: 161 TOTAL PARCEL ACRES 15.30

FOR INCOME TAX PURPOSES

TOTAL TAX

TOTAL STATE PAYMENT

TOTAL NET TAX DUE

NONHOMESTEAD

	ASSESSED VALU	E				NONHOMESTEAD	
REAL		59,200				59,200	
TOTAL TAXABLE		59,200				59 <b>,</b> 200	
GRAND LIST					**************************************		
TAX RATE NAME	MUNICIPAL TAXE TAX RATE ×	GRAND LIST =	TAXES	TAX RATE NAME	EDUCATIO TAX RATE	x GRAND LIST =	TAXES
Municipal Local Agreement	1.0189 0.0103	x592.00= x592.00=	603.19 6.10	NONHOMESTEAD EDUC.	ATION 1.4391	x592.00=	851.95
					rse side for educati calculation informat		
				Payments	TOTAL EDUC	CATION TAX	851.95
				1 09/10/2023	EDUCATION STATE		
				2 12/10/2023		AX SUMMARY pal + Educatio	n

#### DETACH THE STUBS BELOW AND RETURN WITH YOUR PAYMENT

609.29

### TOWN OF READSBORO **TAX YEAR** 023-2024

1ST	PAYMENT DUE				
09/10/2023					
(	OWNER NAME				
THE C4 B	OULTON FAMILY				
:	PARCEL ID				
T32X260.					
AMOUNT					
DUE					
TUNOMA	0.00				
PAID	0.00				
Bal					
Due	,				

### TOWN OF READSBORO TAX YEAR 023-2024

2NI	PAYMENT DUE
12/	10/2023
	OWNER NAME
THE C4	BOULTON FAMILY
	PARCEL ID
T32X260	).
AMOUNT	
DUE	
TUNOMA	0.00
PAID	0.00
Bal	
Due	)

#### TOWN OF READSBORO TAX YEAR023-2024

03/10/2024

05/10/2024

3RI	PAYMENT DUE
03.	/10/2024
	OWNER NAME
THE C4	BOULTON FAMILY
	PARCEL ID
T32X26	0.
AMOUNT	
DUE	
AMOUNT	0.00
PAID	0.00
Bal	
Due	
	·

# TOWN OF READSBORO **TAX YEAR** 2023-2024

1,461.24

<b>4</b> TH	PAYM	ENT	DUE \						
05/10/2024									
	WNER	NAMI	C						
THE C4 B	OULTON	FAMI	LY						
	PARCE	LII	)						
T32X260.									
AMOUNT									
DUE									
AMOUNT		-	0.00						
PAID			0.00						
Bal									
Due									











# TOWN OF READSBORO

# PO BOX 187

# READSBORO VT 05350 clerk@readsborovt.org (802) 423-5405

Turn over to the new owner if you have sold this property.

PARCEL ID	BILL DATE	TAX YEAR
ALPS020.150	07/18/2023	2023-2024

TAXES UNPAID AFTER THE DUE DATE ARE DELINQUENT. MAXIMUM INTEREST AS ALLOWED BY LAW WILL BE CHARGED IN ADDITION TO A COLLECTORS FEE OF 8%. YOUR COOPERATION IS GREATLY APPRECIATED.

Description: LAND

Location: ALPENWALD LANE

TAX BILL

THEOBALD MICHELLE THEOBALD DARREN 855 RAVINE ROAD

LAKE HOPATCONG NJ 07849

 SPAN # 513-161-10800
 SCL CODE: 161

 TOTAL PARCEL ACRES
 1.00

FOR INCOME TAX PURPOSES

ASSESSED VA	LUE	NONHOMESTEAD			
REAL	12,000	12,000			
TOTAL TAXABLE VALUE	12,000	12,000			
GRAND LIST VALUES	120.00	120.00			
MUNICIPAL T	AXES	EDUCATION TAXES			

	VIIIVITATE III	VEC						TEV	TICAMITO	T MAVE	5	$\longrightarrow$
MUNICIPAL TAXES						EDUCATION TAXES						
TAX RATE NAME	TAX RATE	x GRAND	LIST =	TAXES	TAX	RATE	NAME	TAX	RATE	x GRA	ND LIST =	TAXES
Municipal	1.0189	x12	20.00=	122.23								
Local Agreement	0.0103	x1:	20.00=	1.24	NONHO	OMESTE	AD EDU	JCATION	1.4391		x120.00=	172.69
								verse side for e calculation :				
						Payme	nts	TOTA	L EDUC	ATION	TAX	172.69
					1	_	10/202	EDUCATIO	N STAT	E PAY	MENT	
					_	037	10,202	-	ION NE	T TAX	DUE	
					2	12/	10/202	:3	11.	AX SU	MMARY	
											· Education	
					3	03/	10/202	2.4	TOTA	L TAX		296.16
	TOTAL MUNI	CIPAL T	AX	123.47				TOTAL CE				
M	UNICIPAL STAT	E PAYME	NT		4	05/	10/202	TOTAL ST	ATE PA	IMENT		
	MUNICIPAL NE	T TAX D	UE					TOTAL	NET TA	X DUE	1	

#### DETACH THE STUBS BELOW AND RETURN WITH YOUR PAYMENT

# TOWN OF READSBORO TAX YEAR 023-2024

$\overline{}$		$\overline{}$
1ST	PAYMENT	DUE `
09/1	10/2023	
(	WNER NAM	Æ
THEOBALD	MICHELLE	
]	PARCEL II	)
ALPS020.	150	
AMOUNT		
DUE		
TRUOMA		0.00
PAID		0.00
Bal		
Due		,

# TOWN OF READSBORO TAX YEAR 023-2024

2ND PAYMENT DUE

12/10/2023

OWNER NAME

THEOBALD MICHELLE

PARCEL ID

ALPS020.150

AMOUNT
DUE

AMOUNT
PAID

Bal
Due

# TOWN OF READSBORO TAX YEAR023-2024

3RD PAYMENT DUE

03/10/2024

OWNER NAME

THEOBALD MICHELLE

PARCEL ID

ALPS020.150

AMOUNT
DUE

AMOUNT
PAID

Bal
Due

<b>4</b> TH	PAYMENT	DUE						
05/10/2024								
C	WNER NAM	E						
THEOBALD	MICHELLE							
	PARCEL II	)						
ALPS020.	.150							
AMOUNT								
DUE								
TRUOMA		0.00						
PAID		0.00						
Bal		•						
Due								









# TOWN OF READSBORO

### PO BOX 187

## READSBORO VT 05350 clerk@readsborovt.org (802) 423-5405

Turn over to the new owner if you have sold this property.

PARCEL ID BILL DATE TAX YEAR ALPS010.010 07/18/2023 2023-2024

TAXES UNPAID AFTER THE DUE DATE ARE DELINQUENT. MAXIMUM INTEREST AS ALLOWED BY LAW WILL BE CHARGED IN ADDITION TO A COLLECTORS FEE OF 8%. YOUR COOPERATION IS GREATLY APPRECIATED.

Description: LAND & DWELLING Location: 258 LEBENSDORF LANE

TAX BILL

THIBERT BRENDA A BEALS WILLIAM D JR 258 LEBENSDORF LANE BOX A3

READSBORO VT 05350

SPAN # 513-161-10659 SCL CODE: 161 2.30 TOTAL PARCEL ACRES HOUSESITE VALUE 216,600 HOUSESITE EDUCATION TAX 2,867.13

HOUSESITE TAX INFORMATION

HOUSESITE MUNICIPAL TAX 2,229.25 HOUSESITE TOTAL TAX 5,096.38

FOR INCOME TAX PURPOSES

	ASSESSED VAI	LUE		HOMESTEA	D	
REAL		217,400		217,400		
TOTAL TAXABLE VALUE		217,400		217,400		
GRAND LIST	VALUES	2,174.00		2,174.00		
TAX RATE NAME	MUNICIPAL TA TAX RATE	XES x GRAND LIST =	TAXES	TAX RATE NAME	EDUCATION TAXES TAX RATE x GRAND LIST =	TAXES
-	1.0189 0.0103	x2,174.00= x2,174.00=	2,215.09 22.39		1.3237   x2,174.00= se side for education	2,877.72
				tax rate c	alculation information.  TOTAL EDUCATION TAX	2,877.72
				Payments 1 09/10/2023	EDUCATION STATE PAYMENT EDUCATION NET TAX DUE	2,077.72
				2 12/10/2023	TAX SUMMARY Municipal + Education	n
м	TOTAL MUNI		2,237.48	3 03/10/2024 4 05/10/2024	TOTAL TAX TOTAL STATE PAYMENT	5,115.20
	MUNICIPAL NE			- 03/10/2024	TOTAL NET TAX DUE	

#### DETACH THE STUBS BELOW AND RETURN WITH YOUR PAYMENT

#### TOWN OF READSBORO TAX YEAR 023-2024

1ST PAYMENT DUE 09/10/2023 OWNER NAME THIBERT BRENDA A PARCEL ID ALPS010.010 TUUOMA DUE TUUOMA 0.00 PAID Bal

# TOWN OF READSBORO

TAX YEAR 023-2024

$\overline{}$	
2ND	PAYMENT DUE
12/	10/2023
	OWNER NAME
THIBER	BRENDA A
	PARCEL ID
ALPS010	0.010
AMOUNT	
DUE	
AMOUNT	0.00
PAID	
Bal	
Due	

#### TOWN OF READSBORO TAX YEAR023-2024

3RD PAYMENT DUE 03/10/2024 OWNER NAME THIBERT BRENDA A PARCEL ID ALPS010.010 AMOUNT DUE AMOUNT 0.00 PAID Bal Due

## TOWN OF READSBORO **TAX YEAR** 2023-2024

4TH PAYMENT DUE 05/10/2024 OWNER NAME THIBERT BRENDA A PARCEL ID ALPS010.010 AMOUNT DUE AMOUNT 0.00 PAID Bal Due



Due







# TOWN OF READSBORO

# PO BOX 187

# READSBORO VT 05350 clerk@readsborovt.org (802) 423-5405

Turn over to the new owner if you have sold this property.

BILL DATE	TAX YEAR
07/18/2023	2023-2024

TAXES UNPAID AFTER THE DUE DATE ARE DELINQUENT. MAXIMUM INTEREST AS ALLOWED BY LAW WILL BE CHARGED IN ADDITION TO A COLLECTORS FEE OF 8%. YOUR COOPERATION IS GREATLY APPRECIATED.

Description: LAND Location: CASE LANE

TAX BILL

THOMPSON JOHN 9513 MADRID WAY ELK GROVE CA 95758

ASSESSED VALUE

MUNICIPAL NET TAX DUE

SPAN # 513-161-10738 SCL CODE: 161 TOTAL PARCEL ACRES 15.00

FOR INCOME TAX PURPOSES

NONHOMESTEAD

REAL		41,100				41,10	0
TOTAL TAXABLE	-	41,100				41,10	
GRAND LIST	VALUES MUNICIPAL TAXE			1	EDUCATT	ON TAXES	$\overset{\circ}{-}$
TAX RATE NAME		GRAND LIST =	TAXES	TAX RATE NAME	TAX RATE	x GRAND LIST =	TAXES
Municipal Local Agreement	1.0189 0.0103	x411.00= x411.00=	418.74 4.23	NONHOMESTEAD EDU	CATION 1.439	1 x411.00=	591.47
					erse side for educat calculation informa		
				Payments	TOTAL EDU	CATION TAX	591.47
				1 09/10/2023	EDUCATION STA		
				2 12/10/2023		TAX SUMMARY ipal + Educati	on
	TOTAL MUNICI	PAL TAX	422.97	3 03/10/2024	TOT	AL TAX	1,014.44
M	UNICIPAL STATE	PAYMENT		4 05/10/202	TOTAL STATE F	AYMENT	

#### DETACH THE STUBS BELOW AND RETURN WITH YOUR PAYMENT

### TOWN OF READSBORO **TAX YEAR** 023-2024

1ST	PAYMENT	DUE
09/1	10/2023	
(	WNER NAM	Œ
THOMPSON	JOHN	
1	PARCEL I	D
T06X270.		
AMOUNT		
DUE		
TUONA		0.00
PAID		0.00
Bal		
Due		

### TOWN OF READSBORO TAX YEAR 023-2024

2NE	PAYMENT DUE
12/	10/2023
	OWNER NAME
THOMPSO	ON JOHN
	PARCEL ID
T06X270	).
AMOUNT	
DUE	
AMOUNT	0.00
PAID	0.00
Bal	_
Due	

### TOWN OF READSBORO **TAX YEAR**023-2024

TOTAL NET TAX DUE

05/10/2024

03/	10/2024
	,
(	OWNER NAME
THOMPSON	JOHN
	PARCEL ID
T06X270	
AMOUNT	
DUE	
AMOUNT	0.00
PAID	0.00
Bal	
Due	

<b>4</b> TH	PAYMENT DUE						
05/10/2024							
C	WNER NAME						
THOMPSON	JOHN						
	PARCEL ID						
T06X270.	,						
TRUOMA							
DUE							
AMOUNT	0.00						
PAID	0.00						
Bal							
Due							









# TOWN OF READSBORO

# PO BOX 187

# READSBORO VT 05350 clerk@readsborovt.org (802) 423-5405

Turn over to the new owner if you have sold this property.

PARCEL ID BILL DATE | TAX YEAR ALPS020.175 07/18/2023 2023-2024

TAXES UNPAID AFTER THE DUE DATE ARE DELINQUENT. MAXIMUM INTEREST AS ALLOWED BY LAW WILL BE CHARGED IN ADDITION TO A COLLECTORS FEE OF 8%. YOUR COOPERATION IS GREATLY APPRECIATED.

Description: LAND

Location: 175 OBERDORF RD

TAX BILL

TIBURCIO ROBERT G MARTINEZ ANNETTE 17 LAKESIDE ROAD BREWSTER NY 10509 SPAN # 513-161-10887 SCL CODE: 161 TOTAL PARCEL ACRES 0.30

FOR INCOME TAX PURPOSES

ASSESSED VAL	LUE	NONHOMESTEAD
REAL	300	300
TOTAL TAXABLE VALUE	300	300
TOTAL TAXABLE VALUE	300	300
GRAND LIST VALUES	3.00	3.00
MUNICIPAL TA	XES	EDUCATION TAXES

	VIIIITOTDAT IIIAVE	7				EDUCATION TRAVES					
MUNICIPAL TAXES					EDUCATION TAXES						
TAX RATE NAME	TAX RATE x (	GRAND LIST =	TAXES	TAX RAT	E NAME	TAX RATE x GRAND LIST = TAXES					
Municipal	1.0189	x3.00=	3.05								
Local Agreement	0.0103	x3.00=	0.03	NONHOMES'	EAD EDU	DUCATION 1.4391 x3.00= 4.32					
				t		everse side for education e calculation information.					
				Payı	nents	TOTAL EDUCATION TAX 4.32					
				1 00	/10/202	EDUCATION STATE PAYMENT					
					, ,	EDUCATION NET TAX DUE					
				2 12	/10/202	TAX SUMMARY					
						Municipal + Education					
					/10/202	TOTAL TAX 7.40					
	TOTAL MUNICI	PAL TAX	3.08								
MU	NICIPAL STATE	PAYMENT		4 05	/10/202	TOTAL STATE PAYMENT					
	MUNICIPAL NET !	FAX DUE				TOTAL NET TAX DUE					

#### DETACH THE STUBS BELOW AND RETURN WITH YOUR PAYMENT

### TOWN OF READSBORO **TAX YEAR** 023-2024

1ST	PAYMENT DUE
09/1	10/2023
(	OWNER NAME
TIBURCIO	ROBERT G
	PARCEL ID
ALPS020.	175
AMOUNT	
DUE	
AMOUNT	0.00
PAID	0.00
Bal	
Due	

# TOWN OF READSBORO

**TAX YEAR** 023-2024

2NE	PAYMENT DUE
12/	10/2023
	OWNER NAME
TIBURC	O ROBERT G
	PARCEL ID
ALPS020	).175
AMOUNT	
DUE	
AMOUNT	0.00
PAID	0.00
Bal	_
Due	

# TOWN OF READSBORO

**TAX YEAR**023-2024

3RI	D PAYMENT DUE	
03.	/10/2024	
	OWNER NAME	
TIBURCI	O ROBERT G	
	PARCEL ID	
ALPS02	0.175	
AMOUNT		
DUE		
AMOUNT	0.0	Λ
PAID	0.0	U
Bal		
Due		
	l .	_

4TH	PAYMENT	DUE `
05	/10/2024	
C	WNER NAM	C.
TIBURCIO	ROBERT G	
	PARCEL II	)
ALPS020	.175	
AMOUNT		
DUE		
AMOUNT		0.00
PAID		0.00
Bal		
Due		









# TOWN OF READSBORO

# PO BOX 187

# READSBORO VT 05350 clerk@readsborovt.org (802) 423-5405

Turn over to the new owner if you have sold this property.

PARCEL ID BILL DATE TAX YEAR ALPS020.165 07/18/2023 2023-2024

TAXES UNPAID AFTER THE DUE DATE ARE DELINQUENT. MAXIMUM INTEREST AS ALLOWED BY LAW WILL BE CHARGED IN ADDITION TO A COLLECTORS FEE OF 8%. YOUR COOPERATION IS GREATLY APPRECIATED.

Description: LAND & DWELLING

TAX BILL

Location: OBERDORF RD

TIERNEY MICHAEL 12 CONCORD STREET LOWELL MA 01852

SPAN # 513-161-10208 SCL CODE: 161 TOTAL PARCEL ACRES 1.20

FOR INCOME TAX PURPOSES

ASSESSED V	ALUE	NONHOMESTEAD
REAL	144,500	144,500
	144 500	144 500
TOTAL TAXABLE VALUE	144,500	144,500
GRAND LIST VALUES	1,445.00	1,445.00
MUNICIPAL	TAXES	EDUCATION TAXES

MUNICIPAL TAXES					EDUCATION TAXES								
TAX RATE NAME	TAX RATE	x GRAND	LIST =	TAXES	TAX	RATE	NAME	TZ	X RA	TE	x GRA	ND LIST	= TAXES
Municipal Local Agreement	1.0189 0.0103	•	15.00= 15.00=	1,472.30 14.88		OMESTE	AD EDU	JCATION	1.4	391	х	1,445.00=	2,079.5
								rerse side fo e calculation					
					-	Payme	nts	TOT	AL E	DUC	ATION	TAX	2,079.50
					1	09/1	10/202	EDUCATI EDUCA					
					2	12/1	10/202					MMARY	
	TOTAL MUNI	CTDAT. TO	ΔΥ	1,487.18	3	03/1	10/202				L TAX	Educa	3,566.68
м	UNICIPAL STA			_, 10 / • 10	4	05/1	10/202	TOTAL S	TATE	PA	YMENT		
	MUNICIPAL NE				-	05/1	10/202	TOTAL	NET	TA	X DUE		

#### DETACH THE STUBS BELOW AND RETURN WITH YOUR PAYMENT

### TOWN OF READSBORO TAX YEAR 023-2024

1ST PAYMENT DUE 09/10/2023 OWNER NAME TIERNEY MICHAEL PARCEL ID ALPS020.165 **AMOUNT** DUE THUUMA 0.00 PAID Bal Due

### TOWN OF READSBORO **TAX YEAR** 023-2024

2ND PAYMENT DUE 12/10/2023 OWNER NAME TIERNEY MICHAEL PARCEL ID ALPS020.165 AMOUNT DUE THUUMA 0.00 PAID Bal Due

#### TOWN OF READSBORO **TAX YEAR**023-2024

3RI	PAYMENT DUE						
03/10/2024							
	OWNER NAME						
TIERNEY	MICHAEL						
	PARCEL ID						
ALPS02	0.165						
AMOUNT							
DUE							
AMOUNT	0.00						
PAID	0.00						
Bal							
Due							

<b>4</b> TH	PAYMENT	DUE					
05/10/2024							
C	WNER NAM	E					
TIERNEY	MICHAEL						
	PARCEL I	D					
ALPS020.	.165						
AMOUNT							
DUE							
TUUOMA		0.00					
PAID		0.00					
Bal							
Due							









# TOWN OF READSBORO

## PO BOX 187

# READSBORO VT 05350 clerk@readsborovt.org (802) 423-5405

Turn over to the new owner if you have sold this property.

PARCEL ID	BILL DATE	TAX YEAR
ALPS020.169	07/18/2023	2023-2024

TAXES UNPAID AFTER THE DUE DATE ARE DELINQUENT. MAXIMUM INTEREST AS ALLOWED BY LAW WILL BE CHARGED IN ADDITION TO A COLLECTORS FEE OF 8%. YOUR COOPERATION IS GREATLY APPRECIATED.

Description: LAND Location: OBERDORF RD

TAX BILL

TIERNEY MICHAEL G. 12 CONCORD STREET LOWELL MA 01852-0000 

 SPAN # 513-161-10344
 SCL CODE: 161

 TOTAL PARCEL ACRES
 2.10

FOR INCOME TAX PURPOSES

ASSESSE	D VALUE		NONHOMESTEAD
REAL	14,100		14,100
TOTAL TAXABLE VALUE	14,100		14 100
TOTAL TAXABLE VALUE	14,100		14,100
GRAND LIST VALUES	141.00		141.00
MUNICIE	PAL TAXES		EDUCATION TAXES
TAX RATE NAME TAX R	ATE x GRAND LIST =	TAXES TAX RATE NAME	TAX RATE x GRAND LIST = TAXES

	MUNICIPAL T	AXES						El	UCATIO	N TAXI	ES	
TAX RATE NAME	TAX RATE	x GRAND	LIST =	TAXES	TAX	RATE	NAME	TAX	RATE	x GR	AND LIST =	TAXES
Municipal	1.0189		41.00=	143.64								
Local Agreement	0.0103	х1	41.00=	1.45	NONHO	OMESTE	AD EDU	CATION	1.4391		x141.00=	202.91
						-		erse side for calculation				
						Payme	nts	TOTA	L EDU	CATION	N TAX	202.91
					1	09/	10/202	3 EDUCATIO	N STA	TE PA	YMENT	
								EDUCAT	'ION N	ET TA	K DUE	
					2	12/	10/202	3	И	'AX ST	JMMARY	
								M	unici	pal -	+ Education	
	TOTAL MUNI	CTDAT TO	אי	145.09	3	03/	10/202	4	TOTA	AL TAX	ζ	348.00
м	UNICIPAL STAT			110.03	4	0.5.7	10/000	TOTAL ST	ATE P	AYMEN'	r	
24	MUNICIPAL NE				-1	05/	10/202	TOTAL	NET T	AX DUI	2	

#### DETACH THE STUBS BELOW AND RETURN WITH YOUR PAYMENT

# TOWN OF READSBORO TAX YEAR 023-2024

1ST	PAYMENT	DUE
09/1	10/2023	
(	OWNER NAI	ME
TIERNEY	MICHAEL G	· .
]	PARCEL I	D
ALPS020.	169	
AMOUNT		•
DUE		
TRUOMA		0.00
PAID		0.00
Bal		
Due		

# TOWN OF READSBORO TAX YEAR 023-2024

PAYMENT DUE
10/2023
OWNER NAME
Y MICHAEL G.
PARCEL ID
0.169
0.00
0:00

# TOWN OF READSBORO TAX YEAR023-2024

3RI	PAYMENT DUE						
03/10/2024							
	OWNER NAME						
TIERNEY	MICHAEL G.						
	PARCEL ID						
ALPS02	0.169						
AMOUNT							
DUE							
AMOUNT	0.00						
PAID	0.00						
Bal							
Due							
_							

# TOWN OF READSBORO TAX YEAR 2023-2024

<b>4</b> TH	PAYMEN	ΙΤ	DUE				
05/10/2024							
C	WNER N	\MI	C				
TIERNEY	MICHAEL	G.					
	PARCEL	II					
ALPS020.	.169						
TRUOMA							
DUE							
AMOUNT			0.00				
PAID			0.00				
Bal							
Due							









12300117

# TOWN OF READSBORO

# PO BOX 187

# READSBORO VT 05350 clerk@readsborovt.org (802) 423-5405

Turn over to the new owner if you have sold this property.

 PARCEL ID
 BILL DATE
 TAX YEAR

 ALPS020.143
 07/18/2023
 2023-2024

TAXES UNPAID AFTER THE DUE DATE ARE DELINQUENT. MAXIMUM INTEREST AS ALLOWED BY LAW WILL BE CHARGED IN ADDITION TO A COLLECTORS FEE OF 8%. YOUR COOPERATION IS GREATLY APPRECIATED.

Description: LAND Location: OBERDORF RD

TAX BILL

TIERNEY MICHAEL G. HLAVATI STACIA L. 12 CONCORD STREET LOWELL MA 01852-0000 
 SPAN # 513-161-10836
 SCL CODE: 161

 TOTAL PARCEL ACRES
 1.00

FOR INCOME TAX PURPOSES

ASSESSED VA	LUE	NONHOMESTEAD
REAL	12,000	12,000
TOTAL TAXABLE VALUE	12,000	10,000
TOTAL TAXABLE VALUE	12,000	12,000
GRAND LIST VALUES	120.00	120.00
MUNICIPAL T	AXES	EDUCATION TAXES
	CDAND TION - M	AVEC MAY DAME NAME MAY DAME CDAND IICM - MAYED

$\succ$	MUNICIPAL TAX	7.5		l e			पाप	UCATION	πανπ:	ς	
TAX RATE NAME		GRAND LIS	T = TAXES	TAX	RATE	NAME		RATE		ND LIST =	TAXES
Municipal Local Agreement	1.0189 0.0103	x120.0 x120.0			)MESTE	AD EDU	JCATION	1.4391		x120.00=	172.69
							verse side for e calculation i				
				1	Payme	<b>nts</b>		L EDUC			172.69
					037	20,202	EDUCAT	ION NE	T TAX	DUE	
				2	12/	10/202				MMARY	
				3	03/1	10/202			al + L TAX	Education	296.16
	TOTAL MUNICI		123.47				TOTAL ST				290.10
	NICIPAL STATE MUNICIPAL NET			4	05/1	10/202	TOTAL				

#### DETACH THE STUBS BELOW AND RETURN WITH YOUR PAYMENT

# TOWN OF READSBORO TAX YEAR 023-2024

1ST PAYMENT DUE

09/10/2023

OWNER NAME

TIERNEY MICHAEL G.

PARCEL ID

ALPS020.143

AMOUNT
DUE

AMOUNT
PAID

0.00

# TOWN OF READSBORO TAX YEAR 023-2024

2ND PAYMENT DUE

12/10/2023

OWNER NAME

TIERNEY MICHAEL G.

PARCEL ID

ALPS020.143

AMOUNT
DUE

AMOUNT
PAID

Bal
Due

# TOWN OF READSBORO TAX YEAR023-2024

3RD PAYMENT DUE

03/10/2024

OWNER NAME

TIERNEY MICHAEL G.

PARCEL ID

ALPS020.143

AMOUNT
DUE

AMOUNT
PAID

Bal
Due

# TOWN OF READSBORO TAX YEAR 2023-2024

4TH	PAYMENT	DUE \
05	/10/2024	
C	WNER NAM	2
TIERNEY	MICHAEL G.	
	PARCEL II	)
ALPS020	.143	
TRUOMA		
DUE		
AMOUNT		0.00
PAID		0.00
Bal		
Due		



Bal

Due







123000994

# TOWN OF READSBORO

## PO BOX 187

# READSBORO VT 05350 clerk@readsborovt.org (802) 423-5405

Turn over to the new owner if you have sold this property.

PARCEL ID BILL DATE TAX YEAR VTNL048. 07/18/2023 2023-2024

TAXES UNPAID AFTER THE DUE DATE ARE DELINQUENT. MAXIMUM INTEREST AS ALLOWED BY LAW WILL BE CHARGED IN ADDITION TO A COLLECTORS FEE OF 8%. YOUR COOPERATION IS GREATLY APPRECIATED.

Description: LAND & DWELLING

TAX BILL

Location: 372 TUNNEL ST

TOBITS DAGMAR P.O.BOX 117

READSBORO VT 05350

HOUSESITE TAX INFORMATION

SPAN # 513-161-10512 SCL CODE: 161

TOTAL PARCEL ACRES 0.75 HOUSESITE VALUE 121,500

HOUSESITE EDUCATION TAX 1,608.30

HOUSESITE MUNICIPAL TAX 1,250.46 HOUSESITE TOTAL TAX 2,858.76

FOR INCOME TAX PURPOSES

ASSESSED VALUE				HOMESTEA	D	
REAL		121,500		121,500		
TOTAL TAXABLE	VALUE	121,500		121,500		
GRAND LIST	VALUES	1,215.00		1,215.00		
TAX RATE NAME	MUNICIPAL TA TAX RATE	XES x GRAND LIST =	TAXES	TAX RATE NAME	EDUCATION TAXES TAX RATE x GRAND LIST =	TAXES
Municipal Local Agreement	1.0189	x1,215.00= x1,215.00=	1,237.95 12.51		0N 1.3237 x1,215.00=	1,608.30
					TOTAL EDUCATION TAX EDUCATION STATE PAYMENT EDUCATION NET TAX DUE	1,608.30
				2 12/10/2023	TAX SUMMARY Municipal + Education	on
M	TOTAL MUNI UNICIPAL STAT MUNICIPAL NE	E PAYMENT	1,250.46	3 03/10/2024 4 05/10/2024	TOTAL TAX - TOTAL STATE PAYMENT TOTAL NET TAX DUE	2,858.76

#### DETACH THE STUBS BELOW AND RETURN WITH YOUR PAYMENT

# TOWN OF READSBORO

**TAX YEAR** 023-2024

151	PAYMENT	DUE
09/	10/2023	
	OWNER NA	ME
TOBITS	DAGMAR	
	PARCEL I	D
VTNL048		
AMOUN	ď	
DUE		
TUUOMA		0.00
PAID		0.00
Bal		

### TOWN OF READSBORO

**TAX YEAR** 023-2024

2ND	PAYMENT DUE
12/	10/2023
	OWNER NAME
TOBITS	DAGMAR
	PARCEL ID
VTNL048	3.
AMOUNT	
DUE	
AMOUNT	0.00
PAID	
Bal	
Due	

# TOWN OF READSBORO

**TAX YEAR**023-2024

3RI	PAYMENT DUE				
03,	/10/2024				
	OWNER NAME				
TOBITS	DAGMAR				
	PARCEL ID				
VTNL048.					
AMOUNT					
DUE					
AMOUNT	0.00				
PAID	0.00				
Bal					
Due					

4TH	PAYM	ENT	DUE				
05/10/2024							
C	OWNER I	NAMI	E				
TOBITS	DAGMAR						
	PARCE	L II	)				
VTNL048	•						
TRUOMA							
DUE							
AMOUNT			0.00				
PAID			0.00				
Bal		-					
Due							
	•	-	•				









# TOWN OF READSBORO

# PO BOX 187

# READSBORO VT 05350 clerk@readsborovt.org (802) 423-5405

Turn over to the new owner if you have sold this property.

PARCEL ID	BILL DATE	TAX YEAR
T23X570.	07/18/2023	2023-2024

TAXES UNPAID AFTER THE DUE DATE ARE DELINQUENT. MAXIMUM INTEREST AS ALLOWED BY LAW WILL BE CHARGED IN ADDITION TO A COLLECTORS FEE OF 8%. YOUR COOPERATION IS GREATLY APPRECIATED.

Description: LAND

Location: 1349 KING HILL RD

TAX BILL

TOBITS PAUL E 372 TUNNEL STREET READSBORO VT 05350 SPAN # 513-161-10551 SCL CODE: 161 TOTAL PARCEL ACRES 10.90

FOR INCOME TAX PURPOSES

ASSESSED VALUE				NONHOMESTEAD				
REAL		41,300					41,300	
TOTAL TAXABLE	VALUE	41,300					41,300	
GRAND LIST	VALUES	413.00					413.00	
	MUNICIPAL TA	AXES			ED	UCATIO	N TAXES	$\overline{}$
TAX RATE NAME	TAX RATE	x GRAND LIST =	TAXES	TAX RATE NAME	TAX	RATE	x GRAND LIST =	TAXES
Municipal Local Agreement	1.0189 0.0103	x413.00= x413.00=	420.80 4.25	NONHOMESTEAD EDUCATION		1.4391	x413.00=	594.35
				See reverse sid tax rate calcula				
							3. M.T.O.Y. M.3.17	E04 3E

TOTAL EDUCATION TAX EDUCATION STATE PAYMENT 09/10/2023 EDUCATION NET TAX DUE 12/10/2023 TAX SUMMARY Municipal + Education 03/10/2024 TOTAL TAX 1,019.40

TOTAL MUNICIPAL TAX MUNICIPAL STATE PAYMENT MUNICIPAL NET TAX DUE

05/10/2024

TOTAL STATE PAYMENT TOTAL NET TAX DUE

#### DETACH THE STUBS BELOW AND RETURN WITH YOUR PAYMENT

425.05

### TOWN OF READSBORO **TAX YEAR** 023-2024

1ST	PAY	4ENT	DUE					
09/2	09/10/2023							
(	WNE	NA	ME					
TOBITS	PAUL	E						
	PARC	EL I	:D					
T23X570.								
AMOUNT								
DUE								
THUOMA			0.00					
PAID			0.00					
Bal								
Due								

### TOWN OF READSBORO **TAX YEAR** 023-2024

2NE	PAYM	ENT	DUE
12/	10/20	23	
	OWNER	NAI	ME
TOBITS	PAUL	E	
	PARCE	LI	D
T23X570	).		
AMOUNT			
DUE			
TRUOMA			0.00
PAID			0.00
Bal			
Due			

#### TOWN OF READSBORO **TAX YEAB**023-2024

`	D PAYMENT DUE	( 3RI					
03/10/2024							
	OWNER NAME						
	PAUL E	TOBITS					
	PARCEL ID						
	0.	T23X57					
		AMOUNT					
		DUE					
1	0.0	AMOUNT					
	0.00	PAID					
		Bal					
ر		Due					
		Bal					

<b>4</b> TH	PAY	ME	T	DUE	
05	/10/:	202	4		
0	WNEF	N N	AMI	C	
TOBITS	PAUL	E			
	PARC	EL	II	)	
T23X570					
AMOUNT					
DUE					
AMOUNT				0.0	าก
PAID				0.	<i>5</i> 0
Bal					
Due					









# TOWN OF READSBORO

## PO BOX 187

# READSBORO VT 05350 clerk@readsborovt.org (802) 423-5405

Turn over to the new owner if you have sold this property.

PARCEL ID	BILL DATE	TAX YEAR
T29X570.	07/18/2023	2023-2024

TAXES UNPAID AFTER THE DUE DATE ARE DELINQUENT. MAXIMUM INTEREST AS ALLOWED BY LAW WILL BE CHARGED IN ADDITION TO A COLLECTORS FEE OF 8%. YOUR COOPERATION IS GREATLY APPRECIATED.

Description: LAND & DWELLING Location: 1480 BAILEY HILL RD

TAX BILL

TOOL ROBERT A JR CROMACK, JUNE E 1480 BAILEY HILL RD READSBORO VT 05350

HOUSESITE TAX INFORMATION SPAN # 513-161-10742 SCL CODE: 161 TOTAL PARCEL ACRES 12.84

HOUSESITE VALUE 235,500 HOUSESITE EDUCATION TAX 3,117.31 HOUSESITE MUNICIPAL TAX 2,423.77 HOUSESITE TOTAL TAX 5,541.08

FOR INCOME TAX PURPOSES

ASSESSED VALUE			HOMESTEA	D				
REAL		250 <b>,</b> 500		250 <b>,</b> 500				
TOTAL TAXABLE	VALUE	250,500		250,500				
GRAND LIST	VALUES	2,505.00		2,505.00				
TAX RATE NAME	MUNICIPAL TAX RATE	XXES x GRAND LIST =	TAXES	TAX RATE NAME	EDU TAX I	CATION RATE >	TAXES GRAND LIST =	TAXES
Municipal Local Agreement	1.0189 0.0103	x2,505.00= x2,505.00=	2,552.33 25.80	HOMESTEAD EDUCATIO	N 1	.3237	x2,505.00=	3,315.87
					se side for e alculation in			
				Payments			TION TAX	3,315.87
				1 09/10/2023	EDUCATION EDUCATION		TAX DUE	
				2 12/10/2023	Ми		X SUMMARY al + Educati	on
			0 550 10	3 03/10/2024		TOTAL		5,894.00
мг	TOTAL MUNI JNICIPAL STAT		2,578.13	4 05/10/2024	TOTAL STA	TE PAY	MENT	,
	MUNICIPAL NE			4 05/10/2024	TOTAL N	ET TAX	DUE	
	DE	יארט שטי טיאי	BELOW AND	PETTION WITH VO	ID DAVMENT			

### TOWN OF READSBORO **TAX YEAR** 023-2024

1ST	PAYMENT	DUE		
09/10/2023				
OWNER NAME				
TOOL ROB	ERT A JR			
PARCEL ID				
T29X570.				
AMOUNT				
DUE				
TUNOMA		0.00		
PAID		0.00		
Bal				
Due				

### TOWN OF READSBORO **TAX YEAR** 023-2024

PAYMENT DUE					
12/10/2023					
OWNER NAME					
TOOL ROBERT A JR					
PARCEL ID					
T29X570.					
0.00					

### TOWN OF READSBORO **TAX YEAR**023-2024

3RI	PAYMENT DUE			
03,	/10/2024			
	OWNER NAME			
TOOL RO	BERT A JR			
	PARCEL ID			
T29X570.				
AMOUNT				
DUE				
AMOUNT	0.00			
PAID	0.00			
Bal				
Due				

<b>4</b> TH	PAYMENT DUE			
05/10/2024				
OWNER NAME				
TOOL ROBERT A JR				
PARCEL ID				
T29X570.				
AMOUNT				
DUE				
AMOUNT	0.00			
PAID	0.00			
Bal				
Due				











## TOWN OF READSBORO

## PO BOX 187

### READSBORO VT 05350 clerk@readsborovt.org (802) 423-5405

Turn over to the new owner if you have sold this property.

PARCEL ID	BILL DATE	TAX YEAR
T14X430.	07/18/2023	2023-2024

TAXES UNPAID AFTER THE DUE DATE ARE DELINQUENT. MAXIMUM INTEREST AS ALLOWED BY LAW WILL BE CHARGED IN ADDITION TO A COLLECTORS FEE OF 8%. YOUR COOPERATION IS GREATLY APPRECIATED.

Description: LAND & DWELLING Location: 2994 WEST HILL DR

TAX BILL

TOTH JOSEPH G TOTH LISBETH D 27 EVENING STAR DRIVE

SEYMOUR CT 06483

SPAN # 513-161-10892 SCL CODE: 161 TOTAL PARCEL ACRES 15.93

FOR INCOME TAX PURPOSES

ASSES	SED VALUE		NONHOMESTEAD						
REAL	286,700		286,700						
TOTAL TAXABLE VALUE	286,700		206 700						
TOTAL TAXABLE VALUE	280,700		286,700						
GRAND LIST VALUES	2,867.00		2,867.00						
MUNI	CIPAL TAXES		EDUCATION TAXES						
TAX RATE NAME TAX	X RATE x GRAND LIST =	TAXES TAX RATE N	AME TAX RATE x GRAND LIST = TAXES						

$\succeq$	MUNICIPAL TZ	AXES						E.I	UCATIO	N TAXE	5	
TAX RATE NAME	TAX RATE	x GRAND	LIST =	TAXES	TAX	RATE	NAME		RATE		ND LIST	= TAXE
Municipal Local Agreement	1.0189 0.0103		67.00= 67.00=	2,921.17 29.53		OMESTE	AD EDU	JCATION	1.4391	х	2,867.00	= 4,125.
								verse side for e calculation				
						Payme	nts	TOTA	L EDUC	ATION	TAX	4,125.
					1	09/1	10/202	EDUCATION EDUCATION				
					2	12/	10/202	23	ı,	AX SU	MMARY	
									unici	pal +	Educa	ation
	TOTAL MUNI	CIPAL T	AX	2,950.70	3	03/1	10/202	24	TOTA	L TAX		7,076.
MU	JNICIPAL STAT				4	05/2	10/202	TOTAL ST	ATE PA	YMENT		
	MUNICIPAL NE	TAX D	UE			307		TOTAL	NET TA	X DUE		

#### DETACH THE STUBS BELOW AND RETURN WITH YOUR PAYMENT

#### TOWN OF READSBORO **TAX YEAR** 023-2024

1ST PAYMENT DUE 09/10/2023 OWNER NAME TOTH JOSEPH G PARCEL ID T14X430. **AMOUNT** DUE THUUMA 0.00 PAID Bal Due

#### TOWN OF READSBORO **TAX YEAR** 023-2024

2ND PAYMENT DUE 12/10/2023 OWNER NAME TOTH JOSEPH G PARCEL ID T14X430. AMOUNT DUE AMOUNT 0.00 PAID Bal Due

#### TOWN OF READSBORO **TAX YEAR**023-2024

(3RI	PAYMENT DUE
03,	/10/2024
	OWNER NAME
TOTH J	OSEPH G
	PARCEL ID
T14X43	0.
AMOUNT	
DUE	
AMOUNT	0.00
PAID	0.00
Bal	
Due	

<b>4</b> TH	PAYMENT DUE
05,	/10/2024
C	WNER NAME
тотн јо	SEPH G
	PARCEL ID
T14X430.	•
AMOUNT	
DUE	
AMOUNT	0.00
PAID	0.00
Bal	
Due	











## TOWN OF READSBORO

## PO BOX 187

### READSBORO VT 05350 clerk@readsborovt.org (802) 423-5405

Turn over to the new owner if you have sold this property.

2.30

PARCEL ID BILL DATE TAX YEAR ALPS020.228 07/18/2023 2023-2024

TAXES UNPAID AFTER THE DUE DATE ARE DELINQUENT. MAXIMUM INTEREST AS ALLOWED BY LAW WILL BE CHARGED IN ADDITION TO A COLLECTORS FEE OF 8%. YOUR COOPERATION IS GREATLY APPRECIATED.

Description: LAND & DWELLING Location: 397 ALPENWALD LANE

TAX BILL

SPAN # 513-161-10750 SCL CODE: 161 TOTAL PARCEL ACRES

TOWER ROBIN A 397 ALPENWALD LANE

A30

READSBORO VT 05350

FOR INCOME TAX PURPOSES

ASSESSED	VALUE	NONHOMESTEAD
REAL	202,600	202,600
TOTAL TAXABLE VALUE	202,600	202,600
GRAND LIST VALUES	2,026.00	2,026.00

GRAND LIST	VALUES	2,020.00								2,020	. 00	
	MUNICIPAL T	PAXES					E	DUCATIO	N TAXI	ES		$\overline{}$
TAX RATE NAME	TAX RATE	x GRAND LIST =	TAXES	TAX F	RATE N	AME	TA	X RATE	x GRA	AND LIST	=	TAXES
Municipal Local Agreement	1.0189 0.0103	•	2,064.27 20.87		MESTEAD	EDUCAT	rion	1.4391	:	x2,026.00	l=	2,915.62
							se side for alculation					
				P	aymen	ts	TOTA	AL EDUC	CATION	TAX		2,915.62
				1	09/10	1/2023	EDUCATION EDUCA!	ON STA: TION NI				
				2	12/10	)/2023	7			JMMARY - Educa	ation	
	TOTAL MUN	IICIPAL TAX	2,085.14	3	03/10	)/2024	i		AL TAX			5,000.76
ı	MUNICIPAL STA	TE PAYMENT		4	05/10	/2024	TOTAL S'	TATE P	AYMEN	ľ		
	MUNICIPAL N	ET TAX DUE			03/10	,,2024	TOTAL	NET T	AX DUE	E		

#### DETACH THE STUBS BELOW AND RETURN WITH YOUR PAYMENT

#### TOWN OF READSBORO **TAX YEAR** 023-2024

$\overline{}$		$\overline{}$					
1ST	PAYMENT	DUE					
09/1	10/2023						
OWNER NAME							
TOWER RO	BIN A						
:	PARCEL II	)					
ALPS020.	228						
AMOUNT							
DUE							
THUOMA		0.00					
PAID		0.00					
Bal							
Due		,					

#### TOWN OF READSBORO **TAX YEAR** 023-2024

2NE	PAYMENT	DUE
12/	10/2023	
	OWNER NAMI	E
TOWER I	ROBIN A	
	PARCEL ID	ı
ALPS020	0.228	
AMOUNT		
DUE		
TRUOMA		0.00
PAID		
Bal		
Due		


#### TOWN OF READSBORO **TAX YEAR**023-2024

(3RI	PAYMENT DUE
03,	/10/2024
	OWNER NAME
TOWER R	OBIN A
	PARCEL ID
ALPS02	0.228
AMOUNT	
DUE	
AMOUNT	0.00
PAID	0.00
Bal	
Due	

4TH	PAYMENT DUE
05,	/10/2024
C	WNER NAME
TOWER RO	BIN A
	PARCEL ID
ALPS020.	.228
TRUOMA	
DUE	
AMOUNT	0.00
PAID	0.00
Bal	
Due	<i></i>









## TOWN OF READSBORO

PO BOX 187

READSBORO VT 05350 clerk@readsborovt.org (802) 423-5405

Turn over to the new owner if you have sold this property.

PARCEL ID

TAXES UNPAID AFTER THE DUE DATE ARE DELINQUENT. MAXIMUM INTEREST AS ALLOWED BY LAW WILL BE CHARGED IN ADDITION TO A COLLECTORS FEE OF 8%. YOUR COOPERATION IS GREATLY APPRECIATED.

HOUSESITE MUNICIPAL TAX

BILL DATE TAX YEAR ALPS080.074 07/18/2023 2023-2024

Description: LAND & DWELLING

TAX BILL

Location: 279 HEARTWELLVILLE VIEW DR

TRIVIER CHARLES & LINDA SCHIPANI-TRIVIER NOAH 279 HEARTWELLVILLE VIEW READSBORO VT 05350

HOUSESITE TAX INFORMATION SPAN # 513-161-10358 SCL CODE: 161 1.00 TOTAL PARCEL ACRES HOUSESITE VALUE 191,900 HOUSESITE EDUCATION TAX 2,540.18

1,975.02 HOUSESITE TOTAL TAX 4,515.20

FOR INCOME TAX PURPOSES

ASSESSED VALUE				HOMESTE	AD	
REAL		191,900		191,900		
TOTAL TAXABLE	VALUE	191,900		191,900		
GRAND LIST	VALUES	1,919.00		1,919.00		
TAX RATE NAME	MUNICIPAL TAX	XES k GRAND LIST =	TAXES	TAX RATE NAME	EDUCATION TAXES  TAX RATE * GRAND LIST =	TAXES
Municipal Local Agreement	1.0189	x1,919.00= x1,919.00=		HOMESTEAD EDUCATION See reven		,540.18
				Payments	TOTAL EDUCATION TAX 2,	540.18
				1 09/10/2023	EDUCATION STATE PAYMENT EDUCATION NET TAX DUE	
				2 12/10/2023	TAX SUMMARY Municipal + Education	
М	TOTAL MUNICUNICIPAL STATE	E PAYMENT	1,975.02	3 03/10/2024 4 05/10/2024		15.20

TOWN OF READSBORO TAX YEAR 023-2024

1ST PAYMENT DUE 09/10/2023 OWNER NAME TRIVIER CHARLES & LINDA

PARCEL ID

ALPS080.074

Due

TUUOMA DUE TRUOMA 0.00 PAID Bal

TOWN OF READSBORO

**TAX YEAR** 023-2024

2ND PAYMENT DUE 12/10/2023 OWNER NAME TRIVIER CHARLES & LINDA PARCEL ID ALPS080.074 AMOUNT DUE THUUMA 0.00 PAID Bal Due

TOWN OF READSBORO **TAX YEAR**023-2024

3RD PAYMENT DUE 03/10/2024 OWNER NAME TRIVIER CHARLES & LINDA PARCEL ID ALPS080.074 AMOUNT DUE AMOUNT 0.00 PAID Bal Due

4TH	PAYMENT DUE
05	/10/2024
	WNER NAME
TRIVIER	CHARLES & LINDA
	PARCEL ID
ALPS080	.074
AMOUNT	
DUE	
AMOUNT	0.00
PAID	0.00
Bal	
Due	









## TOWN OF READSBORO

#### PO BOX 187

#### READSBORO VT 05350 clerk@readsborovt.org (802) 423-5405

Turn over to the new owner if you have sold this property.

PARCEL ID BILL DATE TAX YEAR T07X625. 07/18/2023 2023-2024

TAXES UNPAID AFTER THE DUE DATE ARE DELINQUENT. MAXIMUM INTEREST AS ALLOWED BY LAW WILL BE CHARGED IN ADDITION TO A COLLECTORS FEE OF 8%. YOUR COOPERATION IS GREATLY APPRECIATED.

Description: LAND & DWELLING Location: 1033 GOLD MINE RD

TAX BILL

TRUSKOWSKI JOHN J. JR. TRUSKOWSKI CHERYL N. 1033 GOLDMINE ROAD READSBORO VT 05350

HOUSESITE TAX INFORMATION SPAN # 513-161-10473 SCL CODE: 161 TOTAL PARCEL ACRES 23.00 HOUSESITE VALUE 265,200 HOUSESITE EDUCATION TAX 3,510.45 HOUSESITE MUNICIPAL TAX 2,729.44 HOUSESITE TOTAL TAX 6,239.89

FOR INCOME TAX PURPOSES

	ASSESSED VAI	UE		HOMESTEA	D			
REAL		295,100		295,100				
TOTAL TAXABLE	VALUE	295,100		295,100				
GRAND LIST	VALUES	2,951.00		2,951.00				
TAX RATE NAME	MUNICIPAL TA TAX RATE	XES x GRAND LIST =	TAXES	TAX RATE NAME	EDU TAX 1	CATION RATE 2	TAXES GRAND LIST =	TAXES
Municipal Local Agreement	1.0189 0.0103	x2,951.00= x2,951.00=	3,006.76 30.40	HOMESTEAD EDUCATION	DN 1	.3237	x2,951.00=	3,906.24
					se side for e alculation in			
				Payments	TOTAL	EDUCA	TION TAX	3,906.24
				1 09/10/2023	EDUCATION EDUCATION		PAYMENT TAX DUE	
				2 12/10/2023	Mu		X SUMMARY al + Educati	on
	<b>MOM17</b> 147777		3,037.16	3 03/10/2024		TOTAL		6,943.40
MU	TOTAL MUNI UNICIPAL STAT		3,037.10	4 05/10/2024	TOTAL STA	TE PAY	MENT	
	MUNICIPAL NE			- 03/10/2024	TOTAL N	ET TAX	DUE	
	DET	ACH THE STIES	RELOW AND	RETURN WITH YO	IIR PAYMENT			

#### TOWN OF READSBORO TAX YEAR 023-2024

1ST	PAYMENT DUE					
09/10/2023						
(	OWNER NAME					
TRUSKOWS	KI JOHN J. JR.					
:	PARCEL ID					
T07X625.						
AMOUNT						
DUE						
TUOMA	0.00					
PAID	0.00					
Bal						
Due						

## TOWN OF READSBORO

**TAX YEAR** 023-2024 2ND PAYMENT DIE

ZNL	PAYMENT DUE						
12/10/2023							
	OWNER NAME						
TRUSKOV	WSKI JOHN J. JR.						
	PARCEL ID						
T07X625	5.						
AMOUNT							
DUE							
TRUOMA	0.00						
PAID	0.00						
Bal							
Due	)						

#### TOWN OF READSBORO **TAX YEAR**023-2024

3RI	PAYMENT DUE
03.	/10/2024
	OWNER NAME
TRUSKOW	SKI JOHN J. JR.
	PARCEL ID
T07X62	5.
AMOUNT	
DUE	
TUNOMA	0.00
PAID	0.00
Bal	
Due	

4TH	PAYMENT DUE
05.	/10/2024
C	WNER NAME
TRUSKOWS	KI JOHN J. JR.
	PARCEL ID
T07X625.	•
AMOUNT	
DUE	
AMOUNT	0.00
PAID	0.00
Bal	
Due	









## TOWN OF READSBORO

### PO BOX 187

### READSBORO VT 05350 clerk@readsborovt.org (802) 423-5405

Turn over to the new owner if you have sold this property.

 PARCEL ID
 BILL DATE
 TAX YEAR

 ALPS020.085
 07/18/2023
 2023-2024

TAXES UNPAID AFTER THE DUE DATE ARE DELINQUENT. MAXIMUM INTEREST AS ALLOWED BY LAW WILL BE CHARGED IN ADDITION TO A COLLECTORS FEE OF 8%. YOUR COOPERATION IS GREATLY APPRECIATED.

Description: LAND

Location: ALPENDORF AVE

TAX BILL

TUNUCCI TORRES TARA
TORRES CARLOS
11 MEMORY LANE
WATERFORD CT 06385

 SPAN # 513-161-10680
 SCL CODE: 161

 TOTAL PARCEL ACRES
 2.00

FOR INCOME TAX PURPOSES

ASSESSED VA	LUE	NONHOMESTEAD
REAL	12,600	12,600
TOTAL TAXABLE VALUE	12,600	12,600
GRAND LIST VALUES	126.00	126.00
MUNICIPAL T	AXES	EDUCATION TAXES

MUNICIPAL TAXES					EDUCATION TAXES				$\overline{}$					
TAX RATE NAME	TAX RATE	x GRAND	LIST =	TAXES	TAX	RATE	NAME		TAX RA	TE 2	k GRA	ND LIST	=	TAXES
Municipal Local Agreement	1.0189 0.0103		26.00= 26.00=	128.37 1.30	NONH	OMESTE	AD EDU	CATION	1.4	391		x126.00=	=	181.33
								erse side calculati						
						Payme	nts	— т	OTAL E	DUCA	TION	TAX		181.33
					1	09/	10/202	3 EDUCA	TION S	TATE	PAY	MENT		
								EDU	CATION	NET	TAX	DUE		
					2	12/	10/202	3		ΠΆ	X SU	MMARY		
									Muni	cip	al +	Educa	tion	
				100 67	3	03/	10/202	4	Т	OTAL	TAX			311.00
3.07	TOTAL MUN			129.67	_			TOTAL	STATE	PAY	MENT			
	JNICIPAL STA				4	05/	10/202	4	AL NET					
	MUNICIPAL NE	T TAX D	OE.					101	AL NEI	THY	DOE			

#### DETACH THE STUBS BELOW AND RETURN WITH YOUR PAYMENT

## TOWN OF READSBORO TAX YEAR 023-2024

$\overline{}$			$\overline{}$		
1ST	PAYM	ENT D	UE		
09/1	10/202	23			
(	OWNER	NAME			
TUNUCCI	TORRES	TARA			
	PARCE	L ID			
ALPS020.085					
AMOUNT					
DUE					
TUNOMA			0.00		
PAID			0.00		
Bal					
Due					

## TOWN OF READSBORO TAX YEAR 023-2024

	7 1EM 023-2024						
2NE	PAYMENT DUE						
12/	12/10/2023						
	OWNER NAME						
TUNUCC	I TORRES TARA						
	PARCEL ID						
ALPS020.085							
AMOUNT							
DUE							
TUNOMA	0.00						
PAID	0.00						
Bal							
Due	<i></i>						

## TOWN OF READSBORO TAX YEAR023-2024

3RI	PAYMENT DUE					
03,	03/10/2024					
	OWNER NAME					
TUNUCCI	TORRES TARA					
	PARCEL ID					
ALPS02	0.085					
AMOUNT						
DUE						
AMOUNT	0.00					
PAID	0.00					
Bal						
Due						

<b>4</b> TH	PAYMENT	DUE				
05/10/2024						
C	WNER NAM	2				
TUNUCCI	TORRES TARA	L				
	PARCEL II	)				
ALPS020.	.085					
AMOUNT						
DUE						
TUUOMA		0.00				
PAID		0.00				
Bal						
Due						









## TOWN OF READSBORO

## PO BOX 187

#### READSBORO VT 05350 clerk@readsborovt.org (802) 423-5405

Turn over to the new owner if you have sold this property.

PARCEL ID BILL DATE TAX YEAR T14X350. 07/18/2023 2023-2024

TAXES UNPAID AFTER THE DUE DATE ARE DELINQUENT. MAXIMUM INTEREST AS ALLOWED BY LAW WILL BE CHARGED IN ADDITION TO A COLLECTORS FEE OF 8%. YOUR COOPERATION IS GREATLY APPRECIATED.

Description: LAND & MHO Location: 1408 WEST HILL DR

TAX BILL

TUREK PAUL 11 HIDDEN ACRES DR MADISON ME 04950

TOTAL MUNICIPAL TAX

MUNICIPAL STATE PAYMENT

MUNICIPAL NET TAX DUE

SCL CODE: 161 SPAN # 513-161-10781 TOTAL PARCEL ACRES 4.00

FOR INCOME TAX PURPOSES

TOTAL EDUCATION TAX

TOTAL TAX

TAX SUMMARY Municipal + Education

EDUCATION STATE PAYMENT

TOTAL STATE PAYMENT

TOTAL NET TAX DUE

EDUCATION NET TAX DUE

(	ASSESSED VA	LUE				NONHOMESTEAD	Ì
REAL		40,500				40,500	
TOTAL TAXABLE	VALUE	40,500				40,500	
GRAND LIST V	/ALUES	405.00				405.00	
	MUNICIPAL T	AXES			EDUCATIO	N TAXES	$\overline{}$
TAX RATE NAME	TAX RATE	x GRAND LIST =	TAXES	TAX RATE NAME	TAX RATE	x GRAND LIST =	TAXES
Municipal Local Agreement	1.0189 0.0103	x405.00= x405.00=	412.63 4.17	NONHOMESTEAD EDUCATION	1.4391	x405.00=	582.84
				See reverse side tax rate calculat			

Payments

09/10/2023

12/10/2023

03/10/2024

05/10/2024

#### DETACH THE STUBS BELOW AND RETURN WITH YOUR PAYMENT

416.80

#### TOWN OF READSBORO TAX YEAR 023-2024

1ST PAYMENT DUE 09/10/2023 OWNER NAME TUREK PAUL PARCEL ID T14X350. TUUOMA DUE TUUOMA 0.00 PAID Bal Due

#### TOWN OF READSBORO TAX YEAR 023-2024

2ND PAYMENT DUE 12/10/2023 OWNER NAME TUREK PAUL PARCEL ID T14X350. AMOUNT DUE THUUMA 0.00 PAID Bal Due

#### TOWN OF READSBORO TAX YEAR023-2024

3RD PAYMENT DUE 03/10/2024 OWNER NAME TUREK PAUL PARCEL ID T14X350. AMOUNT DUE AMOUNT 0.00 PAID Bal Due

#### TOWN OF READSBORO **TAX YEAR** 2023-2024

582.84

999.64

<b>4</b> TH	PAYME	NT DUE '				
05	/10/202	2.4				
0	OWNER NAME					
TUREK PA	UL					
	PARCEL	ID				
T14X350						
AMOUNT						
DUE						
AMOUNT		0.00				
PAID		0.00				
Bal						
Due						











## TOWN OF READSBORO

### PO BOX 187

### READSBORO VT 05350 clerk@readsborovt.org (802) 423-5405

Turn over to the new owner if you have sold this property.

PARCEL ID	BILL DATE	TAX YEAR
ALPS010.004	07/18/2023	2023-2024
	07/10/2023	2025 2029

TAXES UNPAID AFTER THE DUE DATE ARE DELINQUENT. MAXIMUM INTEREST AS ALLOWED BY LAW WILL BE CHARGED IN ADDITION TO A COLLECTORS FEE OF 8%. YOUR COOPERATION IS GREATLY APPRECIATED.

Description: LAND

Location: LEBENSDORF LANE

TAX BILL

TYLER AARON 24 LAFAYETTE RD MARLBOROUGH CT 06447 SPAN # 513-161-10793 SCL CODE: 161 TOTAL PARCEL ACRES 1.00

FOR INCOME TAX PURPOSES

ASSESSED VA	ALUE	NONHOMESTEAD
REAL	12,000	12,000
TOTAL TAXABLE VALUE	12,000	12,000
GRAND LIST VALUES	120.00	120.00

	MUNICIPAL T	AXES				,	•		EDUC	ATION	TAXE	S	
TAX RATE NAME	TAX RATE	x GRAND	LIST =	TAXES	TAX	RATE	NAME		TAX RA	ATE	x GRA	ND LIST =	TAXES
Municipal Local Agreement	1.0189 0.0103		20.00= 20.00=	122.23 1.24		OMESTE	AD EDU	CATION	1.	4391		x120.00=	172.69
								erse side calculat					
						Payme	nts	T	OTAL 1	EDUC	ATION	TAX	172.69
					1		10/202	EDUC#	ATION :	STAT	E PAY	MENT	
								EDU	CATIO	N NE	TAX	DUE	
					2	12/	10/202	3		11/4	X SU	MMARY	
									Mun	icip	al +	Education	
	MOM3 T 147317	CIDAL E	13.7	123.47	3	03/	10/202	4	7	COTA	TAX		296.16
v	TOTAL MUNI UNICIPAL STA			123.47				TOTAL	STAT	E PA	YMENT	ı	
P	MUNICIPAL NE				4	05/	10/202		'AL NE'	T TA	X DUE		

#### DETACH THE STUBS BELOW AND RETURN WITH YOUR PAYMENT

#### TOWN OF READSBORO **TAX YEAR** 023-2024

1ST PAYMENT DUE 09/10/2023 OWNER NAME TYLER AARON PARCEL ID ALPS010.004 AMOUNT DUE THUUMA 0.00 PAID Bal Due

## TOWN OF READSBORO

**TAX YEAR** 023-2024

2NE	PAYMENT DUE			
12/10/2023				
	OWNER NAME			
TYLER AARON				
PARCEL ID				
ALPS010.004				
AMOUNT				
DUE				
TRUOMA	0.00			
PAID				
Bal				
Due				

#### TOWN OF READSBORO **TAX YEAR**023-2024

3RI	PAYMENT	DUE	_
03.	/10/2024		
	OWNER NAI	ME	
TYLER A	ARON		
	PARCEL I	D	
ALPS01	0.004		
AMOUNT			
DUE			
AMOUNT		0.00	
PAID		0.00	
Bal			
Due		_	J

## TOWN OF READSBORO

**TAX YEAR** 2023-2024

<b>4</b> TH	PAYMENT	DUE			
05/10/2024					
C	OWNER NAME				
TYLER AA	RON				
	PARCEL II	)			
ALPS010.	.004				
AMOUNT					
DUE					
TRUOMA		0.00			
PAID		0.00			
Bal		•			
Due					









## TOWN OF READSBORO

### PO BOX 187

### READSBORO VT 05350 clerk@readsborovt.org (802) 423-5405

Turn over to the new owner if you have sold this property.

 PARCEL ID
 BILL DATE
 TAX YEAR

 ALPS010.021
 07/18/2023
 2023-2024

TAXES UNPAID AFTER THE DUE DATE ARE DELINQUENT. MAXIMUM INTEREST AS ALLOWED BY LAW WILL BE CHARGED IN ADDITION TO A COLLECTORS FEE OF 8%. YOUR COOPERATION IS GREATLY APPRECIATED.

Description: LAND

Location: ALPENDORF AVE

TAX BILL

TYLER AARON
24 LAFAYETTE RD
MARLBOROUGH CT 06447

 SPAN # 513-161-10745
 SCL CODE: 161

 TOTAL PARCEL ACRES
 1.10

FOR INCOME TAX PURPOSES

	ASSESSED VA	LUE				NONHOMESTEAD	`
REAL		8,500				8,500	
MOMAT MAYADIR	173 T 170	0.500				0.500	
TOTAL TAXABLE	VALUE	8,500				8,500	
GRAND LIST V	VALUES	85.00				85.00	
	MUNICIPAL T	AXES			EDUCATIO	N TAXES	$\overline{}$
TAX RATE NAME	TAX RATE	x GRAND LIST =	TAXES	TAX RATE NAME	TAX RATE	x GRAND LIST =	TAXES
Municipal	1.0189	x85.00=	86.60				
Local Agreement	0.0103	x85.00=	0.88	NONHOMESTEAD EDUCATION	1.4391	x85.00=	122.32

1.0189 0.0103	x85.00 = x85.00 =			ATION 1.4391	x85.00=	122.32
			Payments	TOTAL EDUC	CATION TAX	122.32
			1 09/10/2023	EDUCATION STAT	TE PAYMENT	
				EDUCATION NE	T TAX DUE	
			2 12/10/2023	T.	AX SUMMARY	
				Munici	pal + Education	
		0.7.40	3 03/10/2024	TOTA	L TAX	209.80
		87.48		TOTAL CTATE DA	VMENT	
UNICIPAL STAT	TE PAYMENT		4 05/10/2024	TOTAL STATE PA	IMENI	
MUNICIPAL NE	T TAX DUE			TOTAL NET TA	X DUE	
	0.0103  TOTAL MUNI UNICIPAL STAT		TOTAL MUNICIPAL TAX 87.48 UNICIPAL STATE PAYMENT	0.0103 x85.00= 0.88 NONHOMESTEAD EDUC  See reverence tax rate of the payments of the payments of the payments of the payment o	O.0103 x85.00= 0.88 NONHOMESTEAD EDUCATION 1.4391  See reverse side for educati tax rate calculation informat  Payments 1 09/10/2023 EDUCATION NE 2 12/10/2023 EDUCATION NE 2 12/10/2023 TOTAL MUNICIPAL TAX 87.48 UNICIPAL STATE PAYMENT 87.48	O.0103 x85.00= O.88 NONHOMESTEAD EDUCATION 1.4391 x85.00=  See reverse side for education tax rate calculation information.    Payments

#### DETACH THE STUBS BELOW AND RETURN WITH YOUR PAYMENT

## TOWN OF READSBORO TAX YEAR 023-2024

_		_	
1ST	PAYMENT	DUE	
09/10/2023			
OWNER NAME			
TYLER AARON			
PARCEL ID			
ALPS010.021			
AMOUNT			
DUE			
TUNOMA		0.00	
PAID		0.00	
Bal			
Due			

## TOWN OF READSBORO TAX YEAR 023-2024

2NE	PAYMENT DUE			
12/10/2023				
	OWNER NAME			
TYLER A	TYLER AARON			
	PARCEL ID			
ALPS010	ALPS010.021			
AMOUNT				
DUE				
AMOUNT	0.00			
PAID	0.00			
Bal				
Due				

## TOWN OF READSBORO TAX YEAR023-2024

( 3RI	PAYMENT DUE					
03.	03/10/2024					
	OWNER NAME					
TYLER A	ARON					
	PARCEL ID					
ALPS01	0.021					
AMOUNT						
DUE						
AMOUNT	0.00					
PAID	0.00					
Bal						
Due						

<b>4</b> TH	PAYMENT	DUE				
05/10/2024						
O	WNER NAM	2				
TYLER AA	RON					
	PARCEL II	)				
ALPS010.	.021					
TRUOMA						
DUE						
AMOUNT		0.00				
PAID		0.00				
Bal						
Due						









12300018

## TOWN OF READSBORO

#### PO BOX 187

#### READSBORO VT 05350 clerk@readsborovt.org (802) 423-5405

Turn over to the new owner if you have sold this property.

PARCEL ID BILL DATE TAX YEAR ALPS010.066 07/18/2023 2023-2024

TAXES UNPAID AFTER THE DUE DATE ARE DELINQUENT. MAXIMUM INTEREST AS ALLOWED BY LAW WILL BE CHARGED IN ADDITION TO A COLLECTORS FEE OF 8%. YOUR COOPERATION IS GREATLY APPRECIATED.

Description: LAND

Location: ALPENDORF AVE

TAX BILL

TYLER AARON 24 LAFAYETTE RD MARLBOROUGH CT 06447 SPAN # 513-161-10288 SCL CODE: 161 TOTAL PARCEL ACRES 1.00

FOR INCOME TAX PURPOSES

		2011 211001111 11111 1 0112 0020
ASSESSED VA	LUE	NONHOMESTEAD
REAL	10,800	10,800
TOTAL TAXABLE VALUE	10,800	10,800
GRAND LIST VALUES	108.00	108.00
MUNICIDAL TO	A VTC	EDUCATION TAVES

MUNICIPAL TAXES								I	DUCATIO	N TAXE	ES	
TAX RATE NAME	TAX RATE	x GRAND	LIST =	TAXES	TAX	RATE	NAME	TA	X RATE	x GRA	AND LIST =	TAXES
Municipal Local Agreement	1.0189 0.0103		08.00= 08.00=	110.03 1.11		OMESTE	AD EDU	CATION	1.4391		x108.00=	155.42
								erse side fo calculation				
						Payme	nts	TOT	AL EDU	CATION	TAX	155.42
					1	09/	10/202		ON STA			
					2	12/	10/202				JMMARY	
					3	02/	10/202		Munici	pal -	Educat:	ion
	TOTAL MUNI	CIPAL T	AX	111.14	3	03/	10/202	4	TOT	AL TAX	3	266.56
MU	JNICIPAL STA	TE PAYME	NT		4	05/	10/202	TOTAL S	TATE P	AYMEN'	ľ	
	MUNICIPAL NE	TAX D	UE					TOTAL	NET T	AX DUI	E	

#### DETACH THE STUBS BELOW AND RETURN WITH YOUR PAYMENT

#### TOWN OF READSBORO **TAX YEAR** 023-2024

$\overline{}$						
1ST	PAYMENT DUE					
09/10/2023						
	OWNER NAME					
TYLER AA	RON					
	PARCEL ID					
ALPS010.	066					
AMOUNT						
DUE						
AMOUNT	0.00					
PAID	0.00					
Bal						
Due						

#### TOWN OF READSBORO **TAX YEAR** 023-2024

2NE	PAYMENT DUE						
12/	12/10/2023						
	OWNER NAME						
TYLER A	AARON						
	PARCEL ID						
ALPS010	ALPS010.066						
AMOUNT							
DUE							
AMOUNT	0.00						
PAID	0.00						
Bal							
Due	<i></i>						

#### TOWN OF READSBORO TAX YEAR023-2024

( 3RI	PAYMENT DUE				
03/10/2024					
	OWNER NAME				
TYLER A	ARON				
	PARCEL ID				
ALPS01	0.066				
AMOUNT					
DUE					
AMOUNT	0.00				
PAID	0.00				
Bal					
Due					

<b>4</b> TH	PAYM	ENT	DUE	,			
05	/10/2	024					
C	OWNER NAME						
TYLER AA	RON						
	PARCE	LI	D				
ALPS010	.066						
AMOUNT							
DUE							
AMOUNT			0.0	١٥			
PAID			0.0	0			
Bal							
Due							











## TOWN OF READSBORO

## PO BOX 187

### READSBORO VT 05350 clerk@readsborovt.org (802) 423-5405

Turn over to the new owner if you have sold this property.

PARCEL ID	BILL DATE	TAX YEAR
ALPS020.237	07/18/2023	2023-2024

TAXES UNPAID AFTER THE DUE DATE ARE DELINQUENT. MAXIMUM INTEREST AS ALLOWED BY LAW WILL BE CHARGED IN ADDITION TO A COLLECTORS FEE OF 8%. YOUR COOPERATION IS GREATLY APPRECIATED.

Description: LAND

Location: ALPENWALD LANE

TAX BILL

TYLER AARON 24 LAFAYETTE RD MARLCOROUGH CT 06447 SPAN # 513-161-10408 SCL CODE: 161 TOTAL PARCEL ACRES 1.10

FOR INCOME TAX PURPOSES

ASSESSED VA	LUE	NONHOMESTEAD
REAL	12,200	12,200
TOTAL TAXABLE VALUE	12,200	12,200
TOTAL TAXABLE VALUE		12,200
GRAND LIST VALUES	122.00	122.00

$\succeq$	MUNICIPAL T	AXES							EDUC	CATION	TAXES	5	
TAX RATE NAME	TAX RATE	x GRAND	LIST =	TAXES	TAX	RATE	NAME		TAX R			ND LIST =	TAXES
Municipal Local Agreement	1.0189 0.0103		22.00= 22.00=	124.29 1.26		OMESTE	AD EDU	JCATION	1	.4391		x122.00=	175.57
								erse side calculati					
						Payme	nts	т т	OTAL	EDUCA	TION	TAX	175.57
					1	09/	10/202			STATE ON NET			
					2	12/	10/202	3		TΆ	X SU	MMARY	_
					3	03/	10/202	4				Education	301.12
	TOTAL MUNI			125.55				TOTAL		TOTAL			301.12
M.	JNICIPAL STA: MUNICIPAL NE				4	05/	10/202	4		ET TAX			

#### DETACH THE STUBS BELOW AND RETURN WITH YOUR PAYMENT

#### TOWN OF READSBORO **TAX YEAR** 023-2024

		$\overline{}$
1ST	PAYMENT	DUE
09/2	10/2023	
(	OWNER NAM	Œ
TYLER AA	RON	
	PARCEL II	<u> </u>
ALPS020.	237	
	-	
AMOUNT		
DUE		
AMOUNT		0.00
PAID		0.00
Bal		
Due		

#### TOWN OF READSBORO TAX YEAR 023-2024

2NE	PAYMENT DUE				
12/10/2023					
	OWNER NAME				
TYLER A	AARON				
	PARCEL ID				
ALPS020	0.237				
AMOUNT					
DUE					
AMOUNT	0.00				
PAID	0.00				
Bal					
Due					

#### TOWN OF READSBORO **TAX YEAR**023-2024

10/2024	03/10/2024			
OWNER NAM	ſΕ			
RON				
PARCEL I	D			
.237				
	0.00			
	0.00			
	ron PARCEL I			

4TH	PAYMENT DUE			
05,	05/10/2024			
C	WNER NAME			
TYLER AA	RON			
	PARCEL ID			
ALPS020.	ALPS020.237			
TRUOMA				
DUE				
AMOUNT	0.00			
PAID	0.00			
Bal				
Due				











## TOWN OF READSBORO

#### PO BOX 187

### READSBORO VT 05350 clerk@readsborovt.org (802) 423-5405

Turn over to the new owner if you have sold this property.

BILL DATE | TAX YEAR PARCEL ID ALPS020.138 07/18/2023 2023-2024

TAXES UNPAID AFTER THE DUE DATE ARE DELINQUENT. MAXIMUM INTEREST AS ALLOWED BY LAW WILL BE CHARGED IN ADDITION TO A COLLECTORS FEE OF 8%. YOUR COOPERATION IS GREATLY APPRECIATED.

Description: LAND

Location: BERGRUCKEN LANE

TAX BILL

ULMAN ROBERT R.

DONOHUE-ULMAN CAROLYN P.

133 FILLOW ST. THE COTTAGE

NORWALK CT 06850

SPAN # 513-161-10690

SCL CODE: 161

TOTAL PARCEL ACRES

1.70

FOR INCOME TAX PURPOSES

ASSESSED VA	LUE	NONHOMESTEAD
REAL	13,400	13,400
TOTAL TAXABLE VALUE	13,400	13,400
GRAND LIST VALUES	134.00	134.00
MINITOTRAL MI	A VIDO	EDUCATION MAYES

MUNICIPAL TAXES						E	DUCATIO	N TAXE	S	$\overline{}$		
TAX RATE NAME	TAX RATE	x GRAND	LIST =	TAXES	TAX	RATE	NAME	TA	X RATE	x GRA	AND LIST =	TAXES
Municipal Local Agreement	1.0189 0.0103		34.00= 34.00=	136.50 1.38		OMESTE	AD EDU	JCATION	1.4391		x134.00=	192.84
								erse side for calculation				
						Payme	nts	TOTA	AL EDUC	CATION	TAX	192.84
					1	09/	10/202	3 EDUCATION	ON STAT	CE PAY	MENT	
								EDUCA!	TION NE	TAX	DUE	
					2	12/	10/202	:3	Ц	AX SU	JMMARY	
								N	<b>Munici</b>	pal +	- Education	
				137.88	3	03/	10/202	4	TOTA	L TAX		330.72
M	TOTAL MUNI INICIPAL STA			137.00	4			TOTAL S	TATE PA	AYMENT		
	MUNICIPAL SIA.				4	05/	10/202		NET TA	אוזת א	:	
_	MONICIPAL NE	II IAA D	05					TOTAL		DOL	•	

#### DETACH THE STUBS BELOW AND RETURN WITH YOUR PAYMENT

#### TOWN OF READSBORO TAX YEAR 023-2024

1ST PAYMENT DUE 09/10/2023 OWNER NAME ULMAN ROBERT R. PARCEL ID ALPS020.138 **AMOUNT** DUE THUUMA 68.05 PAID

## TOWN OF READSBORO

TAX YEAR 023-2024

		$\overline{}$			
2NE	PAYMENT	DUE `			
12/10/2023					
	OWNER NAM	Œ			
ULMAN	ROBERT R.				
	PARCEL I	D			
ALPS020	0.138				
AMOUNT					
DUE					
TRUOMA		0.00			
PAID		0.00			
Bal		•			
Due					

#### TOWN OF READSBORO **TAX YEAR**023-2024

3RD PAYMENT DUE 03/10/2024 OWNER NAME ULMAN ROBERT R. PARCEL ID ALPS020.138 AMOUNT DUE AMOUNT 0.00 PAID Bal

#### TOWN OF READSBORO **TAX YEAR** 2023-2024

4TH PAYMENT DUE 05/10/2024 OWNER NAME ULMAN ROBERT R. PARCEL ID ALPS020.138 AMOUNT DUE THUUMA 0.00 PAID Bal Due



Bal

Due





Due



## TOWN OF READSBORO

### PO BOX 187

### READSBORO VT 05350 clerk@readsborovt.org (802) 423-5405

Turn over to the new owner if you have sold this property.

PARCEL ID	BILL DATE	TAX YEAR
ALPS010.082	07/18/2023	2023-2024

TAXES UNPAID AFTER THE DUE DATE ARE DELINQUENT. MAXIMUM INTEREST AS ALLOWED BY LAW WILL BE CHARGED IN ADDITION TO A COLLECTORS FEE OF 8%. YOUR COOPERATION IS GREATLY APPRECIATED.

Description: LAND & DWELLING Location: 610 ALPENDORF AVE

TAX BILL

 SPAN # 513-161-10431
 SCL CODE: 161

 TOTAL PARCEL ACRES
 1.10

ULMAN ROBERT R. DONAHUE-ULMAN CAROLYN P. 133 FILLOW ST.

THE COTTAGE NORWALK CT 06850

FOR INCOME TAX PURPOSES

ASSESSED V	ALUE	NONHOMESTEAD
REAL	146,400	146,400
TOTAL TAXABLE VALUE	146,400	146,400
GRAND LIST VALUES	1,464.00	1,464.00

GRAND LIST	VALUES	1,404.00				1,404.00	
	MUNICIPAL T	PAXES			EDUCATION TA	XES	
TAX RATE NAME	TAX RATE	x GRAND LIST =	TAXES	TAX RATE NAME	TAX RATE x G	RAND LIST =	TAXES
Municipal Local Agreement	1.0189 0.0103	•	1,491.64 15.08	NONHOMESTEAD EDUCA	TION 1.4391	x1,464.00=	2,106.84
					se side for education alculation information.		
				Payments	TOTAL EDUCATI	ON TAX	2,106.84
				1 09/10/2023	EDUCATION STATE P EDUCATION NET T		
				2 12/10/2023		SUMMARY + Educatio	n
	TOTAL MUN	IICIPAL TAX	1,506.72	3 03/10/2024	TOTAL T		3,613.56
1	MUNICIPAL STA	TE PAYMENT		4 05/10/2024	TOTAL STATE PAYME	NT	
	MUNICIPAL N	ET TAX DUE		03/10/2024	TOTAL NET TAX D	UE	

#### DETACH THE STUBS BELOW AND RETURN WITH YOUR PAYMENT

## TOWN OF READSBORO TAX YEAR 023-2024

1ST	PAYMENT DUE				
09/10/2023					
OWNER NAME					
ULMAN RO	BERT R.				
PARCEL ID					
ALPS010.082					
AMOUNT					
DUE					
TRUOMA	18.41				
PAID	10.41				
Bal					
Due					

## TOWN OF READSBORO TAX YEAR 023-2024

		$\overline{}$
2NI	PAYMENT	DUE
12/	10/2023	
	OWNER NAM	ſΕ
ULMAN E	ROBERT R.	
	PARCEL I	D
ALPS010	0.082	
AMOUNT		
DUE		
TUUOMA		0.00
PAID		0.00
Bal		
Due		

## TOWN OF READSBORO TAX YEAR023-2024

3RI	PAYMENT DUE				
03,	03/10/2024				
	OWNER NAME				
ULMAN R	OBERT R.				
	PARCEL ID				
ALPS01	0.082				
AMOUNT					
DUE					
AMOUNT	0.00				
PAID	0.00				
Bal					
Due					

<b>4</b> TH	PAYMENT	DUE						
05	/10/2024							
C	OWNER NAME							
ULMAN RO	BERT R.							
	PARCEL II	)						
ALPS010	.082							
AMOUNT								
DUE								
THUOMA		0.00						
PAID		0.00						
Bal								
Due								









## TOWN OF READSBORO

### PO BOX 187

### READSBORO VT 05350 clerk@readsborovt.org (802) 423-5405

Turn over to the new owner if you have sold this property.

 PARCEL ID
 BILL DATE
 TAX YEAR

 ALPS050.255
 07/18/2023
 2023-2024

TAXES UNPAID AFTER THE DUE DATE ARE DELINQUENT. MAXIMUM INTEREST AS ALLOWED BY LAW WILL BE CHARGED IN ADDITION TO A COLLECTORS FEE OF 8%. YOUR COOPERATION IS GREATLY APPRECIATED.

Description: LAND & CAMP Location: VALLEY VIEW DR

TAX BILL

ULRICH BENTLEY LLC C/O KARL ULRICH P.O.BOX 981192 PARK CITY UT 84098 
 SPAN # 513-161-10166
 SCL CODE: 161

 TOTAL PARCEL ACRES
 1.00

FOR INCOME TAX PURPOSES

ASSESSED VA	LUE	NONHOMESTEAD
REAL	27,500	27,500
TOTAL TAXABLE VALUE	27,500	27,500
GRAND LIST VALUES	275.00	275.00
MUNICIPAL T	AXES	EDUCATION TAXES

Municipal 1.0189 x275.00= 280.18 Local Agreement 0.0103 x275.00= 2.83 NONHOMESTEAD EDUCATION 1.4391 x275.00= 3  See reverse side for education tax rate calculation information.			AT MAVE	NICAMITON	TO 1			$\overline{}$			AVEC	TDAT M	MINITOT		$\succ$
Municipal 1.0189 x275.00= 280.18 Local Agreement 0.0103 x275.00= 2.83 NONHOMESTEAD EDUCATION 1.4391 x275.00= 3  See reverse side for education tax rate calculation information.								1							, 
Local Agreement 0.0103 x275.00= 2.83 NONHOMESTEAD EDUCATION 1.4391 x275.00= 3  See reverse side for education tax rate calculation information.	AXES	D LIST = T	x GRAI	RATE	TAX	NAME	RATE	TAX	TAXES	LIST =	x GRAND	RATE	TAX	X RATE NAME	TAX 1
See reverse side for education tax rate calculation information.								3	280.18	75.00=	x2	1.0189	1	nicipal	Munic
tax rate calculation information.	95.75	x275.00= 3		1.4391	CATION	AD EDU	OMESTE	NON	2.83	75.00=	x2	0.0103	0	cal Agreement	Local
Payments TOTAL EDUCATION TAX 3:															
	5.75	<b>TAX</b> 3:	CATION	L EDUC	TOTA	ents	Payme								
1 09/10/2023 EDUCATION STATE PAYMENT		ENT	re payi	N STAT	EDUCATIO			1							
EDUCATION NET TAX DUE		DUE	TAX	ION NE		10/202	037	_							
2 12/10/2023 TAX SUMMARY		MARY	AX SU	11/2	3	10/202	12/	2							
Municipal + Education					М										
3 03/10/2024 TOTAL TAX 67	8.76	67	L TAX	TOTA	4	10/202	03/	- 3							
TOTAL MUNICIPAL TAX 283.01 TOTAL STATE PAYMENT			A SZAJEJATIII	יאם שמאו	MOMAT CM				283.01	AX	CIPAL T	L MUNI	TOTAL		
MUNICIPAL STATE PAYMENT  4 05/10/2024 TOTAL STATE PAYMENT			TIMENT	AIL PA	4 IOIAL ST	10/202	05/	4		NT	re payme	L STAT	MUNICIPAL		
MUNICIPAL NET TAX DUE TOTAL NET TAX DUE			X DUE	NET TA	TOTAL					UE	TAX D	PAL NE	MUNICIP		

#### DETACH THE STUBS BELOW AND RETURN WITH YOUR PAYMENT

## TOWN OF READSBORO TAX YEAR 023-2024

O9/10/2023

OWNER NAME

ULRICH BENTLEY LLC

PARCEL ID

ALPS050.255

AMOUNT
DUE
AMOUNT
PAID

Bal
Due

## TOWN OF READSBORO

TAX YEAR 023-2024

2ND PAYMENT DUE

12/10/2023

OWNER NAME

ULRICH BENTLEY LLC

PARCEL ID

ALPS050.255

AMOUNT
DUE

AMOUNT
PAID

Bal
Due

## TOWN OF READSBORO

TAX YEAR023-2024

3RI	PAYMENT DUE
03.	/10/2024
	OWNER NAME
ULRICH	BENTLEY LLC
	PARCEL ID
ALPS05	0.255
AMOUNT	
DUE	
AMOUNT	0.00
PAID	0.00
Bal	
Due	

<b>/</b> / 1712	I PAYMENT DU	· F					
411	FAIMENI DO						
05/10/2024							
(	OWNER NAME						
ULRICH	BENTLEY LLC						
	PARCEL ID						
ALPS050	.255						
AMOUNT							
DUE							
AMOUNT	0	.00					
PAID		• 00					
Bal							









## TOWN OF READSBORO

## PO BOX 187

### READSBORO VT 05350 clerk@readsborovt.org (802) 423-5405

Turn over to the new owner if you have sold this property.

PARCEL ID	BILL DATE	TAX YEAR
ALPS050.246	07/18/2023	2023-2024

TAXES UNPAID AFTER THE DUE DATE ARE DELINQUENT. MAXIMUM INTEREST AS ALLOWED BY LAW WILL BE CHARGED IN ADDITION TO A COLLECTORS FEE OF 8%. YOUR COOPERATION IS GREATLY APPRECIATED.

Description: LAND

Location: VALLEY VIEW DR

TAX BILL

ULRICH GAEL 34 DERWEN ROAD BALA CYNWYD PA 19004

SCL CODE: 161 SPAN # 513-161-10255 TOTAL PARCEL ACRES 8.49

FOR INCOME TAX PURPOSES

	1011 111001111 11111 1 0111 0020
	NONHOMESTEAD
20,500	20,500
20 500	00.500
20,500	20,500
205.00	205.00
	20,500 20,500 205.00

( GRAND LIST VAL	OES	203.00			203.00	
M	UNICIPAL TAX	XES			EDUCATION TAXES	
TAX RATE NAME	TAX RATE x	x GRAND LIST =	TAXES	TAX RATE NAME	TAX RATE x GRAND LIST =	TAXES
Municipal	1.0189	x205.00=	208.87			
Local Agreement	0.0103	x205.00=	2.11	NONHOMESTEAD EDUCAT	TION 1.4391 x205.00=	295.02
					se side for education alculation information.	
				Payments	TOTAL EDUCATION TAX	295.02
				1 09/10/2023	EDUCATION STATE PAYMENT	
					EDUCATION NET TAX DUE	
				2 12/10/2023	TAX SUMMARY	
					Municipal + Education	
			210 00	3 03/10/2024	TOTAL TAX	506.00
	TOTAL MUNIC		210.98		TOTAL STATE PAYMENT	
	CIPAL STATE			4 05/10/2024		
MUN	NICIPAL NET	TAX DUE			TOTAL NET TAX DUE	

#### DETACH THE STUBS BELOW AND RETURN WITH YOUR PAYMENT

#### TOWN OF READSBORO **TAX YEAR** 023-2024

1ST	PAYMENT	DUE			
09/	10/2023				
(	OWNER NAM	ΙE			
ULRICH G	AEL				
	PARCEL II	)			
ALPS050.246					
AMOUNT					
DUE					
TUNOMA		0.00			
PAID					
Bal					
Due					

#### TOWN OF READSBORO **TAX YEAR** 023-2024

2NE	PAYMENT DUE							
12/10/2023								
	OWNER NAME							
ULRICH	GAEL							
PARCEL ID								
ALPS050	0.246							
AMOUNT								
DUE								
AMOUNT	0.00							
PAID	0.00							
Bal								
Due								

#### TOWN OF READSBORO **TAX YEAR**023-2024

3RI	PAYMENT DUE
03.	/10/2024
	OWNER NAME
ULRICH	GAEL
	PARCEL ID
ALPS05	0.246
AMOUNT	
DUE	
AMOUNT	0.00
PAID	0.00
Bal	
Due	
	·

<b>4</b> TH	PAYMENT	DUE					
05/10/2024							
C	WNER NAM	E					
ULRICH G	AEL						
PARCEL ID							
ALPS050.	.246						
AMOUNT							
DUE							
TUUOMA		0.00					
PAID		0.00					
Bal							
Due							









## TOWN OF READSBORO

## PO BOX 187

#### READSBORO VT 05350 clerk@readsborovt.org (802) 423-5405

Turn over to the new owner if you have sold this property.

 PARCEL ID
 BILL DATE
 TAX YEAR

 ALPS050.254
 07/18/2023
 2023-2024

TAXES UNPAID AFTER THE DUE DATE ARE DELINQUENT. MAXIMUM INTEREST AS ALLOWED BY LAW WILL BE CHARGED IN ADDITION TO A COLLECTORS FEE OF 8%. YOUR COOPERATION IS GREATLY APPRECIATED.

Description: LAND

Location: VALLEY VIEW DR

TAX BILL

ULRICH GAEL 34 DERWEN ROAD

BALA CYNWYD PA 19004

 SPAN # 513-161-10138
 SCL CODE: 161

 TOTAL PARCEL ACRES
 1.00

FOR INCOME TAX PURPOSES

ASSESSED VA	LUE	NONHOMESTEAD
REAL	12,000	12,000
TOTAL TAXABLE VALUE	12,000	12,000
GRAND LIST VALUES	120.00	120.00
MINICIPAL T	AXES	EDUCATION TAXES

	MUNICIPAL T	AXES						Б	DUCATI	XAT NC	ES		
TAX RATE NAME	TAX RATE	x GRAND	LIST =	TAXES	TAX	RATE	NAME	TA	X RATE	x GR	AND LIS	T =	TAXES
Municipal	1.0189	x1	20.00=	122.23									
Local Agreement	0.0103	x1	20.00=	1.24	NONHO	OMESTE	AD EDU	CATION	1.4391	_	x120.0	0=	172.69
						-		erse side for calculation					
						Payme	nts	TOT	AL EDU	CATIO	N TAX		172.69
					1	09/	10/202	3 EDUCATION	ON STA	TE PA	YMENT		
								EDUCA	TION N	ET TA	X DUE		
					2	12/	10/202	3		'AX S	UMMARY	4	
									Munic:	ipal ·	+ Educ	ation	
	TOTAL MUNI	CTDAT TO	אי	123.47	3	03/	10/202	4	TOT	AL TA	x		296.16
м	UNICIPAL STAT			123.17	4	0.5.7	10/000	TOTAL S	TATE P	AYMEN	T		
14	MUNICIPAL NE				7	05/	10/202		NET T	AX DU	E		
	MONITOIPAL NE	II IAN D	-0-1					101112					

#### DETACH THE STUBS BELOW AND RETURN WITH YOUR PAYMENT

## TOWN OF READSBORO TAX YEAR 023-2024

<b>1ST</b>	PAYMENT	DUE			
09/10/2023					
OWNER NAME					
ULRICH G	AEL				
:	PARCEL II	<u> </u>			
ALPS050.254					
AMOUNT					
DUE					
TUUOMA		0.00			
PAID		0.00			
Bal					
Due		,			

## TOWN OF READSBORO TAX YEAR 023-2024

2ND PAYMENT DUE

12/10/2023

OWNER NAME

ULRICH GAEL

PARCEL ID

ALPS050.254

AMOUNT	
DUE	
AMOUNT	0.00
PAID	0.00
Bal	
Due	

## TOWN OF READSBORO

**TAX YEAR**023-2024

3RI	PAYMENT DUE
03,	/10/2024
	OWNER NAME
ULRICH	GAEL
	PARCEL ID
ALPS05	0.254
AMOUNT	
DUE	
AMOUNT	0.00
PAID	0.00
Bal	
Due	

<b>4</b> TH	PAYMENT	DUE			
05,	/10/2024				
O	WNER NAM	2			
ULRICH G	AEL				
	PARCEL II	)			
ALPS050.254					
TRUOMA					
DUE					
AMOUNT		0.00			
PAID		0.00			
Bal					
Due					









123001684

## TOWN OF READSBORO

### PO BOX 187

#### READSBORO VT 05350 clerk@readsborovt.org (802) 423-5405

Turn over to the new owner if you have sold this property.

BILL DATE	TAX YEAR
07/18/2023	2023-2024

TAXES UNPAID AFTER THE DUE DATE ARE DELINQUENT. MAXIMUM INTEREST AS ALLOWED BY LAW WILL BE CHARGED IN ADDITION TO A COLLECTORS FEE OF 8%. YOUR COOPERATION IS GREATLY APPRECIATED.

Description: LAND & DWELLING Location: 215 COLLINS DRIVE

TAX BILL

 SPAN # 513-161-10786
 SCL CODE: 161

 TOTAL PARCEL ACRES
 15.00

URBAN KATHLEEN ELIZABETH C/O BONNER JOSEPH

2507 LEGEND DR.

WILMINGTON NC 28405

FOR INCOME TAX PURPOSES

ASSESSED V	'ALUE		NONHOMESTEAD
REAL	123,700		123,700
TOTAL TAXABLE VALUE	123,700		123,700
GRAND LIST VALUES	1,237.00		1,237.00
MUNICIPAL	TAXES		EDUCATION TAXES
TAX RATE NAME TAX RATE	x GRAND LIST =	TAXES TAX RATE NAME	TAX RATE x GRAND LIST = TAXES

Municipal 1.0189 x1,237.00= 1,260.37 Local Agreement 0.0103 x1,237.00= 12.74    NonHomestead Education   1.4391   x1,237.00= 1,78   See reverse side for education   1.4391   x1,237.00= 1,78   See reverse side for education   1.4391   x1,237.00= 1,78   Total Education   1.4391   x1,237.00= 1,78   See reverse side for education   1.4391   x1,237.00= 1,78   Total Education   1.4391	GRAND LIST	VALUES	_,,			1,23,100	
Municipal 1.0189 x1,237.00= 1,260.37 Local Agreement 0.0103 x1,237.00= 12.74    NonHomestead Education   1.4391   x1,237.00= 1,78   See reverse side for education   1.4391   x1,237.00= 1,78   See reverse side for education   1.4391   x1,237.00= 1,78   Total Education   1.4391   x1,237.00= 1,78   See reverse side for education   1.4391   x1,237.00= 1,78   Total Education   1.4391		MUNICIPAL TA	AXES			EDUCATION TAXES	$\overline{}$
Local Agreement 0.0103 x1,237.00= 12.74 NONHOMESTEAD EDUCATION 1.4391 x1,237.00= 1,78  See reverse side for education tax rate calculation information.    Payments   TOTAL EDUCATION TAX   1,78	TAX RATE NAME	TAX RATE	x GRAND LIST =	TAXES	TAX RATE NAME	TAX RATE $\times$ GRAND LIST = T	AXES
TOTAL MUNICIPAL TAX    tax rate calculation information.    Payments   TOTAL EDUCATION TAX   1,78	•			•		CATION 1.4391 x1,237.00= 1,7	80.17
1							
EDUCATION NET TAX DUE  2 12/10/2023 TAX SUMMARY  Municipal + Education  3 03/10/2024 TOTAL TAX 3,053					Payments	TOTAL EDUCATION TAX 1,78	80.17
TOTAL MUNICIPAL TAX 1,273.11  TOTAL MUNICIPAL TAX 1,273.11  TOTAL TAX 3,053					1 09/10/2023		
TOTAL MUNICIPAL TAX 1,273.11 3 03/10/2024 TOTAL TAX 3,053					2 12/10/2023		
		TOTAL MUNI	CIPAL TAX	1,273.11		<u> </u>	3.28
MUNICIPAL STATE PAYMENT 4 05/10/2024 TOTAL STATE PAYMENT	1	MUNICIPAL STAT	E PAYMENT		4 05/10/2024	TOTAL STATE PAYMENT	
MUNICIPAL NET TAX DUE TOTAL NET TAX DUE		MUNICIPAL NE	T TAX DUE		33/10/2021		

#### DETACH THE STUBS BELOW AND RETURN WITH YOUR PAYMENT

## TOWN OF READSBORO TAX YEAR 023-2024

1ST	PAYMENT DUE				
09/10/2023					
(	OWNER NAME				
URBAN KA	THLEEN ELIZABETH				
PARCEL ID					
T27X700.					
AMOUNT					
DUE					
AMOUNT	0.00				
PAID	0.00				
Bal					
Due					

## TOWN OF READSBORO TAX YEAR 023-2024

2NI	PAYMENT DUE
12,	/10/2023
	OWNER NAME
URBAN	KATHLEEN ELIZABETH
	PARCEL ID
T27X70	0.
AMOUNT	
DUE	
TRUOMA	0.00
PAID	0.00
Bal	
Dua	

## TOWN OF READSBORO TAX YEAR023-2024

3RI	PAYMENT DUE				
03/10/2024					
	OWNER NAME				
URBAN K	ATHLEEN ELIZABETH				
	PARCEL ID				
T27X70	0.				
AMOUNT					
DUE					
AMOUNT	0.00				
PAID	0.00				
Bal					
Due					

<b>4</b> TH	PAYMENT DUE
05	/10/2024
0	WNER NAME
URBAN KA	THLEEN ELIZABETH
	PARCEL ID
T27X700	•
AMOUNT	
DUE	
AMOUNT	0.00
PAID	0.00
Bal	
Due	











## TOWN OF READSBORO

## PO BOX 187

### READSBORO VT 05350 clerk@readsborovt.org (802) 423-5405

Turn over to the new owner if you have sold this property.

PARCEL ID BILL DATE TAX YEAR T11X675. 07/18/2023 2023-2024

TAXES UNPAID AFTER THE DUE DATE ARE DELINQUENT. MAXIMUM INTEREST AS ALLOWED BY LAW WILL BE CHARGED IN ADDITION TO A COLLECTORS FEE OF 8%. YOUR COOPERATION IS GREATLY APPRECIATED.

Description: LAND

Location: BOSLEY HILL RD

TAX BILL

VACHER MANJU 24 SOMERSET RD BROOKLINE MA 02146

TOTAL MUNICIPAL TAX

MUNICIPAL STATE PAYMENT

MUNICIPAL NET TAX DUE

SPAN # 513-161-10790 SCL CODE: 161 TOTAL PARCEL ACRES 10.00

FOR INCOME TAX PURPOSES

[ 2	ASSESSED VAL	UE				NONHOMESTEAD	
REAL		40,000				40,000	
TOTAL TAXABLE	VALUE	40,000				40,000	
GRAND LIST V	/ALUES	400.00		<u> </u>		400.00	
	MUNICIPAL TAX	KES			EDUCATIO	ON TAXES	$\overline{}$
TAX RATE NAME	TAX RATE x	k GRAND LIST =	TAXES	TAX RATE NAME	TAX RATE	x GRAND LIST =	TAXES
Municipal Local Agreement	1.0189 0.0103	x400.00= x400.00=	407.56 4.12	NONHOMESTEAD EDUCATION	N 1.4391	x400.00=	575.64
					side for educat ulation informa		
				Payments	TOTAL EDU	CATION TAX	575.64
				1 09/10/2023 <b>E</b> L	UCATION STA	TE PAYMENT	
					EDUCATION N	ביי ייבא חווב	

#### DETACH THE STUBS BELOW AND RETURN WITH YOUR PAYMENT

411.68

TOWN OF READSBORO **TAX YEAR** 023-2024

1ST	PAYMENT	DUE
09/2	10/2023	
(	OWNER NAM	Œ
VACHER M	ANJU	
	PARCEL II	)
T11X675.		
AMOUNT		
DUE		
THUOMA		0.00
PAID		0.00
Bal		_
Due		

TOWN OF READSBORO

**TAX YEAR** 023-2024

PAYMENT DUE					
12/10/2023					
OWNER NAME					
MANJU					
PARCEL ID					
5.					
0.00					
0.00					
)					

TOWN OF READSBORO TAX YEAR023-2024

12/10/2023

03/10/2024

05/10/2024

PAYMENT DUE
/10/2024
OWNER NAME
MANJU
PARCEL ID
5.
0.00
0.00

TOWN OF READSBORO **TAX YEAR** 2023-2024

987.32

TAX SUMMARY Municipal + Education

TOTAL TAX

TOTAL STATE PAYMENT

TOTAL NET TAX DUE

<b>4</b> TH	PAYM	ENT	DUE	
05.	/10/20	024		
C	WNER	NAM	E	
VACHER M	ANJU			
	PARCE	LI	D	
T11X675.				
TRUOMA				
DUE				
AMOUNT			0.0	Λ
PAID			0.0	0
Bal				
Due				









## TOWN OF READSBORO

### PO BOX 187

### READSBORO VT 05350 clerk@readsborovt.org (802) 423-5405

Turn over to the new owner if you have sold this property.

PARCEL ID BILL DATE TAX YEAR T14X450.02 07/18/2023 2023-2024

TAXES UNPAID AFTER THE DUE DATE ARE DELINQUENT. MAXIMUM INTEREST AS ALLOWED BY LAW WILL BE CHARGED IN ADDITION TO A COLLECTORS FEE OF 8%. YOUR COOPERATION IS GREATLY APPRECIATED.

Description: LAND & DWELLING Location: 1895 WEST HILL DR

TAX BILL

VAILLANCOURT MICHAEL 84 MASCUPPIC TRAIL TYNGSBORO MA 01879

ASSESSED VALUE

MUNICIPAL STATE PAYMENT

MUNICIPAL NET TAX DUE

SPAN # 513-161-10701 SCL CODE: 161 TOTAL PARCEL ACRES 11.00

FOR INCOME TAX PURPOSES

NONHOMESTEAD

REAL		146,900						146,900	)
TOTAL TAXABLE	-	146,900						146,900	
GRAND LIST		1,469.00						1,469.00	, 
TAX RATE NAME	MUNICIPAL TAX RATE	AXES x GRAND LIST =	TAXES	TAX	RATE NAME		DUCATIO X RATE	N TAXES x GRAND LIST =	TAXES
Municipal Local Agreement	1.0189	x1,469.00= x1,469.00=	1,496.75 15.13	NONH	OMESTEAD EDUC	ATION	1.4391	x1,469.00=	2,114.04
						calculation			
				1	<b>Payments</b> 09/10/2023	EDUCATI	ON STA	CATION TAX FE PAYMENT ET TAX DUE	2,114.04
				2	12/10/2023			AX SUMMARY	
				3	03/10/2024			pal + Education	on 3,625.92
м	TOTAL MUNI		1,511.88	1	//	TOTAL S			2, 120.02

#### DETACH THE STUBS BELOW AND RETURN WITH YOUR PAYMENT

#### TOWN OF READSBORO **TAX YEAR** 023-2024

	$\overline{}$			
1ST	PAYMENT DUE			
09/1	10/2023			
	OWNER NAME			
	JWNER NAME			
VAILLANC	OURT MICHAEL			
	PARCEL ID			
T14X450.02				
AMOUNT				
DUE				
TOUOMA	0.00			
PAID	0.00			
Bal				
Due	,			

## TOWN OF READSBORO

**TAX YEAR** 023-2024

2NE	PAYM	ENT DUE			
12/10/2023					
	OWNER	NAME			
VAILLA	NCOURT	MICHAEL			
	PARCE	L ID			
T14X450	0.02				
AMOUNT					
DUE					
AMOUNT		0.00			
PAID		J.00			
Bal					
Due					
Due					

#### TOWN OF READSBORO **TAX YEAR**023-2024

TOTAL NET TAX DUE

05/10/2024

3RI	PAYMENT DUE					
03.	03/10/2024					
	OWNER NAME					
VAILLAN	COURT MICHAEL					
	PARCEL ID					
T14X45	0.02					
AMOUNT						
DUE						
AMOUNT	0.00					
PAID	0.00					
Bal						
Due						

4TH	I PAYMENT DUE
05.	/10/2024
C	WNER NAME
VAILLANC	OURT MICHAEL
	PARCEL ID
T14X450.	.02
AMOUNT	
DUE	
AMOUNT	0.00
PAID	0.00
Bal	
Due	











## TOWN OF READSBORO

#### PO BOX 187

#### READSBORO VT 05350 clerk@readsborovt.org (802) 423-5405

Turn over to the new owner if you have sold this property.

PARCEL ID BILL DATE TAX YEAR T14X150. 07/18/2023 2023-2024

TAXES UNPAID AFTER THE DUE DATE ARE DELINQUENT. MAXIMUM INTEREST AS ALLOWED BY LAW WILL BE CHARGED IN ADDITION TO A COLLECTORS FEE OF 8%. YOUR COOPERATION IS GREATLY APPRECIATED.

Description: LAND & DWELLING Location: 94 WEST HILL DR

TAX BILL

VAN COILLIE GUIDO M 94 WEST HILL DRIVE READSBORO VT 05350

HOUSESITE TAX INFORMATION SPAN # 513-161-10563 SCL CODE: 161 TOTAL PARCEL ACRES 8.50 HOUSESITE VALUE 230,200 HOUSESITE EDUCATION TAX 3,047.16 HOUSESITE MUNICIPAL TAX 2,369.22 HOUSESITE TOTAL TAX 5,416.38

FOR INCOME TAX PURPOSES

The state of the s	ASSESSED VAL	UE		HOMESTEA	AD .
REAL		241,600		241,600	
TOTAL TAXABLE	VALUE	241,600		241,600	
GRAND LIST V	ALUES	2,416.00		2,416.00	
TAX RATE NAME	MUNICIPAL TAX TAX RATE 2	KES : GRAND LIST =	TAXES	TAX RATE NAME	EDUCATION TAXES  TAX RATE x GRAND LIST = TAXE:
Municipal Local Agreement	1.0189 0.0103	x2,416.00= x2,416.00=	2,461.66 24.88	See rever	ON 1.3237 x2,416.00= 3,198.0  rse side for education calculation information.
				Payments 1 09/10/2023	TOTAL EDUCATION TAX 3,198.0 EDUCATION STATE PAYMENT EDUCATION NET TAX DUE
				2 12/10/2023	TAX SUMMARY Municipal + Education
	TOTAL MUNIC NICIPAL STATE MUNICIPAL NET	PAYMENT	2,486.54	3 03/10/2024 4 05/10/2024	TOTAL TAX 5,684.6  TOTAL STATE PAYMENT  TOTAL NET TAX DUE

#### TOWN OF READSBORO **TAX YEAR** 023-2024

$\overline{}$			
<b>1ST</b>	PAYMENT DUE		
09/10/2023			
OWNER NAME			
VAN COII	LIE GUIDO M		
	PARCEL ID		
T14X150.			
AMOUNT			
DUE			
TUUOMA	0.00		
PAID	0.00		
Bal			
Due			

#### TOWN OF READSBORO **TAX YEAR** 023-2024

2NE	PAYMENT DUE			
12/10/2023				
	OWNER NAME			
VAN CO	ILLIE GUIDO M			
	PARCEL ID			
T14X150	).			
AMOUNT				
DUE				
AMOUNT	0.00			
PAID				
Bal				
Due				

#### TOWN OF READSBORO **TAX YEAR**023-2024

3RI	PAYMENT DUE
03,	/10/2024
	OWNER NAME
VAN COI	LLIE GUIDO M
	PARCEL ID
T14X15	0.
AMOUNT	
DUE	
AMOUNT	0.00
PAID	0.00
Bal	
Due	

<b>4</b> TH	PAYMENT DUE				
05,	05/10/2024				
C	WNER NAME				
VAN COIL	LIE GUIDO M				
	PARCEL ID				
T14X150.	•				
THUUMA					
DUE					
TUUOMA	0.00				
PAID	0.00				
Bal					
Due					









## TOWN OF READSBORO

### PO BOX 187

### READSBORO VT 05350 clerk@readsborovt.org (802) 423-5405

Turn over to the new owner if you have sold this property.

PARCEL ID	BILL DATE	TAX YEAR
T30X100.	07/18/2023	2023-2024

TAXES UNPAID AFTER THE DUE DATE ARE DELINQUENT. MAXIMUM INTEREST AS ALLOWED BY LAW WILL BE CHARGED IN ADDITION TO A COLLECTORS FEE OF 8%. YOUR COOPERATION IS GREATLY APPRECIATED.

Description: LAND & DWELLING Location: 65 BONNIE VIEW LANE

TAX BILL

 SPAN # 513-161-10791
 SCL CODE: 161

 TOTAL PARCEL ACRES
 30.00

VANGUILDER RICHARD
65 BONNIE VIEW LN
READSBORO VT 05350-9808

TOTAL MUNICIPAL TAX

MUNICIPAL STATE PAYMENT

FOR INCOME TAX PURPOSES

EDUCATION NET TAX DUE

TOTAL STATE PAYMENT

TOTAL TAX

TAX SUMMARY Municipal + Education

[ A	ASSESSED VA	LUE				NONHOMESTEAD	
REAL		165,800				165,800	)
TOTAL TAXABLE	VALUE	165,800				165,800	
GRAND LIST V	ALUES	1,658.00				1,658.00	)
	MUNICIPAL T	AXES			EDUCAT	ION TAXES	$\overline{}$
TAX RATE NAME	TAX RATE	x GRAND LIST =	TAXES	TAX RATE NAME	TAX RATE	x GRAND LIST =	TAXES
Municipal Local Agreement	1.0189 0.0103	x1,658.00= x1,658.00=	1,689.33 17.08	NONHOMESTEAD EDUCATION	1.439	21 x1,658.00=	2,386.03
				See reverse s tax rate calcu			
				Payments	TOTAL ED	UCATION TAX	2,386.03
				1 09/10/2023 <b>ED</b>	UCATION ST.	ATE PAYMENT	

MUNICIPAL NET TAX DUE TOTAL NET TAX DUE

DETACH THE STUBS BELOW AND RETURN WITH YOUR PAYMENT

1,706.41

## TOWN OF READSBORO TAX YEAR 023-2024

TOWN OF READSBORO
TAX YEAR 023-2024

TOWN	OF	READSI	BORO
TAX	YI	<b>EAB</b> 023-	-2024
380	PZ	<b>ТИЗМЕ</b> МТ	DITE

12/10/2023

03/10/2024

05/10/2024

TOWN	I OF	READSBORO
TAX :	YEAR	2023-2024

4,092.44

2NE	PAYMENT DUE			
12/10/2023				
OWNER NAME				
VANGUII	LDER RICHARD			
PARCEL ID				
T30X100	).			
AMOUNT				
DUE				
AMOUNT	0.00			
PAID	<b>0.</b> 00			
Bal				
Due	<i></i>			

3RI	PAYMENT DUE			
03/10/2024				
	OWNER NAME			
VANGUILDER RICHARD				
	PARCEL ID			
T30X10	0.			
AMOUNT				
DUE				
AMOUNT	0.00			
PAID	0.00			
Bal				
Due	)			

4TH	PAYMENT	DUE
05,	/10/2024	
C	WNER NAM	C
VANGUILD	ER RICHARD	
	PARCEL II	)
T30X100.		
AMOUNT		
DUE		
AMOUNT		0.00
PAID		0.00
Bal		
Due		









## TOWN OF READSBORO

## PO BOX 187

### READSBORO VT 05350 clerk@readsborovt.org (802) 423-5405

Turn over to the new owner if you have sold this property.

PARCEL ID	BILL DATE	TAX YEAR
T27X200.	07/18/2023	2023-2024

TAXES UNPAID AFTER THE DUE DATE ARE DELINQUENT. MAXIMUM INTEREST AS ALLOWED BY LAW WILL BE CHARGED IN ADDITION TO A COLLECTORS FEE OF 8%. YOUR COOPERATION IS GREATLY APPRECIATED.

Description: LAND

Location: COLLINS DRIVE

TAX BILL

VARKER LAUREL 504 WALLOOMSAC RD. BENNINGTON VT 05201 SPAN # 513-161-10366 SCL CODE: 161 TOTAL PARCEL ACRES 13.20

FOR INCOME TAX PURPOSES

ASSESSED VA	LUE	NONHOMESTEAD
REAL	38,900	38,900
		22.222
TOTAL TAXABLE VALUE	38,900	38,900
GRAND LIST VALUES	389.00	389.00
MUNICIPAL T	AXES	EDUCATION TAXES

$\succ$	MUNICIPAL T	AYES							ED	UCATI	אר דער	AYES		
TAX RATE NAME	TAX RATE	x GRAND	LIST =	TAXES	TAX	RATE	NAME			RATE			D LIST =	TAXES
Municipal Local Agreement	1.0189 0.0103		89.00= 89.00=	396.34 4.01		OMESTE	AD EDU	JCATION		1.4391	=	2	x389.00=	559.81
								verse sid e calcula						
					1	Payme				L EDU N STA				559.81
					1	09/	10/202			ION N				
					2	12/	10/202	23	M				MARY Education	
	TOTAL MUNI	CIPAL T	AX	400.35	3	03/	10/202			TOT	AL T	'AX		960.16
м	UNICIPAL STAT MUNICIPAL NE				4	05/	10/202	24		ATE P NET T				

#### DETACH THE STUBS BELOW AND RETURN WITH YOUR PAYMENT

#### TOWN OF READSBORO **TAX YEAR** 023-2024

		$\overline{}$						
1ST	PAYMENT	DUE						
09/10/2023								
(	OWNER NAM	Œ						
VARKER L	AUREL							
:	PARCEL II	)						
T27X200.								
AMOUNT								
DUE								
TUUOMA		0.00						
PAID		0.00						
Bal								
Due		,						

#### TOWN OF READSBORO **TAX YEAR** 023-2024

$\overline{}$
PAYMENT DUE
10/2023
OWNER NAME
LAUREL
PARCEL ID
0.
0.00
0.00


#### TOWN OF READSBORO **TAX YEAR**023-2024

3RI	PAYMENT DUE
03,	/10/2024
	OWNER NAME
VARKER	LAUREL
	PARCEL ID
T27X20	0.
AMOUNT	
DUE	
AMOUNT	0.00
PAID	0.00
Bal	
Due	

<b>4</b> TH	PAYMENT DUE
05,	/10/2024
O	WNER NAME
VARKER L	AUREL
	PARCEL ID
T27X200.	,
AMOUNT	
DUE	
TRUOMA	0.00
PAID	0.00
Bal	
Due	<i></i>











## TOWN OF READSBORO

#### PO BOX 187

#### READSBORO VT 05350 clerk@readsborovt.org (802) 423-5405

Turn over to the new owner if you have sold this property.

38.15

PARCEL ID	BILL DATE	TAX YEAR
T09X600.01	07/18/2023	2023-2024

TAXES UNPAID AFTER THE DUE DATE ARE DELINQUENT. MAXIMUM INTEREST AS ALLOWED BY LAW WILL BE CHARGED IN ADDITION TO A COLLECTORS FEE OF 8%. YOUR COOPERATION IS GREATLY APPRECIATED.

Description: LAND

Location: SHIPPEE HILL RD

TAX BILL

VERMONT RE DEVELOPMENT LLC 70 LANDMARK HILL

BRATTLEBORO VT 05301

SPAN # 513-161-11007 SCL CODE: 161 TOTAL PARCEL ACRES

FOR INCOME TAX PURPOSES

		TON TINGGILL TIM TONG OBLE
ASSESSED VA	LUE	NONHOMESTEAD
REAL	79,400	79,400
TOTAL TAXABLE VALUE	79,400	79,400
GRAND LIST VALUES	794.00	794.00
MIINITCIDAL T	AYES	EDUCATION TAXES

	MUNICIPAL T	AXES	•			,		-	EDUCA	TION	TAXE	3	
TAX RATE NAME	TAX RATE	x GRAND	LIST =	TAXES	TAX	RATE	NAME	2	rax ra	TE :	x GRA	ND LIST =	TAXES
Municipal Local Agreement	1.0189 0.0103		94.00= 94.00=	808.97 8.18		OMESTE	AD EDU	CATION	1.4	391		x794.00=	1,142.65
								erse side f calculatio					
						Payme	nts	TO	TAL E	DUCA	TION	TAX	1,142.65
					1		10/202	3 EDUCAT	ION S	TATE	PAY	MENT	
								EDUC	CATION	NET	' TAX	DUE	
					2	12/	10/202	3		ΠA	X SU	MMARY	
									Muni	cip	al +	Educat	ion
				017 15	3	03/	10/202	4	т	OTAL	TAX		1,959.80
	TOTAL MUNI			817.15				TOTAL	STATE	. PAY	ME:NT		
M	UNICIPAL STAT				4	05/	10/202	4					
	MUNICIPAL NE	ET TAX D	UE					TOTA	L NET	' T'AX	DUE		

#### DETACH THE STUBS BELOW AND RETURN WITH YOUR PAYMENT

#### TOWN OF READSBORO **TAX YEAR** 023-2024

1ST	PAYMENT DUE						
09/1	10/2023						
(	OWNER NAME						
VERMONT	RE DEVELOPMENT LLC						
	PARCEL ID						
T09X600.01							
AMOUNT							
DUE							
AMOUNT	0.00						
PAID	<b>0.</b> 00						
Bal							
Due	,						

#### TOWN OF READSBORO **TAX YEAR** 023-2024

2ND PAYMENT DUE	
12/10/2023	
OWNER NAME	_

VERMONT RE DEVELOPMENT

PARCEL ID T09X600.01

AMOUNT	
DUE	
TUUOMA	0.00
PAID	0.00
Bal	
Dile	

#### TOWN OF READSBORO **TAX YEAR**023-2024

3RI	PAYMENT DUE
03.	/10/2024
	OWNER NAME
VERMONT	RE DEVELOPMENT LLC
	PARCEL ID
T09X60	0.01
AMOUNT	
DUE	
AMOUNT	0.00
PAID	0.00
Bal	
Due	,

<b>4</b> TH	PAYMENT DUE				
05/10/2024					
	WNER NAME				
VERMONT	RE DEVELOPMENT LLC				
	PARCEL ID				
T09X600.01					
TRUOMA					
DUE					
TRUOMA	0.00				
PAID	0.00				
Bal					
Due					







## TOWN OF READSBORO

### PO BOX 187

### READSBORO VT 05350 clerk@readsborovt.org (802) 423-5405

Turn over to the new owner if you have sold this property.

PARCEL ID BILL DATE TAX YEAR T18X120. 07/18/2023 2023-2024

TAXES UNPAID AFTER THE DUE DATE ARE DELINQUENT. MAXIMUM INTEREST AS ALLOWED BY LAW WILL BE CHARGED IN ADDITION TO A COLLECTORS FEE OF 8%. YOUR COOPERATION IS GREATLY APPRECIATED.

Description: LAND Location: SMITH DRIVE

TAX BILL

VILLONE III PHILIP J 195 DALY ROAD COVENTRY CT 06238

TOTAL MUNICIPAL TAX

MUNICIPAL STATE PAYMENT

MUNICIPAL NET TAX DUE

SPAN # 513-161-10861 SCL CODE: 161 TOTAL PARCEL ACRES 54.00

FOR INCOME TAX PURPOSES

NONHOMESTEAD

TAX SUMMARY Municipal + Education

TOTAL TAX

TOTAL STATE PAYMENT

TOTAL NET TAX DUE

[ A	ASSESSED VAI	.UE				NONHOMESTEAD	
REAL		79,700				79,700	
TOTAL TAXABLE		79,700				79,700	
GRAND LIST V		797.00				797.00	<u>'</u>
TAX RATE NAME	MUNICIPAL TA TAX RATE	XES x GRAND LIST =	TAXES	TAX RATE NAME	EDUCATIO TAX RATE	N TAXES x GRAND LIST =	TAXES
Municipal Local Agreement	1.0189 0.0103	x797.00= x797.00=	812.03 8.21	NONHOMESTEAD EDUCATION	1.4391	x797.00=	1,146.96
				See reverse side tax rate calculat			
				1 09/10/2023 <b>EDUC</b>	ATION STA	CATION TAX FE PAYMENT ET TAX DUE	1,146.96

#### DETACH THE STUBS BELOW AND RETURN WITH YOUR PAYMENT

820.24

#### TOWN OF READSBORO **TAX YEAR** 023-2024

		$\overline{}$			
1ST	PAYMENT	DUE			
09/10/2023					
(	OWNER NAM	Œ			
VILLONE	III PHILIP	J			
	PARCEL II	)			
T18X120.					
AMOUNT					
DUE					
AMOUNT		0.00			
PAID		0.00			
Bal					
Due					

#### TOWN OF READSBORO TAX YEAR 023-2024

2NE	PAYMENT DUE				
12/10/2023					
	OWNER NAME				
VILLONE III PHILIP J					
	PARCEL ID				
T18X120.					
AMOUNT					
DUE					
AMOUNT	0.00				
PAID	0.00				
Bal					
Due					

#### TOWN OF READSBORO TAX YEAR023-2024

12/10/2023

03/10/2024

05/10/2024

( 3RI	PAYMENT DUE
03,	/10/2024
	OWNER NAME
VILLONE	III PHILIP J
	PARCEL ID
T18X12	0.
AMOUNT	
DUE	
AMOUNT	0.00
PAID	0.00
Bal	
Due	

### TOWN OF READSBORO **TAX YEAR** 2023-2024

1,967.20

<b>4</b> TH	PAYMENT DUE				
05/10/2024					
C	WNER NAME				
VILLONE III PHILIP J					
	PARCEL ID				
T18X120.					
TRUOMA					
DUE					
TUOMA	0.00				
PAID	0.00				
Bal					
Due					









## TOWN OF READSBORO

### PO BOX 187

#### READSBORO VT 05350 clerk@readsborovt.org (802) 423-5405

Turn over to the new owner if you have sold this property.

PARCEL ID	BILL DATE	TAX YEAR
ALPS010.026	07/18/2023	2023-2024

TAXES UNPAID AFTER THE DUE DATE ARE DELINQUENT. MAXIMUM INTEREST AS ALLOWED BY LAW WILL BE CHARGED IN ADDITION TO A COLLECTORS FEE OF 8%. YOUR COOPERATION IS GREATLY APPRECIATED.

Description: LAND & DWELLING Location: 19 LEBENSDORF LANE

TAX BILL

 SPAN # 513-161-10394
 SCL CODE: 161

 TOTAL PARCEL ACRES
 4.10

VITALE ROBERT JR & JULISELENA 22 MELISSA DRIVE NEW HAVEN CT 06473

FOR INCOME TAX PURPOSES

ASSESSED '	VALUE	NONHOMESTEAD
REAL	135,300	135,300
TOTAL TAXABLE VALUE	135,300	135,300
TOTAL TAMABLE VALUE	133,300	133,300
GRAND LIST VALUES	1,353.00	1,353.00

	MUNICIPAL T	AXES						EDU	JCATIC	N TAX	ES		$\overline{}$
TAX RATE NAME	TAX RATE	x GRAND	LIST =	TAXES	TAX	RATE	NAME	TAX	RATE	x GR	AND LIS	ST =	TAXES
Municipal Local Agreement	1.0189 0.0103		53.00= 53.00=	1,378.56 13.94		OMESTE	AD EDU	JCATION	1.4391		x1,353.	00=	1,947.10
								erse side for e calculation in					
						Payme	nts	TOTAL	EDUC	CATIO	XAT I		1,947.10
					1		10/202	EDUCATION EDUCATI					
					2	12/	10/202	:3	1	AX S	JMMAR'	Y	
								Μυ	ınici	pal ·	+ Edu	cati	on
	TOTAL MUNI	CIPAL T	AX	1,392.50	3	03/	10/202	4	TOTA	L TAX	<b>C</b>		3,339.60
M	JNICIPAL STAT			•	4	05/	10/202	TOTAL STA	ATE P	AYMEN'	r		
	MUNICIPAL NE	TAX D	UE			037	10,202	TOTAL N	NET T	AX DU	E		

#### DETACH THE STUBS BELOW AND RETURN WITH YOUR PAYMENT

## TOWN OF READSBORO TAX YEAR 023-2024

1ST	PAYMENT	DUE			
09/1	10/2023				
(	OWNER NAM	E			
VITALE R	OBERT JR &				
:	PARCEL II	)			
ALPS010.026					
AMOUNT					
DUE					
TOUNT		0.00			
PAID					
Bal					
Due					

## TOWN OF READSBORO TAX YEAR 023-2024

PAYMENT DUE								
12/10/2023								
OWNER NAME								
ROBERT JR &								
PARCEL ID								
0.026								
0.00								
0.00								

## TOWN OF READSBORO TAX YEAR023-2024

3RI	PAYMENT DUE
03,	/10/2024
	OWNER NAME
VITALE	ROBERT JR &
	PARCEL ID
ALPS01	0.026
AMOUNT	
DUE	
AMOUNT	0.00
PAID	0.00
Bal	
Due	

# TOWN OF READSBORO TAX YEAR 2023-2024

<b>4</b> TH	PAYMENT DUE								
05/10/2024									
C	WNER NAME								
VITALE R	OBERT JR &								
	PARCEL ID								
ALPS010.	.026								
TRUOMA									
DUE									
AMOUNT	0.00								
PAID	0.00								
Bal									
Due									









23000213

## TOWN OF READSBORO

#### PO BOX 187

#### READSBORO VT 05350 clerk@readsborovt.org (802) 423-5405

Turn over to the new owner if you have sold this property.

PARCEL ID	BILL DATE	TAX YEAR
T26X425.	07/18/2023	2023-2024

TAXES UNPAID AFTER THE DUE DATE ARE DELINQUENT. MAXIMUM INTEREST AS ALLOWED BY LAW WILL BE CHARGED IN ADDITION TO A COLLECTORS FEE OF 8%. YOUR COOPERATION IS GREATLY APPRECIATED.

Description: LAND & DWELLING Location: 1037 FREEZING HOLE DR

TAX BILL

VOULGARAKIS NICHOLAS 1037 FREEZING HOLE DR READSBORO VT 05350 HOUSESITE TAX INFORMATION
SPAN # 513-161-10804 SCL CODE: 161
TOTAL PARCEL ACRES 51.00
HOUSESITE VALUE 68,200
HOUSESITE EDUCATION TAX 902.76
HOUSESITE MUNICIPAL TAX 701.91
HOUSESITE TOTAL TAX 1,604.67

FOR INCOME TAX PURPOSES

ASSESSED	VALUE	HOMESTEAD	
REAL	141,500	141,500	
EXEMPTION			
LAND USE	64,400	64,400	
TOTAL TAXABLE VALUE	77,100	77,100	
GRAND LIST VALUES	771.00	771.00	,

MUNICIPAL TAXES								El	UCATIO	N TAXE	S	$\overline{}$
TAX RATE NAME	TAX RATE	x GRAND	LIST =	TAXES	TAX	RATE	NAME		RATE		ND LIST =	TAXES
Municipal Local Agreement	1.0189 0.0103		71.00= 71.00=	785.57 7.94	HOMES	STEAD	EDUCAT	TION	1.3237		x771.00=	1,020.57
								verse side for e calculation				
						Payme	ents	TOTA	L EDUC	ATION	TAX	1,020.57
					1	09/	10/202		ON STAT			
					2	12/	10/202	23	לָּווּ	AX SU	MMARY	
					2	00.7	10/000		unici	pal +	Educati	on
	TOTAL MUNI	CIPAL T	AX	793.51	3	03/	10/202	24	TOTA	L TAX		1,814.08
MU	JNICIPAL STAT	E PAYME	NT		4	05/	10/202	TOTAL ST	TATE PA	YMENT		
	MUNICIPAL NE	TAX D	UE			007	,		NET TA	X DUE	1	

#### DETACH THE STUBS BELOW AND RETURN WITH YOUR PAYMENT

## TOWN OF READSBORO TAX YEAR 023-2024

$\overline{}$	
1ST	PAYMENT DUE
09/	10/2023
(	OWNER NAME
VOULGARA	KIS NICHOLAS
	PARCEL ID
T26X425.	
AMOUNT	
DUE	
TUNOMA	0.00
PAID	0.00
Bal	
Due	

## TOWN OF READSBORO TAX YEAR 023-2024

2NE	PAYMENT DUE
12/	10/2023
	OWNER NAME
VOULGA	RAKIS NICHOLAS
	PARCEL ID
T26X425	5.
AMOUNT	
DUE	
TUUOMA	0.00
PAID	
Bal	
Due	

## TOWN OF READSBORO TAX YEAR023-2024

3RI	PA	MENT	DUE
03,	/10/:	2024	
	OWNE	ER NAI	ME
VOULGAR	AKIS	NICHO	LAS
	PAR	CEL I	.D
T26X42	5.		
AMOUNT			
DUE			
AMOUNT			0.00
PAID			0.00
Bal			
Due			

<b>4</b> TH	PA	MEN'	r	DUE
٥٦	/10/	0001		
05,	/10/	2024		
C	WNE	R NA	M	3
VOULGARA	KIS	NICH	ΣL	AS
				_
	PAR	CEL :	ΤΙ	)
T26X425.				
AMOUNT				
DUE				
AMOUNT				0.00
PAID				0.00
Bal		•		
Due				









## TOWN OF READSBORO

PO BOX 187

#### READSBORO VT 05350 clerk@readsborovt.org (802) 423-5405

Turn over to the new owner if you have sold this property.

 PARCEL ID
 BILL DATE
 TAX YEAR

 ALPS080.073
 07/18/2023
 2023-2024

TAXES UNPAID AFTER THE DUE DATE ARE DELINQUENT. MAXIMUM INTEREST AS ALLOWED BY LAW WILL BE CHARGED IN ADDITION TO A COLLECTORS FEE OF 8%. YOUR COOPERATION IS GREATLY APPRECIATED.

Description: LAND & DWELLING

TAX BILL

Location: 327 HEARTWELLVILLE VIEW DR

WALKER JOHN S WALKER LISA A

327 HEARTWELLVILLE VIEW RD

READSBORO VT 05350

SPAN # 513-161-10728 SCL CODE: 161
TOTAL PARCEL ACRES 1.00
HOUSESITE VALUE 189,700
HOUSESITE EDUCATION TAX 2,511.06
HOUSESITE MUNICIPAL TAX 1,952.37

HOUSESITE TAX INFORMATION

HOUSESITE TOTAL TAX 4,463.43

FOR INCOME TAX PURPOSES

AS:	SESSED VA	LUE		HOMESTEA	D	
REAL		189,700		189,700		
TOTAL TAXABLE VA	LUE	189,700		189,700		
GRAND LIST VAI	LUES	1,897.00		1,897.00		
TAX RATE NAME	MUNICIPAL TA TAX RATE	XES x GRAND LIST =	TAXES	TAX RATE NAME	EDUCATION TAXES TAX RATE x GRAND LIST =	TAXES
Municipal Local Agreement	1.0189 0.0103	x1,897.00= x1,897.00=	1,932.83 19.54	HOMESTEAD EDUCATION	N 1.3237 x1,897.00=	2,511.06
					se side for education alculation information.	
				Payments	TOTAL EDUCATION TAX	2,511.06
				1 09/10/2023	EDUCATION STATE PAYMENT EDUCATION NET TAX DUE	
				2 12/10/2023	TAX SUMMARY	
PENALTY FOR LATE FILED HOMESTEAD DECLARATION.	.0300	x2,511.06=	75.33		Municipal + Education	n
	TOTAL MUNI	CIPAL TAX	2,103.03	3 03/10/2024	TOTAL TAX	4,538.76
	CIPAL STAT			4 05/10/2024	TOTAL STATE PAYMENT	
MU	NICIPAL NE	T TAX DUE			TOTAL NET TAX DUE	
	550	ACII MIIE GMIDG	DET 011 331D	DESCRIPTION WITHUN VO	TO DATIVENE	

#### DETACH THE STUBS BELOW AND RETURN WITH YOUR PAYMENT

TOWN OF READSBORO
TAX YEAR 023-2024

$\overline{}$					
1ST	PAY	MEN	T I	UE	
09/	10/20	023			
	OWNE	R N	AME	:	
WALKER	JOHN	S			
	PARC	EL	ID		
ALPS080	.073				
AMOUN'	r				
DUE					
AMOUNT				0.0	าก
PAID				0.	
Bal					
Due					,

TOWN OF READSBORO
TAX YEAR 023-2024

$\overline{}$			$\overline{}$		
2NE	PAYM	ENT	DUE		
12/10/2023					
	OWNER	NAN	Æ		
WALKER	JOHN	S			
	PARCE	LI	D		
ALPS080	0.073				
AMOUNT					
DUE					
TRUOMA			0.00		
PAID			0.00		
Bal					
Due					

TOWN OF READSBORO
TAX YEAR023-2024

3RI	PAYMENT DUE
03,	/10/2024
	OWNER NAME
WALKER	JOHN S
	PARCEL ID
ALPS08	0.073
AMOUNT	
DUE	
AMOUNT	0.00
PAID	0.00
Bal	
Due	

4TH	PAY	MEI	T	DUE	
05,	/10/	202	4		
C	OWNER NAME				
WALKER	JOHN	S			
	PARC	EL	II	)	
ALPS080.	.073				
AMOUNT					
DUE					
AMOUNT				0.00	
PAID				0.00	
Bal					
Due					









## TOWN OF READSBORO

#### PO BOX 187

#### READSBORO VT 05350 clerk@readsborovt.org (802) 423-5405

Turn over to the new owner if you have sold this property.

PARCEL ID BILL DATE | TAX YEAR VMAN147. 07/18/2023 2023-2024

TAXES UNPAID AFTER THE DUE DATE ARE DELINQUENT. MAXIMUM INTEREST AS ALLOWED BY LAW WILL BE CHARGED IN ADDITION TO A COLLECTORS FEE OF 8%. YOUR COOPERATION IS GREATLY APPRECIATED.

Description: LAND & DWELLING

TAX BILL

Location: 7015 MAIN ST

WALSH RONDEAU TRACY ET AL

PO BOX 645

HOLLY SPRINGS MS 38635

HOUSESITE TAX INFORMATION

SPAN # 513-161-10807 SCL CODE: 161

TOTAL PARCEL ACRES 0.14

HOUSESITE VALUE 67,000

HOUSESITE EDUCATION TAX 886.88 HOUSESITE MUNICIPAL TAX

689.56 HOUSESITE TOTAL TAX 1,576.44

FOR INCOME TAX PURPOSES

					FOR INCOM	IAN LOVEODE	<u>.                                    </u>
	ASSESSED VALUI	2		HOMESTEA	VD		
REAL		67,000		67,000			
TOTAL TAXABLE	VALUE	67,000		67,000			
GRAND LIST	VALUES	670.00		670.00			
	MUNICIPAL TAXE	S			EDUCATI	ON TAXES	$\overline{}$
TAX RATE NAME	TAX RATE x	GRAND LIST =	TAXES	TAX RATE NAME	TAX RATE	x GRAND LIST =	TAXES
Municipal Local Agreement	1.0189 0.0103	x670.00= x670.00=	682.66 6.90	HOMESTEAD EDUCATION	ON 1.3237	x670.00=	886.88
					ese side for educat calculation informa		
				Payments	TOTAL EDI	CATION TAX	886.88
				-	EDUCATION STA		
				1 09/10/2023	EDUCATION N		
				2 12/10/2023		AX SUMMARY	
				3 03/10/2024	Munic	pal + Educat	lon
	TOTAL MUNICI	PAT. TAY	689.56	3 03/10/2024	TOT	AL TAX	1,576.44
м	UNICIPAL STATE			4 05/10/2024	TOTAL STATE P	AYMENT	
M	MUNICIPAL NET			4 05/10/2024	TOTAL NET T	AY DIE	
	MONICIPAL MEI	IAA DUE			TOTAL MET I		
	DETAC	H THE STUBS BE	CIOW AND	RETURN WITH YO	UR PAYMENT		

TOWN OF READSBORO **TAX YEAR** 023-2024

1ST	PAYMENT DUE
09/2	10/2023
(	OWNER NAME
WALSH RO	NDEAU TRACY ET AL
	PARCEL ID
VMAN147.	
AMOUNT	
DUE	
TRUOMA	0.00
PAID	0.00
Bal	
Due	)

TOWN OF READSBORO

TAX YEAR 023-2024

2NE	PAYMENT DUE
12/	10/2023
	OWNER NAME
WALSH H	RONDEAU TRACY ET AL
	PARCEL ID
VMAN14	7.
AMOUNT	
DUE	
TRUOMA	0.00
PAID	0.00
Bal	
Due	

TOWN OF READSBORO **TAX YEAR**023-2024

3RI	PAYMENT DUE
03.	/10/2024
	OWNER NAME
WALSH R	ONDEAU TRACY ET AL
	PARCEL ID
VMAN14	7.
AMOUNT	
DUE	
AMOUNT	0.00
PAID	0.00
Bal	
Due	
Due	

<b>4</b> TH	PAY	MENT	DUE	`
05,	/10/2	2024		
C	WNER	NAM	3	
WALSH RO	NDEAU	TRACY	ET AL	
	PARC	EL II	)	
VMAN147.	,			
AMOUNT				
DUE				
AMOUNT			0.00	
PAID			0.00	
Bal				
Due				,









## TOWN OF READSBORO

#### PO BOX 187

### READSBORO VT 05350 clerk@readsborovt.org (802) 423-5405

Turn over to the new owner if you have sold this property.

PARCEL ID BILL DATE | TAX YEAR T29X750. 07/18/2023 2023-2024

TAXES UNPAID AFTER THE DUE DATE ARE DELINQUENT. MAXIMUM INTEREST AS ALLOWED BY LAW WILL BE CHARGED IN ADDITION TO A COLLECTORS FEE OF 8%. YOUR COOPERATION IS GREATLY APPRECIATED.

Description: LAND & DWELLING Location: 155 RUBA DRIVE

TAX BILL

WATERMAN RONALD JR WATERMAN JOAN 155 RUBA DR

READSBORO VT 05350

HOUSESITE TAX INFORMATION SPAN # 513-161-10810 SCL CODE: 161 TOTAL PARCEL ACRES 53.40 HOUSESITE VALUE 249,800 HOUSESITE EDUCATION TAX 3,306.60 HOUSESITE MUNICIPAL TAX 2,570.94 HOUSESITE TOTAL TAX 5,877.54

FOR INCOME TAX PURPOSES

VALUE		HOMESTEA	D		
326,200		326,200			
326,200		326,200			
3,262.00		3,262.00			
	TAXES	TAX RATE NAME			= TAXES
•		HOMESTEAD EDUCATION	DN 1.	.3237 x3,262.00=	4,317.91
		Payments	TOTAL	EDUCATION TAX	4,317.91
		1 09/10/2023			
		2 12/10/2023	Mun	TAX SUMMARY	tion
MUNICIPAL TAX	3,357.25	3 03/10/2024		TOTAL TAX	7,675.16
STATE PAYMENT L NET TAX DUE		4 05/10/2024			
	326,200 3,262.00  AL TAXES ATE x GRAND LIST = 0189 x3,262.00= 0103 x3,262.00=  MUNICIPAL TAX STATE PAYMENT	326,200  326,200  3,262.00  AL TAXES ATE × GRAND LIST = TAXES  1189 ×3,262.00= 3,323.65  1103 ×3,262.00= 33.60  MUNICIPAL TAX STATE PAYMENT  3,357.25	326,200  326,200  326,200  3,262.00  3,262.00  3,262.00  AL TAXES ATE x GRAND LIST = TAXES D189 x3,262.00= 3,323.65 D103 x3,262.00= 33.60  See rever tax rate of t	326,200  326,200  326,200  3,262.00  3,262.00  3,262.00  AL TAXES ATE × GRAND LIST = TAXES TAX RATE NAME TAX R  10189 x3,262.00= 3,323.65 HOMESTEAD EDUCATION 1.  2 12/10/2023  MUNICIPAL TAX  3,357.25  STATE PAYMENT  326,200  326,200  326,200  326,200  326,200  3,262.00  3,262.00  400  3,262.00  3,262.00  400  400  3,262.00  400  400  400  400  400  400  400	326,200  326,200  326,200  3,262.00  3,262.00  3,262.00  3,323.65  TAX RATE NAME  TAX RATE ** GRAND LIST**  D189  x3,262.00=  x3,262.00=  x3,262.00=  3,323.65  HOMESTEAD EDUCATION  1.3237  x3,262.00=  See reverse side for education tax rate calculation information.  Fayments  1 09/10/2023  D103  TOTAL EDUCATION TAX EDUCATION NET TAX DUE  2 12/10/2023  MUNICIPAL TAX  STATE PAYMENT  4 05/10/2024  TOTAL STATE PAYMENT

#### TOWN OF READSBORO **TAX YEAR** 023-2024

$\overline{}$		
1ST	PAYMENT D	UE
09/1	.0/2023	
C	WNER NAME	
WATERMAN	RONALD JR	
I	PARCEL ID	
T29X750.		
TRUOMA		
DUE		
TRUOMA		0.00
PAID		0.00
Bal		
Due		

#### TOWN OF READSBORO TAX YEAR 023-2024

	2025 2024		
2NE	PAYMENT DUE		
12/	10/2023		
	OWNER NAME		
WATERMA	AN RONALD JR		
	PARCEL ID		
T29X750.			
AMOUNT			
DUE			
AMOUNT	0.00		
PAID			
Bal			
Due			

#### TOWN OF READSBORO **TAX YEAR**023-2024

3RI	PAYMENT DUE
03,	/10/2024
	OWNER NAME
WATERMA	N RONALD JR
	PARCEL ID
T29X75	0.
AMOUNT	
DUE	
AMOUNT	0.00
PAID	0.00
Bal	_
Due	

( 4TH	PAYMENT I	OUE
05.	/10/2024	
C	WNER NAME	
WATERMAN	RONALD JR	
	PARCEL ID	
T29X750.		
AMOUNT		
DUE		
AMOUNT		0.00
PAID		0.00
Bal		
Due		









## TOWN OF READSBORO

## PO BOX 187

#### READSBORO VT 05350 clerk@readsborovt.org (802) 423-5405

Turn over to the new owner if you have sold this property.

PARCEL ID BILL DATE TAX YEAR ALPS020.238 07/18/2023 2023-2024

TAXES UNPAID AFTER THE DUE DATE ARE DELINQUENT. MAXIMUM INTEREST AS ALLOWED BY LAW WILL BE CHARGED IN ADDITION TO A COLLECTORS FEE OF 8%. YOUR COOPERATION IS GREATLY APPRECIATED.

Description: LAND

Location: ALPENWALD LANE

TAX BILL

WEATHERBY STEVE 9 BIRCH MILL TRL. ESSEX CT 06426

SPAN # 513-161-10331 SCL CODE: 161 TOTAL PARCEL ACRES 1.30

FOR INCOME TAX PURPOSES

EDUCATION STATE PAYMENT

TOTAL STATE PAYMENT

TOTAL NET TAX DUE

EDUCATION NET TAX DUE

TOTAL TAX

TAX SUMMARY Municipal + Education

(	ASSESSED VA	LUE				NONHOMESTEAD	
REAL		12,600				12,600	
TOTAL TAXABLE	VALUE	12,600				12,600	
GRAND LIST V	VALUES	126.00				126.00	
	MUNICIPAL T	AXES			EDUCATION	ON TAXES	$\overline{}$
TAX RATE NAME	TAX RATE	x GRAND LIST =	TAXES	TAX RATE NAME	TAX RATE	x GRAND LIST =	TAXES
Municipal Local Agreement	1.0189 0.0103	x126.00= x126.00=	128.37 1.30	NONHOMESTEAD EDUCATION	1.4391	x126.00=	181.33
				See reverse side tax rate calculat.			
				Payments T	OTAL EDU	CATION TAX	181.33

#### DETACH THE STUBS BELOW AND RETURN WITH YOUR PAYMENT

129.67

#### TOWN OF READSBORO **TAX YEAR** 023-2024

		$\overline{}$
1ST	PAYMENT	DUE `
09/1	10/2023	
(	OWNER NAM	Œ
WEATHERB	Y STEVE	
	PARCEL II	)
ALPS020.	238	
AMOUNT		
DUE		
TUOMA		0.00
PAID		0.00
Bal		
Due		

#### TOWN OF READSBORO TAX YEAR 023-2024

TOTAL MUNICIPAL TAX

MUNICIPAL STATE PAYMENT

MUNICIPAL NET TAX DUE

2NE	PAYMENT	DUE		
12/	10/2023			
	OWNER NAM	E		
WEATHER	RBY STEVE			
	PARCEL II	)		
ALPS020.238				
AMOUNT				
DUE				
TRUOMA		0.00		
PAID				
Bal				
Due				

#### TOWN OF READSBORO TAX YEAR023-2024

09/10/2023

12/10/2023

03/10/2024

05/10/2024

)
,

#### TOWN OF READSBORO **TAX YEAR** 2023-2024

311.00

4TH	I	PAYME	1T	DUE	
05	/:	10/202	4		
C	ÞΨ	NER N	ΔM	ī.	
WEATHERB	Y	STEVE			
	P	ARCEL	II	)	
ALPS020	. 2	38			
AMOUNT					
DUE					
AMOUNT				0.0	Λ
PAID				0.0	0
Bal					
Due					











## TOWN OF READSBORO

### PO BOX 187

### READSBORO VT 05350 clerk@readsborovt.org (802) 423-5405

Turn over to the new owner if you have sold this property.

PARCEL ID	BILL DATE	TAX YEAR
T14X640.	07/18/2023	2023-2024

TAXES UNPAID AFTER THE DUE DATE ARE DELINQUENT. MAXIMUM INTEREST AS ALLOWED BY LAW WILL BE CHARGED IN ADDITION TO A COLLECTORS FEE OF 8%. YOUR COOPERATION IS GREATLY APPRECIATED.

Description: LAND

Location: WEST HILL DR

TAX BILL

WEIKEL TARA L 142 LINCOLN RD

COLLEGEVILLE PA 19426-1773

 SPAN # 513-161-10796
 SCL CODE: 161

 TOTAL PARCEL ACRES
 13.00

FOR INCOME TAX PURPOSES

ASSESSED VA	ALUE	NONHOMESTEAD
REAL	41,400	41,400
TOTAL TAXABLE VALUE	41,400	41,400
GRAND LIST VALUES	414.00	414.00
MUNICIPAL T	AXES	EDUCATION TAXES

	MUNICIPAL T	AXES							EDUCATI	ON TA	ŒS		$\overline{}$
TAX RATE NAME	TAX RATE	x GRAND	LIST =	TAXES	TAX	RATE	NAME	T	AX RATE	x G	RAND L	IST =	TAXES
Municipal	1.0189		14.00=	421.83									
Local Agreement	0.0103	x41	14.00=	4.26	NONH	OMESTE	AD EDU	CATION	1.439	1	x414	4.00=	595.79
								erse side fo calculation					
						Payme	nts	TO	AL EDU	CATIO	AT NO	ζ.	595.79
					1	09/	10/202	3 EDUCAT:	ION STA	ATE P	AYMENT	ľ	
								EDUC	ATION 1	ET T	X DUE	Z	
					2	12/	10/202	3		TAX S	MMU	RY	
									Munic	ipal	+ Ed	ucati	on
	momat Mani	CIDAL M	3.7	426.09	3	03/	10/202	4	TOT	'AL TA	X		1,021.88
M	TOTAL MUNI UNICIPAL STAT			420.09				TOTAL S	STATE I	PAYME	1T		
M					4	05/	10/202		L NET T	וח צבי	TE		
	MUNICIPAL NE	T TAX D	OE.					IOIA	net 1	LAK D	) E		

#### DETACH THE STUBS BELOW AND RETURN WITH YOUR PAYMENT

## TOWN OF READSBORO TAX YEAR 023-2024

$\overline{}$		$\overline{}$
1ST	PAYMENT	DUE
09/2	10/2023	
(	OWNER NAM	Æ
WEIKEL T	ARA L	
	PARCEL II	)
T14X640.		
AMOUNT		
DUE		
AMOUNT		0.00
PAID		0.00
Bal		
Due		,

## TOWN OF READSBORO

TAX YEAR 023-2024

2NE	PAYMENT	DUE
12/	10/2023	
	OWNER NAM	E
WEIKEL	TARA L	
	PARCEL I	D
T14X640	).	
AMOUNT		
DUE		
AMOUNT		0.00
PAID		
Bal	_	
Due		

## TOWN OF READSBORO

TAX YEAR023-2024

3RI	PAYMENT DUE
03.	/10/2024
	OWNER NAME
WEIKEL	TARA L
	PARCEL ID
T14X64	0.
AMOUNT	
DUE	
AMOUNT	0.00
PAID	0.00
Bal	
Due	

## TOWN OF READSBORO

**TAX YEAR** 2023-2024

<b>4</b> TH	PAYMENT DUE
05,	/10/2024
C	WNER NAME
WEIKEL T	ARA L
	PARCEL ID
T14X640.	•
AMOUNT	
DUE	
AMOUNT	0.00
PAID	0.00
Bal	
Due	









## TOWN OF READSBORO

## PO BOX 187

### READSBORO VT 05350 clerk@readsborovt.org (802) 423-5405

Turn over to the new owner if you have sold this property.

PARCEL ID	BILL DATE	TAX YEAR
VMAN113.	07/18/2023	2023-2024

TAXES UNPAID AFTER THE DUE DATE ARE DELINQUENT. MAXIMUM INTEREST AS ALLOWED BY LAW WILL BE CHARGED IN ADDITION TO A COLLECTORS FEE OF 8%. YOUR COOPERATION IS GREATLY APPRECIATED.

Description: LAND & DWELLING

TAX BILL

Location: 6923 MAIN ST

WEINBURG CHRISTOPHER PO BOX 2071 WEST DOVER VT 05356

SCL CODE: 161 SPAN # 513-161-10469 TOTAL PARCEL ACRES 0.26

FOR INCOME TAX PURPOSES

ASSESSED V	ALUE	NONHOMESTEAD
REAL	100,600	100,600
TOTAL TAXABLE VALUE	100,600	100,600
GRAND LIST VALUES	1,006.00	1,006.00
MUNICIPAL	MAVEC	EDUCANTON MAVEC

	MUNICIPAL T	AXES						E	UCATIO	N TAXE	S	$\overline{}$
TAX RATE NAME	TAX RATE	x GRAND	LIST =	TAXES	TAX	RATE	NAME	TAX	RATE	x GRA	ND LIST =	TAXES
Municipal Local Agreement	1.0189		06.00= 06.00=	1,024.99 10.36		OMESTE	AD EDU	CATION	1.4391	2	x1,006.00=	1,447.73
								erse side for calculation				
						Payme	nts	TOTA	L EDUC	CATION	TAX	1,447.73
					1	09/	10/202	EDUCATION EDUCAT				
					2	12/	10/202	_			MMARY	
					3	03/	10/202				Educat	
	TOTAL MUNI	CIPAL T	'AX	1,035.35	J	03/.	10/202	4	TOTA	L TAX		2,483.08
M	UNICIPAL STAT	E PAYME	NT		4	05/	10/202	TOTAL SI	ATE P	YMENT	!	
	MUNICIPAL NE	TAX D	UE					TOTAL	NET T	X DUE	ł	

#### DETACH THE STUBS BELOW AND RETURN WITH YOUR PAYMENT

#### TOWN OF READSBORO **TAX YEAR** 023-2024

1ST	PAYMENT	DUE
09/1	.0/2023	
	WNER NAM	E
	CHRISTOPHE	
I	PARCEL ID	)
VMAN113.		
AMOUNT		
DUE		
AMOUNT		0.00
PAID		0.00
Bal		
Due		

#### TOWN OF READSBORO **TAX YEAR** 023-2024

$\overline{}$	
2NE	PAYMENT DUE
12/	10/2023
	OWNER NAME
WEINBU	RG CHRISTOPHER
	PARCEL ID
VMAN113	3.
AMOUNT	
DUE	
AMOUNT	0.00
PAID	0.00
Bal	
Due	

#### TOWN OF READSBORO **TAX YEAR**023-2024

	PAYMENT DUE
03,	/10/2024
	OWNER NAME
WEINBUR	G CHRISTOPHER
	PARCEL ID
VMAN11	3.
AMOUNT	
DUE	
AMOUNT	0.00
PAID	0.00
Bal	
Due	

<b>4</b> TH	PAYMENT	DUE
05,	/10/2024	
C	WNER NAM	C
WEINBURG	CHRISTOPHE	R
	PARCEL II	)
VMAN113.	,	
AMOUNT		
DUE		
AMOUNT		0.00
PAID		0.00
Bal		
Due		











## TOWN OF READSBORO

#### PO BOX 187

#### READSBORO VT 05350 clerk@readsborovt.org (802) 423-5405

Turn over to the new owner if you have sold this property.

 PARCEL ID
 BILL DATE
 TAX YEAR

 T29X175.
 07/18/2023
 2023-2024

TAXES UNPAID AFTER THE DUE DATE ARE DELINQUENT. MAXIMUM INTEREST AS ALLOWED BY LAW WILL BE CHARGED IN ADDITION TO A COLLECTORS FEE OF 8%. YOUR COOPERATION IS GREATLY APPRECIATED.

Description: LAND & DWELLING Location: 169 BAILEY HILL RD

TAX BILL

WEISS CARL B
WEISS CYNTHIA L
169 BAILEY HILL ROAD
READSBORO VT 05350

HOUSESITE TAX INFORMATION
SPAN # 513-161-10857 SCL CODE: 161
TOTAL PARCEL ACRES 10.09
HOUSESITE VALUE 235,100
HOUSESITE EDUCATION TAX 3,112.02
HOUSESITE MUNICIPAL TAX 2,419.65
HOUSESITE TOTAL TAX 5,531.67

FOR INCOME TAX PURPOSES

ASSESSED VALUE				HOMESTEA	AD	
REAL		245,200		245,200		
TOTAL TAXABLE	VALUE	245,200		245,200		
GRAND LIST V	ALUES	2,452.00		2,452.00		
TAX RATE NAME	MUNICIPAL TAX TAX RATE >	KES GRAND LIST =	TAXES	TAX RATE NAME	EDUCATION TAXES  TAX RATE ** GRAND LIST = TAX	ES_
Municipal Local Agreement	1.0189 0.0103	x2,452.00= x2,452.00=	2,498.31 25.26	See rever	ON 1.3237 x2,452.00= 3,245  rse side for education calculation information.	.71
				Payments 1 09/10/2023	TOTAL EDUCATION TAX 3,245.  EDUCATION STATE PAYMENT  EDUCATION NET TAX DUE	.71
				2 12/10/2023	TAX SUMMARY Municipal + Education	
	TOTAL MUNIC NICIPAL STATE MUNICIPAL NET	PAYMENT	2,523.57	3 03/10/2024 4 05/10/2024	TOTAL TAX 5,769.  TOTAL STATE PAYMENT  TOTAL NET TAX DUE	28

#### DETACH THE STUBS BELOW AND RETURN WITH YOUR PAYMENT

## TOWN OF READSBORO TAX YEAR 023-2024

$\overline{}$		
1ST_	PAYMENT	DUE
09/1	10/2023	
(	OWNER NAM	ΙE
WEISS CA	RL B	
	PARCEL II	)
r29X175.		
AMOUNT		
DUE		
TRUDOMA		0.00
PAID		0.00
Bal		
Due		

## TOWN OF READSBORO TAX YEAR 023-2024

2NE	PAYMENT DUE
12/	10/2023
	OWNER NAME
WEISS (	CARL B
	PARCEL ID
T29X175	5.
AMOUNT	
DUE	
TRUOMA	0.00
PAID	0.00
Bal	
Due	

## TOWN OF READSBORO TAX YEAR023-2024

3RI	PAYMENT DUE			
03,	03/10/2024			
	OWNER NAME			
WEISS C	ARL B			
	PARCEL ID			
T29X17	5.			
AMOUNT				
DUE				
AMOUNT	0.00			
PAID	0.00			
Bal				
Due				

<b>4</b> TH	PAYMENT DUE
05,	/10/2024
C	WNER NAME
WEISS CA	RL B
	PARCEL ID
T29X175.	,
TRUOMA	
DUE	
TUUOMA	0.00
PAID	0.00
Bal	
Due	









123007304

## TOWN OF READSBORO

### PO BOX 187

### READSBORO VT 05350 clerk@readsborovt.org (802) 423-5405

Turn over to the new owner if you have sold this property.

PARCEL ID	BILL DATE	TAX YEAR
VSCL201.	07/18/2023	2023-2024

TAXES UNPAID AFTER THE DUE DATE ARE DELINQUENT. MAXIMUM INTEREST AS ALLOWED BY LAW WILL BE CHARGED IN ADDITION TO A COLLECTORS FEE OF 8%. YOUR COOPERATION IS GREATLY APPRECIATED.

Description: LAND & DWELLING

TAX BILL

Location: 115 SCHOOL ST

WHEELER BILLY WHEELER ANNA PO BOX 201

READSBORO VT 05350

HOUSESITE TAX INFORMATION

SPAN # 513-161-10813 SCL CODE: 161

TOTAL PARCEL ACRES 0.13 HOUSESITE VALUE 115,600

HOUSESITE EDUCATION TAX 1,530.20 HOUSESITE MUNICIPAL TAX 1,189.76

HOUSESITE TOTAL TAX 2,719.96

FOR INCOME TAX PURPOSES

ASSESSED VALUE				HOMESTEA	AD.	
REAL		115,600		115,600		
TOTAL TAXABLE	VALUE	115,600		115,600		
GRAND LIST V	ALUES	1,156.00		1,156.00		
TAX RATE NAME	MUNICIPAL TAX TAX RATE >	KES : GRAND LIST =	TAXES	TAX RATE NAME	EDUCATION TAXES  TAX RATE x GRAND LIST = TAX	ŒS
Municipal Local Agreement	1.0189 0.0103	x1,156.00= x1,156.00=	1,177.85 11.91		ON 1.3237 x1,156.00= 1,530	).20
					TOTAL EDUCATION TAX 1,530  EDUCATION STATE PAYMENT EDUCATION NET TAX DUE	.20
				2 12/10/2023	TAX SUMMARY Municipal + Education	
	TOTAL MUNIC NICIPAL STATE MUNICIPAL NET	PAYMENT	1,189.76	3 03/10/2024 4 05/10/2024	TOTAL TAX 2,719 TOTAL STATE PAYMENT TOTAL NET TAX DUE	. 96

#### TOWN OF READSBORO **TAX YEAR** 023-2024

$\overline{}$	
1ST	PAYMENT DUE
09/	10/2023
(	OWNER NAME
WHEELER	BILLY
	PARCEL ID
VSCL201.	
AMOUNT	
DUE	
TUNOMA	0.00
PAID	0.00
Bal	
Due	

## TOWN OF READSBORO

**TAX YEAR** 023-2024

2ND	PAYMENT DUE
12/	10/2023
	OWNER NAME
WHEELER	R BILLY
	PARCEL ID
VSCL201	1.
AMOUNT	
DUE	
AMOUNT	0.00
PAID	
Bal	
Due	)

#### TOWN OF READSBORO **TAX YEAR**023-2024

3RI	PAYMENT DUE
03,	/10/2024
	OWNER NAME
WHEELER	BILLY
	PARCEL ID
VSCL20	1.
AMOUNT	
DUE	
AMOUNT	0.00
PAID	0.00
Bal	
Due	

<b>4</b> TH	PAYMENT	DUE
05,	/10/2024	
C	WNER NAM	E
WHEELER	BILLY	
	PARCEL II	)
VSCL201.	,	
AMOUNT		
DUE		
TRUOMA		0.00
PAID		0.00
Bal		•
Due		











## TOWN OF READSBORO

#### PO BOX 187

#### READSBORO VT 05350 clerk@readsborovt.org (802) 423-5405

Turn over to the new owner if you have sold this property.

PARCEL ID BILL DATE TAX YEAR T16X600. 07/18/2023 2023-2024

TAXES UNPAID AFTER THE DUE DATE ARE DELINQUENT. MAXIMUM INTEREST AS ALLOWED BY LAW WILL BE CHARGED IN ADDITION TO A COLLECTORS FEE OF 8%. YOUR COOPERATION IS GREATLY APPRECIATED.

Description: LAND & DWELLING Location: 841 SHIPPEE HILL RD

TAX BILL

SPAN # 513-161-10628 SCL CODE: 161 TOTAL PARCEL ACRES 219.50

WHEELER DAN

LAJOIE MARIE, WHEELER JULIE

172 COOK RD.

PROSPECT CT 06712

FOR INCOME TAX PURPOSES

		101: 11:00122 1131 1 01:2 0022
ASSESSED VA	LUE	NONHOMESTEAD
REAL	284,400	284,400
EXEMPTION		
LAND USE -	_ 88,700	88 <b>,</b> 700
TOTAL TAXABLE VALUE	195,700	195,700
GRAND LIST VALUES	1,957.00	1,957.00

	MUNICIPAL T.	AXES						E	DUCATI	ои т	AXES		
TAX RATE NAME	TAX RATE	x GRAND	LIST =	TAXES	TAX 1	RATE :	NAME	TA	X RATE	ж	GRANI	LIST =	TAXES
Municipal Local Agreement	1.0189 0.0103		57.00= 57.00=	1,993.96 20.16		MESTEA	D EDUC	CATION	1.439	1	x1,	957.00=	2,816.32
								rse side for calculation					
					E	Paymer	nts	TOTA	AL EDU	CAT	ION :	<b>TAX</b>	2,816.32
					1	_	0/2023	EDUCATION EDUCA!					
					2	12/1	0/2023			ľAX	SUM	MARY	
								R	funic:	ipal	1 + 1	Educati	.on
	TOTAL MUNI	CTDAT TO	λ <b>Υ</b>	2,014.12	3	03/1	0/2024	-	TOT	AL :	ΓΑΧ		4,830.44
м	UNICIPAL STA			2,011.12	4	0F /1	0 / 2 0 2 /	TOTAL S	TATE E	MYA	ENT		
<del></del>	MUNICIPAL NE				-	05/1	0/2024	TOTAL	NET I	'AX	DUE		

#### DETACH THE STUBS BELOW AND RETURN WITH YOUR PAYMENT

#### TOWN OF READSBORO **TAX YEAR** 023-2024

1ST	PAYMENT	DUE
09/2	10/2023	
(	OWNER NAM	Œ
WHEELER	DAN	
	PARCEL II	)
T16X600.		
AMOUNT		
DUE		
AMOUNT		0.00
PAID		0.00
Bal		
Due		

#### TOWN OF READSBORO **TAX YEAR** 023-2024

2NI	PAYMENT DUE
ZIIL	TAILENI DOE
12/	10/2023
	OWNER NAME
WHEELER	R DAN
	PARCEL ID
T16X600	).
AMOUNT	
DUE	
TRUOMA	0.00
PAID	0.00
Bal	
Due	

#### TOWN OF READSBORO **TAX YEAR**023-2024

/10/2024
OWNER NAME
DAN
PARCEL ID
0.
0.00
0.00
_

<b>4</b> TH	PAYMENT	DUE
05,	/10/2024	
C	WNER NAM	E
WHEELER	DAN	
	PARCEL II	)
T16X600.		
TRUOMA		
DUE		
TUUOMA		0.00
PAID		0.00
Bal		•
Due		









## TOWN OF READSBORO

#### PO BOX 187

#### READSBORO VT 05350 clerk@readsborovt.org (802) 423-5405

Turn over to the new owner if you have sold this property.

PARCEL ID BILL DATE TAX YEAR T16X150. 07/18/2023 2023-2024

TAXES UNPAID AFTER THE DUE DATE ARE DELINQUENT. MAXIMUM INTEREST AS ALLOWED BY LAW WILL BE CHARGED IN ADDITION TO A COLLECTORS FEE OF 8%. YOUR COOPERATION IS GREATLY APPRECIATED.

Description: LAND & HOUSE Location: 74 SHIPPEE HILL RD

TAX BILL

SPAN # 513-161-10814 SCL CODE: 161 TOTAL PARCEL ACRES 27.00

WHEELER DONALD I

CHOQUETTE IONA V. ( ET AL )

74 SHIPPEE RD

READSBORO VT 05350

FOR INCOME TAX PURPOSES

		TON TWOOLE TIM TONIOSED
ASSESSED VAI	LUE	NONHOMESTEAD
REAL	111,100	111,100
EXEMPTION		
LAND USE	30,300	30,300
TOTAL TAXABLE VALUE	80,800	80,800
GRAND LIST VALUES	808.00	808.00

GRAND LIST	VALUES	000.00				000.00	,
	MUNICIPAL TA	XES			EDUCATION 1	AXES	
TAX RATE NAME	TAX RATE	x GRAND LIST =	TAXES	TAX RATE NAME	TAX RATE x	GRAND LIST =	TAXES
Municipal	1.0189	x808.00=	823.25				
Local Agreement	0.0103	x808.00=	8.32	NONHOMESTEAD EDUCA	TION 1.4391	x808.00=	1,162.79
					se side for education alculation information	1.	
				Payments	TOTAL EDUCAT	ION TAX	1,162.79
				1 09/10/2023	EDUCATION STATE	PAYMENT	
					EDUCATION NET	TAX DUE	
				2 12/10/2023	TAX	SUMMARY	
					Municipa	1 + Education	on
				3 03/10/2024	TOTAL		1,994.36
	TOTAL MUNI	CIPAL TAX	831.57		TOTAL STATE PAYM	TENTIN.	,
M	UNICIPAL STAT	E PAYMENT		4 05/10/2024	TOTAL STATE PAIM	IEM T	
	MUNICIPAL NE	T TAX DUE			TOTAL NET TAX	DUE	
				1			

#### DETACH THE STUBS BELOW AND RETURN WITH YOUR PAYMENT

#### TOWN OF READSBORO **TAX YEAR** 023-2024

1ST	PAYMENT	DUE
09/	10/2023	
(	OWNER NAM	Æ
WHEELER	DONALD I	
	PARCEL I	D
T16X150.		
AMOUNT		
DUE		
AMOUNT		0.00
PAID		0.00
Bal		
Due		,

## TOWN OF READSBORO

**TAX YEAR** 023-2024

2NE	PAYMENT DUE				
12/10/2023					
	OWNER NAME				
WHEELER	R DONALD I				
	PARCEL ID				
T16X150.					
AMOUNT					
DUE					
TRUOMA	0.00				
PAID	0.00				
Bal	_				
Due					

## TOWN OF READSBORO

**TAX YEAR**023-2024

3RI	PAYME	INT	DUE	`
03.	/10/202	24		
	OWNER	NAM	Œ	
WHEELER	DONALD	I		
	PARCE:	LI	D	
T16X15	0.			
AMOUNT				
DUE				
AMOUNT			0.00	
PAID			0.00	
Bal				
Due				J

4TH	PAYM	ENT	DUE
05	/10/20	24	
0	WNER	NAMI	C
WHEELER	DONALD	I	
	PARCE	L II	
T16X150			
AMOUNT			
DUE			
AMOUNT			0.00
PAID			0.00
Bal			
Due			







## TOWN OF READSBORO

#### PO BOX 187

#### READSBORO VT 05350 clerk@readsborovt.org (802) 423-5405

Turn over to the new owner if you have sold this property.

PARCEL ID BILL DATE TAX YEAR VEMN508. 07/18/2023 2023-2024

TAXES UNPAID AFTER THE DUE DATE ARE DELINQUENT. MAXIMUM INTEREST AS ALLOWED BY LAW WILL BE CHARGED IN ADDITION TO A COLLECTORS FEE OF 8%. YOUR COOPERATION IS GREATLY APPRECIATED.

Description: LAND & DWELLING Location: 98 EAST MAIN ST

TAX BILL

WHEELER WILLIAM & KAREN

PO BOX 185

READSBORO VT 05350

HOUSESITE TAX INFORMATION SPAN # 513-161-10816 SCL CODE: 161

TOTAL PARCEL ACRES 0.75 HOUSESITE VALUE 86,600

HOUSESITE EDUCATION TAX 1,146.32 HOUSESITE MUNICIPAL TAX 891.28

HOUSESITE TOTAL TAX 2,037.60 FOR INCOME TAX PURPOSES

		1 31: 11:03111	
ASSESSED VA	LUE	HOMESTEAD	
REAL	86,600	86,600	
TOTAL TAXABLE VALUE	86,600	86,600	
GRAND LIST VALUES	866.00	866.00	
MINITOTOXI T	X V T C	EDUCATION	サスマセク ・

	MUNICIPAL T	AXES					EDUCATION TAXES
TAX RATE NAME	TAX RATE	x GRAND	LIST =	TAXES	TAX RAT	E NAME	TAX RATE $\times$ GRAND LIST = TAXES
Municipal Local Agreement	1.0189 0.0103		66.00= 66.00=	882.36 8.92	HOMESTEA	D EDUCAT	TION 1.3237 x866.00= 1,146.3
							verse side for education e calculation information.
					Pav	ments	TOTAL EDUCATION TAX 1,146.3
						9/10/202	EDUCATION STATE PAYMENT EDUCATION NET TAX DUE
					2 1	2/10/202	TAX SUMMARY Municipal + Education
	TOTAL MUNI	CIPAL T	'AX	891.28		3/10/202	-
М	UNICIPAL STAT MUNICIPAL NE				4 0	5/10/202	TOTAL STATE PAYMENT TOTAL NET TAX DUE

#### DETACH THE STUBS BELOW AND RETURN WITH YOUR PAYMENT

TOWN OF READSBORO **TAX YEAR** 023-2024

1ST	PAYMENT DUE		
09/1	10/2023		
(	OWNER NAME		
WHEELER	WILLIAM & KAREN		
	PARCEL ID		
VEMN508.			
AMOUNT			
DUE			
AMOUNT	0.00		
PAID	0.00		
Bal			
Due			

TOWN OF READSBORO

TAX YEAR 023-2024

2ND	PAYMENT DUE
12/	10/2023
	OWNER NAME
WHEELER	R WILLIAM & KAREN
	PARCEL ID
VEMN508	3.
AMOUNT	
DUE	
TRUDOMA	0.00
PAID	
Bal	
Due	

TOWN OF READSBORO **TAX YEAR**023-2024

( 3RI	PAYMENT DUE			
03.	03/10/2024			
	OWNER NAME			
WHEELER	WHEELER WILLIAM & KAREN			
	PARCEL ID			
VEMN50	VEMN508.			
AMOUNT				
DUE				
AMOUNT	0.00			
PAID	0.00			
Bal				
Due				

4TH PAYMENT DUE	
05/10/2024	
OWNER NAME	
WHEELER	WILLIAM & KAREN
PARCEL ID	
VEMN508.	
AMOUNT	
DUE	
AMOUNT	0.00
PAID	0.00
Bal	
Due	











# TOWN OF READSBORO

#### PO BOX 187

### READSBORO VT 05350 clerk@readsborovt.org (802) 423-5405

Turn over to the new owner if you have sold this property.

4,007.70

PARCEL ID BILL DATE TAX YEAR T01X590. 07/18/2023 2023-2024

TAXES UNPAID AFTER THE DUE DATE ARE DELINQUENT. MAXIMUM INTEREST AS ALLOWED BY LAW WILL BE CHARGED IN ADDITION TO A COLLECTORS FEE OF 8%. YOUR COOPERATION IS GREATLY APPRECIATED.

HOUSESITE MUNICIPAL TAX

Description: LAND & DWELLING Location: 1011 POTTER HILL RD

TAX BILL

WHITMAN JOHN JR TRUSTEE WHITMAN VIRGINIA TRUSTEE

TOTAL MUNICIPAL TAX

MUNICIPAL STATE PAYMENT

MUNICIPAL NET TAX DUE

JOHN G & VIRGINIA A WHITMAN LIV TRUSTS

PO BOX 177

READSBORO VT 05350

HOUSESITE TAX INFORMATION

SCL CODE: 161 SPAN # 513-161-10820

341.24 TOTAL PARCEL ACRES

HOUSESITE VALUE 389,400

HOUSESITE EDUCATION TAX 5,154.49

HOUSESITE TOTAL TAX 9,162.19

FOR INCOME TAX PURPOSES

EDUCATION NET TAX DUE

TOTAL STATE PAYMENT

TOTAL NET TAX DUE

TOTAL TAX

TAX SUMMARY Municipal + Education

					FOR I	INCOME 1	AA FURFUSES	
	ASSESSED VA	LUE		HOMESTEA	D.			
REAL		686,100		686,100				
EXEMPTION								
LAND USE	<del>-</del> .	_ 191,600		191,600				
TOTAL TAXABLE	VALUE	494,500		494,500				
GRAND LIST	VALUES	4,945.00		4,945.00				
	MUNICIPAL TA	AXES			El	UCATION	TAXES	
TAX RATE NAME	TAX RATE	x GRAND LIST =	TAXES	TAX RATE NAME	TAX	RATE x	GRAND LIST =	TAXES
Municipal Local Agreement	1.0189 0.0103	x4,945.00= x4,945.00=	5,038.45 50.93	HOMESTEAD EDUCATION	N	1.3237	x4,945.00=	6,545.70
					se side for alculation :			
				Payments	TOTA	L EDUCA	TION TAX	6,545.70
				1 09/10/2023	EDUCATIO	N STATE	PAYMENT	

#### DETACH THE STUBS BELOW AND RETURN WITH YOUR PAYMENT

5,089.38

TOWN OF READSBORO TAX YEAR 023-2024

1ST PAYMENT DUE 09/10/2023 OWNER NAME WHITMAN JOHN JR TRUSTEE PARCEL ID T01X590. TUUOMA DUE THUOMA 0.54 PAID Bal Due

TOWN OF READSBORO

TAX YEAR 023-2024

2ND PAYMENT DUE 12/10/2023 OWNER NAME WHITMAN JOHN JR TRUSTEE PARCEL ID T01X590. AMOUNT DUE THUUMA 0.00 PAID Bal Due

TOWN OF READSBORO TAX YEAR023-2024

12/10/2023

03/10/2024

05/10/2024

3RD PAYMENT DUE 03/10/2024 OWNER NAME WHITMAN JOHN JR TRUSTEE PARCEL ID T01X590. AMOUNT DUE AMOUNT 0.00 PAID Bal Due

TOWN OF READSBORO **TAX YEAR** 2023-2024

11,635.08

4TH	PAYMENT DUE		
05,	/10/2024		
C	WNER NAME		
WHITMAN	JOHN JR TRUSTEE		
	PARCEL ID		
T01X590.			
AMOUNT			
DUE			
AMOUNT	0.00		
PAID	0.00		
Bal			
Due			











# TOWN OF READSBORO

#### PO BOX 187

#### READSBORO VT 05350 clerk@readsborovt.org (802) 423-5405

Turn over to the new owner if you have sold this property.

PARCEL ID BILL DATE TAX YEAR T01X010. 07/18/2023 2023-2024

TAXES UNPAID AFTER THE DUE DATE ARE DELINQUENT. MAXIMUM INTEREST AS ALLOWED BY LAW WILL BE CHARGED IN ADDITION TO A COLLECTORS FEE OF 8%. YOUR COOPERATION IS GREATLY APPRECIATED.

Description: LAND & DWELLING Location: 6467 VT ROUTE 100

TAX BILL

WILBER NORMAN D III 6467 VT ROUTE 100 READSBORO VT 05350

HOUSESITE TAX INFORMATION SPAN # 513-161-10822 SCL CODE: 161 TOTAL PARCEL ACRES 5.00 HOUSESITE VALUE 98,200 HOUSESITE EDUCATION TAX 1,299.87 HOUSESITE MUNICIPAL TAX 1,010.67 HOUSESITE TOTAL TAX 2,310.54

FOR INCOME TAX PURPOSES

	SSESSED VAL	UE		HOMESTE	AD
REAL		105,700		105,700	
TOTAL TAXABLE	VALUE	105,700		105,700	
GRAND LIST V	ALUES	1,057.00		1,057.00	
TAX RATE NAME	MUNICIPAL TAX	KES GRAND LIST =	TAXES	TAX RATE NAME	EDUCATION TAXES  TAX RATE * GRAND LIST = TAXES
Municipal Local Agreement	1.0189 0.0103	x1,057.00= x1,057.00=	1,076.96 10.89	HOMESTEAD EDUCATION	ON 1.3237 x1,057.00= 1,399.15
					rse side for education calculation information.
				Payments	TOTAL EDUCATION TAX 1,399.15
				1 09/10/2023	EDUCATION STATE PAYMENT EDUCATION NET TAX DUE
				2 12/10/2023	TAX SUMMARY Municipal + Education
	TOTAL MUNIC	CIPAL TAX	1,087.85	3 03/10/2024	TOTAL TAX 2,487.00
	NICIPAL STATI MUNICIPAL NET			4 05/10/2024	TOTAL STATE PAYMENT TOTAL NET TAX DUE

#### TOWN OF READSBORO **TAX YEAR** 023-2024

_						
1ST	PAYMENT DUE					
09/	09/10/2023					
(	OWNER NAME					
WILBER N	ORMAN D III					
	PARCEL ID					
T01X010.						
AMOUNT						
DUE						
TUNOMA	0.00					
PAID	0.00					
Bal						
Due						

# TOWN OF READSBORO

**TAX YEAR** 023-2024

2ND	PAYMENT DUE					
12/	12/10/2023					
	OWNER NAME					
WILBER	NORMAN D III					
	PARCEL ID					
T01X010.						
AMOUNT						
DUE						
AMOUNT	0.00					
PAID	0.00					
Bal						
Due						

#### TOWN OF READSBORO **TAX YEAR**023-2024

3RI	PAYMENT DUE		
03.	/10/2024		
	OWNER NAME		
WILBER	NORMAN D III		
	PARCEL ID		
T01X010.			
AMOUNT			
DUE			
AMOUNT	0.00		
PAID	0.00		
Bal			
Due			

4TH	PAYMENT DUE				
05.	05/10/2024				
C	WNER NAME				
WILBER N	ORMAN D III				
	PARCEL ID				
T01X010.					
AMOUNT					
DUE					
AMOUNT	0.00				
PAID	0.00				
Bal					
Due					











# TOWN OF READSBORO

## PO BOX 187

### READSBORO VT 05350 clerk@readsborovt.org (802) 423-5405

Turn over to the new owner if you have sold this property.

PARCEL ID	BILL DATE	TAX YEAR
T03X550.	07/18/2023	2023-2024

SHERMAN CT 06784

TAXES UNPAID AFTER THE DUE DATE ARE DELINQUENT. MAXIMUM INTEREST AS ALLOWED BY LAW WILL BE CHARGED IN ADDITION TO A COLLECTORS FEE OF 8%. YOUR COOPERATION IS GREATLY APPRECIATED.

Description: LAND & CAMP Location: 1325 VT ROUTE 8

TAX BILL

WILKINS JACOB
WILKINS ADAM
7 HILLSIDE DRIVE

 SPAN # 513-161-10624
 SCL CODE: 161

 TOTAL PARCEL ACRES
 1.00

FOR INCOME TAX PURPOSES

ASSESSED VA	ALUE	NONHOMESTEAD
REAL	26 <b>,</b> 500	26,500
TOTAL TAXABLE VALUE	26,500	26,500
GRAND LIST VALUES	265.00	265.00
MUNICIPAL T	AXES	EDUCATION TAXES

$\succeq$	MUNICIPAL TAX	ES				EDUCATION TAXES	$\overline{}$
TAX RATE NAME		GRAND LIST =	TAXES	TAX RATE	NAME		TAXES
Municipal Local Agreement	1.0189 0.0103	x265.00= x265.00=	269.99 2.73	NONHOMESTI	EAD EDU	UCATION 1.4391 x265.00=	381.36
						verse side for education e calculation information.	
				Paymo	ents	TOTAL EDUCATION TAX	381.36
				1 09/	10/202	EDUCATION STATE PAYMENT EDUCATION NET TAX DUE	
				2 12/	10/202	TAX SUMMARY	
						Municipal + Education	
	TOTAL MUNIC	IPAL TAX	272.72	3 03/	10/202	TOTAL TAX	654.08
MU	NICIPAL STATE			4 05/	10/202	TOTAL STATE PAYMENT	
	MUNICIPAL NET	TAX DUE		,	.,	TOTAL NET TAX DUE	

#### DETACH THE STUBS BELOW AND RETURN WITH YOUR PAYMENT

# TOWN OF READSBORO TAX YEAR 023-2024

1ST	PAYMENT	DUE
09/1	10/2023	
(	OWNER NAM	Œ
WILKINS	JACOB	
]	PARCEL II	D
T03X550.		
AMOUNT		
DUE		
TRUOMA		0.00
PAID		0.00
Bal		
Due		

# TOWN OF READSBORO TAX YEAR 023-2024

$\overline{}$						
2NE	PAYMENT DUE					
12/	12/10/2023					
	OWNER NAME					
WILKINS	S JACOB					
	PARCEL ID					
T03X550	т03х550.					
AMOUNT						
DUE						
AMOUNT	0.00					
PAID						
Bal						
Due						

# TOWN OF READSBORO TAX YEAR023-2024

3RI	PAYMENT DUE
03.	/10/2024
	OWNER NAME
WILKINS	JACOB
	PARCEL ID
T03X55	0.
AMOUNT	
DUE	
AMOUNT	0.00
PAID	0.00
Bal	
Due	

( 4TH	PAYME	NT DUE			
05/10/2024					
	WNER N	AME			
WILKINS	JACOB				
	PARCEL	ID			
T03X550					
AMOUNT					
DUE					
AMOUNT		0.00			
PAID		0.00			
Bal					
Due					









# TOWN OF READSBORO

### PO BOX 187

### READSBORO VT 05350 clerk@readsborovt.org (802) 423-5405

Turn over to the new owner if you have sold this property.

PARCEL ID	BILL DATE	TAX YEAR
T15X150.	07/18/2023	2023-2024

TAXES UNPAID AFTER THE DUE DATE ARE DELINQUENT. MAXIMUM INTEREST AS ALLOWED BY LAW WILL BE CHARGED IN ADDITION TO A COLLECTORS FEE OF 8%. YOUR COOPERATION IS GREATLY APPRECIATED.

Description: LAND & DWELLING

TAX BILL

Location: 30 LEE RD

WINSLOW PAUL 338 WESTCHESTER ROAD COLCHESTER CT 06415 
 SPAN # 513-161-10827
 SCL CODE: 161

 TOTAL PARCEL ACRES
 0.98

FOR INCOME TAX PURPOSES

ASSESSED VA	LUE		NONHOMESTEAD
REAL	94,800		94,800
TOTAL TAXABLE VALUE	94,800		94,800
GRAND LIST VALUES	948.00		948.00
MUNICIPAL TA	XES	EDUC	ATION TAXES

$\succeq$	MUNICIPAL T	AXES							EDU	CATIO	TAXE	s	
TAX RATE NAME	TAX RATE	x GRAND	LIST =	TAXES	TAX	RATE	NAME		TAX			ND LIST	= TAXES
Municipal Local Agreement	1.0189 0.0103		48.00= 48.00=	965.89 9.76		OMESTE	AD EDU	UCATION	-	1.4391		x948.00	= 1,364.2
								verse side e calculat:					
						Payme	nts	T	COTAL	EDUC	ATION	TAX	1,364.2
					1	09/	10/202			STAT			
					2	12/	10/202	23		Įψ	AX SU	JMMARY	
									Mu	nici	pal H	- Educa	ation
	TOTAL MUNI	CIPAL T	'AX	975.65	3	03/	10/202	24		TOTA	L TAX	:	2,339.92
м	UNICIPAL STAT				4	05/	10/202	TOTAL	L STA	TE PA	YMENT		
	MUNICIPAL NE	TAX D	UE						CAL N	ET TA	X DUE		

#### DETACH THE STUBS BELOW AND RETURN WITH YOUR PAYMENT

# TOWN OF READSBORO TAX YEAR 023-2024

1ST PAYMENT DUE

09/10/2023

OWNER NAME

WINSLOW PAUL

PARCEL ID

T15X150.

AMOUNT
DUE

AMOUNT
PAID

Bal
Due

# TOWN OF READSBORO TAX YEAR 023-2024

2ND PAYMENT DUE

12/10/2023

OWNER NAME

WINSLOW PAUL

PARCEL ID

T15X150.

AMOUNT
DUE

AMOUNT
PAID

Bal

# TOWN OF READSBORO TAX YEAR023-2024

3RD PAYMENT DUE

03/10/2024

OWNER NAME

WINSLOW PAUL

PARCEL ID

T15X150.

AMOUNT
DUE

AMOUNT
PAID

Bal
Due

# TOWN OF READSBORO TAX YEAR 2023-2024

<b>4</b> TH	PAYMENT	DUE `
05,	/10/2024	
C	WNER NAM	E
WINSLOW	PAUL	
	PARCEL II	D
T15X150.	,	
TRUOMA		
DUE		
TRUOMA		0.00
PAID		0.00
Bal		
Due		





Due







# TOWN OF READSBORO

### PO BOX 187

### READSBORO VT 05350 clerk@readsborovt.org (802) 423-5405

Turn over to the new owner if you have sold this property.

PARCEL ID BILL DATE TAX YEAR T04X690. 07/18/2023 2023-2024

TAXES UNPAID AFTER THE DUE DATE ARE DELINQUENT. MAXIMUM INTEREST AS ALLOWED BY LAW WILL BE CHARGED IN ADDITION TO A COLLECTORS FEE OF 8%. YOUR COOPERATION IS GREATLY APPRECIATED.

Description: LAND & CAMP Location: 2136 HOWE POND RD

TAX BILL

WOLF NICHOLAS D LEFORT NICHOLAS E WHITE THOMAS

278 WRIGHTS MILL RD COVENTRY CT 06238

TOTAL MUNICIPAL TAX

MUNICIPAL STATE PAYMENT

SCL CODE: 161 SPAN # 513-161-10819 TOTAL PARCEL ACRES 7.26

FOR INCOME TAX PURPOSES

1	ASSESSED VA	LUE				NONHOMESTEAD	
REAL		50,800				50,800	
TOTAL TAXABLE	VALUE	50,800				50,800	
GRAND LIST V	/ALUES	508.00				508.00	
	MUNICIPAL T	AXES			EDUCATIO	N TAXES	$\overline{}$
TAX RATE NAME	TAX RATE	x GRAND LIST =	TAXES	TAX RATE NAME	TAX RATE	x GRAND LIST =	TAXES
Municipal Local Agreement	1.0189 0.0103	x508.00= x508.00=	517.59 5.23	NONHOMESTEAD EDUCATION	1.4391	x508.00=	731.06
				See reverse side tax rate calculat.			
				Payments T	OTAL EDUC	CATION TAX	731.06

EDUCATION STATE PAYMENT 09/10/2023 EDUCATION NET TAX DUE 12/10/2023 TAX SUMMARY

TOTAL TAX TOTAL STATE PAYMENT 05/10/2024

TOTAL NET TAX DUE MUNICIPAL NET TAX DUE DETACH THE STUBS BELOW AND RETURN WITH YOUR PAYMENT

522.82

03/10/2024

#### TOWN OF READSBORO TAX YEAR 023-2024

1ST PAYMENT DUE 09/10/2023 OWNER NAME WOLF NICHOLAS D PARCEL ID T04X690. TUUOMA DUE TUUOMA 0.00 PAID Bal Due

# TOWN OF READSBORO

**TAX YEAR** 023-2024

2NE	PAYMENT DUE						
12/	12/10/2023						
	OWNER NAME						
WOLF	NICHOLAS D						
	PARCEL ID						
T04X690	).						
AMOUNT							
DUE							
AMOUNT	0.00						
PAID							
Bal							
Due							

# TOWN OF READSBORO

**TAX YEAR**023-2024

•						
PAYMENT DUE						
03/10/2024						
OWNER NAME						
NICHOLAS D						
PARCEL ID						
0.						
0.00						
0.00						

#### TOWN OF READSBORO **TAX YEAR** 2023-2024

1,253.88

Municipal + Education

<b>4</b> TH	PAYMENT	DUE \					
05,	05/10/2024						
C	WNER NAM	E					
WOLF N	ICHOLAS D						
	PARCEL II	)					
T04X690.	,						
AMOUNT							
DUE							
AMOUNT		0.00					
PAID		0.00					
Bal							
Due							









# TOWN OF READSBORO

#### PO BOX 187

#### READSBORO VT 05350 clerk@readsborovt.org (802) 423-5405

Turn over to the new owner if you have sold this property.

3,581.08

BILL DATE | TAX YEAR PARCEL ID ALPS010.018 07/18/2023 2023-2024

TAXES UNPAID AFTER THE DUE DATE ARE DELINQUENT. MAXIMUM INTEREST AS ALLOWED BY LAW WILL BE CHARGED IN ADDITION TO A COLLECTORS FEE OF 8%. YOUR COOPERATION IS GREATLY APPRECIATED.

Description: LAND & DWELLING Location: 735 ALPENDORF AVE

TAX BILL

WOOD RHONDA A 735 ALPENDORF AVE READSBORO VT 05350

HOUSESITE TAX INFORMATION SPAN # 513-161-10830 SCL CODE: 161 TOTAL PARCEL ACRES 1.03 HOUSESITE VALUE 152,200 HOUSESITE EDUCATION TAX 2,014.67 HOUSESITE MUNICIPAL TAX 1,566.41 HOUSESITE TOTAL TAX

FOR INCOME TAX PURPOSES

	ASSESSED VA	LUE			HOMESTEA	D			
REAL		152,200		-	152,200				
TOTAL TAXABLE	VALUE	152,200			152 <b>,</b> 200				
GRAND LIST	VALUES	1,522.00		1,	,522.00				
TAX RATE NAME	MUNICIPAL TAX RATE	XES x GRAND LIST =	TAXES	TAX	RATE NAME		EDUCATION TAX RATE	ON TAXES  * GRAND LIST =	= TAXES
Municipal Local Agreement	1.0189 0.0103	x1,522.00= x1,522.00=	1,550.73 15.68	HOMES	STEAD EDUCATIO	N	1.3237	x1,522.00=	2,014.67
					See rever tax rate c		for educat on informa		
					Payments	T <b>T</b> (	OTAL EDU	CATION TAX	2,014.67
				1	09/10/2023			TE PAYMENT ET TAX DUE	
				2	12/10/2023			AX SUMMARY pal + Educat	ion
	TOTAL MUNI		1,566.41	3	03/10/2024	попат		AL TAX	3,581.08
M	MUNICIPAL STAT			4	05/10/2024		STATE P		

#### DETACH THE STUBS BELOW AND RETURN WITH YOUR PAYMENT

#### TOWN OF READSBORO **TAX YEAR** 023-2024

1ST	PAYMENT	DUE
09/1	10/2023	
(	OWNER NAM	Œ
WOOD RH	ONDA A	
	PARCEL II	)
ALPS010.	018	
AMOUNT		
DUE		
AMOUNT		0.00
PAID		0.00
Bal		
Due		

#### TOWN OF READSBORO TAX YEAR 023-2024

2NE	PAYMENT	DUE				
12/	10/2023					
	OWNER NAM	Œ				
WOOD I	RHONDA A					
	PARCEL I	D				
ALPS010.018						
AMOUNT						
DUE						
TRUOMA		0.00				
PAID						
Bal						
Due						

#### TOWN OF READSBORO TAX YEAR023-2024

3RI	PAYMENT DUE
03.	/10/2024
	OWNER NAME
WOOD R	HONDA A
	PARCEL ID
ALPS01	0.018
AMOUNT	
DUE	
AMOUNT	0.00
PAID	0.00
Bal	
Due	

<b>4</b> TH	PAYMENT DUE								
05/10/2024									
OWNER NAME									
WOOD RH	ONDA A								
	PARCEL ID								
ALPS010.	.018								
TRUOMA									
DUE									
AMOUNT	0.00								
PAID	0.00								
Bal									
Due									











# TOWN OF READSBORO

### PO BOX 187

### READSBORO VT 05350 clerk@readsborovt.org (802) 423-5405

Turn over to the new owner if you have sold this property.

/18/2023 2	2023-2024
	/18/2023 2

TAXES UNPAID AFTER THE DUE DATE ARE DELINQUENT. MAXIMUM INTEREST AS ALLOWED BY LAW WILL BE CHARGED IN ADDITION TO A COLLECTORS FEE OF 8%. YOUR COOPERATION IS GREATLY APPRECIATED.

Description: LAND & DWELLING

TAX BILL

Location: 103 HEARTWELLVILLE VIEW DR

WOOD JASON M
MILLER KRYSTINA
103 HEARTWELLVILLE VIEW RD
READSBORO VT 05350

 SPAN # 513-161-10623
 SCL CODE: 161

 TOTAL PARCEL ACRES
 1.20

FOR INCOME TAX PURPOSES

ASSESSE	O VALUE	NONHOMESTEAD
REAL	167,900	167,900
TOTAL TAXABLE VALUE	167,900	167,900
GRAND LIST VALUES	1,679.00	1,679.00

MUNICIPAL TAXES								701	TICAMITO	NT MAVE		$\overline{}$
TAX RATE NAME TAX RATE x GRAND LIST = TAXES						EDUCATION TAXES TAX RATE NAME TAX RATE x GRAND LIST = TAX						= TAXES
TAX KATE NAME	IAA KAIE	X GRAND	шы –	IAVES	IAV	KAIE	INFAIRE	IAA	KAIE	X GRAI	ND LIST -	- IANES
Municipal	1.0189		79.00=	1,710.74								
Local Agreement	0.0103	x1,6	79.00=	17.29	NONH	OMESTE.	AD EDU	JCATION	1.4391	X.	1,679.00=	2,416.25
						Se	ee rev	erse side for	educati	on		
						ta	x rate	calculation	informat	ion.		
						Payme	nts	TOTA	L EDUC	CATION	TAX	2,416.25
					1	09/	10/202	EDUCATIO	N STAT	re pay	MENT	
								EDUCAT	ION NE	TAX	DUE	
					2	12/	10/202	3	J.	AY CIT	MMARY	
					_	12,	10,202					
					2	02/	10/000		unici	paı +	Educat	ion
	MOMBT MINIT	CIDAI M	7 V	1,728.03	3	03/.	10/202	:4	TOTA	L TAX		4,144.28
	TOTAL MUNI			1,720.03				TOTAL ST	ATE PA	AYMENT		
M	UNICIPAL STAT				4	05/	10/202	2.4				
	MUNICIPAL NE	TAX D	UE					TOTAL	NET TA	XX DUE		

#### DETACH THE STUBS BELOW AND RETURN WITH YOUR PAYMENT

# TOWN OF READSBORO TAX YEAR 023-2024

		_						
1ST	PAYMENT	DI	JE					
09/1	10/2023							
OWNER NAME								
WOOD JASON M								
	PARCEL ID							
ALPS080.080								
AMOUNT								
DUE								
AMOUNT			0.00					
PAID								
Bal								
Due								

# TOWN OF READSBORO TAX YEAR 023-2024

2NE	PAYMENT DUE								
12/10/2023									
	OWNER NAME								
WOOD JA	ASON M								
	PARCEL ID								
ALPS080	0.080								
AMOUNT									
DUE									
TUUOMA	0.00								
PAID	0.00								
Bal									
Due									

# TOWN OF READSBORO TAX YEAR023-2024

3RI	PAYMENT DUE
03,	/10/2024
	OWNER NAME
WOOD JA	SON M
	PARCEL ID
ALPS08	0.080
AMOUNT	
DUE	
AMOUNT	0.00
PAID	0.00
Bal	
Due	

4TH	PAY	MENT	DUE	`
05	/10/2	024		
C	WNER	NAM	E	
WOOD JAS	ON M			
	PARCI	EL II	)	
ALPS080	.080			
AMOUNT				
DUE				
AMOUNT			0.00	
PAID			0.00	
Bal				
Due				
				_











# TOWN OF READSBORO

### PO BOX 187

### READSBORO VT 05350 clerk@readsborovt.org (802) 423-5405

Turn over to the new owner if you have sold this property.

 PARCEL ID
 BILL DATE
 TAX YEAR

 T19X150.
 07/18/2023
 2023-2024

TAXES UNPAID AFTER THE DUE DATE ARE DELINQUENT. MAXIMUM INTEREST AS ALLOWED BY LAW WILL BE CHARGED IN ADDITION TO A COLLECTORS FEE OF 8%. YOUR COOPERATION IS GREATLY APPRECIATED.

Description: LAND & DWELLING Location: 87 WILEY MOUNTAIN DR

TAX BILL

WOODWORTH SANDRA
NICHOLS JOHN P
87 WILEY MTN DR
READSBORO VT 05350

 SPAN # 513-161-10595
 SCL CODE: 161

 TOTAL PARCEL ACRES
 28.83

FOR INCOME TAX PURPOSES

ALUE	NONHOMESTEAD
238,700	238,700
238, 700	238,700
2,387.00	2,387.00
	238,700

MUNICIPAL TAXES							•	EDU	UCATIO	N TAXE	S	
TAX RATE NAME	TAX RATE	x GRAND	LIST =	TAXES	TAX	RATE	NAME	TAX	RATE	x GRA	ND LIST	= TAXES
Municipal	1.0189	x2,3	87.00=	2,432.08								
Local Agreement	0.0103	x2,3	87.00=	24.59	NONH	OMESTE	AD EDU	JCATION	1.4391	2	2,387.00=	3,435.13
								erse side for e calculation is				
						Payme	ents	TOTAL	EDUC	CATION	TAX	3,435.13
					1	09/	10/202	3 EDUCATION	STA:	re pay	MENT	
								EDUCATI	ON NE	ET TAX	DUE	
					2	12/	10/202	3	11	AX SU	MMARY	
								Mι	ınici	pal +	Educa	tion
				0.456.67	3	03/	10/202	4	TOTA	L TAX	:	5,891.80
	TOTAL MUNI			2,456.67				TOTAL ST	<b>∆тг</b> : Р2	AYMENT	,	
M	UNICIPAL STA				4	05/	10/202	4				
	MUNICIPAL NE	TAX D	UE					TOTAL N	NET TA	AX DUE	ì	

#### DETACH THE STUBS BELOW AND RETURN WITH YOUR PAYMENT

# TOWN OF READSBORO TAX YEAR 023-2024

1ST	PAYMENT	DUE							
09/1	10/2023								
OWNER NAME									
WOODWORT	H SANDRA								
	PARCEL II	)							
T19X150.									
AMOUNT									
DUE									
TUNOMA		0.00							
PAID		0.00							
Bal									
Due									

# TOWN OF READSBORO TAX YEAR 023-2024

2NE	PAYMENT DUE								
12/10/2023									
OWNER NAME									
WOODWORTH SANDRA									
	PARCEL ID								
T19X150	).								
AMOUNT									
DUE									
AMOUNT	0.00								
PAID									
Bal									
Due									

# TOWN OF READSBORO TAX YEAR023-2024

3RI	PAYMENT DUE
03,	/10/2024
	OWNER NAME
WOODWOR	TH SANDRA
	PARCEL ID
T19X15	0.
AMOUNT	
DUE	
AMOUNT	0.00
PAID	0.00
Bal	
Due	

<b>4</b> TH	PAYMENT	DUE `							
05/10/2024									
OWNER NAME									
WOODWORT	H SANDRA								
	PARCEL II	)							
T19X150.									
TRUOMA									
DUE									
AMOUNT		0.00							
PAID		0.00							
Bal									
Due									









# TOWN OF READSBORO

# PO BOX 187

### READSBORO VT 05350 clerk@readsborovt.org (802) 423-5405

Turn over to the new owner if you have sold this property.

 PARCEL ID
 BILL DATE
 TAX YEAR

 T26X150.
 07/18/2023
 2023-2024

TAXES UNPAID AFTER THE DUE DATE ARE DELINQUENT. MAXIMUM INTEREST AS ALLOWED BY LAW WILL BE CHARGED IN ADDITION TO A COLLECTORS FEE OF 8%. YOUR COOPERATION IS GREATLY APPRECIATED.

Description: LAND & CAMP

TAX BILL

Location: 191 FREEZING HOLE DR

WOOLEY RAYMOND R & DEBRA

25 CRANDALL ST ADAMS MA 01220 

 SPAN # 513-161-10832
 SCL CODE: 161

 TOTAL PARCEL ACRES
 10.10

FOR INCOME TAX PURPOSES

ASSESSED VA	LUE	NONHOMESTEAD
REAL	76,100	76,100
TOTAL TAXABLE VALUE	76,100	76,100
GRAND LIST VALUES	761.00	761.00
MUNICIPAL T	AXES	EDUCATION TAXES
man pame wave — man pame	- CD 110D T T CM	#3.17.5 #3.17.5 #3.17.5 #3.17.5 #3.17.5 #3.17.5 #3.17.5 #3.17.5 #3.17.5 #3.17.5 #3.17.5 #3.17.5 #3.17.5 #3.17.5

	MUNICIPAL TAXES						EDUCATION TAXES							
TAX RATE NAME	TAX RATE	x GRAND	LIST =	TAXES	TAX	RATE	NAME		TAX	RATE	x GR	AND LIS	T =	TAXES
Municipal Local Agreement	1.0189 0.0103		61.00= 61.00=	775.36 7.84		OMESTE	AD EDU	CATION		1.4391		x761.0	0=	1,095.16
								erse side calculat						
						Payme	nts		IATO	EDUC	ATIO	XAT N		1,095.16
					1	09/	10/202	J		N STAT				
					2	12/	10/202	3	Mī			JMMARY + Educ		<b></b>
	TOTAL MUNI	CIPAL T	AX	783.20	3	03/	10/202	4			L TAX			1,878.36
м	UNICIPAL STAT	TE PAYME	NT		4	05/	10/202	TOTAI	L ST	ATE PA	YMEN	T		
	MUNICIPAL NE	TAX D	JE						CAL 1	NET TA	X DU	E		

#### DETACH THE STUBS BELOW AND RETURN WITH YOUR PAYMENT

# TOWN OF READSBORO TAX YEAR 023-2024

1ST	PAYMENT DUE
09/3	10/2023
(	OWNER NAME
WOOLEY R	AYMOND R & DEBRA
	PARCEL ID
T26X150.	
AMOUNT	
DUE	
TUNOMA	0.00
PAID	0.00
Bal	
Due	,

# TOWN OF READSBORO TAX YEAR 023-2024

2ND	PAYMENT DUE
12/	10/2023
	OWNER NAME
WOOLEY	RAYMOND R & DEBRA
	PARCEL ID
T26X150	).
AMOUNT	
DUE	
TRUOMA	0.00
PAID	0.00
Bal	
Due	


# TOWN OF READSBORO TAX YEAR023-2024

(3RI	D PAYME	NT DUE
03	/10/202	2.4
	OWNER	NAME
WOOLEY	RAYMOND	R & DEBRA
	PARCEI	L ID
T26X15	0.	
AMOUNT		
DUE		
TRUOMA		0.00
PAID		0.00
Bal		
Due		

<b>4</b> TH	PAYMENT DUE								
05/10/2024									
OWNER NAME									
WOOLEY R	AYMOND R & DEBRA								
	PARCEL ID								
T26X150.	•								
THUUMA									
DUE									
AMOUNT	0.00								
PAID	0.00								
Bal									
Due									









# TOWN OF READSBORO

### PO BOX 187

### READSBORO VT 05350 clerk@readsborovt.org (802) 423-5405

Turn over to the new owner if you have sold this property.

PARCEL ID BILL DATE TAX YEAR ALPS010.044 07/18/2023 2023-2024

TAXES UNPAID AFTER THE DUE DATE ARE DELINQUENT. MAXIMUM INTEREST AS ALLOWED BY LAW WILL BE CHARGED IN ADDITION TO A COLLECTORS FEE OF 8%. YOUR COOPERATION IS GREATLY APPRECIATED.

Description: LAND

Location: VT ROUTE 100

TAX BILL

YACONIELLO THOMAS A 40 FARNHAM DR

EAST HARTFORD CT 06118

SPAN # 513-161-10835 SCL CODE: 161

TOTAL PARCEL ACRES 1.10

FOR INCOME TAX PURPOSES

	ASSESSED VA	LUE				NONHOMESTEAD	
REAL		12,200				12,200	
TOTAL TAXABLE	VALUE	12,200				12,200	
GRAND LIST	VALUES	122.00				122.00	
	MUNICIPAL TA	AXES			EDUCATIO	N TAXES	$\overline{}$
TAX RATE NAME	TAX RATE	x GRAND LIST =	TAXES	TAX RATE NAME	TAX RATE	x GRAND LIST =	TAXES
Municipal Local Agreement	1.0189	x122.00= x122.00=	124.29	NONHOMESTEAD EDUCATION	1 //391	v122 NA=	175 57

		EDUCATION TAXES													
TAX RATE NAME	TAX RATE	x GRAND	LIST =	TAXES	TAX	RATE	NAME		TAX	RATE	x	GRAN	D LIST	=	TAXES
Municipal Local Agreement	1.0189 0.0103		22.00= 22.00=	124.29 1.26		OMESTE	AD EDU	CATION		1.4391	-		x122.00	=	175.57
								erse side calculat							
						Payme	nts		TOTA	L EDU	CAT	ION	TAX		175.57
					1	09/	10/202	J		N STA ION N					
					2	12/	10/202	3	Mi				MARY Educa	tion	
	TOTAL MUNI	CIPAL T	AX	125.55	3	03/	10/202			TOT	AL I	XAI			301.12
MU	UNICIPAL STAT	TE PAYME	NT		4	05/	10/202	TOTA	L ST	ATE P	AYMI	ENT			
	MUNICIPAL NE	TAX D	UE					TO	TAL 1	NET T	AX I	DUE			

#### DETACH THE STUBS BELOW AND RETURN WITH YOUR PAYMENT

#### TOWN OF READSBORO **TAX YEAR** 023-2024

1ST	PAYMENT DUE				
09/10/2023					
(	OWNER NAME				
YACONIEL	LO THOMAS A				
	PARCEL ID				
ALPS010.044					
AMOUNT					
DUE					
THUOMA	0.00				
PAID	0.00				
Bal					
Due					

# TOWN OF READSBORO

**TAX YEAR** 023-2024

2NE	PAYMENT	DUE				
12/	12/10/2023					
	OWNER NAM	Œ				
YACONII	ELLO THOMAS	A				
	PARCEL I	D				
ALPS010	0.044					
AMOUNT						
DUE						
TUUOMA		0.00				
PAID						
Bal						
Due						

#### TOWN OF READSBORO **TAX YEAR**023-2024

3RI	PAYMENT DUE	
03.	/10/2024	
	OWNER NAME	
YACONIE	LLO THOMAS A	
	PARCEL ID	
ALPS01	0.044	
AMOUNT		
DUE		
AMOUNT	0.00	
PAID	0.00	
Bal		
Due		,

<b>4</b> TH	PAYMENT DUE				
05/10/2024					
O	WNER NAME				
YACONIEL	LO THOMAS A				
	PARCEL ID				
ALPS010.	ALPS010.044				
THUUMA					
DUE					
TUOMA	0.00				
PAID	0.00				
Bal					
Due					









# TOWN OF READSBORO

#### PO BOX 187

#### READSBORO VT 05350 clerk@readsborovt.org (802) 423-5405

Turn over to the new owner if you have sold this property.

PARCEL ID BILL DATE TAX YEAR T14X770. 07/18/2023 2023-2024

TAXES UNPAID AFTER THE DUE DATE ARE DELINQUENT. MAXIMUM INTEREST AS ALLOWED BY LAW WILL BE CHARGED IN ADDITION TO A COLLECTORS FEE OF 8%. YOUR COOPERATION IS GREATLY APPRECIATED.

Description: LAND & DWELLING

TAX BILL

Location: 476 TURNER RD

YORKE CHRIS M 476 TURNER RD READSBORO VT 05350

HOUSESITE TAX INFORMATION SPAN # 513-161-10838 SCL CODE: 161 TOTAL PARCEL ACRES 9.05 HOUSESITE VALUE 303,600 HOUSESITE EDUCATION TAX 4,018.75 HOUSESITE MUNICIPAL TAX 3,124.65 HOUSESITE TOTAL TAX 7,143.40

FOR INCOME TAX PURPOSES

ASSESSED	VALUE		HOMESTEA	D		
REAL	317,700		317,700			
TOTAL TAXABLE VALUE	317,700		317,700			
GRAND LIST VALUES	3,177.00		3,177.00			
MUNICIPATE NAME TAX RATE	AL TAXES ATE x GRAND LIST =	TAXES	TAX RATE NAME	EDU TAX 1	CATION TAXES RATE * GRAND LIST =	TAXES
-	0189 x3,177.00= 0103 x3,177.00=	3,237.05 32.72	HOMESTEAD EDUCATION	DN 1	3237 x3,177.00=	4,205.39
				se side for e alculation in		
			Payments	TOTAL	EDUCATION TAX	4,205.39
			1 09/10/2023		STATE PAYMENT ON NET TAX DUE	
			2 12/10/2023	Міл	TAX SUMMARY nicipal + Educat	ion
TOTAL	MUNICIPAL TAX	3,269.77	3 03/10/2024		TOTAL TAX	7,475.16
	STATE PAYMENT L NET TAX DUE		4 05/10/2024		TE PAYMENT ET TAX DUE	

#### TOWN OF READSBORO **TAX YEAR** 023-2024

1ST	PAYMENT DUE				
09/10/2023					
(	OWNER NAME				
YORKE CH	RIS M				
1	PARCEL ID				
T14X770.					
AMOUNT					
DUE					
TUONA	0.00				
PAID	0.00				
Bal					
Due	)				

# TOWN OF READSBORO

**TAX YEAR** 023-2024

2NE	PAYMENT DUE				
12/10/2023					
	OWNER NAME				
YORKE (	CHRIS M				
	PARCEL ID				
T14X770.					
AMOUNT					
DUE					
AMOUNT	0.00				
PAID					
Bal					
Due					

#### TOWN OF READSBORO **TAX YEAR**023-2024

3RI	PAYM	ENT	DUE	
03.	/10/20	24		
	OWNER	NAM	Œ	
YORKE C	HRIS M			
	PARCI	EL I	D	
T14X77	0.			
AMOUNT				
DUE				
AMOUNT			0.00	
PAID			0.00	
Bal				
Due				J
				_

<b>4</b> TH	PAYMENT DUE				
05/10/2024					
	WNER NAME				
YORKE CH	RIS M				
	PARCEL ID				
T14X770.	,				
TRUOMA					
DUE					
AMOUNT	0.00				
PAID	0.00				
Bal					
Due					











# TOWN OF READSBORO

# PO BOX 187

### READSBORO VT 05350 clerk@readsborovt.org (802) 423-5405

Turn over to the new owner if you have sold this property.

PARCEL ID	BILL DATE	TAX YEAR
т07х650.	07/18/2023	2023-2024
(	07/10/2023	2025 202

TAXES UNPAID AFTER THE DUE DATE ARE DELINQUENT. MAXIMUM INTEREST AS ALLOWED BY LAW WILL BE CHARGED IN ADDITION TO A COLLECTORS FEE OF 8%. YOUR COOPERATION IS GREATLY APPRECIATED.

Description: LAND & CAMP Location: 1233 GOLD MINE RD

TAX BILL

YORKE DAVID W YORKE NATALIE C 1299 EAST ROAD STAMFORD VT 05352

TOTAL MUNICIPAL TAX

MUNICIPAL STATE PAYMENT

MUNICIPAL NET TAX DUE

SPAN # 513-161-10839 SCL CODE: 161 4.00 TOTAL PARCEL ACRES

FOR INCOME TAX PURPOSES

EDUCATION STATE PAYMENT

TOTAL STATE PAYMENT

TOTAL NET TAX DUE

EDUCATION NET TAX DUE

TOTAL TAX

TAX SUMMARY Municipal + Education

ASSESSED VALUE							NONHO	MESIEAD	
REAL		92,200						92,200	)
TOTAL TAXABLE	VALUE	92,200						92,200	)
GRAND LIST V	VALUES	922.00						922.00	)
	MUNICIPAL T	AXES			ED	UCATIO	N TAXES		$\overline{}$
TAX RATE NAME	TAX RATE	x GRAND LIST =	TAXES	TAX RATE NAME	TAX	RATE	x GRAND	LIST =	TAXES
Municipal Local Agreement	1.0189 0.0103	x922.00= x922.00=	939.41 9.50	NONHOMESTEAD EDUCATION		1.4391	х	922.00=	1,326.85
				See reverse side tax rate calculat					
				Doom onto	тОтъ	r Prite	י א∩דיייאי	7 V	1.326.85

#### DETACH THE STUBS BELOW AND RETURN WITH YOUR PAYMENT

948.91

#### TOWN OF READSBORO **TAX YEAR** 023-2024

1ST	PAYMENT	DUE			
09/10/2023					
(	OWNER NAM	E			
YORKE DA	VID W				
	PARCEL ID	)			
T07X650.					
AMOUNT					
DUE					
TOUOMA		0.00			
PAID		<b></b>			
Bal					
Due		,			

#### TOWN OF READSBORO **TAX YEAR** 023-2024

2NE	PAYMENT	DUE
12/	10/2023	
	OWNER NAM	Œ
YORKE I	DAVID W	
	PARCEL II	D
T07X650	).	
AMOUNT		
DUE		
AMOUNT		0.00
PAID		
Bal		
Due		

#### TOWN OF READSBORO **TAX YEAR**023-2024

09/10/2023

12/10/2023

03/10/2024

05/10/2024

0
U

### TOWN OF READSBORO **TAX YEAR** 2023-2024

2,275.76

<b>4</b> TH	PAYMENT DUE
05,	/10/2024
C	WNER NAME
YORKE DA	VID W
	PARCEL ID
T07X650.	•
TRUOMA	
DUE	
TUUOMA	0.00
PAID	0.00
Bal	
Due	











# TOWN OF READSBORO

# PO BOX 187

### READSBORO VT 05350 clerk@readsborovt.org (802) 423-5405

Turn over to the new owner if you have sold this property.

PARCEL ID BILL DATE | TAX YEAR T01X510. 07/18/2023 2023-2024

TAXES UNPAID AFTER THE DUE DATE ARE DELINQUENT. MAXIMUM INTEREST AS ALLOWED BY LAW WILL BE CHARGED IN ADDITION TO A COLLECTORS FEE OF 8%. YOUR COOPERATION IS GREATLY APPRECIATED.

Description: LAND

Location: VT ROUTE 100

TAX BILL

YORKUS IMELDA 99 DAM POND RD AUGUSTA ME 04330 SPAN # 513-161-10840 SCL CODE: 161 TOTAL PARCEL ACRES 4.10

FOR INCOME TAX PURPOSES

ASSESSED VA	LUE	NONHOMESTEAD
REAL	28,200	28,200
TOTAL TAXABLE VALUE	28,200	28,200
GRAND LIST VALUES	282.00	282.00
MUNICIPAL T	AXES	EDUCATION TAXES

MUNICIPAL TAXES								EI	UCATIO	N TAXE	S	$\overline{}$
TAX RATE NAME	TAX RATE	x GRAND	LIST =	TAXES	TAX	RATE	NAME	TAX	RATE	x GRA	ND LIST =	TAXES
Municipal Local Agreement	1.0189 0.0103		82.00= 82.00=	287.31 2.90	NONH	OMESTE	AD EDU	JCATION	1.4391		x282.00=	405.83
								erse side for calculation				
						Payme	nts	TOTA	L EDUC	ATION	TAX	405.83
					1	09/	10/202	EDUCATIO	N STAI	E PAY	MENT	
								EDUCAT	ION NE	TAX	DUE	
					2	12/	10/202	:3	ıı)	AX SU	MMARY	
								M	unici	pal +	Education	າ
	TOTAL MUNI	CTDAT M	7.V	290.21	3	03/	10/202	2.4	TOTA	L TAX		696.04
мт	TOTAL MONI UNICIPAL STA			270.21	4		/	TOTAL ST	ATE PA	YMENT		
140	MUNICIPAL NE				7	05/	10/202	TOTAL	NET TA	X DUE		
			<del>-</del>									

#### DETACH THE STUBS BELOW AND RETURN WITH YOUR PAYMENT

#### TOWN OF READSBORO **TAX YEAR** 023-2024

_		
1ST	PAYMENT	DUE
09/	10/2023	
(	OWNER NAM	Œ
YORKUS I	MELDA	
:	PARCEL II	)
T01X510.		
AMOUNT		
DUE		
TRUOMA		0.00
PAID		
Bal		
Due		

# TOWN OF READSBORO

TAX YEAR 023-2024

2NE	PAYMENT	DUE
12/	10/2023	
	OWNER NAM	Œ
YORKUS	IMELDA	
	PARCEL I	D
T01X510	).	
AMOUNT		
DUE		
AMOUNT		0.00
PAID		0.00
Bal		
Due		

#### TOWN OF READSBORO TAX YEAR023-2024

3RD PAYMENT DUE 03/10/2024 OWNER NAME YORKUS IMELDA PARCEL ID T01X510. AMOUNT DUE AMOUNT 0.00 PAID Bal Due

<b>4</b> TH	PAYMEN	T DUE
05,	/10/2024	1
C	WNER NA	ME
YORKUS I	MELDA	
	PARCEL	ID
T01X510.	,	
TRUOMA		
DUE		
TRUOMA		0.00
PAID		0.00
Bal	·	
Due		









# TOWN OF READSBORO

## PO BOX 187

### READSBORO VT 05350 clerk@readsborovt.org (802) 423-5405

Turn over to the new owner if you have sold this property.

PARCEL ID	BILL DATE	TAX YEAR
T19X250.	07/18/2023	2023-2024

TAXES UNPAID AFTER THE DUE DATE ARE DELINQUENT. MAXIMUM INTEREST AS ALLOWED BY LAW WILL BE CHARGED IN ADDITION TO A COLLECTORS FEE OF 8%. YOUR COOPERATION IS GREATLY APPRECIATED.

Description: LAND

Location: 548 WILEY MOUNTAIN DR

TAX BILL

YOST JASON HALL SYLVIA 14 LUBRANO PLACE NORWALK CT 06854 SPAN # 513-161-10332 SCL CODE: 161 TOTAL PARCEL ACRES 29.14

FOR INCOME TAX PURPOSES

		TON INCOME TAX TONIOSES
ASSESSED VA	LUE	NONHOMESTEAD
REAL	66,800	66,800
TOTAL TAXABLE VALUE	66,800	66,800
GRAND LIST VALUES	668.00	668.00
MUNICIPAL T	AXES	EDUCATION TAXES

MUNICIPAL TAXES					EDUCATION TAXES									
TAX RATE NAME	TAX RATE	x GRAND	LIST =	TAXES	TAX	RATE	NAME		TAX	RATE	x GR	AND LI	ST =	TAXES
Municipal Local Agreement	1.0189 0.0103		58.00= 58.00=	680.60 6.88	NONHO	OMESTE	AD EDU	JCATION		1.4391		x668.	00=	961.32
								erse side calculat						
						Payme	nts		'OTAL	EDUC	ATIO	XAT N		961.32
					1	09/	10/202			STAT				
					2	12/	10/202	3	Mı			UMMAR	Y catio	<u> </u>
	TOTAL MUNI	CIPAL T	AX	687.48	3	03/	10/202	4	3.10	•	L TAX		CGCIO	1,648.80
M	UNICIPAL STAT	E PAYME	NT		4	05/	10/202	TOTAI	STA	TE P	YMEN'	T		
	MUNICIPAL NE	TAX D	JE					TOT	TAL N	ET TA	X DU	E		

#### DETACH THE STUBS BELOW AND RETURN WITH YOUR PAYMENT

#### TOWN OF READSBORO **TAX YEAR** 023-2024

1ST	PAYMENT DUE
09/	10/2023
(	OWNER NAME
YOST JAS	ON
	PARCEL ID
T19X250.	
AMOUNT	
DUE	
TUNOMA	0.00
PAID	0.00
Bal	
Due	)

#### TOWN OF READSBORO **TAX YEAR** 023-2024

2NE	PAYMENT DUE
12/	10/2023
	OWNER NAME
YOST JA	ASON
	PARCEL ID
T19X250	0.
AMOUNT	
DUE	
TRUOMA	0.00
PAID	0:00
Bal	
Due	<i>,</i>

#### TOWN OF READSBORO **TAX YEAR**023-2024

3RI	PAYMENT DUE
03.	/10/2024
	OWNER NAME
YOST JA	SON
	PARCEL ID
T19X25	0.
AMOUNT	
DUE	
AMOUNT	0.00
PAID	0.00
Bal	
Due	
	· · · · · · · · · · · · · · · · · · ·

<b>4</b> TH	PAYMENT DUE
05.	/10/2024
C	WNER NAME
YOST JAS	ON
	PARCEL ID
T19X250.	•
AMOUNT	
DUE	
AMOUNT	0.00
PAID	0.00
Bal	
Due	<i></i>











# TOWN OF READSBORO

PO BOX 187

READSBORO VT 05350 clerk@readsborovt.org (802) 423-5405

Turn over to the new owner if you have sold this property.

2,588.16

# TAX BILL

PARCEL ID	BILL DATE	TAX YEAR
VBRA710.	07/18/2023	2023-2024

TAXES UNPAID AFTER THE DUE DATE ARE DELINQUENT. MAXIMUM INTEREST AS ALLOWED BY LAW WILL BE CHARGED IN ADDITION TO A COLLECTORS FEE OF 8%. YOUR COOPERATION IS GREATLY APPRECIATED.

Description: LAND & DWELLING

Location: 48 CANAL DR

YOUNG JOHN YOUNG JO ANNA 1307 BLUE LAKE WAY

APT A

BOWLING GREEN KY 42104

HOUSESITE TAX INFORMATION

SPAN # 513-161-10378 SCL CODE: 161

TOTAL PARCEL ACRES 0.33 HOUSESITE VALUE 110,000

HOUSESITE EDUCATION TAX 1,456.07

HOUSESITE MUNICIPAL TAX 1,132.09 HOUSESITE TOTAL TAX

FOR INCOME TAX PURPOSES

	ASSESSED VAI	LUE			HOMESTEA	D				
REAL		110,000		-	110,000					
TOTAL TAXABLE	E VALUE	110,000		:	110,000					
GRAND LIST	VALUES	1,100.00		1,	,100.00					
TAX RATE NAME	MUNICIPAL TA TAX RATE	XES x GRAND LIST =	TAXES	TAX	RATE NAME	ı	EDUCAT	ION TAX	ES RAND LIST =	TAXES
Municipal Local Agreement	1.0189	x1,100.00= x1,100.00=	1,120.76 11.33		STEAD EDUCATIO	se side :		ation	x1,100.00=	1,456.07
					tax rate c	Ţ	TAL EI	UCATIO		1,456.07
				1	09/10/2023			PATE PA		
				2	12/10/2023		Muni		UMMARY + Educati	on
1	TOTAL MUNIO		1,132.09	3	03/10/2024	TOTAL		TAL TA		2,588.16
	MUNICIPAL NE	TAX DUE				TOTA	L NET	TAX DU	E	

#### DETACH THE STUBS BELOW AND RETURN WITH YOUR PAYMENT

TOWN OF READSBORO **TAX YEAR** 023-2024

1ST	PAYMENT	DUE
09/1	10/2023	
(	OWNER NAM	Œ
YOUNG JO	HN	
	PARCEL II	)
VBRA710.		
,	1	
AMOUNT		
DUE		
TUUOMA		0.00
PAID		
Bal		
Due		

TOWN OF READSBORO

TAX YEAR 023-2024

2NE	PAYMENT DUE
12/	10/2023
	OWNER NAME
YOUNG (	JOHN
	PARCEL ID
VBRA71	).
AMOUNT	
DUE	
TUUOMA	0.00
PAID	0.00
Bal	
Due	
_	

TOWN OF READSBORO **TAX YEAR**023-2024

( 3RI	PAYMENT DUE
03.	/10/2024
	OWNER NAME
YOUNG J	OHN
	PARCEL ID
VBRA71	0.
AMOUNT	
DUE	
AMOUNT	0.00
PAID	0.00
Bal	
Due	

( 4TH	I PAYMENT DUE
05	/10/2024
	OWNER NAME
YOUNG JO	HN
	PARCEL ID
VBRA710	
AMOUNT	
DUE	
AMOUNT	0.00
PAID	0.00
Bal	
Due	









# TOWN OF READSBORO

#### PO BOX 187

### READSBORO VT 05350 clerk@readsborovt.org (802) 423-5405

Turn over to the new owner if you have sold this property.

PARCEL ID BILL DATE TAX YEAR ALPS080.068 07/18/2023 2023-2024

TAXES UNPAID AFTER THE DUE DATE ARE DELINQUENT. MAXIMUM INTEREST AS ALLOWED BY LAW WILL BE CHARGED IN ADDITION TO A COLLECTORS FEE OF 8%. YOUR COOPERATION IS GREATLY APPRECIATED.

Description: LAND & DWELLING

TAX BILL

Location: 499 HEARTWELLVILLE VIEW DR

YULE CODY R 532 RTE 100

WILMINGTON VT 05363

HOUSESITE TAX INFORMATION

SPAN # 513-161-10627 SCL CODE: 161

TOTAL PARCEL ACRES 1.10 HOUSESITE VALUE 147,700

HOUSESITE EDUCATION TAX 1,955.10 HOUSESITE MUNICIPAL TAX

1,520.10 HOUSESITE TOTAL TAX 3,475.20

FOR INCOME TAX PURPOSES

ASSESSEI	VALUE		HOMESTEA	AD	
REAL	147,700		147,700		
TOTAL TAXABLE VALUE	147,700		147,700		
GRAND LIST VALUES	1,477.00		1,477.00		
MUNICIP TAX RATE NAME TAX RA	AL TAXES ATE x GRAND LIST =	TAXES	TAX RATE NAME	EDUCATION TAXES  TAX RATE ** GRAND LIST =	TAXES
-	0189 x1,477.00= 0103 x1,477.00=	1,504.89 15.21	HOMESTEAD EDUCATION		1,955.10
				rse side for education calculation information.	
			Payments	TOTAL EDUCATION TAX	1,955.10
			1 09/10/2023	EDUCATION STATE PAYMENT EDUCATION NET TAX DUE	
			2 12/10/2023	TAX SUMMARY Municipal + Education	on
попат	MUNICIPAL TAX	1,520.10	3 03/10/2024	TOTAL TAX	3,475.20
	STATE PAYMENT	1,320.10	4 05/10/2024	TOTAL STATE PAYMENT	
	L NET TAX DUE		03/10/2024	TOTAL NET TAX DUE	

#### TOWN OF READSBORO **TAX YEAR** 023-2024

1ST	PAYMENT DUE
09/1	10/2023
(	OWNER NAME
YULE COD	Y R
	PARCEL ID
ALPS080.	068
AMOUNT	
DUE	
AMOUNT	0.00
PAID	0.00
Bal	
Due	

### TOWN OF READSBORO

**TAX YEAR** 023-2024

2ND	PAYMENT DUE
12/	10/2023
	OWNER NAME
YULE CO	DDY R
	PARCEL ID
ALPS080	0.068
AMOUNT	
DUE	
TRUOMA	0.00
PAID	
Bal	
Due	

# TOWN OF READSBORO

**TAX YEAR**023-2024

( 3RI	PAYMENT DUE				
03	03/10/2024				
	OWNER NAME				
YULE CO	DY R				
	PARCEL ID				
ALPS08	ALPS080.068				
AMOUNT					
DUE					
AMOUNT	0.00				
PAID	0.00				
Bal					
Due					

#### TOWN OF READSBORO **TAX YEAR** 2023-2024

4TH PAYMENT DUE

411	PAIMENI	DOE
05/10/2024		
	WNER NAME	
YULE COD	Y R	
	PARCEL ID	ı
ALPS080	.068	
AMOUNT		
DUE		
AMOUNT		0.00
PAID		0.00
Bal		
Due		









# TOWN OF READSBORO

#### PO BOX 187

#### READSBORO VT 05350 clerk@readsborovt.org (802) 423-5405

Turn over to the new owner if you have sold this property.

5,263.44

PARCEL ID BILL DATE | TAX YEAR T07X620. 07/18/2023 2023-2024

TAXES UNPAID AFTER THE DUE DATE ARE DELINQUENT. MAXIMUM INTEREST AS ALLOWED BY LAW WILL BE CHARGED IN ADDITION TO A COLLECTORS FEE OF 8%. YOUR COOPERATION IS GREATLY APPRECIATED.

Description: LAND & DWELLING Location: 1050 GOLD MINE RD

TAX BILL

ZAMMUTO NICHOLAS W 1050 GOLDMINE ROAD READSBORO VT 05350

HOUSESITE TAX INFORMATION SPAN # 513-161-10192 SCL CODE: 161 TOTAL PARCEL ACRES 37.50 HOUSESITE VALUE 223,700 HOUSESITE EDUCATION TAX 2,961.12 HOUSESITE MUNICIPAL TAX 2,302.32 HOUSESITE TOTAL TAX

FOR INCOME TAX PURPOSES

	ASSESSED VA	LUE		HOMESTEA	D			
REAL		299,400		299,400				
TOTAL TAXABLE	VALUE	299,400		299,400				
GRAND LIST	VALUES	2,994.00		2,994.00				
TAX RATE NAME	MUNICIPAL TA	XES x GRAND LIST =	TAXES	TAX RATE NAME	EDU TAX 1	CATION RATE x	TAXES GRAND LIST =	TAXES
Municipal Local Agreement	1.0189 0.0103	x2,994.00= x2,994.00=	3,050.56 30.84	HOMESTEAD EDUCATIO	N 1	.3237	x2,994.00=	3,963.16
					se side for e alculation in			
				Payments	TOTAL	EDUCA	TION TAX	3,963.16
				1 09/10/2023	EDUCATION EDUCATION		PAYMENT TAX DUE	
				2 12/10/2023	Mu		K SUMMARY al + Educati	on
	TOTAL MUNI	CIDAI MAY	3,081.40	3 03/10/2024		TOTAL		7,044.56
м	TOTAL MUNI JNICIPAL STAT		3,001.40	4 05/10/2024	TOTAL STA	TE PAY	MENT	
	MUNICIPAL NE			03/10/2024	TOTAL N	ET TAX	DUE	
	DET	ACH THE STIES	BELOW AND	PETIDN WITH VO	ID DAVMENT			

#### TOWN OF READSBORO **TAX YEAR** 023-2024

1ST	PAYMENT	DUE
09/1	10/2023	
(	OWNER NA	ME
ZAMMUTO	NICHOLAS V	1
	PARCEL I	:D
T07X620.		
AMOUNT		
DUE		
TRUOMA		0.00
PAID		0.00
Bal		
Due		

#### TOWN OF READSBORO **TAX YEAR** 023-2024

2NI	PAYMENT DUE				
ZND PAIMENT DUE					
12/	10/2023				
	OWNER NAME				
ZAMMUTO	NICHOLAS W				
PARCEL ID					
T07X620	).				
AMOUNT					
DUE					
AMOUNT	0.00				
PAID	0.00				
Bal					
Due					

#### TOWN OF READSBORO **TAX YEAR**023-2024

3RI	PAYMENT DUE					
03,	03/10/2024					
	OWNER NAME					
ZAMMUTO	NICHOLAS W					
	PARCEL ID					
T07X62	0.					
AMOUNT						
DUE						
AMOUNT	0.00					
PAID	0.00					
Bal						
Due						

<b>4</b> TH	PAYMENT DUE				
05,	05/10/2024				
C	WNER NAME				
ZAMMUTO	NICHOLAS W				
	PARCEL ID				
T07X620.					
AMOUNT					
DUE					
TUNOMA	0.00				
PAID	0.00				
Bal					
Due					









# TOWN OF READSBORO

### PO BOX 187

#### READSBORO VT 05350 clerk@readsborovt.org (802) 423-5405

Turn over to the new owner if you have sold this property.

PARCEL ID BILL DATE TAX YEAR ALPS020.156 07/18/2023 2023-2024

TAXES UNPAID AFTER THE DUE DATE ARE DELINQUENT. MAXIMUM INTEREST AS ALLOWED BY LAW WILL BE CHARGED IN ADDITION TO A COLLECTORS FEE OF 8%. YOUR COOPERATION IS GREATLY APPRECIATED.

Description: LAND Location: OBERDORF RD

TAX BILL

ZAMORSKI ROBERT A 264 WEBSTER AVE APT 302 BROOKLYN NY 11230

MUNICIPAL NET TAX DUE

ASSESSED VALUE

SPAN # 513-161-10844 SCL CODE: 161 TOTAL PARCEL ACRES 1.20

FOR INCOME TAX PURPOSES

NONHOMESTEAD

REAL		12,400				12,400	
TOTAL TAXABLE		12,400				12,400	
GRAND LIST	VALUES MUNICIPAL TAXE:			<del> </del>	FOUCATE	ION TAXES	
TAX RATE NAME		GRAND LIST =	TAXES	TAX RATE NAME	TAX RATE		TAXES
Municipal Local Agreement	1.0189 0.0103	x124.00= x124.00=	126.31 1.28	NONHOMESTEAD EDUCA	TION 1.439	x124.00=	178.45
					se side for educa alculation inform		
				Payments 1 09/10/2023	EDUCATION ST	UCATION TAX ATE PAYMENT NET TAX DUE	178.45
				2 12/10/2023		TAX SUMMARY ipal + Educatio	n
	TOTAL MUNICI		127.59	3 03/10/2024		FAL TAX	306.04
M	UNICIPAL STATE	PAYMENT		4 05/10/2024	TOTAL STATE	PAIMENT	

#### DETACH THE STUBS BELOW AND RETURN WITH YOUR PAYMENT

#### TOWN OF READSBORO **TAX YEAR** 023-2024

1ST	PAYMENT	DUE	
09/1	0/2023		
C	WNER NAM	E	
ZAMORSKI	ROBERT A		
1	PARCEL ID	)	
ALPS020.156			
AMOUNT			
DUE			
TUOMA		0.00	
PAID		0.00	
Bal			
Due			

#### TOWN OF READSBORO TAX YEAR 023-2024

2NE	PAYMENT DUE				
12/	12/10/2023				
	OWNER NAME				
ZAMORSI	KI ROBERT A				
	PARCEL ID				
ALPS020.156					
AMOUNT					
DUE					
AMOUNT	0.00				
PAID					
Bal					
Due					

#### TOWN OF READSBORO **TAX YEAR**023-2024

TOTAL NET TAX DUE

(3RI	PAYMENT DUE
03,	/10/2024
	OWNER NAME
ZAMORSK	I ROBERT A
	PARCEL ID
ALPS02	0.156
AMOUNT	
DUE	
AMOUNT	0.00
PAID	0.00
Bal	
Due	

<b>4</b> TH	PAYMENT	DUE `		
05,	05/10/2024			
C	WNER NAM	2		
ZAMORSKI	ROBERT A			
	PARCEL II	)		
ALPS020.156				
TRUOMA				
DUE				
TUUOMA		0.00		
PAID		0.00		
Bal				
Due				











# TOWN OF READSBORO

#### PO BOX 187

### READSBORO VT 05350 clerk@readsborovt.org (802) 423-5405

Turn over to the new owner if you have sold this property.

BILL DATE | TAX YEAR PARCEL ID T15X250. 07/18/2023 2023-2024

TAXES UNPAID AFTER THE DUE DATE ARE DELINQUENT. MAXIMUM INTEREST AS ALLOWED BY LAW WILL BE CHARGED IN ADDITION TO A COLLECTORS FEE OF 8%. YOUR COOPERATION IS GREATLY APPRECIATED.

Description: LAND & DWELLING Location: 304 BILL T DRIVE

TAX BILL

ZANDER ALBERT ZANDER SUSAN 304 BILL T DRIVE READSBORO VT 05350

HOUSESITE TAX INFORMATION SPAN # 513-161-10845 SCL CODE: 161 4.00 TOTAL PARCEL ACRES HOUSESITE VALUE 212,400 HOUSESITE EDUCATION TAX 2,811.54 HOUSESITE MUNICIPAL TAX 2,186.02 HOUSESITE TOTAL TAX 4,997.56

FOR INCOME TAX PURPOSES

ASSESSED VALUE				HOMESTEA	AD .	
REAL		216,400		216,400		
TOTAL TAXABLE	VALUE	216,400		216,400		
GRAND LIST V	ALUES	2,164.00		2,164.00		
TAX RATE NAME	MUNICIPAL TAX TAX RATE >	KES GRAND LIST =	TAXES	TAX RATE NAME	EDUCATION TAXES TAX RATE x GRAND LIST =	TAXES
Municipal Local Agreement	1.0189 0.0103	x2,164.00= x2,164.00=	2,204.90 22.29	See rever	rse side for education	2,864.49
				Payments 1 09/10/2023	TOTAL EDUCATION TAX EDUCATION STATE PAYMENT EDUCATION NET TAX DUE	2,864.49
				2 12/10/2023	TAX SUMMARY Municipal + Education	
	TOTAL MUNIC NICIPAL STATE MUNICIPAL NET	PAYMENT	2,227.19	3 03/10/2024 4 05/10/2024	TOTAL TAX 5 TOTAL STATE PAYMENT TOTAL NET TAX DUE	,091.68

TOWN OF READSBORO **TAX YEAR** 023-2024

15T	PAYMENT	DUE
09/2	10/2023	
(	OWNER NAM	Œ
ZANDER A	LBERT	
	PARCEL II	)
T15X250.		
AMOUNT		
DUE		
TRUOMA		0.00
PAID		0.00
Bal		
Due		

TOWN OF READSBORO **TAX YEAR** 023-2024

2NE	PAYMENT DUE
12/	10/2023
	OWNER NAME
ZANDER	ALBERT
	PARCEL ID
T15X250	).
AMOUNT	
DUE	
TRUOMA	0.00
PAID	
Bal	
Due	

TOWN OF READSBORO **TAX YEAR**023-2024

3RI	PAYMENT DUE					
03,	03/10/2024					
	OWNER NAME					
ZANDER	ALBERT					
	PARCEL ID					
T15X25	0.					
AMOUNT						
DUE						
AMOUNT	0.00					
PAID	0.00					
Bal						
Due						

<b>4</b> TH	PAYMENT DUE					
05,	05/10/2024					
C	WNER NAME					
ZANDER A	LBERT					
	PARCEL ID					
T15X250.						
TRUOMA						
DUE						
TRUOMA	0.00					
PAID	0.00					
Bal						
Due						











# TOWN OF READSBORO

## PO BOX 187

### READSBORO VT 05350 clerk@readsborovt.org (802) 423-5405

Turn over to the new owner if you have sold this property.

 PARCEL ID
 BILL DATE
 TAX YEAR

 VJRV102.
 07/18/2023
 2023-2024

TAXES UNPAID AFTER THE DUE DATE ARE DELINQUENT. MAXIMUM INTEREST AS ALLOWED BY LAW WILL BE CHARGED IN ADDITION TO A COLLECTORS FEE OF 8%. YOUR COOPERATION IS GREATLY APPRECIATED.

Description: LAND & DWELLING Location: 87 GRINKA FARM DR

TAX BILL

ZBORAY WILLIAM

ZBORAY GISELA 87 GRINKA FARM DRIVE READSBORO VT 05350 SPAN # 513-161-10846 SCL CODE: 161
TOTAL PARCEL ACRES 31.60

FOR INCOME TAX PURPOSES

		101: 11:0012 1111 1012 0020
ASSESSED V	ALUE	NONHOMESTEAD
REAL	297,300	297,300
TOTAL TAXABLE VALUE	297,300	297,300
GRAND LIST VALUES	2,973.00	2,973.00
MINITOTENT T	AVEC	EDUCATION TAYES

	MUNICIPAL T	AXES						E	UCATIO	N TAXE	S	
TAX RATE NAME	TAX RATE	x GRAND	LIST =	TAXES	TAX	RATE	NAME	TAX	RATE	x GRA	ND LIST =	TAXES
Municipal	1.0189	x2,9	73.00=	3,029.18								
Local Agreement	0.0103	x2,9	73.00=	30.62	NONHO	OMESTE.	AD EDU	CATION	1.4391	Х	2,973.00=	4,278.44
								erse side for calculation				
						Payme	nts	TOTA	L EDUC	CATION	TAX	4,278.44
					1	09/	10/202	3 EDUCATIO	N STA	re pay	MENT	
								EDUCAT	ION NE	ET TAX	DUE	
					2	12/	10/202	3	11	AX SU	MMARY	
								M	unici	pal +	Educat	ion
	momar wini	CIDAL M	3.17	3,059.80	3	03/	10/202	4	TOTA	L TAX		7,338.24
v	TOTAL MUNI UNICIPAL STA			3,039.80				TOTAL ST	ATE PA	AYMENT	•	
M					4	05/	10/202	TOTAL	NET TO	איים אי		
	MUNICIPAL NE	ET TAX D	UE					TOTAL	NET TA	AN DOE	1	

#### DETACH THE STUBS BELOW AND RETURN WITH YOUR PAYMENT

# TOWN OF READSBORO TAX YEAR 023-2024

1ST	PAYMENT	DUE
09/1	10/2023	
(	OWNER NAM	Œ
ZBORAY W	ILLIAM	
	PARCEL II	)
VJRV102.		
AMOUNT		
DUE		
AMOUNT		0.00
PAID		
Bal		
Due		

# TOWN OF READSBORO

**TAX YEAR** 023-2024

2NE	PAYMENT DUE				
12/	12/10/2023				
	OWNER NAME				
ZBORAY	WILLIAM				
	PARCEL ID				
VJRV102	2.				
AMOUNT					
DUE					
AMOUNT	0.00				
PAID	0.00				
Bal					
Due					

# TOWN OF READSBORO TAX YEAR023-2024

10/2024	
10/2024	
OWNER NAME	
VILLIAM	
PARCEL ID	
2.	
0 0	Λ
0.0	0
	PARCEL ID

$\overline{}$		$\overline{}$
<b>4</b> TH	PAYMENT	DUE
05	/10/2024	
	WNER NAM	0
ZBORAY W	ILLIAM	
	PARCEL II	)
VJRV102	•	
AMOUNT		
DUE		
AMOUNT		0.00
PAID		0.00
Bal		
Due		









# TOWN OF READSBORO

#### PO BOX 187

#### READSBORO VT 05350 clerk@readsborovt.org (802) 423-5405

Turn over to the new owner if you have sold this property.

PARCEL ID	BILL DATE	TAX YEAR
ALPS080.037	07/18/2023	2023-2024
		1

TAXES UNPAID AFTER THE DUE DATE ARE DELINQUENT. MAXIMUM INTEREST AS ALLOWED BY LAW WILL BE CHARGED IN ADDITION TO A COLLECTORS FEE OF 8%. YOUR COOPERATION IS GREATLY APPRECIATED.

Description: LAND & DWELLING

TAX BILL

Location: 928 HEARTWELLVILLE VIEW DR

ZEPERNICK ANNE

928 HEARTWELLVILLE VIEW ROAD

READSBORO VT 05350

HOUSESITE TAX INFORMATION

SPAN # 513-161-10037 SCL CODE: 161

TOTAL PARCEL ACRES 1.20

HOUSESITE VALUE 187,700 HOUSESITE EDUCATION TAX 2,484.58

HOUSESITE MUNICIPAL TAX 1,931.78

HOUSESITE TOTAL TAX 4,416.36

FOR INCOME TAX PURPOSES

ASSESSED VALUE			HOMESTEA	Δ <i>I</i>	
REAL		187,700		187,700	
TOTAL TAXABI	LE VALUE	187,700		187,700	
GRAND LIST		1,877.00		1,877.00	
TAX RATE NAME	MUNICIPAL T TAX RATE	AXES x GRAND LIST =	TAXES	TAX RATE NAME	EDUCATION TAXES  TAX RATE x GRAND LIST = TAXES
Municipal Local Agreement	1.0189	x1,877.00= x1,877.00=		HOMESTEAD EDUCATION	
				Payments 1 09/10/2023	TOTAL EDUCATION TAX 2,484.58  EDUCATION STATE PAYMENT  EDUCATION NET TAX DUE
				2 12/10/2023	TAX SUMMARY Municipal + Education
	TOTAL MUN: MUNICIPAL STA MUNICIPAL NE		1,931.78	3 03/10/2024 4 05/10/2024	TOTAL TAX 4,416.36  TOTAL STATE PAYMENT  TOTAL NET TAX DUE

#### TOWN OF READSBORO **TAX YEAR** 023-2024

1ST	PAYMENT DUE					
09/1	09/10/2023					
(	OWNER NAME					
ZEPERNIC	K ANNE					
	PARCEL ID					
ALPS080.	ALPS080.037					
AMOUNT						
DUE						
TUNOMA	0.00					
PAID	0.00					
Bal						
Due	)					

#### TOWN OF READSBORO

**TAX YEAR** 023-2024

2NE	PAYMENT DUE					
12/	12/10/2023					
	OWNER NAME					
ZEPERN	ICK ANNE					
	PARCEL ID					
ALPS080	0.037					
AMOUNT						
DUE						
TUUOMA	0.00					
PAID	0.00					
Bal						
Due	)					

#### TOWN OF READSBORO **TAX YEAR**023-2024

3RI	PAYMEN	T DUE
03,	/10/2024	
	OWNER N	AME
ZEPERNI	CK ANNE	
	PARCEL	ID
ALPS08	0.037	
AMOUNT		
DUE		
AMOUNT		0.00
PAID		0.00
Bal		
Due		

<b>4</b> TH	PAYMENT	DUE
05,	/10/2024	
C	WNER NAM	C
ZEPERNIC	K ANNE	
	PARCEL II	)
ALPS080.	.037	
AMOUNT		
DUE		
AMOUNT		0.00
PAID		0.00
Bal		
Due		









# TOWN OF READSBORO

### PO BOX 187

### READSBORO VT 05350 clerk@readsborovt.org (802) 423-5405

Turn over to the new owner if you have sold this property.

	1777	YEAR
18/2023	2023	-2024
	18/2023	18/2023 2023

TAXES UNPAID AFTER THE DUE DATE ARE DELINQUENT. MAXIMUM INTEREST AS ALLOWED BY LAW WILL BE CHARGED IN ADDITION TO A COLLECTORS FEE OF 8%. YOUR COOPERATION IS GREATLY APPRECIATED.

Description: LAND & BARN Location: 6966 MAIN ST

TAX BILL

ZIG LU LLC

1450 KING HILL ROAD READSBORO VT 05350 SPAN # 513-161-10076 SCL CODE: 161 TOTAL PARCEL ACRES 0.12

FOR INCOME TAX PURPOSES

ASSESSED VALUE				NONHOMESTEAD			
REAL		79,100				79,100	
TOTAL TAXABLE	VALUE	79,100				79,100	
GRAND LIST V	VALUES	791.00				791.00	
	MUNICIPAL TA	XES			EDUCATIO	N TAXES	$\overline{}$
TAX RATE NAME	TAX RATE	x GRAND LIST =	TAXES	TAX RATE NAME	TAX RATE	x GRAND LIST =	TAXES
Municipal Local Agreement	1.0189 0.0103	x791.00= x791.00=	805.92 8.15	NONHOMESTEAD EDUCATION	1.4391	x791.00=	1,138.33
				See reverse side tax rate calcula			

1,138.33 TOTAL EDUCATION TAX Payments EDUCATION STATE PAYMENT 09/10/2023 EDUCATION NET TAX DUE 12/10/2023 TAX SUMMARY Municipal + E<u>ducation</u>

TOTAL TAX

03/10/2024 814.07 TOTAL MUNICIPAL TAX TOTAL STATE PAYMENT MUNICIPAL STATE PAYMENT 05/10/2024 TOTAL NET TAX DUE MUNICIPAL NET TAX DUE

#### DETACH THE STUBS BELOW AND RETURN WITH YOUR PAYMENT

#### TOWN OF READSBORO **TAX YEAR** 023-2024

1ST	PAYMENT	DUE				
09/1	09/10/2023					
(	OWNER NAM	Œ				
ZIG LU L	LC					
	PARCEL II	)				
VMAN120.						
AMOUNT						
DUE						
TUUOMA		0.00				
PAID		0.00				
Bal						
Due						

#### TOWN OF READSBORO **TAX YEAR** 023-2024

2NI	PAYMENT	DUE			
12/10/2023					
	OWNER NAM	Œ			
ZIG LU	LLC				
	PARCEL II	D			
VMAN12	VMAN120.				
AMOUNT					
DUE					
TRUDOMA		0.00			
PAID					
Bal					
Due		,			

#### TOWN OF READSBORO TAX YEAR023-2024

(3RI	PAYMENT DUE					
03.	03/10/2024					
	OWNER NAME					
ZIG LU	ZIG LU LLC					
	PARCEL ID					
VMAN12	VMAN120.					
AMOUNT						
DUE						
AMOUNT	0.00					
PAID	0.00					
Bal						
Due						

#### TOWN OF READSBORO **TAX YEAR** 2023-2024

1,952.40

<b>4</b> TH	PAYMENT	DUE				
05,	05/10/2024					
C	WNER NAM	2				
ZIG LU L	LC					
	PARCEL II	)				
VMAN120.	,					
AMOUNT						
DUE						
AMOUNT		0.00				
PAID		0.00				
Bal		•				
Due						











# TOWN OF READSBORO

#### PO BOX 187

### READSBORO VT 05350 clerk@readsborovt.org (802) 423-5405

Turn over to the new owner if you have sold this property.

 PARCEL ID
 BILL DATE
 TAX YEAR

 VGLN601.
 07/18/2023
 2023-2024

TAXES UNPAID AFTER THE DUE DATE ARE DELINQUENT. MAXIMUM INTEREST AS ALLOWED BY LAW WILL BE CHARGED IN ADDITION TO A COLLECTORS FEE OF 8%. YOUR COOPERATION IS GREATLY APPRECIATED.

Description: LAND & DWELLING

TAX BILL

Location: 23 GLEN AVE

ZIMMERMAN SHANE W

23 GLEN AVE.

READSBORO VT. 05350

HOUSESITE TAX INFORMATION

SPAN # 513-161-10592 SCL CODE: 161

TOTAL PARCEL ACRES 0.23 HOUSESITE VALUE 75,700

HOUSESITE EDUCATION TAX 1,002.04

HOUSESITE MUNICIPAL TAX 779.08
HOUSESITE TOTAL TAX 1,781.12

FOR INCOME TAX PURPOSES

ASSESSED VALUE				HOMESTEA	AD
REAL		75,700		75,700	
TOTAL TAXABLE	VALUE _	75,700		75,700	
GRAND LIST V	/ALUES	757.00		757.00	
TAX RATE NAME	MUNICIPAL TAX TAX RATE x	ES GRAND LIST =	TAXES	TAX RATE NAME	EDUCATION TAXES  TAX RATE ** GRAND LIST = TAXES
Municipal Local Agreement	1.0189	x757.00= x757.00=	771.28 7.80		ON 1.3237 x757.00= 1,002.04
					TOTAL EDUCATION TAX 1,002.04
				2 12/10/2023	EDUCATION NET TAX DUE TAX SUMMARY
	TOTAL MUNIC		779.08	3 03/10/2024	Municipal + Education  TOTAL TAX 1,781.12  TOTAL STATE PAYMENT
_	NICIPAL STATE			4 05/10/2024	TOTAL STATE PAYMENT TOTAL NET TAX DUE

#### DETACH THE STUBS BELOW AND RETURN WITH YOUR PAYMENT

# TOWN OF READSBORO TAX YEAR 023-2024

1ST PAYMENT DUE

09/10/2023

OWNER NAME

ZIMMERMAN SHANE W

PARCEL ID

VGLN601.

AMOUNT
DUE

AMOUNT
PAID

Bal

# TOWN OF READSBORO

TAX YEAR 023-2024

P	AYME	ENT	DUE				
12/10/2023							
OWNER NAME							
IAN	SHA	NE W	1				
PARCEL ID							
VGLN601.							
			0.00				
			0.00				
	OWN IAN	0WNER MAN SHA	OWNER NAM  MAN SHANE W  PARCEL II				

# TOWN OF READSBORO TAX YEAR023-2024

3RD PAYMENT DUE

03/10/2024

OWNER NAME

ZIMMERMAN SHANE W

PARCEL ID

VGLN601.

AMOUNT
DUE

AMOUNT
PAID

Bal
Due

# TOWN OF READSBORO

TAX YEAR 2023-2024

05/10/2024							
N S	SHANE	W					
PARCEL ID							
			0.00				
			0.00				
	/10 <b>WNE</b> N S	/10/202 DWNER NANE N SHANE	/10/2024 DWNER NAME N SHANE W				



Due





